Govern	ment	Location and History Created on 5/3/2024 12:47		
Town of	Athabase	ca		Municipal Code: 0
Location De	escription	View Location Map (url to the	e pdf location map)	
<b>Twp</b> 66		<b>/ler</b> N4	Longitude 113°17'	Latitude 54°43'
<u>Status</u> : <u>Authority</u> : <u>Gazette</u> : Comments		al Order 1913, p. 657 nanged to the Town of Athabasca.	<u>Effective Date</u> : <u>Authority Date</u> :	August 04, 1913 August 15, 1913
<u>Status</u> : <u>Authority</u> : <u>Gazette</u> : Comments	Oct 31, 7	Council 808/11 I911, p. 622 as the Town of Athabasca Landing	Effective Date: Authority Date:	September 19, 191 September 19, 191
<u>Status</u> : Authority:		Council 232/05 1905, P. 5	<u>Effective Date</u> : <u>Authority Date</u> :	May 18, 1905 May 18, 1905

The Municipal Profiles are a compilation of statistical, financial, and other information about municipalities in the Province of Alberta. The information is based on reports submitted and data made available to Alberta Municipal Affairs as of today. The Ministry is not responsible for the accuracy of the information. Users are encouraged to verify the accuracy of the information contained in the Municipal Profiles before relving on it



### **Contacts Profile**

Created on 5/3/2024 12:49:01PM

### Town of Athabasca

#### Web Site: <u>www.athabasca.ca</u> Email: town@athabasca.ca

#### Hours of Operation: 8:30am-4:30pm Mon-Fri

Mayor Robert Balay Email: mayorbalay@athabasca.ca

#### Councillors

lda Edwards David Pacholok Sara Graling Darlene Reimer Jonathan LeMessurier Edith Yuill

#### **Chief Administrative Officer**

Rachel Ramey
Email: Rachel@athabasca.ca

#### MLA & Constituency

Glenn van Dijken, Athabasca-Barrhead-Westlock

The Municipal Profiles are a compilation of statistical, financial, and other information about municipalities in the Province of Alberta. The information is based on reports submitted and data made available to Alberta Municipal Affairs as of today. The Ministry is not responsible for the accuracy of the information. Users are encouraged to verify the accuracy of the information contained in the Municipal Profiles before relying on it

Municipal Code: 0011

4705 - 49 Avenue Athabasca, AB T9S 1B7 **Phone:** 780-675-2063 **Fax:** 780-675-4242



# Statistics Profile

Created on 5/3/2024 12:50:48PM

## Town of Athabasca

Municipal Code:0011

#### Membership in regional services commissions

Aspen Regional Water Services Commission

Athabasca Regional Waste Management Services Commission

	<u>2021</u>	<u>2020</u>	<u>2019</u>	<u>2018</u>	<u>2017</u>
Population			2,965	2,965	2,965
Total Full-Time Municipal Positions	18	18	18	19	19
Total Area of Municipality (Hectares)	1,853.0	1,853.0	1,853.0	1,683.0	1,683.0
Number of Hamlets (Specialized Municipalities & Municipal Districts Only)					
Length of all Open Roads Maintained (Kilometers)	53.00	53.00	53.00	53.00	53.00
Water Mains Length (Kilometers)	33.80	33.80	33.80	33.80	33.31
Wastewater Mains Length (Kilometers)	51.40	51.40	51.40	51.40	25.65
Storm Drainage Mains Length (Kilometers)	9.85	9.85	9.85	9.85	9.85
Number of Residences (Summer Villages Only)					
Number of Dwelling Units	1,341	1,341	1,341	1,341	1,344



Created on 5/3/2024 12:52:13PM

### Town of Athabasca

	<u>2021</u>	<u>2020</u>	<u>2019</u>
Assets			
Cash and Temporary Investments	\$3,324,938	\$5,623,259	\$3,902,814
Taxes & Grants in Place of Taxes Receivable			
Current	267,299	227,864	317,510
Arrears	441,637	525,106	440,948
Allowance	(2,823)	(1,773)	(1,773)
Receivable From Other Governments	0	89,569	133,412
Loans Receivable	0	0	0
Trade and Other Receivables	1,711,900	307,816	336,200
Debt Charges Recoverable	0	0	0
Inventories Held for Resale			
Land	0	0	0
Other	0	0	0
Long Term Investments	20	0	0
Other Current Assets	0	0	0
Other Long Term Assets	0	0	0
Total Financial Assets —	\$5,742,971	\$6,771,841	\$5,129,111
Temporary Loans Payable	\$0	\$0	\$0
Payable to Other Governments	0	0	0
Accounts Payable & Accrued Liabilities	1,030,471	865,897	839,184
Deposit Liabilities	89,969	91,313	100,344
Deferred Revenue	563,743	1,772,015	1,435,633
Long Term Debt	6,401,752	5,514,990	5,884,161
Other Current Liabilities	0	0	0,001,101
Other Long Term Liabilities	0	0	0
	\$8,085,935	\$8,244,215	\$8,259,322
Net Financial Assets (Net Debt)	\$(2,342,964)	\$(1,472,374)	\$(3,130,211)
Non-Financial Assets			
Tangible Capital Assets	\$36,622,795	\$36,410,166	\$36,192,743
Inventory for Consumption	233,767	315,501	294,164
Prepaid Expenses	28,343	8,919	12,714
Total Non-Financial Assets	\$36,884,905	\$36,734,586	\$36,499,621
Accumulated Surplus	\$34,541,941	\$35,262,212	\$33,369,410

The Municipal Profiles are a compilation of statistical, financial, and other information about municipalities in the Province of Alberta. The information is based on reports submitted and data made available to Alberta Municipal Affairs as of today. The Ministry is not responsible for the accuracy of the information. Users are encouraged to verify the accuracy of the information contained in the Municipal Profiles before reliving on it

Municipal Code: 0011



Created on 5/3/2024 12:52:13PM

Town of Athabasca			
	<u>2021</u>	<u>2020</u>	<u>2019</u>
Accumulated Surplus			
Unrestricted Surplus	(424,609)	677,057	820,348
Restricted Surplus	3,485,507	3,689,979	2,240,480
Equity in Tangible Capital Assets	31,481,043	30,895,176	30,308,582

	<u>2021</u>	<u>2020</u>	<u>2019</u>
Debt Limit Information			
Debt limit	13,728,659	13,240,551	11,366,879
Actual debt	6,401,752	5,514,990	5,884,161
Debt servicing limit	2,288,110	2,206,759	1,894,480
Actual servicing	509,372	543,982	552,632
Education Taxes	1,045,756	1,066,751	1,098,133



# Property Tax Rates Profile

Created on 5/3/2024 12:53:29PM

## Town of Athabasca

Municipal Code: 0011

### Property Tax Rates (expressed in mills)

2022	<u>Residential/</u> <u>Farmland</u>	<u>Non-Residential</u>
Municipal Tax Rate	8.7265	17.2704
Education - Alberta School Foundation Fund Tax Rate	2.6339	3.6514
Allowance For Non-Collection of Requisitioned Taxes	0	0
Seniors Lodge Accommodation Tax Rate	0.1142	0.1142

2021	<u>Residential/</u> <u>Farmland</u>	<u>Non-Residential</u>
Municipal Tax Rate	8.5137	17.0152
Education - Alberta School Foundation Fund Tax Rate	2.6056	3.7996
Allowance For Non-Collection of Requisitioned Taxes	0	0
Seniors Lodge Accommodation Tax Rate	0.1316	0.1316

2020	<u>Residential/</u> <u>Farmland</u>	Non-Residential
Municipal Tax Rate	8.5137	17.0152
Education - Alberta School Foundation Fund Tax Rate	2.6999	3.8750
Allowance For Non-Collection of Requisitioned Taxes	0	0
Seniors Lodge Accommodation Tax Rate	0.1095	0.1095



Government

### Assessment Profile

Created on 5/3/2024 12:54:51PM

Town of Athabasca			Municipal Code: 0011
	<u>2024</u>	<u>2023</u>	<u>2022</u>
Equalized Assessment			
Residential	\$263,145,308	\$256,820,353	\$259,856,067
Farmland	20,810	20,860	20,860
Non-residential	102,797,373	94,984,041	89,892,037
Non-residential linear	5,677,590	5,451,230	5,366,870
Non-residential railway	0	0	0
Non-res. co-generating M&E	0	0	0
Machinery and equipment	432,490	405,940	396,150
Total =	\$372,073,571	\$357,682,424	\$355,531,984
Equalized municipal tax rates*	0	0	0.0110
* The formula is to divide prior year's Municipal	Property Taxes by current	year's Total Equalized Ass	essment
Assessment Statistics			
Total assessment services cost	\$0	\$0	\$0
Number of Asst. Complaints Heard by Assessment Review Board	0	0	0

Governm	ta <b>p</b> nent		nd History Profile 3/2024 12:47:08PM	
Town of	Banff			Municipal Code: 03
Location De	scription	View Location N	Map (url to the pdf location map)	
Twp I	Rge	Mer	Longitude	Latitude
25	12	W4	115°34'	51°10'
	n History	ovement District No. 09	9 (Banff) search results page of Annexation PDF's)	
-	oundary Do			
-	Town		Effective Date:	January 01, 1990
Municipal Bo	Town	in Council 726/89	<u>Effective Date</u> : <u>Authority Date</u> :	January 01, 1990 December 14, 1989
Municipal Bo	Town Order			•

The Municipal Profiles are a compilation of statistical, financial, and other information about municipalities in the Province of Alberta. The information is based on reports submitted and data made available to Alberta Municipal Affairs as of today. The Ministry is not responsible for the accuracy of the information. Users are encouraged to verify the accuracy of the information contained in the Municipal Profiles before relving on it



### **Contacts Profile**

Created on 5/3/2024 12:49:01PM

# Town of Banff

#### Web Site: <u>www.banff.ca</u> Email: comments@banff.ca

#### Hours of Operation:

8:30am-4:30pm Mon-Fri

#### Mayor

Corrie DiManno Email: corrie.dimanno@banff.ca

#### Councillors

Grant Canning Barb Pelham Ted Christensen Hugh Pettigrew Chip (Cheryl) Olver Kaylee Ram

#### **Chief Administrative Officer**

Kelly Gibson Email: kelly.gibson@banff.ca

#### **MLA & Constituency**

Sarah Elmeligi, Banff-Kananaskis

The Municipal Profiles are a compilation of statistical, financial, and other information about municipalities in the Province of Alberta. The information is based on reports submitted and data made available to Alberta Municipal Affairs as of today. The Ministry is not responsible for the accuracy of the information. Users are encouraged to verify the accuracy of the information contained in the Municipal Profiles before relying on it

Municipal Code: 0387

PO Box 1260 Banff, AB T1L 1A1 Phone: 403-762-1200 Fax: 403-762-1260



# Statistics Profile

Created on 5/3/2024 12:50:48PM

# Town of Banff

Municipal Code:0387

#### Membership in regional services commissions

Bow Valley Regional Transit Services Commission

Bow Valley Waste Management Commission

	<u>2021</u>	<u>2020</u>	<u>2019</u>	<u>2018</u>	<u>2017</u>
Population			8,875	8,875	8,875
Total Full-Time Municipal Positions	194	202	148	144	141
Total Area of Municipality (Hectares)	393.0	393.0	393.0	394.0	394.0
Number of Hamlets (Specialized Municipalities & Municipal Districts Only)					
Length of all Open Roads Maintained (Kilometers)	40.70	40.70	40.70	40.70	42.45
Water Mains Length (Kilometers)	57.70	57.48	57.70	57.70	58.69
Wastewater Mains Length (Kilometers)	49.40	49.47	49.48	49.48	47.23
Storm Drainage Mains Length (Kilometers)	23.20	23.40	22.38	22.38	21.89
Number of Residences (Summer Villages Only)					
Number of Dwelling Units	4,177	4,101	4,101	4,267	4,091

berta Government

Created on 5/3/2024 12:52:13PM

### Town of Banff

Municipal Code: 0387

Assets	<u>2021</u>	<u>2020</u>	<u>2019</u>
	\$28,535,335	\$38,003,614	\$15,076,588
Cash and Temporary Investments Taxes & Grants in Place of Taxes Receivable	φ20,000,000	φ30,003,01 <del>4</del>	φ10,070,000
Current	110,184	100,537	105,385
Arrears	23,794	33,968	34,361
Allowance	(27,899)	(27,899)	(27,899)
Receivable From Other Governments	2,558,551	6,121,450	5,045,783
Loans Receivable	_,000,001	0	0
Trade and Other Receivables	3,821,529	3,366,784	3,936,229
Debt Charges Recoverable	0	0	0
Inventories Held for Resale			
Land	0	0	0
Other	0	0	0
Long Term Investments	0	0	0
Other Current Assets	929,500	958,000	989,500
Other Long Term Assets	0	0	0
Total Financial Assets	\$35,950,994	\$48,556,454	\$25,159,947
Liabilities			
Temporary Loans Payable	\$569,833	\$595,833	\$621,833
Payable to Other Governments	1,209,854	797,756	785,662
Accounts Payable & Accrued Liabilities	3,868,532	8,134,792	2,663,432
Deposit Liabilities	1,451,709	1,679,565	1,406,600
Deferred Revenue	1,664,728	1,825,004	1,653,414
Long Term Debt	26,523,378	34,504,104	13,895,255
Other Current Liabilities	0	0	0
Other Long Term Liabilities	20,295	16,119	16,119
Total Liabilities	\$35,308,329	\$47,553,173	\$21,042,315
Net Financial Assets (Net Debt)	\$642,665	\$1,003,281	\$4,117,632
Non-Financial Assets			
Tangible Capital Assets	\$238,417,659	\$231,655,633	\$215,959,320
Inventory for Consumption	133,425	159,498	108,342
Prepaid Expenses	370,835	224,824	204,710
Total Non-Financial Assets	\$238,921,919	\$232,039,955	\$216,272,372
Accumulated Surplus	\$239,564,584	\$233,043,236	\$220,390,004



Created on 5/3/2024 12:52:13PM

Town of Banff			Municipal Code: 0387
	<u>2021</u>	<u>2020</u>	<u>2019</u>
Accumulated Surplus			
Unrestricted Surplus	0	0	0
Restricted Surplus	27,670,303	35,891,707	18,325,939
Equity in Tangible Capital Assets	211,894,281	197,151,529	202,064,065

	<u>2021</u>	<u>2020</u>	<u>2019</u>
Debt Limit Information			
Debt limit	67,889,123	70,071,740	77,936,982
Actual debt	26,523,378	34,458,204	13,849,355
Debt servicing limit	11,314,854	11,678,623	12,989,497
Actual servicing	7,403,498	7,535,633	904,329
Education Taxes	10,114,012	9,582,013	8,294,780



# Property Tax Rates Profile

Created on 5/3/2024 12:53:29PM

# Town of Banff

Municipal Code: 0387

### Property Tax Rates (expressed in mills)

2022	<u>Residential/</u> <u>Farmland</u>	<u>Non-Residential</u>
Municipal Tax Rate	2.4189	15.4011
Education - Alberta School Foundation Fund Tax Rate	2.6555	4.4963
Allowance For Non-Collection of Requisitioned Taxes	0	0
Seniors Lodge Accommodation Tax Rate	0.0644	0.4100

2021	<u>Residential/</u> <u>Farmland</u>	<u>Non-Residential</u>
Municipal Tax Rate	2.1259	13.4717
Education - Alberta School Foundation Fund Tax Rate	2.7037	4.5027
Allowance For Non-Collection of Requisitioned Taxes	0	0
Seniors Lodge Accommodation Tax Rate	0.0703	0.4476

2020	<u>Residential/</u> <u>Farmland</u>	Non-Residential
Municipal Tax Rate	1.7315	10.3464
Education - Alberta School Foundation Fund Tax Rate	2.6417	3.4952
Allowance For Non-Collection of Requisitioned Taxes	0	0
Seniors Lodge Accommodation Tax Rate	0.0386	0.2307

1berta Government

### Assessment Profile

Created on 5/3/2024 12:54:51PM

Town of Banff			Municipal Code: 0387
	<u>2024</u>	<u>2023</u>	<u>2022</u>
Equalized Assessment			
Residential	\$2,129,715,930	\$1,952,923,232	\$1,914,583,757
Farmland	0	0	0
Non-residential	1,289,762,731	999,841,068	1,145,351,771
Non-residential linear	11,208,330	10,742,760	10,521,990
Non-residential railway	0	0	0
Non-res. co-generating M&E	0	0	0
Machinery and equipment	0	0	0
Total =	\$3,430,686,991	\$2,963,507,060	\$3,070,457,518
Equalized municipal tax rates*	0	0	0.0063
* The formula is to divide prior year's Municipal	Property Taxes by current	year's Total Equalized As	sessment
Assessment Statistics			
Total assessment services cost	\$0	\$0	\$0
Number of Asst. Complaints Heard by Assessment Review Board	0	0	0

Govern	nment		Location and History Profile Created on 5/3/2024 12:47:08PM	
Town o	f Barrh	ead		Municipal Code: 00
Location D	escriptio	n	View Location Map (url to the pdf location map)	
Twp	Rge	Mer	Longitude	Latitude
59	3	W5	114°24'	54°8'
Incorporat	ion Histor	у У	Barrhead No. 11	
Incorporat	ion Histor	у У	Barrhead No. 11 <u>Int Search</u> (url to search results page of Annexation PDF's)	
Incorporat	ion Histor	<b>'y</b> Documer		November 26, 1946
Incorporat Municipal E	i <b>on Histo</b> i Boundary Tow	<b>'y</b> Documer	nt <u>Search</u> (url to search results page of Annexation PDF's) <u>Effective Date</u> :	November 26, 1946 November 26, 1946
Incorporat <u>Municipal E</u> <u>Status</u> : <u>Authority</u> :	ion Histor Boundary Tow Proc Dec	<b>y</b> Documer n clamation 14, 1946	n <u>t Search</u> (url to search results page of Annexation PDF's) <u>Effective Date</u> : <u>Authority Date</u> :	,
Incorporat <u>Municipal E</u> <u>Status</u> : <u>Authority</u> : <u>Gazette</u> :	ion Histor Boundary Tow Proo Dec	<b>y</b> Documer n clamation 14, 1946	n <u>t Search</u> (url to search results page of Annexation PDF's) <u>Effective Date</u> : <u>Authority Date</u> :	,
Incorporat <u>Municipal E</u> <u>Status</u> :	ion Histor Boundary Tow Proo Dec	<b>y</b> Documen n clamation 14, 1946 ned as th	n <u>t Search</u> (url to search results page of Annexation PDF's) <u>Effective Date</u> : <u>Authority Date</u> :	,
Incorporat <u>Municipal E</u> <u>Status</u> : <u>Authority</u> : <u>Gazette</u> : <u>Comments</u>	ion Histor Boundary Tow Proc Dec g: Forr Villa	<b>y</b> Documen n clamation 14, 1946 ned as th	nt Search (url to search results page of Annexation PDF's) Effective Date: Authority Date: ine Town of Barrhead. Effective Date:	November 26, 1946
Incorporat <u>Municipal E</u> <u>Status</u> : <u>Authority</u> : <u>Gazette</u> : <u>Comments</u> <u>Status</u> :	ion Histor Boundary Tow Proc Dec <u>s</u> : Forr Villa Mini	<b>y</b> Documen n Lamation 14, 1946 ned as th ge	nt Search (url to search results page of Annexation PDF's) Effective Date: Authority Date: The Town of Barrhead. Effective Date: The Town of Barrhead.	November 26, 1946 November 14, 1927

The Municipal Profiles are a compilation of statistical, financial, and other information about municipalities in the Province of Alberta. The information is based on reports submitted and data made available to Alberta Municipal Affairs as of today. The Ministry is not responsible for the accuracy of the information. Users are encouraged to verify the accuracy of the information contained in the Municipal Profiles before relving on it



### **Contacts Profile**

Created on 5/3/2024 12:49:02PM

### Town of Barrhead

#### Web Site: <u>www.barrhead.ca</u> Email: town@barrhead.ca

# Hours of Operation:

8:30am-4:30pm Mon-Fri

#### Mayor

David McKenzie Email: dmckenzie@barrhead.ca

#### Councillors

Ty Assaf Anthony Oswald Dausen Kluin Dave Sawatzky Rod Klumph Don Smith

#### **Chief Administrative Officer**

Edward LeBlanc Email: eleblanc@barrhead.ca

#### **MLA & Constituency**

Glenn van Dijken, Athabasca-Barrhead-Westlock

The Municipal Profiles are a compilation of statistical, financial, and other information about municipalities in the Province of Alberta. The information is based on reports submitted and data made available to Alberta Municipal Affairs as of today. The Ministry is not responsible for the accuracy of the information. Users are encouraged to verify the accuracy of the information contained in the Municipal Profiles before relying on it

Municipal Code: 0014

PO Box 4189 Barrhead, AB T7N 1A2 Phone: 780-674-3301 Fax: 780-674-5648



# Statistics Profile

Created on 5/3/2024 12:50:48PM

## Town of Barrhead

Municipal Code:0014

#### Membership in regional services commissions

Barrhead Regional Water Commission

Capital Region Assessment Services Commission

	<u>2021</u>	<u>2020</u>	<u>2019</u>	<u>2018</u>	<u>2017</u>
Population			4,579	4,579	4,579
Total Full-Time Municipal Positions	40	39	41	40	37
Total Area of Municipality (Hectares)	794.0	794.0	794.0	777.0	777.0
Number of Hamlets (Specialized Municipalities & Municipal Districts Only)					
Length of all Open Roads Maintained (Kilometers)	62.21	62.21	62.21	62.21	62.21
Water Mains Length (Kilometers)	41.35	41.35	41.35	41.35	41.25
Wastewater Mains Length (Kilometers)	39.47	39.47	39.47	39.47	39.47
Storm Drainage Mains Length (Kilometers)	15.99	15.98	15.98	15.98	15.97
Number of Residences (Summer Villages Only)					
Number of Dwelling Units	1,981	1,982	1,986	1,988	1,988



Created on 5/3/2024 12:52:13PM

### Town of Barrhead

2021 2020 <u>2019</u> Assets \$6,114,681 \$9,745,985 \$7,087,883 Cash and Temporary Investments Taxes & Grants in Place of Taxes Receivable Current 166,414 188,749 189,225 Arrears 31,057 60,632 46,363 0 0 0 Allowance **Receivable From Other Governments** 634,605 1,689,961 399,362 0 Loans Receivable 0 0 Trade and Other Receivables 488,850 513,515 531,926 **Debt Charges Recoverable** 0 0 0 Inventories Held for Resale Land 0 0 0 Other 0 0 0 0 0 30 Long Term Investments 2,372 817 2,397 Other Current Assets Other Long Term Assets 73,330 73,330 74,420 **Total Financial Assets** \$11,142,613 \$9,614,887 \$7,358,404 Liabilities \$0 \$0 \$0 **Temporary Loans Payable** Payable to Other Governments 2,150 31,834 21,073 484,052 419,744 299,961 Accounts Payable & Accrued Liabilities **Deposit Liabilities** 38,129 41,150 45,180 **Deferred Revenue** 2,575,463 2,013,510 1,074,995 Long Term Debt 4,362,725 4,208,507 4,512,194 Other Current Liabilities 0 0 0 304,250 273,825 Other Long Term Liabilities 334,675 **Total Liabilities** \$7,642,976 \$7,173,213 \$6,227,228 \$3,499,637 \$2,441,674 \$1,131,176 Net Financial Assets (Net Debt) **Non-Financial Assets Tangible Capital Assets** \$65,147,552 \$64,900,572 \$64,333,066 Inventory for Consumption 48,394 48,394 48,394 Prepaid Expenses 56,717 52,988 36,687 **Total Non-Financial Assets** \$65,252,663 \$65,001,954 \$64,418,147 **Accumulated Surplus** \$68,752,300 \$67,443,628 \$65,549,323

The Municipal Profiles are a compilation of statistical, financial, and other information about municipalities in the Province of Alberta. The information is based on reports submitted and data made available to Alberta Municipal Affairs as of today. The Ministry is not responsible for the accuracy of the information. Users are encouraged to verify the accuracy of the information contained in the Municipal Profiles before relving on it

Municipal Code: 0014



Created on 5/3/2024 12:52:13PM

Town of Barrhead		Μι	inicipal Code: 0014
Accumulated Surplus	<u>2021</u>	<u>2020</u>	<u>2019</u>
Unrestricted Surplus	327,209	326,017	324,951
Restricted Surplus	7,486,046	6,579,764	5,403,500
Equity in Tangible Capital Assets	60,939,045	60,537,847	59,820,872

	<u>2021</u>	<u>2020</u>	<u>2019</u>
Debt Limit Information			
Debt limit	19,078,958	19,545,014	19,149,225
Actual debt	4,208,507	4,362,725	4,512,194
Debt servicing limit	3,179,826	3,257,502	3,191,538
Actual servicing	290,569	290,569	290,569
Education Taxes	1,451,773	1,479,691	1,460,676



# Property Tax Rates Profile

Created on 5/3/2024 12:53:29PM

# Town of Barrhead

Municipal Code: 0014

### Property Tax Rates (expressed in mills)

2022	<u>Residential/</u> <u>Farmland</u>	<u>Non-Residential</u>
Municipal Tax Rate	9.0649	14.6779
Education - Alberta School Foundation Fund Tax Rate	2.6747	4.0129
Allowance For Non-Collection of Requisitioned Taxes	0	0
Seniors Lodge Accommodation Tax Rate	0.1255	0.1255

2021	<u>Residential/</u> <u>Farmland</u>	Non-Residential
Municipal Tax Rate	9.0739	14.6869
Education - Alberta School Foundation Fund Tax Rate	2.6831	4.0989
Allowance For Non-Collection of Requisitioned Taxes	0	0
Seniors Lodge Accommodation Tax Rate	0.0435	0.0435

2020	<u>Residential/</u> <u>Farmland</u>	Non-Residential
Municipal Tax Rate	9.0557	14.6687
Education - Alberta School Foundation Fund Tax Rate	2.6763	3.9823
Allowance For Non-Collection of Requisitioned Taxes	0	0
Seniors Lodge Accommodation Tax Rate	0.1221	0.1221

1berta Government

### Assessment Profile

Created on 5/3/2024 12:54:51PM

Town of Barrhead			Municipal Code: 0014
	<u>2024</u>	<u>2023</u>	<u>2022</u>
Equalized Assessment			
Residential	\$380,598,726	\$379,395,972	\$373,999,928
Farmland	125,000	125,400	125,400
Non-residential	113,302,580	110,107,091	113,182,903
Non-residential linear	6,623,760	6,545,250	6,382,930
Non-residential railway	0	0	0
Non-res. co-generating M&E	0	0	0
Machinery and equipment	4,907,320	1,417,920	1,284,540
Total =	\$505,557,386	\$497,591,633	\$494,975,701
Equalized municipal tax rates*	0	0	0.0102
* The formula is to divide prior year's Municipal		year's Total Equalized Ass	
Assessment Statistics			
Total assessment services cost	\$0	\$0	\$0
Number of Asst. Complaints Heard by Assessment Review Board	0	0	0

Gover	rnment		ation and History Profile ted on 5/3/2024 12:47:08PM	
Town c	of Bash	aw		Municipal Code: 00
Location I	Descriptio	n <u>View</u>	v Location Map (url to the pdf location map)	
Twp	Rge	Mer	Longitude	Latitude
42	21	W4	112°58'	52°35'
ncorpora	tion Histo	•		
ncorpora	tion Histo	ſy	arch (url to search results page of Annexation PDF's)	
Incorpora <u>Municipal</u> <u>Status</u> :	tion Histor Boundary Tow	r <b>y</b> Document Sea n	arch (url to search results page of Annexation PDF's) <u>Effective Date</u> :	May 01, 1964
Incorpora <u>Municipal</u> <u>Status</u> : <u>Authority</u>	tion Histor Boundary Tow : Ord	r <b>y</b> Document Sea n er in Council 6	arch (url to search results page of Annexation PDF's) <u>Effective Date</u> : 08/64 <u>Authority Date</u> :	-
Incorpora <u>Municipal</u> <u>Status</u> : <u>Authority</u> <u>Gazette</u> :	tion Histor Boundary Tow : Ord Apr	r <b>y</b> Document Sea n er in Council 6 30, 1964, p. 9	arch (url to search results page of Annexation PDF's) <u>Effective Date</u> : 08/64 24	•
Incorpora <u>Municipal</u> <u>Status</u> : <u>Authority</u> <u>Gazette</u> :	tion Histor Boundary Tow : Ord Apr	r <b>y</b> Document Sea n er in Council 6 30, 1964, p. 9	arch (url to search results page of Annexation PDF's) <u>Effective Date</u> : 08/64 <u>Authority Date</u> :	-
Incorpora	tion Histor Boundary Tow : Ord Apr	r <b>y</b> Document Sea n er in Council 6 30, 1964, p. 9 prporated as th	arch (url to search results page of Annexation PDF's) <u>Effective Date</u> : 08/64 24	May 01, 1964 April 17, 1964 August 18, 1911
Incorpora <u>Municipal</u> <u>Status</u> : <u>Authority</u> <u>Gazette</u> : <u>Comment</u>	tion Histor Boundary Tow : Ord Apr ts: Inco Villa	r <b>y</b> Document Sea n er in Council 6 30, 1964, p. 9 prporated as th	arch (url to search results page of Annexation PDF's) 08/64 24 ie Town of Bashaw. Effective Date: Effective Date: Effective Date: Effective Date:	April 17, 1964
Incorpora <u>Municipal</u> <u>Status</u> : <u>Authority</u> <u>Gazette</u> : <u>Comment</u> <u>Status</u> :	tion Histor Boundary Tow : Ord Apr ts: Inco Villa : Ord Aug	ry Document Sea n er in Council 6 30, 1964, p. 9 prporated as th ge er in Council 6 31, 1911, p. 5	arch (url to search results page of Annexation PDF's) 08/64 24 e Town of Bashaw. Effective Date: <u>Authority Date</u> : <u>Effective Date</u> : <u>Authority Date</u> : <u>Authority Date</u> : <u>Authority Date</u> :	April 17, 1964 August 18, 1911

The Municipal Profiles are a compilation of statistical, financial, and other information about municipalities in the Province of Alberta. The information is based on reports submitted and data made available to Alberta Municipal Affairs as of today. The Ministry is not responsible for the accuracy of the information. Users are encouraged to verify the accuracy of the information contained in the Municipal Profiles before relving on it



### **Contacts Profile**

Created on 5/3/2024 12:49:02PM

# Town of Bashaw

Web Site: <u>www.townofbashaw.com</u> Email: admin@townofbashaw.com

#### Hours of Operation:

8:30am-4:30pm Mon-Fri

#### Mayor

Robert McDonald Email: rob.bashaw.council@gmail.com

#### Councillors

Bryan Gust Cindy Orom Kyle McIntosh

Jackie Northey

#### **Chief Administrative Officer**

Theresa Fuller Email: cao@townofbashaw.com

#### **MLA & Constituency**

Jackie Lovely, Camrose

The Municipal Profiles are a compilation of statistical, financial, and other information about municipalities in the Province of Alberta. The information is based on reports submitted and data made available to Alberta Municipal Affairs as of today. The Ministry is not responsible for the accuracy of the information. Users are encouraged to verify the accuracy of the information contained in the Municipal Profiles before relying on it

Municipal Code: 0016

PO Box 510 Bashaw, AB T0B 0H0 Phone: 780-372-3911 Fax: 780-372-2335



# Statistics Profile

Created on 5/3/2024 12:50:49PM

### Town of Bashaw

Municipal Code:0016

#### Membership in regional services commissions

Highway 12/21 Regional Water Services Commission

	<u>2021</u>	<u>2020</u>	<u>2019</u>	<u>2018</u>	<u>2017</u>
Population			830	830	830
Total Full-Time Municipal Positions	6	6	6	6	6
Total Area of Municipality (Hectares)	304.0	304.0	304.0	308.4	308.4
Number of Hamlets (Specialized Municipalities & Municipal Districts Only)					
Length of all Open Roads Maintained (Kilometers)	23.70	23.70	23.70	23.70	23.70
Water Mains Length (Kilometers)	12.81	12.81	12.81	12.81	12.81
Wastewater Mains Length (Kilometers)	10.15	10.15	10.15	10.15	10.15
Storm Drainage Mains Length (Kilometers)	1.52	1.52	1.52	1.52	1.52
Number of Residences (Summer Villages Only)					
Number of Dwelling Units	442	442	442	442	442



Created on 5/3/2024 12:52:14PM

### Town of Bashaw

• •	<u>2021</u>	<u>2020</u>	<u>2019</u>
Assets	<b>#4 000 400</b>	<b>#4 500 007</b>	<b>*</b> 4 400 040
Cash and Temporary Investments	\$1,228,103	\$1,580,867	\$1,408,046
Taxes & Grants in Place of Taxes Receivable	00 504	05 005	00 704
Current	66,584	95,695	86,731
Arrears	22,845	35,664	45,309
Allowance	0	0	0
Receivable From Other Governments	603,080	129,072	42,918
Loans Receivable	0	0	0
Trade and Other Receivables	133,097	104,660	118,685
Debt Charges Recoverable	0	0	0
Inventories Held for Resale			
Land	0	0	246,857
Other	0	0	0
Long Term Investments	373,995	373,995	374,005
Other Current Assets	0	0	0
Other Long Term Assets	0	0	0
Total Financial Assets —	\$2,427,704	\$2,319,953	\$2,322,551
Temporary Loans Payable	\$0	\$0	\$0
Payable to Other Governments	36,514	5,617	6,774
Accounts Payable & Accrued Liabilities	134,596	167,363	137,245
Deposit Liabilities	0	0	0
Deferred Revenue	160,759	81,108	0
Long Term Debt	0	0	0
Other Current Liabilities	6,927	0	0
Other Long Term Liabilities	272,647	285,534	297,863
Total Liabilities	\$611,443	\$539,622	\$441,882
Net Financial Assets (Net Debt)	\$1,816,261	\$1,780,331	\$1,880,669
Non-Financial Assets			
Tangible Capital Assets	\$11,773,597	\$11,370,835	\$11,453,945
Inventory for Consumption	7,081	12,304	9,328
Prepaid Expenses	18,188	8,506	18,507
Total Non-Financial Assets	\$12,041,982	\$11,638,502	\$11,481,780
Accumulated Surplus	\$13,858,243	<u>\$13,418,833</u>	\$13,362,449

The Municipal Profiles are a compilation of statistical, financial, and other information about municipalities in the Province of Alberta. The information is based on reports submitted and data made available to Alberta Municipal Affairs as of today. The Ministry is not responsible for the accuracy of the information. Users are encouraged to verify the accuracy of the information contained in the Municipal Profiles before reliving on it

Municipal Code: 0016



Created on 5/3/2024 12:52:14PM

Town of Bashaw		Mu	inicipal Code: 0016
	<u>2021</u>	<u>2020</u>	<u>2019</u>
Accumulated Surplus			
Unrestricted Surplus	1,518,869	1,489,783	1,075,914
Restricted Surplus	565,777	558,215	832,590
Equity in Tangible Capital Assets	11,773,597	11,370,835	11,453,945

	<u>2021</u>	<u>2020</u>	<u>2019</u>
Debt Limit Information			
Debt limit	2,823,701	2,858,252	2,765,700
Actual debt	0	285,534	297,863
Debt servicing limit	470,617	476,375	460,950
Actual servicing	0	24,859	24,859
Education Taxes	221,548	217,731	212,021



# Property Tax Rates Profile

Created on 5/3/2024 12:53:29PM

## Town of Bashaw

Municipal Code: 0016

### Property Tax Rates (expressed in mills)

2022	<u>Residential/</u> <u>Farmland</u>	<u>Non-Residential</u>
Municipal Tax Rate	9.6281	10.9042
Education - Alberta School Foundation Fund Tax Rate	2.7214	3.7030
Allowance For Non-Collection of Requisitioned Taxes	0	0
Seniors Lodge Accommodation Tax Rate	0.0102	0.0102

2021	<u>Residential/</u> <u>Farmland</u>	<u>Non-Residential</u>
Municipal Tax Rate	9.3102	10.8223
Education - Alberta School Foundation Fund Tax Rate	2.6843	3.6208
Allowance For Non-Collection of Requisitioned Taxes	0	0
Seniors Lodge Accommodation Tax Rate	0.0051	0.0051

2020	<u>Residential/</u> <u>Farmland</u>	Non-Residential
Municipal Tax Rate	9.3141	10.7713
Education - Alberta School Foundation Fund Tax Rate	2.5475	3.3791
Allowance For Non-Collection of Requisitioned Taxes	0	0
Seniors Lodge Accommodation Tax Rate	0.0050	0.0050

1berta Government

### Assessment Profile

Created on 5/3/2024 12:54:52PM

Town of Bashaw			Municipal Code: 0016
	<u>2024</u>	<u>2023</u>	<u>2022</u>
Equalized Assessment			
Residential	\$61,282,921	\$62,055,903	\$62,835,801
Farmland	14,350	14,350	14,350
Non-residential	15,775,067	15,687,939	15,523,155
Non-residential linear	2,292,720	2,162,190	1,871,330
Non-residential railway	0	0	0
Non-res. co-generating M&E	0	0	0
Machinery and equipment	1,738,860	1,753,620	1,705,200
Total	\$81,103,918	\$81,674,002	\$81,949,836
Equalized municipal tax rates*	0	0	0.0097
* The formula is to divide prior year's Municipal F	Property Taxes by current y	ear's Total Equalized Ass	essment
Assessment Statistics			
Total assessment services cost	\$0	\$0	\$0
Number of Asst. Complaints Heard by Assessment Review Board	0	0	0

Gover	nment		Location and History Profile Created on 5/3/2024 12:47:09PM	
Town o	f Bassa	ano		Municipal Code: 00
Location D	escriptio	n	View Location Map (url to the pdf location map)	
Twp	Rge	Mer	Longitude	Latitude
21	18	W4	112°28'	50°47'
Incorporat	ion Histo	ry		
Incorporat	ion Histo	ry	Newell ent Search (url to search results page of Annexation PDF's)	
Incorporat	ion Histo	r <b>y</b> Docume		January 16, 1911
Incorporat Municipal I <u>Status</u> :	ion Histo Boundary Tow	r <b>y</b> Docume	ent Search (url to search results page of Annexation PDF's)	•
Incorporat <u>Municipal I</u> <u>Status</u> : <u>Authority</u> :	ion Histor Boundary Tow Ord Jan	r <b>y</b> Docume n er in Cou 31, 1911	ent Search (url to search results page of Annexation PDF's) Effective Date: uncil 85/11 1, p. 25	•
Incorporat <u>Municipal I</u> <u>Status</u> : <u>Authority</u> : <u>Gazette</u> :	tion Histor Boundary Tow Ord Jan	r <b>y</b> Docume n er in Cou 31, 1911	ent Search (url to search results page of Annexation PDF's) Effective Date: uncil 85/11 <u>Authority Date</u> :	•
Incorporat <u>Municipal I</u> <u>Status</u> : <u>Authority</u> :	tion Histor Boundary Tow Ord Jan	r <b>y</b> Docume n er in Cou 31, 191 <sup>2</sup> cted as t	ent Search (url to search results page of Annexation PDF's) Effective Date: uncil 85/11 1, p. 25	January 23, 1911
<u>Status</u> : <u>Authority</u> : <u>Gazette</u> : <u>Comment</u> :	tion Histor Boundary Tow Ord Jan <u>s</u> : Erec Villa	ry Docume n er in Cou 31, 191 <sup>,</sup> cted as t	ent Search (url to search results page of Annexation PDF's) Effective Date: uncil 85/11 <u>Authority Date</u> : 1, p. 25 he Town of Bassano.	January 16, 1911 January 23, 1911 December 28, 1909 December 28, 1909
Incorporat Municipal I Status: Authority: Gazette: Comment: Status:	tion Histor Boundary Tow Ord Jan <u>s</u> : Erec Villa Ord	ry Docume n er in Cou 31, 191 <sup>,</sup> cted as t	ent Search (url to search results page of Annexation PDF's)          Effective Date:         uncil 85/11         1, p. 25         he Town of Bassano.         uncil 722/09	January 23, 1911 December 28, 1909

The Municipal Profiles are a compilation of statistical, financial, and other information about municipalities in the Province of Alberta. The information is based on reports submitted and data made available to Alberta Municipal Affairs as of today. The Ministry is not responsible for the accuracy of the information. Users are encouraged to verify the accuracy of the information contained in the Municipal Profiles before relving on it



### **Contacts Profile**

Created on 5/3/2024 12:49:03PM

# Town of Bassano

#### Web Site: www.bassano.ca

Email: town@bassano.ca

#### Hours of Operation:

9:00am-4:30pm Mon-Fri

#### Mavor

Irvin Morey Email: irvinmorey@bassano.ca

#### Councillors

**Kevin Jones** Michael Wetzstein Sydney Miller

John Slomp

#### **Chief Administrative Officer**

Amanda Davis Email: cao@bassano.ca

#### **MLA & Constituency**

Premier Danielle Smith, Brooks-Medicine Hat

The Municipal Profiles are a compilation of statistical, financial, and other information about municipalities in the Province of Alberta . The information is based on reports submitted and data made available to Alberta Municipal Affairs as of today. The Ministry is not responsible for the accuracy of the information. Users are encouraged to verify the accuracy of the information contained in the Municipal Profiles before relvina on it 1

Municipal Code: 0017

PO Box 299 Bassano, AB T0J 0B0 Phone: 403-641-3788 Fax: 403-641-2585



# Statistics Profile

Created on 5/3/2024 12:50:49PM

### Town of Bassano

Municipal Code:0017

#### Membership in regional services commissions

Oldman River Regional Services Commission

	<u>2021</u>	<u>2020</u>	<u>2019</u>	<u>2018</u>	<u>2017</u>
Population			1,206	1,206	1,206
Total Full-Time Municipal Positions	7	7	7	8	8
Total Area of Municipality (Hectares)	486.0	486.0	486.0	398.0	398.0
Number of Hamlets (Specialized Municipalities & Municipal Districts Only)					
Length of all Open Roads Maintained (Kilometers)	25.27	25.27	25.27	25.27	25.27
Water Mains Length (Kilometers)	16.72	16.72	16.72	16.72	16.72
Wastewater Mains Length (Kilometers)	16.99	16.99	16.99	16.99	16.99
Storm Drainage Mains Length (Kilometers)	5.43	5.43	5.43	5.43	5.43
Number of Residences (Summer Villages Only)					
Number of Dwelling Units	552	552	552	552	552



Created on 5/3/2024 12:52:14PM

### Town of Bassano

2021 2020 <u>2019</u> Assets \$5,478,923 \$8,355,929 \$6,259,177 Cash and Temporary Investments Taxes & Grants in Place of Taxes Receivable Current 138,338 149,147 120,009 Arrears 46,379 87,811 90,948 (20,000)(10.000)(10,000)Allowance **Receivable From Other Governments** 0 0 0 0 0 0 Loans Receivable Trade and Other Receivables 2,165,561 503.258 260,760 **Debt Charges Recoverable** 0 0 0 Inventories Held for Resale Land 238,411 69,526 70,748 Other 0 0 0 865.803 866.885 843,543 Long Term Investments 0 0 0 Other Current Assets 0 0 0 Other Long Term Assets **Total Financial Assets** \$8,913,415 \$10,022,556 \$7,635,185 Liabilities \$0 \$0 \$0 **Temporary Loans Payable** Payable to Other Governments 0 0 0 224,952 123,829 86,436 Accounts Payable & Accrued Liabilities **Deposit Liabilities** 125 50,125 45,125 **Deferred Revenue** 1,331,341 2,623,061 1,024,946 Long Term Debt 304.862 415.380 519.897 Other Current Liabilities 0 0 0 0 0 0 Other Long Term Liabilities **Total Liabilities** \$3,212,395 \$1,676,404 \$1,861,280 \$7,052,135 \$6,810,161 \$5,958,781 Net Financial Assets (Net Debt) **Non-Financial Assets Tangible Capital Assets** \$14,866,105 \$10,499,109 \$10,861,969 Inventory for Consumption 0 0 0 34,874 16,486 Prepaid Expenses 21,461 **Total Non-Financial Assets** \$14,974,457 \$10,589,073 \$10,956,908 Accumulated Surplus \$22,026,592 \$17,399,234 \$16,915,689

The Municipal Profiles are a compilation of statistical, financial, and other information about municipalities in the Province of Alberta. The information is based on reports submitted and data made available to Alberta Municipal Affairs as of today. The Ministry is not responsible for the accuracy of the information. Users are encouraged to verify the accuracy of the information contained in the Municipal Profiles before relving on it

Municipal Code: 0017



Created on 5/3/2024 12:52:14PM

Town of Bassano		Mu	inicipal Code: 0017
	<u>2021</u>	<u>2020</u>	<u>2019</u>
Accumulated Surplus			
Unrestricted Surplus	1,895,282	1,590,039	1,414,074
Restricted Surplus	5,570,067	5,725,466	5,159,543
Equity in Tangible Capital Assets	14,561,243	10,083,729	10,342,072

	<u>2021</u>	<u>2020</u>	<u>2019</u>
Debt Limit Information			
Debt limit	4,980,167	4,415,414	4,465,299
Actual debt	304,862	415,380	519,897
Debt servicing limit	830,028	735,902	744,217
Actual servicing	132,495	132,495	132,495
Education Taxes	335,545	327,980	327,243



# Property Tax Rates Profile

Created on 5/3/2024 12:53:30PM

# Town of Bassano

Municipal Code: 0017

### Property Tax Rates (expressed in mills)

2022	<u>Residential/</u> <u>Farmland</u>	Non-Residential
Municipal Tax Rate	10.5752	17.1243
Education - Alberta School Foundation Fund Tax Rate	2.5304	3.7239
Allowance For Non-Collection of Requisitioned Taxes	0	0
Seniors Lodge Accommodation Tax Rate	0.1034	0.1034

2021	<u>Residential/</u> <u>Farmland</u>	<u>Non-Residential</u>
Municipal Tax Rate	10.7990	17.2907
Education - Alberta School Foundation Fund Tax Rate	2.7513	3.8880
Allowance For Non-Collection of Requisitioned Taxes	0	0
Seniors Lodge Accommodation Tax Rate	0.0974	0.0974

2020	<u>Residential/</u> <u>Farmland</u>	Non-Residential
Municipal Tax Rate	10.0210	17.0670
Education - Alberta School Foundation Fund Tax Rate	2.5411	3.8120
Allowance For Non-Collection of Requisitioned Taxes	0	0
Seniors Lodge Accommodation Tax Rate	0.0875	0.0875

Aberta Government

### Assessment Profile

Created on 5/3/2024 12:54:52PM

Town of Bassano		1	Municipal Code: 0017
	<u>2024</u>	<u>2023</u>	<u>2022</u>
Equalized Assessment			
Residential	\$91,288,579	\$87,218,493	\$82,164,363
Farmland	98,090	98,090	98,090
Non-residential	27,359,244	25,823,823	25,107,462
Non-residential linear	2,931,560	2,728,430	2,617,580
Non-residential railway	0	0	0
Non-res. co-generating M&E	0	0	0
Machinery and equipment	3,094,550	2,961,990	2,937,070
Total _	\$124,772,023	\$118,830,826	\$112,924,565
Equalized municipal tax rates*	0	0	0.0119
* The formula is to divide prior year's Municipal	Property Taxes by current y	vear's Total Equalized Ass	essment
Assessment Statistics			
Total assessment services cost	\$0	\$0	\$0
Number of Asst. Complaints Heard by Assessment Review Board	0	0	0

Govern	iment		Location and History Profile Created on 5/3/2024 12:47:09PM		
Town of	fBeave	erlodg	e		Municipal Code: 00
Location D	escriptio	ı	View Location Map (url to the pdf location	map)	
Twp	Rge	Mer		Longitude	Latitude
70	10	W6		119°26'	55°13'
Incorporati	nbour: Co on Histor	y.	Grande Prairie No. 1		
Rural neigl Incorporati <u>Municipal E</u>	nbour: Co on Histor Boundary	<b>y</b> Docume	Grande Prairie No. 1 <u>nt Search</u> (url to search results page of Anr		
Rural neigl Incorporati <u>Municipal E</u> <u>Status</u> :	nbour: Co on Histor Boundary Tow	<b>y</b> Docume	nt Search (url to search results page of Anr	Effective Date:	January 24, 1956
Rural neigl Incorporati <u>Municipal E</u> <u>Status</u> : <u>Authority</u> :	nbour: Co on Histor Boundary Tow Orde	<b>y</b> Docume n er in Cou	<u>nt Search</u> (url to search results page of Anr uncil 77/56		January 24, 1956 January 24, 1956
Rural neigl Incorporati <u>Municipal E</u> <u>Status</u> : <u>Authority</u> : <u>Gazette</u> :	nbour: Co on Histor Boundary Tow Orde Mar	y Docume n er in Cou 15, 195	<u>nt Search</u> (url to search results page of Anr uncil 77/56 5, p. 404	Effective Date:	•
Rural neigl Incorporati <u>Municipal E</u> <u>Status</u> : <u>Authority</u> :	nbour: Co on Histor Boundary Tow Orde Mar	y Docume n er in Cou 15, 195	<u>nt Search</u> (url to search results page of Anr uncil 77/56	Effective Date:	•
Rural neigl Incorporati <u>Municipal E</u> <u>Status</u> : <u>Authority</u> : <u>Gazette</u> :	nbour: Co on Histor Boundary Tow Orde Mar	<b>y</b> Docume n er in Cou 15, 195 ned as t	<u>nt Search</u> (url to search results page of Anr uncil 77/56 5, p. 404	Effective Date:	•
Rural neigl Incorporati <u>Municipal E</u> <u>Status</u> : <u>Authority</u> : <u>Gazette</u> : <u>Comments</u>	nbour: Co on Histor Boundary Tow Orda Mar :: Forr Villa	<b>y</b> Docume n er in Cou 15, 195 ned as t	<u>nt Search</u> (url to search results page of Anr uncil 77/56 6, p. 404 ne Town of Beaverlodge.	Effective Date: Authority Date:	January 24, 1956
Rural neigl Incorporati <u>Municipal E</u> <u>Status</u> : <u>Authority</u> : <u>Gazette</u> : <u>Comments</u> <u>Status</u> :	nbour: Co on Histor Boundary Tow Orde Mar :: Forr Villa Mini	<b>y</b> Docume n er in Cou 15, 195 ned as t ge sterial C	<u>nt Search</u> (url to search results page of Anr uncil 77/56 6, p. 404 ne Town of Beaverlodge.	Effective Date: Authority Date: Effective Date:	January 24, 1956 July 31, 1929



### **Contacts Profile**

Created on 5/3/2024 12:49:03PM

### Town of Beaverlodge

#### Web Site: www.beaverlodge.ca Email: town@beaverlodge.ca

### Hours of Operation:

9:00am-5:00pm Mon-Fri

#### Mavor

Gary Rycroft Email: grycroft@beaverlodge.ca

#### Councillors

Cyndi Corbett Judy Kokotilo-Bekkerus Hugh Graw Calvin Mosher **Ryier Hommy** Cody Moulds

#### **Chief Administrative Officer**

Jeff Johnston Email: jjohnston@beaverlodge.ca

#### **MLA & Constituency**

Ron Wiebe, Grande Prairie-Wapiti

The Municipal Profiles are a compilation of statistical, financial, and other information about municipalities in the Province of Alberta . The information is based on reports submitted and data made available to Alberta Municipal Affairs as of today. The Ministry is not responsible for the accuracy of the information. Users are encouraged to verify the accuracy of the information contained in the Municipal Profiles before relvina on it 1

Municipal Code: 0021

PO Box 30 Beaverlodge, AB T0H 0C0 Phone: 780-354-2201 Fax: 780-354-2207



### Statistics Profile Created on 5/3/2024 12:50:49PM

## Town of Beaverlodge

Municipal Code:0021

#### Membership in regional services commissions

(None)

	<u>2021</u>	<u>2020</u>	<u>2019</u>	<u>2018</u>	<u>2017</u>
Population			2,465	2,465	2,465
Total Full-Time Municipal Positions	22	22	19	19	17
Total Area of Municipality (Hectares)	534.0	534.0	534.0	528.0	528.0
Number of Hamlets (Specialized Municipalities & Municipal Districts Only)					
Length of all Open Roads Maintained (Kilometers)	36.00	36.00	36.00	36.00	36.00
Water Mains Length (Kilometers)	33.00	33.00	33.00	33.00	33.00
Wastewater Mains Length (Kilometers)	25.00	25.00	25.00	25.00	25.00
Storm Drainage Mains Length (Kilometers)	2.00	2.00	2.00	2.00	2.00
Number of Residences (Summer Villages Only)					
Number of Dwelling Units	1,167	1,166	1,161	1,152	1,147



Created on 5/3/2024 12:52:14PM

### Town of Beaverlodge

2021 2020 <u>2019</u> Assets \$6,130,813 \$3,065,986 \$1,494,966 Cash and Temporary Investments Taxes & Grants in Place of Taxes Receivable Current 181,928 121,134 138,278 Arrears 83,649 228,275 150,137 0 0 0 Allowance 233,705 338,259 **Receivable From Other Governments** 1,726,442 0 Loans Receivable 0 0 344,780 Trade and Other Receivables 371,756 266,154 **Debt Charges Recoverable** 0 0 0 Inventories Held for Resale Land 32,449 0 0 Other 0 0 0 6,346 0 0 Long Term Investments 0 6.346 6,346 Other Current Assets Other Long Term Assets 20,947 22,497 23,692 **Total Financial Assets** \$7,061,593 \$4,127,277 \$3,806,015 Liabilities \$0 \$0 \$0 **Temporary Loans Payable** Payable to Other Governments 0 0 0 757,357 535,350 914,579 Accounts Payable & Accrued Liabilities **Deposit Liabilities** 10,272 7,858 7,545 **Deferred Revenue** 1,069,452 355,614 966,628 Long Term Debt 7,165,738 5,666,621 5,897,676 Other Current Liabilities 0 0 0 54,403 41,921 Other Long Term Liabilities 0 **Total Liabilities** \$9,023,940 \$6,619,846 \$7,828,349 \$(1,962,347) \$(2,492,569) \$(4,022,334) Net Financial Assets (Net Debt) **Non-Financial Assets Tangible Capital Assets** \$30,809,312 \$30,371,500 \$31,137,111 Inventory for Consumption 0 0 0 Prepaid Expenses 2,773 2,772 2,772 **Total Non-Financial Assets** \$30,812,085 \$30,374,272 \$31,139,883 Accumulated Surplus \$27,881,703 \$27,117,549 <u>\$28,849,738</u>

The Municipal Profiles are a compilation of statistical, financial, and other information about municipalities in the Province of Alberta. The information is based on reports submitted and data made available to Alberta Municipal Affairs as of today. The Ministry is not responsible for the accuracy of the information. Users are encouraged to verify the accuracy of the information contained in the Municipal Profiles before relving on it

Municipal Code: 0021



Created on 5/3/2024 12:52:14PM

Town of Beaverlodge         Municipal Co			unicipal Code: 0021
Accumulated Surplus	<u>2021</u>	<u>2020</u>	<u>2019</u>
Unrestricted Surplus	2,682,222	1,173,403	(46,095)
Restricted Surplus	2,523,942	2,003,421	1,924,209
Equity in Tangible Capital Assets	23,643,574	24,704,879	25,239,435

	<u>2021</u>	<u>2020</u>	<u>2019</u>
Debt Limit Information			
Debt limit	9,704,946	10,616,166	10,140,744
Actual debt	7,165,738	5,666,621	5,897,676
Debt servicing limit	1,617,491	1,769,361	1,690,124
Actual servicing	598,512	463,871	463,871
Education Taxes	817,457	828,141	816,497



## Property Tax Rates Profile

Created on 5/3/2024 12:53:30PM

### Town of Beaverlodge

Municipal Code: 0021

### Property Tax Rates (expressed in mills)

2022	<u>Residential/</u> <u>Farmland</u>	<u>Non-Residential</u>
Municipal Tax Rate	9.2475	17.5563
Education - Alberta School Foundation Fund Tax Rate	2.7011	4.1056
Allowance For Non-Collection of Requisitioned Taxes	0	0
Seniors Lodge Accommodation Tax Rate	0.0493	0.0493

2021	<u>Residential/</u> <u>Farmland</u>	<u>Non-Residential</u>
Municipal Tax Rate	9.2475	17.5566
Education - Alberta School Foundation Fund Tax Rate	2.6184	4.0144
Allowance For Non-Collection of Requisitioned Taxes	0	0
Seniors Lodge Accommodation Tax Rate	0.0464	0.0464

2020	<u>Residential/</u> <u>Farmland</u>	Non-Residential
Municipal Tax Rate	9.2475	17.5563
Education - Alberta School Foundation Fund Tax Rate	2.5840	3.9981
Allowance For Non-Collection of Requisitioned Taxes	0	0
Seniors Lodge Accommodation Tax Rate	0.0480	0.0480

### **Assessment Profile**

1berta

Government

Created on 5/3/2024 12:54:52PM

Town of Beaverlodge			Municipal Code: 0021
	<u>2024</u>	<u>2023</u>	<u>2022</u>
Equalized Assessment			
Residential	\$233,021,001	\$223,074,156	\$222,213,854
Farmland	58,200	58,200	58,200
Non-residential	60,645,387	58,204,860	61,252,737
Non-residential linear	4,321,740	4,065,290	3,963,600
Non-residential railway	0	0	0
Non-res. co-generating M&E	0	0	0
Machinery and equipment	657,800	718,640	718,390
Total =	\$298,704,128	\$286,121,146	\$288,206,781
Equalized municipal tax rates*	0	0	0.0109
* The formula is to divide prior year's Municipal	Property Taxes by current y	year's Total Equalized Ass	sessment
Assessment Statistics			
Total assessment services cost	\$0	\$0	\$0
Number of Asst. Complaints Heard by Assessment Review Board	0	0	0

Albe Govern	iment		Location and History Profile Created on 5/3/2024 12:47:09PM		
Town o	f Bentle	y			Municipal Code: 00
Location D	escription		<u>View Location Map</u> (url to the pdf location map)		
Twp	Rge	Mer		Longitude	Latitude
		W5		114°4'	52°28'
Incorporati	on History	combe C			
Rural neig Incorporati Municipal E	nbour: Lac on History Boundary D	combe C	nt <u>Search</u> (url to search results page of Annexation	on PDF's)	laguage 01, 0004
Rural neig Incorporati <u>Municipal E</u> <u>Status</u> :	nbour: Lac on History Boundary D Town	combe C	nt <u>Search</u> (url to search results page of Annexation	on PDF's) ctive Date:	January 01, 2001
Rural neig Incorporati <u>Municipal E</u> <u>Status</u> : <u>Authority</u> :	nbour: Lac on History Boundary D Town Orde	combe C	n <u>t Search</u> (url to search results page of Annexation <u>Effec</u> ncil 353/2000 <u>Auth</u>	on PDF's)	January 01, 2001 September 06, 2000
Rural neig Incorporati <u>Municipal E</u> <u>Status</u> : <u>Authority</u> : <u>Gazette</u> :	nbour: Lac on History Boundary D Town Orde Mar	r in Cou	nt <u>Search</u> (url to search results page of Annexation	on PDF's) ctive Date:	•
Rural neig Incorporati <u>Municipal E</u> <u>Status</u> : <u>Authority</u> : <u>Gazette</u> : <u>Comments</u>	nbour: Lac on History Boundary D Town Orde Mar :: Incor	r in Cou 15, 2001	nt <u>Search</u> (url to search results page of Annexation Effect ncil 353/2000 <u>Auth</u> I, p. 577 as the Town of Bentley.	on PDF's) ctive Date: nority Date:	September 06, 2000
Rural neig Incorporati <u>Municipal E</u> <u>Status</u> :	nbour: Lac on History Boundary D Town Orde Mar : Incor Villag	r in Cou 15, 2001	nt <u>Search</u> (url to search results page of Annexation Effect ncil 353/2000 <u>Auth</u> I, p. 577 as the Town of Bentley. <u>Effec</u>	on PDF's) ctive Date:	•
Rural neig Incorporati <u>Municipal E</u> <u>Status</u> : <u>Authority</u> : <u>Gazette</u> : <u>Comments</u> <u>Status</u> :	nbour: Lac on History Boundary D Town Orde Mar : Incor Villag Minis	r in Cou 15, 2001 porated	nt Search (url to search results page of Annexation Effect ncil 353/2000 Auth I, p. 577 as the Town of Bentley. Effect rder Auth	on PDF's) ctive Date: nority Date: ctive Date:	September 06, 2000 March 17, 1915

The Municipal Profiles are a compilation of statistical, financial, and other information about municipalities in the Province of Alberta. The information is based on reports submitted and data made available to Alberta Municipal Affairs as of today. The Ministry is not responsible for the accuracy of the information. Users are encouraged to verify the accuracy of the information contained in the Municipal Profiles before relving on it



### **Contacts Profile**

Created on 5/3/2024 12:49:03PM

## Town of Bentley

Web Site: <u>www.townofbentley.ca</u> Email: info@townofbentley.ca

#### Hours of Operation:

8:00am-3:00pm Mon-Fri

#### Mayor

Greg Rathjen Email: grathjen@bentleycouncil.ca

#### Councillors

Lenore Eastman Brenda Valiquette Dale Grimsdale

Pamela Hansen

#### **Chief Administrative Officer**

Marc Fortais Email: mfortais@townofbentley.ca

#### MLA & Constituency

Honourable Jason Nixon, Rimbey-Rocky Mountain House-Sundre

The Municipal Profiles are a compilation of statistical, financial, and other information about municipalities in the Province of Alberta. The information is based on reports submitted and data made available to Alberta Municipal Affairs as of today. The Ministry is not responsible for the accuracy of the information. Users are encouraged to verify the accuracy of the information contained in the Municipal Profiles before relying on it

Municipal Code: 0024

PO Box 179 Bentley, AB T0C 0J0 Phone: 403-748-4044 Fax: 403-748-3213



# Statistics Profile

Created on 5/3/2024 12:50:49PM

### Town of Bentley

Municipal Code:0024

### Membership in regional services commissions

Lacombe Regional Waste Services Commission

	<u>2021</u>	<u>2020</u>	<u>2019</u>	<u>2018</u>	<u>2017</u>
Population			1,078	1,078	1,078
Total Full-Time Municipal Positions	8	8	8	8	8
Total Area of Municipality (Hectares)	247.0	247.0	247.0	247.9	247.9
Number of Hamlets (Specialized Municipalities & Municipal Districts Only)					
Length of all Open Roads Maintained (Kilometers)	15.35	15.35	15.35	15.35	15.35
Water Mains Length (Kilometers)	8.17	8.17	8.17	7.50	7.50
Wastewater Mains Length (Kilometers)	8.26	8.26	8.26	8.00	8.00
Storm Drainage Mains Length (Kilometers)	3.20	3.20	3.20		
Number of Residences (Summer Villages Only)					
Number of Dwelling Units	427	427	427	427	427

lberta Government

Created on 5/3/2024 12:52:14PM

## Town of Bentley

Assets	<u>2021</u>	<u>2020</u>	<u>2019</u>
	\$1,190,162	\$1,541,416	\$1,069,312
Cash and Temporary Investments Taxes & Grants in Place of Taxes Receivable	φ1,190,102	φ1,341,410	ψ1,009,512
Current	114,046	143,862	153,091
Arrears	98,144	74,882	69,106
Allowance	00,144	0	00,100
Receivable From Other Governments	0	0	0
Loans Receivable	0	0	0
Trade and Other Receivables	182,292	140,911	231,888
Debt Charges Recoverable	0	0	0
Inventories Held for Resale	-		-
Land	0	0	0
Other	0	0	0
Long Term Investments	0	0	0
Other Current Assets	0	0	0
Other Long Term Assets	0	0	0
 Total Financial Assets	\$1,584,644	\$1,901,071	\$1,523,397
Liabilities —			
Temporary Loans Payable	\$0	\$0	\$0
Payable to Other Governments	0	0	0
Accounts Payable & Accrued Liabilities	226,110	205,311	298,575
Deposit Liabilities	0	0	900
Deferred Revenue	135,718	346,418	16,381
Long Term Debt	576,433	953,459	1,322,422
Other Current Liabilities	0	0	0
Other Long Term Liabilities	62,988	62,988	62,988
Total Liabilities	\$1,001,249	\$1,568,176	\$1,701,266
Net Financial Assets (Net Debt)	\$583,395	\$332,895	\$(177,869)
Non-Financial Assets			
Tangible Capital Assets	\$14,306,993	\$13,871,884	\$14,132,909
Inventory for Consumption	10,000	10,000	10,000
Prepaid Expenses	60,922	55,851	58,661
Total Non-Financial Assets	\$15,041,915	\$14,594,735	\$15,063,171
Accumulated Surplus	\$15,625,310	\$14,927,630	\$14,885,302

The Municipal Profiles are a compilation of statistical, financial, and other information about municipalities in the Province of Alberta. The information is based on reports submitted and data made available to Alberta Municipal Affairs as of today. The Ministry is not responsible for the accuracy of the information. Users are encouraged to verify the accuracy of the information contained in the Municipal Profiles before reliving on it

Municipal Code: 0024



Created on 5/3/2024 12:52:14PM

Town of Bentley		Μι	unicipal Code: 0024
	<u>2021</u>	<u>2020</u>	<u>2019</u>
Accumulated Surplus			
Unrestricted Surplus	84,380	918	168,344
Restricted Surplus	1,526,274	1,589,308	1,441,925
Equity in Tangible Capital Assets	14,014,656	13,337,404	13,275,033

	<u>2021</u>	<u>2020</u>	<u>2019</u>
Debt Limit Information			
Debt limit	3,738,179	2,542,788	3,832,365
Actual debt	576,625	953,459	1,322,422
Debt servicing limit	623,030	635,697	638,728
Actual servicing	259,200	408,152	414,661
Education Taxes	287,580	287,620	286,639



## Property Tax Rates Profile

Created on 5/3/2024 12:53:30PM

### Town of Bentley

Municipal Code: 0024

### Property Tax Rates (expressed in mills)

2022	<u>Residential/</u> <u>Farmland</u>	Non-Residential
Municipal Tax Rate	10.6366	14.3384
Education - Alberta School Foundation Fund Tax Rate	2.7204	3.8355
Allowance For Non-Collection of Requisitioned Taxes	0	0
Seniors Lodge Accommodation Tax Rate	0.0627	0.0627

2021	<u>Residential/</u> Farmland	<u>Non-Residential</u>
Municipal Tax Rate	10.4816	14.6157
Education - Alberta School Foundation Fund Tax Rate	2.5823	3.8486
Allowance For Non-Collection of Requisitioned Taxes	0	0
Seniors Lodge Accommodation Tax Rate	0.0621	0.0621

2020	<u>Residential/</u> <u>Farmland</u>	Non-Residential
Municipal Tax Rate	10.5315	14.5602
Education - Alberta School Foundation Fund Tax Rate	2.6246	3.8086
Allowance For Non-Collection of Requisitioned Taxes	0	0
Seniors Lodge Accommodation Tax Rate	0.0628	0.0628

Aberta Government

### Assessment Profile

Created on 5/3/2024 12:54:53PM

Town of Bentley			Municipal Code: 0024
	<u>2024</u>	<u>2023</u>	<u>2022</u>
Equalized Assessment			
Residential	\$97,758,250	\$90,752,622	\$92,304,500
Farmland	52,000	53,430	53,430
Non-residential	13,783,470	12,823,600	12,608,191
Non-residential linear	1,486,320	1,407,050	1,386,970
Non-residential railway	0	0	0
Non-res. co-generating M&E	0	0	0
Machinery and equipment	365,000	376,770	383,780
Total =	\$113,445,040	\$105,413,472	\$106,736,871
Equalized municipal tax rates*	0	0	0.0109
* The formula is to divide prior year's Municipal	Property Taxes by current y	vear's Total Equalized Ass	essment
Assessment Statistics			
Total assessment services cost	\$0	\$0	\$0
Number of Asst. Complaints Heard by Assessment Review Board	0	0	0

Gove	erta		Location and History Pro Created on 5/3/2024 12:47:10Pl		
Town	of Black	falds			Municipal Code: 0
Location	Description	n	View Location Map (url to the pdf lo	ocation map)	
<b>Twp</b> 39	<b>Rge</b> 27	Mer W4		Longitude 113°47'	Latitude 52°23'
ncorpor	ighbour: La ation Histor	у	·		
Incorpor Municipa	ation Histor	<b>'y</b> Docume	County nt Search (url to search results page		April 01 1090
Incorpor <u>Municipa</u> <u>Status</u> :	ation Histor al Boundary Tow	<b>'y</b> Docume n	nt Search (url to search results page	Effective Date:	April 01, 1980
Incorpor <u>Municipa</u> <u>Status</u> : Authorit	ation Histor al Boundary Tow <u>y</u> : Orde	<b>'y</b> Docume n er in Cou	nt Search (url to search results page uncil 125/80		April 01, 1980 February 06, 1980
Incorpor <u>Municipa</u> <u>Status</u> : <u>Authorit</u> <u>Gazette</u> :	Tow Tow Teb Feb	<b>'y</b> Docume n er in Cou 29, 198(	nt Search (url to search results page uncil 125/80	Effective Date:	-
Incorpor <u>Municipa</u> <u>Status</u> : <u>Authorit</u> <u>Gazette</u> : <u>Commer</u>	Tow Tow Teb Feb	<b>'y</b> Docume n er in Cou 29, 1980 ned as th	nt <u>Search</u> (url to search results page uncil 125/80 0 p. 582	Effective Date:	-
Incorpor	tation Histor al Boundary Tow Υ: Orde Feb nts: Forr Villa	<b>y</b> Docume n er in Cou 29, 1980 ned as th ge	nt <u>Search</u> (url to search results page uncil 125/80 0 p. 582	Effective Date: Authority Date:	February 06, 1980
Incorpor <u>Municipa</u> <u>Status</u> : <u>Authorit</u> <u>Gazette</u> : <u>Commer</u> <u>Status</u> :	tation Histor Al Boundary Tow Y: Orde Feb <u>hts</u> : Forr Villa Y: Orde	<b>y</b> Docume n er in Cou 29, 1980 ned as th ge	nt Search (url to search results page uncil 125/80 0 p. 582 he Town of Blackfalds.	Effective Date: Authority Date: Effective Date:	February 06, 1980 June 17, 1904



### **Contacts Profile**

Created on 5/3/2024 12:49:04PM

### Town of Blackfalds

#### Web Site: <u>www.blackfalds.ca</u> Email: info@blackfalds.com

#### Hours of Operation: 8:30am-4:30pm Mon-Fri

Mayor Jamie Hoover Email: jhoover@blackfalds.com

#### Councillors

Marina Appel Jim Sands Edna Coulter Laura Svab Brenda Dennis Vacant

#### **Chief Administrative Officer**

Kim Isaak Email: kisaak@blackfalds.ca

#### MLA & Constituency

Jennifer Johnson, Lacombe-Ponoka

The Municipal Profiles are a compilation of statistical, financial, and other information about municipalities in the Province of Alberta. The information is based on reports submitted and data made available to Alberta Municipal Affairs as of today. The Ministry is not responsible for the accuracy of the information. Users are encouraged to verify the accuracy of the information contained in the Municipal Profiles before relying on it

Municipal Code: 0031

PO Box 220 Blackfalds, AB T0M 0J0 **Phone:** 403-885-4677 **Fax:** 403-885-4610



### Statistics Profile Created on 5/3/2024 12:50:50PM

Town of Blackfalds

Municipal Code:0031

### Membership in regional services commissions

North Red Deer Regional Wastewater Services Commission

North Red Deer River Water Services Commission

	<u>2021</u>	<u>2020</u>	<u>2019</u>	<u>2018</u>	<u>2017</u>
Population			10,125	10,125	9,916
Total Full-Time Municipal Positions	77	78	70	66	64
Total Area of Municipality (Hectares)	1,690.0	1,690.0	1,690.0	1,689.2	1,689.2
Number of Hamlets (Specialized Municipalities & Municipal Districts Only)					
Length of all Open Roads Maintained (Kilometers)	91.87	91.87	91.87	91.87	91.60
Water Mains Length (Kilometers)	80.01	72.75	70.95	70.95	70.70
Wastewater Mains Length (Kilometers)	75.08	66.35	66.35	66.35	62.30
Storm Drainage Mains Length (Kilometers)	44.24	42.34	41.65	41.65	41.40
Number of Residences (Summer Villages Only)					
Number of Dwelling Units	4,337	4,337	4,337	4,337	4,337



Created on 5/3/2024 12:52:15PM

### Town of Blackfalds

<u>2021</u> 2020 <u>2019</u> Assets \$21,640,784 \$23,880,038 \$11,181,496 Cash and Temporary Investments Taxes & Grants in Place of Taxes Receivable Current 507,549 574,009 530.658 Arrears 96,310 4,276 16,259 0 0 0 Allowance 0 0 0 **Receivable From Other Governments** 0 0 0 Loans Receivable 5,098,059 Trade and Other Receivables 3,743,149 1,963,793 **Debt Charges Recoverable** 0 0 0 Inventories Held for Resale Land 0 0 0 Other 0 0 0 8,502,424 8,407,178 238,455 Long Term Investments 0 0 16,274,333 Other Current Assets 0 Other Long Term Assets 0 0 **Total Financial Assets** \$30,204,994 \$35,845,126 \$36,608,650 Liabilities \$0 \$0 \$0 **Temporary Loans Payable** Payable to Other Governments 0 0 0 5,019,348 3,795,562 1,369,281 Accounts Payable & Accrued Liabilities **Deposit Liabilities** 602,510 519,249 739,163 **Deferred Revenue** 4,228,101 3,737,662 230,962 Long Term Debt 22,363,756 13,811,067 7,337,802 Other Current Liabilities 0 411,299 297,362 Other Long Term Liabilities 337,523 0 0 **Total Liabilities** \$22,160,902 \$10,088,507 \$32,551,238 \$3,293,888 \$14,447,748 \$20,116,487 Net Financial Assets (Net Debt) **Non-Financial Assets** \$188,061,621 \$170,575,093 \$156,263,192 **Tangible Capital Assets** Inventory for Consumption 266.029 229,614 271,052 Prepaid Expenses 73,994 25,592 217,003 **Total Non-Financial Assets** \$188,401,644 \$170,830,299 \$156,751,247 **Accumulated Surplus** \$191,695,532 \$185,278,047 \$176,867,734

The Municipal Profiles are a compilation of statistical, financial, and other information about municipalities in the Province of Alberta. The information is based on reports submitted and data made available to Alberta Municipal Affairs as of today. The Ministry is not responsible for the accuracy of the information. Users are encouraged to verify the accuracy of the information contained in the Municipal Profiles before relving on it

Municipal Code: 0031



Created on 5/3/2024 12:52:15PM

Town of Blackfalds		Ν	lunicipal Code: 0031
	<u>2021</u>	<u>2020</u>	<u>2019</u>
Accumulated Surplus			
Unrestricted Surplus	4,291,026	5,399,360	2,916,805
Restricted Surplus	21,706,641	23,114,661	25,025,539
Equity in Tangible Capital Assets	165,697,865	156,764,026	148,925,390

	<u>2021</u>	<u>2020</u>	<u>2019</u>
Debt Limit Information			
Debt limit	36,416,240	36,573,015	37,393,806
Actual debt	22,363,756	13,811,067	7,337,802
Debt servicing limit	6,069,373	6,095,503	6,232,301
Actual servicing	1,768,350	2,259,402	1,832,044
Education Taxes	3,545,942	3,566,681	3,657,663



## Property Tax Rates Profile

Created on 5/3/2024 12:53:30PM

## Town of Blackfalds

Municipal Code: 0031

### Property Tax Rates (expressed in mills)

2022	<u>Residential/</u> <u>Farmland</u>	<u>Non-Residential</u>
Municipal Tax Rate	8.3050	10.7993
Education - Alberta School Foundation Fund Tax Rate	2.6464	3.5461
Allowance For Non-Collection of Requisitioned Taxes	0	0
Seniors Lodge Accommodation Tax Rate	0.0605	0.0605

2021	<u>Residential/</u> <u>Farmland</u>	<u>Non-Residential</u>
Municipal Tax Rate	8.6045	10.7613
Education - Alberta School Foundation Fund Tax Rate	2.6483	4.1932
Allowance For Non-Collection of Requisitioned Taxes	0	0
Seniors Lodge Accommodation Tax Rate	0.0643	0.0643

2020	<u>Residential/</u> <u>Farmland</u>	Non-Residential
Municipal Tax Rate	8.1852	9.9652
Education - Alberta School Foundation Fund Tax Rate	2.7045	3.3206
Allowance For Non-Collection of Requisitioned Taxes	0	0
Seniors Lodge Accommodation Tax Rate	0.0620	0.0620

### **Assessment Profile**

1berta

Government

Created on 5/3/2024 12:54:53PM

Town of Blackfalds			Municipal Code: 0031
	<u>2024</u>	<u>2023</u>	<u>2022</u>
Equalized Assessment			
Residential	\$1,274,104,455	\$1,183,842,334	\$1,139,669,576
Farmland	83,010	83,010	83,010
Non-residential	147,191,757	136,748,768	138,352,569
Non-residential linear	15,556,820	14,915,150	14,360,650
Non-residential railway	0	0	0
Non-res. co-generating M&E	0	0	0
Machinery and equipment	7,459,290	7,010,650	6,923,900
Total	\$1,444,395,332	\$1,342,599,912	\$1,299,389,705
Equalized municipal tax rates*	0	0	0.0089
* The formula is to divide prior year's Municipa	al Property Taxes by current	' year's Total Equalized As	ssessment
Assessment Statistics			
Total assessment services cost	\$0	\$0	\$0
Number of Asst. Complaints Heard by Assessment Review Board	0	0	0

Gove	entaj rnment		ocation and History Profile reated on 5/3/2024 12:47:10PM	
Town	of Bon A	Accord		Municipal Code: 00
_ocation	Descriptio	n <u>\</u>	/iew Location Map (url to the pdf location map)	
qwī	Rge	Mer	Longitude	Latitude
56	23	W4	113°25'	53°50'
ncorpora	ghbour: St	ry		
ncorpora Municipal	ation Histo	ry Document	Search (url to search results page of Annexation PDF's)	
Incorpora <u>Municipal</u> <u>Status</u> :	ation Histo Boundary Tow	ry Document	<u>Search</u> (url to search results page of Annexation PDF's) <u>Effective Date</u> :	November 20, 1979
Incorpora <u>Municipal</u> <u>Status</u> : Authority	ation Histo Boundary Tow <u>r</u> : Ord	ry Document /n er in Cound	<u>Search</u> (url to search results page of Annexation PDF's) <u>Effective Date</u> : cil 1029/79 <u>Authority Date</u> :	November 20, 1979 November 07, 1979
Incorpora Municipal Status: Authority Gazette:	ation Histo Boundary Tow <u>/</u> : Ord Nov	ry Document /n er in Cound / 30, 1979,	<u>Search</u> (url to search results page of Annexation PDF's) <u>Effective Date</u> : cil 1029/79 p. 3838	,
Incorpora Municipal Status: Authority Gazette:	ation Histo Boundary Tow <u>/</u> : Ord Nov	ry Document /n er in Cound / 30, 1979,	<u>Search</u> (url to search results page of Annexation PDF's) <u>Effective Date</u> : cil 1029/79 <u>Authority Date</u> :	,
Incorpora <u>Municipal</u> <u>Status</u> : <u>Authority</u> <u>Gazette</u> : <u>Commen</u>	ation Histo Boundary Tow <u>/</u> : Ord Nov	ry Document /n er in Cound / 30, 1979, med as the	<u>Search</u> (url to search results page of Annexation PDF's) <u>Effective Date</u> : cil 1029/79 p. 3838	,
Incorpora	ation Histo Boundary Tow <u>(</u> : Ord Nov <u>ts</u> : Forn Villa	ry Document /n er in Cound / 30, 1979, med as the	Search (url to search results page of Annexation PDF's) Effective Date: in 1029/79 p. 3838 Town of Bon Accord. Effective Date: Effective Date:	November 07, 1979
Incorpora <u>Municipal</u> <u>Status</u> : <u>Authority</u> <u>Gazette</u> : <u>Commen</u> <u>Status</u> :	ation Histo Boundary Tow <u>r</u> : Ord Nov <u>ts</u> : Forn Villa <u>r</u> : Min	ry Document /n er in Cound / 30, 1979, med as the	<u>Search</u> (url to search results page of Annexation PDF's) <u>Effective Date</u> : Authority Date: P. 3838 Town of Bon Accord. <u>Effective Date</u> : <u>Authority Date</u> : <u>Authority Date</u> :	November 07, 1979 January 01, 1964



### **Contacts Profile**

Created on 5/3/2024 12:49:04PM

Town of Bon Accord

#### Web Site: www.bonaccord.ca Email: info@bonaccord.ca

Hours of Operation: 8:00am-4:00pm Mon-Fri

#### Mavor Brian Holden

Email: bholden@bonaccord.ca

#### Councillors

Lynn Bidney Tanya May

Lacey Laing

Timothy J. Larson

#### **Chief Administrative Officer**

Jodi Brown Email: CAO@bonaccord.ca

#### **MLA & Constituency**

Honourable Dale Nally, Morinville-St. Albert

The Municipal Profiles are a compilation of statistical, financial, and other information about municipalities in the Province of Alberta . The information is based on reports submitted and data made available to Alberta Municipal Affairs as of today. The Ministry is not responsible for the accuracy of the information. Users are encouraged to verify the accuracy of the information contained in the Municipal Profiles before relvina on it 1

Municipal Code: 0034

PO Box 779 Bon Accord, AB T0A 0K0 Phone: 780-921-3550 Fax: 780-921-3585



Statistics Profile Created on 5/3/2024 12:50:50PM

### Town of Bon Accord

Municipal Code:0034

#### Membership in regional services commissions

Alberta Capital Region Wastewater Commission

Capital Region Assessment Services Commission

#### Capital Region Northeast Water Services Commission

Roseridge Waste Management Services Commission

	<u>2021</u>	<u>2020</u>	<u>2019</u>	<u>2018</u>	<u>2017</u>
Population			1,529	1,529	1,529
Total Full-Time Municipal Positions	11	11	12	11	12
Total Area of Municipality (Hectares)	401.0	401.0	401.0	405.3	211.0
Number of Hamlets (Specialized Municipalities & Municipal Districts Only)					
Length of all Open Roads Maintained (Kilometers)	16.33	16.33	16.33	16.33	15.58
Water Mains Length (Kilometers)	10.83	10.83	10.83	10.83	10.83
Wastewater Mains Length (Kilometers)	10.22	10.22	10.22	10.22	10.22
Storm Drainage Mains Length (Kilometers)	1.86	1.86	1.86	1.86	1.86
Number of Residences (Summer Villages Only)					
Number of Dwelling Units	586	585	585	585	583



Created on 5/3/2024 12:52:15PM

### Town of Bon Accord

2021 2020 <u>2019</u> Assets \$1,654,537 \$2,697,127 \$1,932,400 Cash and Temporary Investments Taxes & Grants in Place of Taxes Receivable Current 51,080 94,383 103,109 Arrears 30,716 79,913 43,676 0 0 0 Allowance **Receivable From Other Governments** 130,226 419,578 140,877 Loans Receivable 0 0 0 145,808 Trade and Other Receivables 128,761 96.027 **Debt Charges Recoverable** 0 0 0 Inventories Held for Resale Land 142,498 214,558 214,558 Other 0 0 0 0 0 0 Long Term Investments 0 0 0 Other Current Assets 0 0 0 Other Long Term Assets **Total Financial Assets** \$2,886,640 \$2,252,784 \$3,180,408 Liabilities \$0 \$0 \$0 **Temporary Loans Payable** Payable to Other Governments 309,660 0 0 0 235,028 201,810 Accounts Payable & Accrued Liabilities **Deposit Liabilities** 74,240 70,628 68,368 **Deferred Revenue** 58,988 170,732 11,348 Long Term Debt 1,552,824 1,742,584 1,205,201 Other Current Liabilities 0 0 0 0 0 0 Other Long Term Liabilities **Total Liabilities** \$1,995,712 \$2,218,972 \$1,486,727 \$1,184,696 \$667,668 \$766,057 Net Financial Assets (Net Debt) **Non-Financial Assets Tangible Capital Assets** \$15,369,826 \$15,206,009 \$13,975,983 Inventory for Consumption 0 0 0 22,283 Prepaid Expenses 1,378 1.811 **Total Non-Financial Assets** \$15,371,204 \$15,207,820 \$13,998,266 Accumulated Surplus \$16,555,900 \$15,875,488 \$14,764,323

The Municipal Profiles are a compilation of statistical, financial, and other information about municipalities in the Province of Alberta. The information is based on reports submitted and data made available to Alberta Municipal Affairs as of today. The Ministry is not responsible for the accuracy of the information. Users are encouraged to verify the accuracy of the information contained in the Municipal Profiles before relving on it

Municipal Code: 0034



Created on 5/3/2024 12:52:15PM

Town of Bon Accord		Μι	unicipal Code: 0034
Accumulated Surplus	<u>2021</u>	<u>2020</u>	<u>2019</u>
Unrestricted Surplus	867,888	825,593	547,071
Restricted Surplus	1,871,010	1,586,470	1,446,470
Equity in Tangible Capital Assets	13,817,002	13,463,425	12,770,782

	<u>2021</u>	<u>2020</u>	<u>2019</u>
Debt Limit Information			
Debt limit	5,212,892	4,773,756	4,722,924
Actual debt	1,552,824	1,742,584	1,205,201
Debt servicing limit	868,815	795,626	787,154
Actual servicing	203,209	231,294	156,265
Education Taxes	389,225	392,268	397,631



## Property Tax Rates Profile

Created on 5/3/2024 12:53:30PM

## Town of Bon Accord

Municipal Code: 0034

### Property Tax Rates (expressed in mills)

2022	<u>Residential/</u> <u>Farmland</u>	<u>Non-Residential</u>
Municipal Tax Rate	10.3275	19.0415
Education - Alberta School Foundation Fund Tax Rate	2.7608	3.8986
Allowance For Non-Collection of Requisitioned Taxes	0	0
Seniors Lodge Accommodation Tax Rate	0.0863	0.0863

2021	<u>Residential/</u> <u>Farmland</u>	Non-Residential
Municipal Tax Rate	10.3275	19.0415
Education - Alberta School Foundation Fund Tax Rate	2.5500	3.7500
Allowance For Non-Collection of Requisitioned Taxes	0	0
Seniors Lodge Accommodation Tax Rate	0.0993	0.0993

2020	<u>Residential/</u> <u>Farmland</u>	Non-Residential
Municipal Tax Rate	10.3275	19.0415
Education - Alberta School Foundation Fund Tax Rate	2.7647	3.8467
Allowance For Non-Collection of Requisitioned Taxes	0	0
Seniors Lodge Accommodation Tax Rate	0.0993	0.0993

### **Assessment Profile**

Alberta

Government

Created on 5/3/2024 12:54:53PM

Town of Bon Accord			Municipal Code: 0034
	<u>2024</u>	<u>2023</u>	<u>2022</u>
Equalized Assessment			
Residential	\$150,568,843	\$143,163,731	\$137,463,975
Farmland	162,300	162,300	162,300
Non-residential	5,692,600	5,150,569	4,867,158
Non-residential linear	1,868,180	1,727,210	1,704,780
Non-residential railway	0	0	0
Non-res. co-generating M&E	0	0	0
Machinery and equipment	47,090	45,080	44,810
Total =	\$158,339,013	\$150,248,890	\$144,243,023
Equalized municipal tax rates*	0	0	0.0106
* The formula is to divide prior year's Municipal	Property Taxes by current	year's Total Equalized Ass	essment
Assessment Statistics			
Total assessment services cost	\$0	\$0	\$0
Number of Asst. Complaints Heard by Assessment Review Board	0	0	0

Gover	entra I		on and History Profile on 5/3/2024 12:47:10PM	
Town c	of Bonn	ville		Municipal Code: 00
Location [	Descriptio	n <u>View Lo</u>	cation Map (url to the pdf location map)	
Twp	Rge	Mer	Longitude	Latitude
61	5	W4	110°44'	54°16'
ncorpora	tion Histor	y	Bonnyville No. 87	
Incorpora Municipal	tion Histor Boundary	y Document Search	(url to search results page of Annexation PDF's)	February 02, 1010
Incorpora Municipal <u>Status</u> :	tion Histor Boundary Tow	y Document Search	( <i>url to search results page of Annexation PDF's</i> ) <u>Effective Date</u> :	February 03, 1948
Incorpora <u>Municipal</u> <u>Status</u> : <u>Authority</u>	tion Histor Boundary Tow : Proc	<b>y</b> Document Search n lamation	(url to search results page of Annexation PDF's)	•
Incorpora <u>Municipal</u> <u>Status</u> : <u>Authority</u> <u>Gazette</u> :	tion Histor Boundary Tow : Proc Feb	y Document Search	( <i>url to search results page of Annexation PDF's</i> ) <u>Effective Date</u> : <u>Authority Date</u> :	•
Incorpora	tion Histor Boundary Tow : Proc Feb	<b>y</b> Document Search n clamation 14, 1948, p. 161 ned as the Town o	( <i>url to search results page of Annexation PDF's</i> ) <u>Effective Date</u> : <u>Authority Date</u> :	February 03, 1948 February 03, 1948 September 19, 1929
Incorpora <u>Municipal</u> <u>Status</u> : <u>Authority</u> <u>Gazette</u> : <u>Comment</u>	tion Histor Boundary Tow : Proc Feb <u>:s</u> : Forr Villa	<b>y</b> Document Search n clamation 14, 1948, p. 161 ned as the Town o	( <i>url to search results page of Annexation PDF's</i> ) <u>Effective Date</u> : <u>Authority Date</u> : of Bonnyville.	February 03, 1948
Incorpora Municipal Status: Authority Gazette: Comment Status:	tion Histor Boundary Tow : Proc Feb <u>ss</u> : Forr Villa : Mini	<b>y</b> Document Search n clamation 14, 1948, p. 161 ned as the Town of ge	( <i>url to search results page of Annexation PDF's</i> ) <u>Effective Date</u> : <u>Authority Date</u> : of Bonnyville. <u>Effective Date</u> :	February 03, 1948 September 19, 1929



### **Contacts Profile**

Created on 5/3/2024 12:49:04PM

### Town of Bonnyville

#### Web Site: <u>www.town.bonnyville.ab.ca</u> Email: admin@town.bonnyville.ab.ca

### Hours of Operation:

8:30am-4:30pm Mon-Fri

#### Mayor

Elisa Brosseau Email: ebrosseau@town.bonnyville.ab.ca

#### Councillors

Kayla Blanchette Neil Langridge Byron Johnson Brian McEvoy Phil Kushnir David Sharun

#### **Chief Administrative Officer**

Bill Rogers
Email: brogers@town.bonnyville.ab.ca

#### **MLA & Constituency**

Scott Cyr, Bonnyville-Cold Lake-St. Paul

The Municipal Profiles are a compilation of statistical, financial, and other information about municipalities in the Province of Alberta. The information is based on reports submitted and data made available to Alberta Municipal Affairs as of today. The Ministry is not responsible for the accuracy of the information. Users are encouraged to verify the accuracy of the information contained in the Municipal Profiles before relying on it

Municipal Code: 0035

PO Bag 1006 Bonnyville, AB T9N 2J7 Phone: 780-826-3496 Fax: 780-826-4806



### Statistics Profile Created on 5/3/2024 12:50:50PM

### Town of Bonnyville

Municipal Code:0035

### Membership in regional services commissions

Beaver River Regional Waste Management Commission

Bonnyville Regional Water Services Commission

	<u>2021</u>	<u>2020</u>	<u>2019</u>	<u>2018</u>	<u>2017</u>
Population			6,422	6,422	6,422
Total Full-Time Municipal Positions	55	55	57	56	57
Total Area of Municipality (Hectares)	1,688.0	1,688.0	1,688.0	1,675.0	1,675.0
Number of Hamlets (Specialized Municipalities & Municipal Districts Only)					
Length of all Open Roads Maintained (Kilometers)	115.34	114.93	114.93	114.93	114.93
Water Mains Length (Kilometers)	101.34	100.92	97.60	97.60	97.60
Wastewater Mains Length (Kilometers)	54.89	54.57	54.57	54.57	54.57
Storm Drainage Mains Length (Kilometers)	13.25	13.25	13.25	13.25	13.25
Number of Residences (Summer Villages Only)					
Number of Dwelling Units	2,341	2,322	2,281	2,294	2,293



Created on 5/3/2024 12:52:15PM

## Town of Bonnyville

Municipal Code: 0035

	0004	2020	2040
Assets	<u>2021</u>	<u>2020</u>	<u>2019</u>
Cash and Temporary Investments	\$23,924,907	\$23,001,404	\$16,874,745
Taxes & Grants in Place of Taxes Receivable			
Current	534,402	630,817	578,178
Arrears	673,617	552,997	557,698
Allowance	0	0	0
Receivable From Other Governments	2,194,484	4,033,059	19,602,574
Loans Receivable	0	0	0
Trade and Other Receivables	14,414,448	15,442,207	16,464,828
Debt Charges Recoverable	0	0	0
Inventories Held for Resale			
Land	0	0	0
Other	0	0	0
Long Term Investments	0	0	0
Other Current Assets	0	0	0
Other Long Term Assets	0	0	0
Total Financial Assets Liabilities	\$41,741,858	\$43,660,484	\$54,078,023
Temporary Loans Payable	\$0	\$0	\$0
Payable to Other Governments	¢0 0	¢0 0	¢0 0
Accounts Payable & Accrued Liabilities	3,773,071	6,462,815	14,584,640
Deposit Liabilities	413,284	408,384	443,272
Deferred Revenue	4,471,601	10,346,201	13,472,619
Long Term Debt	14,206,830	15,125,339	16,015,359
Other Current Liabilities	14,200,000	13,123,339	10,010,009
Other Long Term Liabilities	0	0	0
Total Liabilities	\$22,864,786	\$32,342,739	\$44,515,890
Net Financial Assets (Net Debt)	\$18,877,072	\$11,317,745	\$9,562,133
Non-Financial Assets			
Tangible Capital Assets	\$136,553,657	\$223,689,372	\$200,028,174
Inventory for Consumption	250,747	303,933	276,549
Prepaid Expenses	74,134	80,980	26,119
Total Non-Financial Assets	\$136,878,538	\$224,074,285	\$200,330,842
Accumulated Surplus	<u>\$155,755,610</u>	\$235,392,030	\$209,892,975



Created on 5/3/2024 12:52:15PM

Town of Bonnyville	Ν	lunicipal Code: 0035	
	<u>2021</u>	<u>2020</u>	<u>2019</u>
Accumulated Surplus			
Unrestricted Surplus	36,155	613,848	65,091
Restricted Surplus	33,372,628	26,214,149	25,815,069
Equity in Tangible Capital Assets	122,346,827	208,564,033	184,012,815

	<u>2021</u>	<u>2020</u>	<u>2019</u>
Debt Limit Information			
Debt limit	27,280,059	24,124,263	25,532,444
Actual debt	14,206,830	15,125,339	16,015,359
Debt servicing limit	4,546,677	4,020,711	4,255,407
Actual servicing	1,391,848	1,391,849	1,391,849
Education Taxes	2,872,599	2,930,519	3,351,180



## Property Tax Rates Profile

Created on 5/3/2024 12:53:31PM

### Town of Bonnyville

Municipal Code: 0035

### Property Tax Rates (expressed in mills)

2022	<u>Residential/</u> <u>Farmland</u>	<u>Non-Residential</u>
Municipal Tax Rate	7.4767	10.7288
Education - Alberta School Foundation Fund Tax Rate	2.7418	3.8446
Allowance For Non-Collection of Requisitioned Taxes	0	0
Seniors Lodge Accommodation Tax Rate	0.0705	0.0705

2021	<u>Residential/</u> <u>Farmland</u>	<u>Non-Residential</u>
Municipal Tax Rate	7.2256	10.9058
Education - Alberta School Foundation Fund Tax Rate	2.6522	3.8934
Allowance For Non-Collection of Requisitioned Taxes	0	0
Seniors Lodge Accommodation Tax Rate	0.0576	0.0576

2020	<u>Residential/</u> <u>Farmland</u>	Non-Residential
Municipal Tax Rate	6.9909	10.4069
Education - Alberta School Foundation Fund Tax Rate	2.3776	3.6574
Allowance For Non-Collection of Requisitioned Taxes	0	0
Seniors Lodge Accommodation Tax Rate	0.0896	0.0896



Government

Created on 5/3/2024 12:54:54PM

Town of Bonnyville			Municipal Code: 0035
	<u>2024</u>	<u>2023</u>	<u>2022</u>
Equalized Assessment			
Residential	\$592,846,168	\$569,041,455	\$582,653,984
Farmland	540,500	149,620	151,320
Non-residential	336,819,876	355,585,710	342,260,265
Non-residential linear	13,623,750	13,200,550	12,969,560
Non-residential railway	0	0	0
Non-res. co-generating M&E	0	0	0
Machinery and equipment	238,880	209,490	191,710
Total =	\$944,069,174	\$938,186,825	\$938,226,839
Equalized municipal tax rates*	0	0	0.0085
* The formula is to divide prior year's Municipal	Property Taxes by current	year's Total Equalized Ass	sessment
Assessment Statistics			
Total assessment services cost	\$0	\$0	\$0
Number of Asst. Complaints Heard by Assessment Review Board	0	0	0

Gove	erta P		Location and History Profile Created on 5/3/2024 12:47:10PM	
Town	of Bow I	sland		Municipal Code: 00
Location	Descriptio	n	View Location Map (url to the pdf location map)	
<b>Twp</b> 10	<b>Rge</b> 11	Mer W4	Longitude 111°22'	Latitude 49°52'
ncorpora	ation Histor	ry	Forty Mile No. 8	
Incorpora Municipa	ation Histor	r <b>y</b> Docume	nt Search (url to search results page of Annexation PDF's)	February 01, 1912
Incorpora Municipa <u>Status</u> :	ation Histor Boundary Tow	r <b>y</b> Docume n	ent Search (url to search results page of Annexation PDF's)	February 01, 1912 January 30, 1912
Incorpora <u>Municipa</u> <u>Status</u> : Authority	ation Histor I Boundary Tow <u>(</u> : Orde	r <b>y</b> Docume n er in Cou	ant Search (url to search results page of Annexation PDF's)           Effective Date:           uncil 80/12         Authority Date:	February 01, 1912 January 30, 1912
Incorpora <u>Municipa</u> <u>Status</u> : <u>Authority</u> <u>Gazette</u> :	ation Histor I Boundary Τοw ζ: Οrd Feb	r <b>y</b> Docume n er in Cou 15, 1912	ant Search (url to search results page of Annexation PDF's)           Effective Date:           uncil 80/12         Authority Date:	•
Incorpora <u>Municipa</u> <u>Status</u> : <u>Authority</u> <u>Gazette</u> : <u>Commen</u>	ation Histor I Boundary Τοw ζ: Οrd Feb	n n Coume 15, 1912 cted as th	Int Search (url to search results page of Annexation PDF's)         Effective Date:         uncil 80/12         2, p. 66	•
Incorpora	ation Histor I Boundary Tow <u>(</u> : Orde Feb tts: Erec Villa	r <b>y</b> Docume n er in Cou 15, 1912 cted as th	ant Search (url to search results page of Annexation PDF's) Luncil 80/12 2, p. 66 he Town of Bow Island.	January 30, 1912
Incorpora <u>Municipa</u> <u>Status</u> : <u>Authority</u> <u>Gazette</u> : <u>Commen</u> <u>Status</u> :	ation Histor I Boundary Tow (: Ord Feb (ts: Erec Villa (: Ord	ry Docume n er in Cou 15, 1912 cted as th ge er in Cou	ent Search (url to search results page of Annexation PDF's) Effective Date: uncil 80/12 2, p. 66 he Town of Bow Island. Effective Date: Effective Date:	January 30, 1912 June 14, 1910



### **Contacts Profile**

Created on 5/3/2024 12:49:05PM

### Town of Bow Island

#### Web Site: <u>www.bowisland.com</u> Email: dave@bowisland.com

#### Hours of Operation:

8:30am-4:30pm Mon-Fri

#### Mayor

Gordon Reynolds Email: townoffice@bowisland.com

#### Councillors

Denise Curliss Kimberly Gail Mitchell David Harrison William Ressler Terrie Matz Shannon Kimberly Strom

#### **Chief Administrative Officer**

David Matz Email: dave@bowisland.com

#### MLA & Constituency

Honourable Grant Hunter, Taber-Warner

The Municipal Profiles are a compilation of statistical, financial, and other information about municipalities in the Province of Alberta. The information is based on reports submitted and data made available to Alberta Municipal Affairs as of today. The Ministry is not responsible for the accuracy of the information. Users are encouraged to verify the accuracy of the information contained in the Municipal Profiles before relying on it

Municipal Code: 0039

PO Box 100 Bow Island, AB T0K 0G0 Phone: 403-545-2522 Fax: 403-545-6642



# Statistics Profile

Created on 5/3/2024 12:50:50PM

# Town of Bow Island

Municipal Code:0039

### Membership in regional services commissions

Highway 3 Regional Water Services Commission

North Forty Mile Regional Waste Management Services Commission

	<u>2021</u>	<u>2020</u>	<u>2019</u>	<u>2018</u>	<u>2017</u>
Population			2,043	2,043	2,043
Total Full-Time Municipal Positions	17	17	17	16	16
Total Area of Municipality (Hectares)	594.0	594.0	594.0	573.6	573.6
Number of Hamlets (Specialized Municipalities & Municipal Districts Only)					
Length of all Open Roads Maintained (Kilometers)	36.21	36.21	36.21	36.21	36.21
Water Mains Length (Kilometers)	23.55	23.55	23.55	23.55	23.55
Wastewater Mains Length (Kilometers)	21.11	21.11	21.11	21.11	21.11
Storm Drainage Mains Length (Kilometers)	1.00	1.00	1.00	1.00	1.00
Number of Residences (Summer Villages Only)					
Number of Dwelling Units	782	778	777	775	688



Created on 5/3/2024 12:52:15PM

### Town of Bow Island

2021 2020 <u>2019</u> Assets \$1,993,911 \$2,809,118 \$3,093,806 Cash and Temporary Investments Taxes & Grants in Place of Taxes Receivable Current 51,760 48,720 64,658 Arrears 115,291 105,251 72,723 0 0 0 Allowance 197,039 265.010 20,382 **Receivable From Other Governments** 0 Loans Receivable 0 0 744,307 742,010 Trade and Other Receivables 824,831 **Debt Charges Recoverable** 0 0 0 Inventories Held for Resale Land 1,545,038 1,551,728 1,553,244 Other 0 0 0 506,260 10 10 Long Term Investments 0 0 0 Other Current Assets 0 0 0 Other Long Term Assets **Total Financial Assets** \$5,153,606 \$5,521,847 \$5,629,654 Liabilities \$0 \$0 \$0 **Temporary Loans Payable** Payable to Other Governments 0 0 25,056 650,840 974,924 775,613 Accounts Payable & Accrued Liabilities **Deposit Liabilities** 17,600 18,301 17,793 **Deferred Revenue** 247,249 564,442 769,524 Long Term Debt 2,327,245 2.449.855 2,653,327 Other Current Liabilities 0 0 0 0 0 Other Long Term Liabilities 121,367 **Total Liabilities** \$4,007,522 \$4,241,313 \$3,364,301 \$1,789,305 \$1,514,325 \$1,388,341 Net Financial Assets (Net Debt) **Non-Financial Assets Tangible Capital Assets** \$17,289,156 \$17,399,632 \$16,587,978 Inventory for Consumption 322,125 221,087 104,026 Prepaid Expenses 203,916 233 1,150 **Total Non-Financial Assets** \$17,815,197 \$17,620,952 \$16,693,154 Accumulated Surplus \$19,604,502 \$19,135,277 \$18,081,495

The Municipal Profiles are a compilation of statistical, financial, and other information about municipalities in the Province of Alberta. The information is based on reports submitted and data made available to Alberta Municipal Affairs as of today. The Ministry is not responsible for the accuracy of the information. Users are encouraged to verify the accuracy of the information contained in the Municipal Profiles before relving on it

Municipal Code: 0039



Created on 5/3/2024 12:52:15PM

Town of Bow Island		Μι	unicipal Code: 0039
	<u>2021</u>	<u>2020</u>	<u>2019</u>
Accumulated Surplus			
Unrestricted Surplus	2,531,969	2,168,204	2,168,203
Restricted Surplus	2,110,622	2,362,985	2,324,334
Equity in Tangible Capital Assets	14,961,911	14,604,088	13,588,958

	<u>2021</u>	<u>2020</u>	<u>2019</u>
Debt Limit Information			
Debt limit	6,774,137	6,076,676	6,299,333
Actual debt	2,327,245	2,449,855	2,653,327
Debt servicing limit	1,129,023	1,012,779	1,049,889
Actual servicing	261,292	249,061	279,061
Education Taxes	510,921	491,868	466,150



# Property Tax Rates Profile

Created on 5/3/2024 12:53:31PM

# Town of Bow Island

Municipal Code: 0039

### Property Tax Rates (expressed in mills)

2022	<u>Residential/</u> <u>Farmland</u>	<u>Non-Residential</u>
Municipal Tax Rate	10.1797	13.3833
Education - Alberta School Foundation Fund Tax Rate	2.6470	3.7516
Allowance For Non-Collection of Requisitioned Taxes	0	0
Seniors Lodge Accommodation Tax Rate	0.1102	0.1102

2021	<u>Residential/</u> <u>Farmland</u>	<u>Non-Residential</u>
Municipal Tax Rate	10.1797	13.3833
Education - Alberta School Foundation Fund Tax Rate	2.7604	3.4616
Allowance For Non-Collection of Requisitioned Taxes	0	0
Seniors Lodge Accommodation Tax Rate	0.1070	0.1070

2020	<u>Residential/</u> <u>Farmland</u>	Non-Residential
Municipal Tax Rate	10.1797	13.3833
Education - Alberta School Foundation Fund Tax Rate	2.4745	3.9304
Allowance For Non-Collection of Requisitioned Taxes	0	0
Seniors Lodge Accommodation Tax Rate	0.1036	0.1036

### **Assessment Profile**

1berta

Government

Created on 5/3/2024 12:54:54PM

Town of Bow Island			Municipal Code: 0039
	<u>2024</u>	<u>2023</u>	<u>2022</u>
Equalized Assessment			
Residential	\$145,836,700	\$137,390,160	\$134,583,481
Farmland	64,220	64,220	64,220
Non-residential	45,611,337	41,213,253	39,323,486
Non-residential linear	3,322,430	3,122,610	3,011,150
Non-residential railway	0	0	0
Non-res. co-generating M&E	0	0	0
Machinery and equipment	2,381,460	2,270,730	2,249,410
Total =	\$197,216,147	\$184,060,973	\$179,231,747
Equalized municipal tax rates*	0	0	0.0109
* The formula is to divide prior year's Municipal	Property Taxes by current y	year's Total Equalized Ass	essment
Assessment Statistics			
Total assessment services cost	\$0	\$0	\$0
Number of Asst. Complaints Heard by Assessment Review Board	0	0	0

Govern	nment		and History Profile 5/3/2024 12:47:11PM	
Town o	f Bowd	en		Municipal Code: 00
Location D	escriptior	View Location	Map (url to the pdf location map)	
Twp	Rge	Mer	Longitude	Latitude
34	1	W5	114°2'	51°55'
ncorporati	ion Histor			
Incorporati	ion Histor	/	to search results page of Annexation PDF's)	
Incorporati Municipal E <u>Status</u> :	ion Histor Boundary I Towi	V Document Search (url t	Effective Date:	•
Incorporati <u>Municipal E</u> <u>Status</u> : <u>Authority</u> :	ion Histor Boundary I Towi Orde	<b>y</b> Document Search (url t n r in Council 798/81		•
Incorporati Municipal E <u>Status</u> : <u>Authority</u> : <u>Gazette</u> :	ion Histor Boundary I Towi Orde Oct	<b>y</b> Document Search (url t n r in Council 798/81 15, 1981, p. 3967	Effective Date: Authority Date:	•
Incorporati Municipal E Status: Authority: Gazette:	ion Histor Boundary I Towi Orde Oct	<b>y</b> Document Search (url t n r in Council 798/81	Effective Date: Authority Date:	•
Incorporati	ion Histor Boundary I Towi Orde Oct	Document Search (url t Document Search (url t r in Council 798/81 15, 1981, p. 3967 ned as the Town of Bov	Effective Date: Authority Date:	August 26, 1981
Incorporati <u>Municipal E</u> <u>Status</u> : <u>Authority</u> : <u>Gazette</u> : <u>Comments</u>	ion Histor Boundary I Town Orde Oct S: Forn Villa	Document Search (url t Document Search (url t r in Council 798/81 15, 1981, p. 3967 ned as the Town of Bov	Effective Date: <u>Authority Date</u> : vden.	September 01, 1981 August 26, 1981 June 17, 1904 June 17, 1904
Incorporati Municipal E <u>Status</u> : <u>Authority</u> : <u>Gazette</u> : <u>Comments</u> <u>Status</u> :	ion Histor Boundary I Town Orde Oct <u>s</u> : Forn Villa Orde	Document Search (url t n r in Council 798/81 15, 1981, p. 3967 ned as the Town of Bov	Effective Date: Authority Date: vden. Effective Date:	August 26, 1981 June 17, 1904

The Municipal Profiles are a compilation of statistical, financial, and other information about municipalities in the Province of Alberta. The information is based on reports submitted and data made available to Alberta Municipal Affairs as of today. The Ministry is not responsible for the accuracy of the information. Users are encouraged to verify the accuracy of the information contained in the Municipal Profiles before relving on it



### **Contacts Profile**

Created on 5/3/2024 12:49:05PM

# Town of Bowden

### Web Site: <u>www.bowden.ca</u> Email: info@bowden.ca

### Hours of Operation: 8:00am-4:00pm Mon-Fri

Mayor Robb Stuart Email: mayor@bowden.ca

### Councillors

Randy Brown Sandy Gamble Deb Coombes Wayne Milaney Marie Flowers Paul Webb

### **Chief Administrative Officer**

Rudy Friesen Email: cao@bowden.ca

### MLA & Constituency

Honourable Devin Dreeshen, Innisfail-Sylvan Lake

The Municipal Profiles are a compilation of statistical, financial, and other information about municipalities in the Province of Alberta. The information is based on reports submitted and data made available to Alberta Municipal Affairs as of today. The Ministry is not responsible for the accuracy of the information. Users are encouraged to verify the accuracy of the information contained in the Municipal Profiles before relying on it

Municipal Code: 0040

PO Box 338 Bowden, AB T0M 0K0 Phone: 403-224-3395 Fax: 403-224-2244



### Statistics Profile Created on 5/3/2024 12:50:51PM

Town of Bowden

Municipal Code:0040

### Membership in regional services commissions

Central Alberta Regional Waste Management Commission

Mountain View Regional Water Services Commission

South Red Deer Regional Wastewater Commission

	<u>2021</u>	<u>2020</u>	<u>2019</u>	<u>2018</u>	<u>2017</u>
Population			1,240	1,240	1,240
Total Full-Time Municipal Positions	10	10	10	10	10
Total Area of Municipality (Hectares)	397.0	397.0	397.0	304.0	304.0
Number of Hamlets (Specialized Municipalities & Municipal Districts Only)					
Length of all Open Roads Maintained (Kilometers)	19.30	19.30	19.30	19.30	19.30
Water Mains Length (Kilometers)	11.00	11.00	11.00	11.00	11.00
Wastewater Mains Length (Kilometers)	10.00	10.00	10.00	10.00	10.00
Storm Drainage Mains Length (Kilometers)	1.21	1.21	1.21	1.21	1.21
Number of Residences (Summer Villages Only)					
Number of Dwelling Units	605	605	605	605	605

berta Government

Municipal Code: 0040

Created on 5/3/2024 12:52:16PM

### Town of Bowden

Accesto	<u>2021</u>	<u>2020</u>	<u>2019</u>
Assets	\$2,637,934	¢2 662 170	\$2,345,020
Cash and Temporary Investments Taxes & Grants in Place of Taxes Receivable	φ2,037,934	\$2,662,179	\$2,345,020
Current	62,046	73,651	81,935
Arrears	218,186	202,435	199,597
Allowance	(223,123)	(108,103)	(81,860)
Receivable From Other Governments	(223,123)	(100,100)	(01,000)
Loans Receivable	0	0	0
Trade and Other Receivables	151,845	220,514	117,235
Debt Charges Recoverable	0	0	0
Inventories Held for Resale	Ŭ	U U	Ŭ
Land	0	0	0
Other	0	0	0
Long Term Investments	0	0	0
Other Current Assets	0	0	0
Other Long Term Assets	0	0	0
Total Financial Assets	\$2,846,888	\$3,050,676	\$2,661,927
Liabilities —		, , , ,	. , ,
Temporary Loans Payable	\$0	\$0	\$0
Payable to Other Governments	0	0	0
Accounts Payable & Accrued Liabilities	235,554	119,809	178,951
Deposit Liabilities	0	0	41,368
Deferred Revenue	341,923	463,237	171,874
Long Term Debt	462,758	507,496	550,388
Other Current Liabilities	97,337	80,939	0
Other Long Term Liabilities	0	0	0
Total Liabilities	\$1,137,572	\$1,171,481	\$942,581
Net Financial Assets (Net Debt)	\$1,709,316	\$1,879,195	\$1,719,346
Non-Financial Assets			
Tangible Capital Assets	\$8,669,914	\$8,697,745	\$8,951,528
Inventory for Consumption	0	0	0
Prepaid Expenses	2,009	1,644	6,984
Total Non-Financial Assets	\$8,671,923	\$8,699,389	\$8,958,512
Accumulated Surplus	\$10,381,239	\$10,578,584	\$10,677,858



Created on 5/3/2024 12:52:16PM

Town of Bowden		Municipal Co		
	<u>2021</u>	<u>2020</u>	<u>2019</u>	
Accumulated Surplus				
Unrestricted Surplus	1,006,639	1,102,489	887,679	
Restricted Surplus	1,167,444	1,285,846	1,389,039	
Equity in Tangible Capital Assets	8,207,156	8,190,249	8,401,140	

	<u>2021</u>	<u>2020</u>	<u>2019</u>
Debt Limit Information			
Debt limit	3,579,653	3,793,091	3,648,296
Actual debt	462,758	507,496	550,388
Debt servicing limit	596,609	632,182	683,121
Actual servicing	65,789	65,790	65,790
Education Taxes	291,143	286,323	270,652



# Property Tax Rates Profile

Created on 5/3/2024 12:53:31PM

# Town of Bowden

Municipal Code: 0040

### Property Tax Rates (expressed in mills)

2022	<u>Residential/</u> <u>Farmland</u>	<u>Non-Residential</u>
Municipal Tax Rate	8.0832	14.4582
Education - Alberta School Foundation Fund Tax Rate	2.5145	3.6750
Allowance For Non-Collection of Requisitioned Taxes	0	0
Seniors Lodge Accommodation Tax Rate	0	0

2021	<u>Residential/</u> Farmland	Non-Residential
Municipal Tax Rate	8.6121	14.0831
Education - Alberta School Foundation Fund Tax Rate	2.6498	3.2031
Allowance For Non-Collection of Requisitioned Taxes	0	0
Seniors Lodge Accommodation Tax Rate	0	0

2020	<u>Residential/</u> <u>Farmland</u>	Non-Residential
Municipal Tax Rate	8.6101	13.7250
Education - Alberta School Foundation Fund Tax Rate	2.5523	3.1770
Allowance For Non-Collection of Requisitioned Taxes	0	0
Seniors Lodge Accommodation Tax Rate	0	0

1berta Government

### Assessment Profile

Created on 5/3/2024 12:54:54PM

Town of Bowden			Municipal Code: 0040
	<u>2024</u>	<u>2023</u>	<u>2022</u>
Equalized Assessment			
Residential	\$106,047,783	\$100,217,239	\$94,090,269
Farmland	76,210	76,810	76,810
Non-residential	12,772,840	11,651,800	11,010,102
Non-residential linear	2,750,790	2,580,170	2,446,160
Non-residential railway	0	0	0
Non-res. co-generating M&E	0	0	0
Machinery and equipment	2,205,160	2,100,290	2,047,340
Total =	\$123,852,783	\$116,626,309	\$109,670,681
Equalized municipal tax rates*	0	0	0.0091
* The formula is to divide prior year's Municipal	Property Taxes by current	year's Total Equalized Ass	essment
Assessment Statistics			
Total assessment services cost	\$0	\$0	\$0
Number of Asst. Complaints Heard by Assessment Review Board	0	0	0

Govern	nment		Location and History Profile Created on 5/3/2024 12:47:11PM		
Town o	f Brude	erheim			Municipal Code: 00
Location D	escriptior	ו	View Location Map (url to the pdf location	map)	
<b>Twp</b> 55	<b>Rge</b> 20	Mer W4		Longitude 112°56'	Latitude 53°47'
-			unty		
Incorporat	ion Histor Boundary I	<b>y</b> Documer	unty <u>nt Search</u> (url to search results page of Ann		
Incorporat <u>Municipal E</u> <u>Status</u> :	ion Histor Boundary I Town	<b>y</b> Documer	nt Search (url to search results page of Ann	Effective Date:	September 17, 1980
<u>Status</u> : <u>Authority</u> :	ion Histor Boundary I Town Orde	<b>y</b> Documer n er in Cou	n <u>t Search</u> (url to search results page of Ann ncil 910/80		September 17, 1980 September 17, 1980
Incorporat <u>Municipal E</u> <u>Status</u> : <u>Authority</u> : <u>Gazette</u> :	ion Histor Boundary I Town Orde Oct	<b>y</b> Documei n er in Cou 15, 1980	n <u>t Search</u> (url to search results page of Ann ncil 910/80 , p. 3561	Effective Date:	•
Incorporat <u>Municipal E</u> <u>Status</u> : <u>Authority</u> :	ion Histor Boundary I Town Orde Oct	<b>y</b> Documei n er in Cou 15, 1980	n <u>t Search</u> (url to search results page of Ann ncil 910/80	Effective Date:	•
Incorporat <u>Municipal E</u> <u>Status</u> : <u>Authority</u> : <u>Gazette</u> :	ion Histor Boundary I Town Orde Oct	<b>y</b> Documer n er in Cou 15, 1980 ned as th	n <u>t Search</u> (url to search results page of Ann ncil 910/80 , p. 3561	Effective Date:	•
Incorporat <u>Municipal E</u> <u>Status</u> : <u>Authority</u> : <u>Gazette</u> : <u>Comments</u>	ion Histor Boundary I Town Orde Oct S: Forn Villa	<b>y</b> Documer n er in Cou 15, 1980 ned as th ge	n <u>t Search</u> (url to search results page of Ann ncil 910/80 , p. 3561	Effective Date: Authority Date:	September 17, 1980
Incorporat Municipal E Status: Authority: Gazette: Comments Status:	ion Histor Boundary I Town Orde Oct S: Forn Villa Orde	<b>y</b> Documer n er in Cou 15, 1980 ned as th ge	nt <u>Search</u> (url to search results page of Ann Incil 910/80 9, p. 3561 ne Town of Bruderheim.	Effective Date: Authority Date: Effective Date:	September 17, 1980 May 29, 1908



### **Contacts Profile**

Created on 5/3/2024 12:49:06PM

### Town of Bruderheim

### Web Site: www.bruderheim.ca Email: info@bruderheim.ca

### Hours of Operation:

8:00am-4:00pm Mon-Fri

#### Mavor

Karl Hauch Email: karl.hauch@bruderheim.ca

#### Councillors

George Campbell Dayna Jacobs

Ashley Carter Wayne Olechow Len Falardeau Arlie Young

### **Chief Administrative Officer**

Phyllis Forsyth Email: phyllis.forsyth@bruderheim.ca

### **MLA & Constituency**

Honourable Jackie Armstrong-Homeniuk, Fort Saskatchewan-Vegreville

The Municipal Profiles are a compilation of statistical, financial, and other information about municipalities in the Province of Alberta . The information is based on reports submitted and data made available to Alberta Municipal Affairs as of today. The Ministry is not responsible for the accuracy of the information. Users are encouraged to verify the accuracy of the information contained in the Municipal Profiles before relvina on it 1

Municipal Code: 0044

PO Box 280 Bruderheim, AB T0B 0S0 Phone: 780-796-3731 Fax: 780-796-3037



# Statistics Profile

Created on 5/3/2024 12:50:51PM

# Town of Bruderheim

Municipal Code:0044

### Membership in regional services commissions

John S. Batiuk Regional Water Commission

St. Michael Regional Solid Waste Commission

	<u>2021</u>	<u>2020</u>	<u>2019</u>	<u>2018</u>	<u>2017</u>
Population			1,395	1,395	1,308
Total Full-Time Municipal Positions	10	10	12	12	12
Total Area of Municipality (Hectares)	928.0	928.0	928.0	756.9	756.9
Number of Hamlets (Specialized Municipalities & Municipal Districts Only)					
Length of all Open Roads Maintained (Kilometers)	22.00	22.00	22.00	22.00	22.00
Water Mains Length (Kilometers)	11.00	11.00	11.00	11.00	11.00
Wastewater Mains Length (Kilometers)	14.00	14.00	14.00	14.00	14.00
Storm Drainage Mains Length (Kilometers)	3.00	3.00	3.00	3.00	3.00
Number of Residences (Summer Villages Only)					
Number of Dwelling Units	618	618	618	618	618



Municipal Code: 0044

Created on 5/3/2024 12:52:16PM

### Town of Bruderheim

Accesto	<u>2021</u>	<u>2020</u>	<u>2019</u>
Assets	¢1 207 650	¢1 /25 110	¢1 255 667
Cash and Temporary Investments Taxes & Grants in Place of Taxes Receivable	\$1,307,659	\$1,435,118	\$1,255,667
	178,447	235,896	204,412
Current	317,119	235,890	160,562
Arrears Allowance	(124,566)	(27,016)	(23,884)
Receivable From Other Governments	1,228,972	565,286	180,030
Loans Receivable	1,220,972	0	100,000
Trade and Other Receivables	127,638	136,810	145,764
Debt Charges Recoverable	0	0	0
Inventories Held for Resale	0	0	0
Land	3,255	3,255	3,255
Other	0	0	0,200
Long Term Investments	0	0	10
Other Current Assets	0	0	0
Other Long Term Assets	0	0	0
	\$3,038,524	\$2,599,134	\$1,925,816
Liabilities –	<u>+++++++++++++++++++++++++++++++++++++</u>	<i>\</i>	\$1,020,010
Temporary Loans Payable	\$0	\$0	\$223,513
Payable to Other Governments	0	0	0
Accounts Payable & Accrued Liabilities	235,210	309,021	0
Deposit Liabilities	42,838	42,038	43,247
Deferred Revenue	1,588,957	1,209,154	781,323
Long Term Debt	1,331,590	1,389,337	1,445,246
Other Current Liabilities	0	0	0
Other Long Term Liabilities	0	0	0
Total Liabilities	\$3,198,595	\$2,949,550	\$2,493,329
Net Financial Assets (Net Debt)	\$(160,071)	\$(350,416)	\$(567,513)
Non-Financial Assets			
Tangible Capital Assets	\$11,988,082	\$12,136,188	\$12,109,143
Inventory for Consumption	2,292	2,404	1,590
Prepaid Expenses	16,880	45,179	5,918
Total Non-Financial Assets	\$12,007,254	\$12,183,771	\$12,116,651
Accumulated Surplus	\$11,847,183	\$11,833,355	<u>\$11,549,138</u>



Created on 5/3/2024 12:52:16PM

Town of Bruderheim		Μι	unicipal Code: 0044
Accumulated Surplus	<u>2021</u>	<u>2020</u>	<u>2019</u>
Unrestricted Surplus	63,053	153,797	(72,288)
Restricted Surplus	1,127,638	932,708	957,530
Equity in Tangible Capital Assets	10,656,492	10,746,850	10,663,896

	<u>2021</u>	<u>2020</u>	<u>2019</u>
Debt Limit Information			
Debt limit	4,343,429	4,147,230	4,332,912
Actual debt	1,331,590	1,389,337	1,445,246
Debt servicing limit	723,905	691,205	722,152
Actual servicing	102,870	102,870	102,870
Education Taxes	400,001	407,778	421,955



# Property Tax Rates Profile

Created on 5/3/2024 12:53:31PM

# Town of Bruderheim

Municipal Code: 0044

### Property Tax Rates (expressed in mills)

2022	<u>Residential/</u> <u>Farmland</u>	<u>Non-Residential</u>
Municipal Tax Rate	9.5000	9.5000
Education - Alberta School Foundation Fund Tax Rate	2.4857	3.5070
Allowance For Non-Collection of Requisitioned Taxes	0	0
Seniors Lodge Accommodation Tax Rate	0.3935	0.3935

2021	<u>Residential/</u> <u>Farmland</u>	Non-Residential
Municipal Tax Rate	10.1765	10.1765
Education - Alberta School Foundation Fund Tax Rate	2.9660	4.2624
Allowance For Non-Collection of Requisitioned Taxes	0	0
Seniors Lodge Accommodation Tax Rate	0.0400	0.0400

2020	<u>Residential/</u> <u>Farmland</u>	Non-Residential
Municipal Tax Rate	9.6069	9.6069
Education - Alberta School Foundation Fund Tax Rate	2.7335	3.2290
Allowance For Non-Collection of Requisitioned Taxes	0	0
Seniors Lodge Accommodation Tax Rate	0.3911	0.3911

### **Assessment Profile**

Alberta

Government

Created on 5/3/2024 12:54:54PM

Town of Bruderheim			Municipal Code: 0044
	<u>2024</u>	<u>2023</u>	<u>2022</u>
Equalized Assessment			
Residential	\$141,640,093	\$137,533,375	\$124,037,664
Farmland	392,800	396,500	396,500
Non-residential	14,537,300	14,432,470	12,844,830
Non-residential linear	4,277,790	4,077,440	4,167,970
Non-residential railway	0	0	0
Non-res. co-generating M&E	0	0	0
Machinery and equipment	443,280	429,320	394,790
Total =	\$161,291,263	\$156,869,105	\$141,841,754
Equalized municipal tax rates*	0	0	0.0099
* The formula is to divide prior year's Municipal	Property Taxes by current y	year's Total Equalized Ass	sessment
Assessment Statistics			
Total assessment services cost	\$0	\$0	\$0
Number of Asst. Complaints Heard by Assessment Review Board	0	0	0

Gover	rnment		5/3/2024 12:47:11PM	
Town c	of Calm	ar		Municipal Code: 00
Location [	Descriptio	n <u>View Locati</u>	on Map (url to the pdf location map)	
Twp	Rge	Mer	Longitude	Latitude
49	27	W4	113°49'	53°16'
ncorpora	tion Histor	-	rl to search results page of Annevation PDF's)	
Incorporat	tion Histor Boundary	<b>y</b> Document Search (u	rl to search results page of Annexation PDF's)	January 19, 1954
Incorporat Municipal <u>Status</u> :	tion Histor Boundary Tow	<b>y</b> Document Search (u	Effective Date:	January 19, 1954 January 25, 1954
Incorporat	tion Histor Boundary Tow : Ord	<b>y</b> <u>Document Search</u> (un		•
Incorporat <u>Municipal</u> <u>Status</u> : <u>Authority</u> : <u>Gazette</u> :	tion Histor Boundary Tow : Ord Feb	<b>y</b> <u>Document Search</u> (un n er in Council 133/54	<u>Effective Date</u> : <u>Authority Date</u> :	•
Incorporat <u>Municipal</u> <u>Status</u> : <u>Authority</u> :	tion Histor Boundary Tow : Ord Feb	<b>y</b> Document Search (un n er in Council 133/54 . 15, 1954, p. 192 ned as the Town of C	<u>Effective Date</u> : <u>Authority Date</u> :	January 25, 1954
Incorporat <u>Municipal</u> <u>Status</u> : <u>Authority</u> : <u>Gazette</u> : <u>Comment</u>	tion Histor Boundary Tow : Ord Feb <u>s</u> : Forr Villa : Mini	<b>y</b> Document Search (un n er in Council 133/54 . 15, 1954, p. 192 ned as the Town of C ge sterial Order	<u>Effective Date</u> : <u>Authority Date</u> : calmar.	January 19, 1954 January 25, 1954 January 01, 1949 January 14, 1949
Incorporat Municipal Status: Authority: Gazette: Comment Status:	tion Histor Boundary Tow : Ord Feb : <u>s</u> : Forr Villa : Mini Jan	<b>y</b> Document Search (un n er in Council 133/54 . 15, 1954, p. 192 ned as the Town of C ge	Effective Date: Authority Date: almar. <u>Effective Date</u> : <u>Authority Date</u> :	January 25, 1954 January 01, 1949

The Municipal Profiles are a compilation of statistical, financial, and other information about municipalities in the Province of Alberta. The information is based on reports submitted and data made available to Alberta Municipal Affairs as of today. The Ministry is not responsible for the accuracy of the information. Users are encouraged to verify the accuracy of the information contained in the Municipal Profiles before relving on it



### **Contacts Profile**

Created on 5/3/2024 12:49:06PM

# Town of Calmar

### Web Site: www.calmar.ca

### Email: info@calmar.ca

Hours of Operation: 9:00am-4:30pm Mon-Fri

#### Mayor

Sean Carnahan Email: scarnahan@calmar.ca

#### Councillors

Carey Benson Jaime McKeag Reber Don Faulkner

Krista Gardner

### **Chief Administrative Officer**

Sylvain Losier Email: slosier@calmar.ca

### MLA & Constituency

Andrew Boitchenko, Drayton Valley-Devon

The Municipal Profiles are a compilation of statistical, financial, and other information about municipalities in the Province of Alberta. The information is based on reports submitted and data made available to Alberta Municipal Affairs as of today. The Ministry is not responsible for the accuracy of the information. Users are encouraged to verify the accuracy of the information contained in the Municipal Profiles before relying on it

Municipal Code: 0047

PO Box 750 Calmar, AB TOC 0V0 Phone: 780-985-3604 Fax: 780-985-3039



Statistics Profile Created on 5/3/2024 12:50:51PM

Town of Calmar

Municipal Code:0047

### Membership in regional services commissions

Capital Region Southwest Water Services Commission

Leduc and District Regional Waste Management Commission

	<u>2021</u>	<u>2020</u>	<u>2019</u>	<u>2018</u>	<u>2017</u>
Population			2,228	2,228	2,228
Total Full-Time Municipal Positions	19	19	18	18	18
Total Area of Municipality (Hectares)	462.0	462.0	462.0	420.9	420.9
Number of Hamlets (Specialized Municipalities & Municipal Districts Only)					
Length of all Open Roads Maintained (Kilometers)	14.87	14.37	14.37	14.37	14.37
Water Mains Length (Kilometers)	16.89	16.89	16.89	16.89	16.89
Wastewater Mains Length (Kilometers)	15.61	15.68	15.68	15.68	15.68
Storm Drainage Mains Length (Kilometers)	8.66	5.73	5.73	5.73	5.73
Number of Residences (Summer Villages Only)					
Number of Dwelling Units	919	919	913	902	888



Created on 5/3/2024 12:52:16PM

### Town of Calmar

Municipal Code: 0047

Assets	<u>2021</u>	<u>2020</u>	<u>2019</u>
	\$683,806	\$2,018,196	\$4,884,910
Cash and Temporary Investments Taxes & Grants in Place of Taxes Receivable	φ00 <b>3</b> ,000	φ <b>2,010,190</b>	φ <del>4</del> ,004,910
Current	367,561	321,485	342,665
Arrears	305,860	289,371	260,095
Allowance	000,000	203,371	(120,000)
Receivable From Other Governments	942,730	325,945	418,544
Loans Receivable	0	0_0_0	0
Trade and Other Receivables	398,188	267,894	268,438
Debt Charges Recoverable	0	0	0
Inventories Held for Resale	•	· ·	·
Land	0	0	0
Other	0	0	0
Long Term Investments	0	236,439	233,318
Other Current Assets	0	0	0
Other Long Term Assets	0	167,914	10
Total Financial Assets	\$2,698,145	\$3,627,244	\$6,287,980
Liabilities			
Temporary Loans Payable	\$0	\$0	\$0
Payable to Other Governments	68,691	116,361	49,336
Accounts Payable & Accrued Liabilities	632,712	284,362	348,564
Deposit Liabilities	570,900	571,682	703,764
Deferred Revenue	0	540,153	562,921
Long Term Debt	4,126,979	4,443,985	4,812,653
Other Current Liabilities	214,476	0	0
Other Long Term Liabilities	0	167,914	0
Total Liabilities	\$5,613,758	\$6,124,457	\$6,477,238
Net Financial Assets (Net Debt)	\$(2,915,613)	\$(2,497,213)	\$(189,258)
Non-Financial Assets			
Tangible Capital Assets	\$27,731,892	\$26,675,338	\$23,412,820
Inventory for Consumption	200,000	200,000	0
Prepaid Expenses	105,459	17,542	47,811
Total Non-Financial Assets	\$28,037,351	\$26,892,880	\$23,460,631
Accumulated Surplus	\$25,121,738	\$24,395,667	\$23,271,373



Created on 5/3/2024 12:52:16PM

Town of Calmar		Μι	inicipal Code: 0047
Accumulated Surplus	<u>2021</u>	<u>2020</u>	<u>2019</u>
Unrestricted Surplus	523,707	204,706	2,219,004
Restricted Surplus	1,207,594	1,959,608	2,452,202
Equity in Tangible Capital Assets	23,390,437	22,231,353	18,600,167

	<u>2021</u>	<u>2020</u>	<u>2019</u>
Debt Limit Information			
Debt limit	8,843,357	8,584,889	8,325,072
Actual debt	4,126,979	4,443,985	4,812,653
Debt servicing limit	1,473,893	1,430,815	1,387,512
Actual servicing	429,761	447,199	510,091
Education Taxes	742,503	741,275	724,935



# Property Tax Rates Profile

Created on 5/3/2024 12:53:31PM

# Town of Calmar

Municipal Code: 0047

### Property Tax Rates (expressed in mills)

2022	<u>Residential/</u> <u>Farmland</u>	<u>Non-Residential</u>
Municipal Tax Rate	11.0243	13.4233
Education - Alberta School Foundation Fund Tax Rate	2.7226	3.7225
Allowance For Non-Collection of Requisitioned Taxes	0	0
Seniors Lodge Accommodation Tax Rate	0.0267	0.0267

2021	<u>Residential/</u> <u>Farmland</u>	<u>Non-Residential</u>
Municipal Tax Rate	10.2331	11.8870
Education - Alberta School Foundation Fund Tax Rate	2.6138	3.7116
Allowance For Non-Collection of Requisitioned Taxes	0	0
Seniors Lodge Accommodation Tax Rate	0.0264	0.0264

2020	<u>Residential/</u> <u>Farmland</u>	Non-Residential
Municipal Tax Rate	10.1428	12.1158
Education - Alberta School Foundation Fund Tax Rate	2.6291	3.6855
Allowance For Non-Collection of Requisitioned Taxes	0	0
Seniors Lodge Accommodation Tax Rate	0.0270	0.0270

1berta Government

### Assessment Profile

Created on 5/3/2024 12:54:55PM

Town of Calmar			Municipal Code: 0047
	<u>2024</u>	<u>2023</u>	<u>2022</u>
Equalized Assessment			
Residential	\$241,441,710	\$220,268,916	\$223,224,513
Farmland	146,000	145,000	155,000
Non-residential	46,791,929	44,118,262	43,032,510
Non-residential linear	3,151,820	2,881,680	2,835,890
Non-residential railway	0	0	0
Non-res. co-generating M&E	0	0	0
Machinery and equipment	49,000	52,000	55,000
Total =	\$291,580,459	\$267,465,858	\$269,302,913
Equalized municipal tax rates*	0	0	0.0107
* The formula is to divide prior year's Municipal	Property Taxes by current y	vear's Total Equalized Ass	essment
Assessment Statistics			
Total assessment services cost	\$0	\$0	\$0
Number of Asst. Complaints Heard by Assessment Review Board	0	0	0

Albe Govern	nment	Location and Created on 5/3/20	History Profile	
Town o	f Cann	ore		Municipal Code: 00
Location D	escriptio	n <u>View Location Map</u>	(url to the pdf location map)	
Twp	Rge	Mer	Longitude	Latitude
24	10	W5	115°21'	51°5'
Incorporat	ion Histo	•		
Incorporat Municipal E	ion Histo Boundary	<b>Y</b> Document Search (url to sea	arch results page of Annexation PDF's)	lune 01, 1966
Incorporat <u>Municipal E</u> <u>Status</u> :	i <b>on Histo</b> Boundary Tow	<b>'y</b> <u>Document Search</u> (url to sea	arch results page of Annexation PDF's) <u>Effective Date</u> :	June 01, 1966 May 16, 1966
Incorporat <u>Municipal E</u> <u>Status</u> : <u>Authority</u> :	i <b>on Histo</b> Boundary Tow Ord	<b>y</b> <u>Document Search</u> (url to sea n er in Council 831/66	arch results page of Annexation PDF's)	June 01, 1966 May 16, 1966
Incorporat <u>Municipal E</u> <u>Status</u> : <u>Authority</u> : <u>Gazette</u> :	ion Histo Boundary Tow Ord May	<b>'y</b> <u>Document Search</u> (url to sea	arch results page of Annexation PDF's) <u>Effective Date</u> : <u>Authority Date</u> :	
Incorporat <u>Municipal E</u> <u>Status</u> :	ion Histo Boundary Tow Ord May	<b>Y</b> <u>Document Search</u> (url to sea n er in Council 831/66 <sup>5</sup> 31, 1966, p. 1013 ned as the Town of Canmore	arch results page of Annexation PDF's) <u>Effective Date</u> : <u>Authority Date</u> :	May 16, 1966
Incorporat <u>Municipal E</u> <u>Status</u> : <u>Authority</u> : <u>Gazette</u> : <u>Comments</u>	ion Histo Boundary Tow Ord May a: Forn Villa	<b>Y</b> <u>Document Search</u> (url to sea n er in Council 831/66 <sup>5</sup> 31, 1966, p. 1013 ned as the Town of Canmore	arch results page of Annexation PDF's) <u>Effective Date</u> : <u>Authority Date</u> :	
Incorporat Municipal E Status: Authority: Gazette: Comments Status:	ion Histo Boundary Tow Ord May <u>s</u> : Fori Villa Min Jan	<b>Y</b> <u>Document Search</u> (url to sea n er in Council 831/66 <sup>7</sup> 31, 1966, p. 1013 ned as the Town of Canmore ge	arch results page of Annexation PDF's) <u>Effective Date</u> : <u>Authority Date</u> : <u>Effective Date</u> : <u>Authority Date</u> :	May 16, 1966 January 01, 1965

The Municipal Profiles are a compilation of statistical, financial, and other information about municipalities in the Province of Alberta. The information is based on reports submitted and data made available to Alberta Municipal Affairs as of today. The Ministry is not responsible for the accuracy of the information. Users are encouraged to verify the accuracy of the information contained in the Municipal Profiles before relving on it



### **Contacts Profile**

Created on 5/3/2024 12:49:06PM

### Town of Canmore

Municipal Code: 0050

Fax: 403-678-1524

Canmore, AB T1W 3K1 Phone: 403-678-1500

902 - 7 Avenue

Web Site: <u>www.canmore.ca</u> Email: communications@canmore.ca

### Hours of Operation:

8:30am-4:30pm Mon-Fri

#### Mayor

Sean Krausert Email: sean.krausert@canmore.ca

#### Councillors

Tanya Foubert Jeff Mah Wade Graham Karen Marra Jeff Hilstad Joanna McCallum

#### **Chief Administrative Officer**

Sally Caudill **Email:** sally.caudill@canmore.ca

### **MLA & Constituency**

Sarah Elmeligi, Banff-Kananaskis



### **Statistics Profile** Created on 5/3/2024 12:50:51PM

### Town of Canmore

Municipal Code:0050

### Membership in regional services commissions

Bow Valley Regional Transit Services Commission Bow Valley Waste Management Commission

	<u>2021</u>	<u>2020</u>	<u>2019</u>	<u>2018</u>	<u>2017</u>
Population			13,992	13,992	13,992
Total Full-Time Municipal Positions	186	185	183	172	157
Total Area of Municipality (Hectares)	6,714.0	6,714.0	6,714.0	6,736.0	6,736.0
Number of Hamlets (Specialized Municipalities & Municipal Districts Only)					
Length of all Open Roads Maintained (Kilometers)	81.59	84.47	84.47	84.48	84.23
Water Mains Length (Kilometers)	112.54	111.85	111.85	111.54	104.96
Wastewater Mains Length (Kilometers)	109.66	109.09	109.09	108.81	104.73
Storm Drainage Mains Length (Kilometers)	34.60	35.02	35.02	34.96	32.68
Number of Residences (Summer Villages Only)					
Number of Dwelling Units	9,173	8,248	8,248	8,248	8,248



<u>2021</u>

Created on 5/3/2024 12:52:16PM

### Town of Canmore

 Municipal Code:
 0050

 2020
 2019

Assets	<u>2021</u>	<u>2020</u>	<u>2019</u>
Cash and Temporary Investments	\$47,961,452	\$55,412,424	\$40,169,943
Taxes & Grants in Place of Taxes Receivable	φ+ <i>1</i> ,901,432	ψ <b>3</b> 3,412,424	φ <del>+</del> 0,109,9 <del>4</del> 3
Current	519,197	811,540	512,429
Arrears	177,928	113,012	155,173
Allowance	0	0	0
Receivable From Other Governments	63,134	62,201	441,708
Loans Receivable	0	02,201	0
Trade and Other Receivables	5,971,822	7,891,565	5,658,183
Debt Charges Recoverable	0	0	0
Inventories Held for Resale			
Land	2,841,131	573,603	387,081
Other	0	0	0
Long Term Investments	38,666,964	36,983,078	50,993,155
Other Current Assets	0	0	0
Other Long Term Assets	0	0	0
Total Financial Assets	\$96,201,628	\$101,847,423	\$98,317,672
Liabilities			
Temporary Loans Payable	\$0	\$0	\$0
Payable to Other Governments	0	0	0
Accounts Payable & Accrued Liabilities	6,020,875	10,124,164	5,578,986
Deposit Liabilities	2,184,293	2,793,313	0
Deferred Revenue	19,031,448	28,931,819	38,263,703
Long Term Debt	47,730,011	46,181,022	37,750,057
Other Current Liabilities	0	0	0
Other Long Term Liabilities	0	0	0
Total Liabilities	\$74,966,627	\$88,030,318	\$81,592,746
Net Financial Assets (Net Debt)	\$21,235,001	\$13,817,105	\$16,724,926
Non-Financial Assets			
Tangible Capital Assets	\$381,928,910	\$365,439,616	\$327,469,655
Inventory for Consumption	3,588,420	4,245,949	4,133,816
Prepaid Expenses	356,965	416,857	416,900
Total Non-Financial Assets	\$385,874,295	\$370,102,422	\$332,020,371
Accumulated Surplus	\$407,109,296	\$383,919,527	\$348,745,297



Created on 5/3/2024 12:52:16PM

Town of Canmore	Ν	Municipal Code: 0050		
	<u>2021</u>	<u>2020</u>	<u>2019</u>	
Accumulated Surplus				
Unrestricted Surplus	12,457,872	10,672,114	10,813,033	
Restricted Surplus	58,429,634	53,988,819	48,212,666	
Equity in Tangible Capital Assets	336,221,790	319,258,594	289,719,598	

	<u>2021</u>	<u>2020</u>	<u>2019</u>
Debt Limit Information			
Debt limit	84,427,658	85,084,029	81,758,096
Actual debt	39,929,639	40,700,706	32,135,819
Debt servicing limit	14,071,276	14,180,672	13,626,349
Actual servicing	4,352,926	4,506,070	3,868,095
Education Taxes	22,337,854	20,520,663	18,672,059



# Property Tax Rates Profile

Created on 5/3/2024 12:53:32PM

# Town of Canmore

Municipal Code: 0050

### Property Tax Rates (expressed in mills)

2022	<u>Residential/</u> <u>Farmland</u>	<u>Non-Residential</u>
Municipal Tax Rate	2.2920	7.1815
Education - Alberta School Foundation Fund Tax Rate	2.5826	3.6473
Allowance For Non-Collection of Requisitioned Taxes	0	0
Seniors Lodge Accommodation Tax Rate	0.1705	0.1705

2021	<u>Residential/</u> <u>Farmland</u>	<u>Non-Residential</u>
Municipal Tax Rate	2.3303	7.5958
Education - Alberta School Foundation Fund Tax Rate	2.5939	4.0627
Allowance For Non-Collection of Requisitioned Taxes	0	0
Seniors Lodge Accommodation Tax Rate	0.1933	0.1933

2020	<u>Residential/</u> <u>Farmland</u>	Non-Residential
Municipal Tax Rate	2.2500	7.0154
Education - Alberta School Foundation Fund Tax Rate	2.4786	3.3333
Allowance For Non-Collection of Requisitioned Taxes	0	0
Seniors Lodge Accommodation Tax Rate	0.1152	0.1152

### Assessment Profile

1berta

Government

Created on 5/3/2024 12:54:55PM

Town of Canmore			Municipal Code: 0050
	<u>2024</u>	<u>2023</u>	<u>2022</u>
Equalized Assessment			
Residential	\$9,341,142,401	\$7,601,912,031	\$7,161,164,478
Farmland	0	0	0
Non-residential	1,669,721,796	1,364,608,285	1,230,386,666
Non-residential linear	54,395,280	51,237,660	49,801,440
Non-residential railway	0	0	0
Non-res. co-generating M&E	0	0	0
Machinery and equipment	411,370	391,230	389,240
Total	\$11,065,670,847	\$9,018,149,206	\$8,441,741,824
Equalized municipal tax rates*	0	0	0.0031
* The formula is to divide prior year's Municipa	al Property Taxes by current	year's Total Equalized As	ssessment
Assessment Statistics			
Total assessment services cost	\$0	\$0	\$0
Number of Asst. Complaints Heard by Assessment Review Board	0	0	0

Alb. Gove			Location and History Pro			
Town	of Cards	ston			Municipal Code	e: 00
Location	Descriptio	n	View Location Map (url to the pdf lo	ocation map)		
qwī	Rge	Mer		Longitude	Latitude	
3	25	W4		113°18'	49°12'	
ncorpora	ghbour: Ca ation Histo	ry	·			
Incorpora Municipal	ation Histo	r <b>y</b> Documen	ounty <u>ht Search</u> (url to search results page			
Incorpora <u>Municipal</u> <u>Status</u> :	ation Histor Boundary Tow	<b>ry</b> Documen 'n	nt <u>Search</u> (url to search results page	Effective Date:	July 02, 19	
Incorpora <u>Municipal</u> <u>Status</u> : Authority	ation Histor <u>Boundary</u> Tow <u>2</u> : Ord	<b>ry</b> Documen m inance #4	n <u>t Search</u> (url to search results page 43, June 12, 1901		July 02, 19 June 22, 19	
Incorpora <u>Municipal</u> <u>Status</u> : <u>Authority</u> <u>Gazette</u> :	ation Histor Boundary Tow <u>(</u> : Ord Jun	<b>ry</b> Documen 'n inance #4 29, 1901,	h <u>t Search</u> (url to search results page 3, June 12, 1901 , p. 3	Effective Date:	•	
Incorpora <u>Municipal</u> <u>Status</u> : <u>Authority</u> <u>Gazette</u> :	ation Histor Boundary Tow <u>(</u> : Ord Jun	<b>ry</b> Documen 'n inance #4 29, 1901,	n <u>t Search</u> (url to search results page 43, June 12, 1901	Effective Date:	•	
Incorpora <u>Municipal</u> <u>Status</u> : Authority	ation Histor Boundary Tow <u>(</u> : Ord Jun	ry Documen inance #4 29, 1901, prporated	h <u>t Search</u> (url to search results page 3, June 12, 1901 , p. 3	Effective Date:	•	01
Incorpora <u>Municipal</u> <u>Status</u> : <u>Authority</u> <u>Gazette</u> : <u>Commen</u>	ation Histor I Boundary Tow <u>(</u> : Ord Jun ts: Inco Villa	ry Documen inance #4 29, 1901, prporated	nt <u>Search</u> (url to search results page 3, June 12, 1901 , p. 3 as the Town of Cardston.	Effective Date: Authority Date:	June 22, 19	901 98
Incorpora Municipal Status: Authority Gazette: Commen Status:	ation Histor Boundary Tow <u>2</u> : Ord Jun <u>ts</u> : Inco Villa <u>2</u> : Ord Feb	ry Documen inance #4 29, 1901, orporated age er in Cour 15 1899,	n <u>t Search</u> <i>(url to search results page</i> 13, June 12, 1901 , p. 3 as the Town of Cardston.	Effective Date: Authority Date: Effective Date:	June 22, 19 December 29, 18	98

The Municipal Profiles are a compilation of statistical, financial, and other information about municipalities in the Province of Alberta. The information is based on reports submitted and data made available to Alberta Municipal Affairs as of today. The Ministry is not responsible for the accuracy of the information. Users are encouraged to verify the accuracy of the information contained in the Municipal Profiles before relving on it



### **Contacts Profile**

Created on 5/3/2024 12:49:07PM

# Town of Cardston

### Web Site: <u>www.cardston.ca</u> Email: info@cardston.ca

# Hours of Operation:

9:00am-4:30pm Mon-Fri

### Mayor

Maggie Kronen Email: mayor@cardston.ca

### Councillors

Paula Brown John M Grainger Allan Burton Marsha Jensen Tim Court Jared Kenly

### **Chief Administrative Officer**

Jeff Shaw Email: jeff@cardston.ca

### MLA & Constituency

Honourable Joseph Schow, Cardston-Siksika

The Municipal Profiles are a compilation of statistical, financial, and other information about municipalities in the Province of Alberta. The information is based on reports submitted and data made available to Alberta Municipal Affairs as of today. The Ministry is not responsible for the accuracy of the information. Users are encouraged to verify the accuracy of the information contained in the Municipal Profiles before relying on it

Municipal Code: 0052

PO Box 280 Cardston, AB T0K 0K0 Phone: 403-653-3366 Fax: 403-653-2499



### Statistics Profile Created on 5/3/2024 12:50:52PM

Town of Cardston

Municipal Code:0052

### Membership in regional services commissions

Chief Mountain Regional Solid Waste Services Commission

Oldman River Regional Services Commission

	<u>2021</u>	<u>2020</u>	<u>2019</u>	<u>2018</u>	<u>2017</u>
Population			3,909	3,909	3,585
Total Full-Time Municipal Positions	26	26	25	26	25
Total Area of Municipality (Hectares)	836.0	836.0	836.0	844.5	844.5
Number of Hamlets (Specialized Municipalities & Municipal Districts Only)					
Length of all Open Roads Maintained (Kilometers)	51.96	51.96	51.96	50.39	50.39
Water Mains Length (Kilometers)	73.06	73.06	73.06	72.08	72.08
Wastewater Mains Length (Kilometers)	50.01	50.01	50.01	48.95	48.95
Storm Drainage Mains Length (Kilometers)	25.22	25.22	25.22	25.22	25.22
Number of Residences (Summer Villages Only)					
Number of Dwelling Units	1,290	1,295	1,282	1,279	1,277



Created on 5/3/2024 12:52:17PM

### Town of Cardston

2021 2020 <u>2019</u> Assets \$1,851,889 \$2,121,165 \$1,768,761 Cash and Temporary Investments Taxes & Grants in Place of Taxes Receivable 72,293 Current 81,250 81,581 Arrears 35,690 43,356 25,664 0 0 Allowance 445,081 1,447,589 269,244 **Receivable From Other Governments** Loans Receivable 0 0 620,500 1,059,462 Trade and Other Receivables 859,351 **Debt Charges Recoverable** 0 0 Inventories Held for Resale Land 409,407 409,407 459,489 Other 0 0 5,657,398 3,051,777 2,912,518 Long Term Investments 0 0 Other Current Assets 0 0 Other Long Term Assets **Total Financial Assets** \$7,766,087 \$9,340,066 \$6,576,719 Liabilities \$0 \$0 **Temporary Loans Payable** Payable to Other Governments 0 0 637,516 636,640 470,324 Accounts Payable & Accrued Liabilities **Deposit Liabilities** 0 0 **Deferred Revenue** 971,184 1,150,574 882,751 Long Term Debt 2,605,200 2,928,859 494,965 Other Current Liabilities 0 0 0 Other Long Term Liabilities 0 **Total Liabilities** \$4,213,900 \$4,716,073 \$1,848,040 \$5,126,166 \$3,050,014 \$4,728,679 Net Financial Assets (Net Debt) **Non-Financial Assets Tangible Capital Assets** \$51,730,858 \$52,140,448 \$48,302,068 Inventory for Consumption 596,786 604,091 586,504

#### Prepaid Expenses 2,803 38,938 0 **Total Non-Financial Assets** \$52,330,447 \$52,783,477 \$48,888,572 Accumulated Surplus \$57,456,613 \$55,833,491 \$53,617,251

The Municipal Profiles are a compilation of statistical, financial, and other information about municipalities in the Province of Alberta . The information is based on reports submitted and data made available to Alberta Municipal Affairs as of today. The Ministry is not responsible for the accuracy of the information. Users are encouraged to verify the accuracy of the information contained in the Municipal Profiles before relvina on it

Municipal Code: 0052

0

0

0

0

0

0

\$0

0

0

0

0



Created on 5/3/2024 12:52:17PM

Town of Cardston		М	unicipal Code: 0052
	<u>2021</u>	<u>2020</u>	<u>2019</u>
Accumulated Surplus			
Unrestricted Surplus	985,723	967,741	1,162,900
Restricted Surplus	7,345,232	5,654,161	4,647,248
Equity in Tangible Capital Assets	49,125,658	49,211,589	47,807,103

	<u>2021</u>	<u>2020</u>	<u>2019</u>
Debt Limit Information			
Debt limit	17,048,003	19,098,129	14,724,978
Actual debt	2,605,200	2,928,859	494,965
Debt servicing limit	2,841,334	3,183,022	2,454,163
Actual servicing	244,662	418,594	187,648
Education Taxes	925,779	909,625	896,832



## Property Tax Rates Profile

Created on 5/3/2024 12:53:32PM

## Town of Cardston

Municipal Code: 0052

### Property Tax Rates (expressed in mills)

2022	<u>Residential/</u> <u>Farmland</u>	<u>Non-Residential</u>
Municipal Tax Rate	7.3300	12.5400
Education - Alberta School Foundation Fund Tax Rate	2.5975	3.5460
Allowance For Non-Collection of Requisitioned Taxes	0	0
Seniors Lodge Accommodation Tax Rate	0.2040	0.2040

2021	<u>Residential/</u> Farmland	Non-Residential
Municipal Tax Rate	7.5950	12.8930
Education - Alberta School Foundation Fund Tax Rate	2.6397	3.7920
Allowance For Non-Collection of Requisitioned Taxes	0	0
Seniors Lodge Accommodation Tax Rate	0.2136	0.2136

2020	<u>Residential/</u> <u>Farmland</u>	Non-Residential
Municipal Tax Rate	7.3996	12.7850
Education - Alberta School Foundation Fund Tax Rate	2.6278	3.5664
Allowance For Non-Collection of Requisitioned Taxes	0	0
Seniors Lodge Accommodation Tax Rate	0.2156	0.2156

1berta Government

### Assessment Profile

Created on 5/3/2024 12:54:55PM

Town of Cardston			Municipal Code: 0052
	<u>2024</u>	<u>2023</u>	<u>2022</u>
Equalized Assessment			
Residential	\$351,028,901	\$313,698,422	\$296,751,515
Farmland	69,000	69,000	73,000
Non-residential	42,005,302	41,554,644	39,376,054
Non-residential linear	5,996,930	4,601,520	4,504,090
Non-residential railway	0	0	0
Non-res. co-generating M&E	0	0	0
Machinery and equipment	370,490	235,470	230,330
Total =	\$399,470,623	\$360,159,056	\$340,934,989
	0	0	0.0000
Equalized municipal tax rates*	0	0	0.0080
* The formula is to divide prior year's Municipal	Property Taxes by current y	year's Total Equalized Ass	essment
Assessment Statistics			
Total assessment services cost	\$0	\$0	\$0
Number of Asst. Complaints Heard by Assessment Review Board	0	0	0

Govern	nment		ation and History Profile ted on 5/3/2024 12:47:12PM	
Town o	of Carst	airs		Municipal Code: 0
Location D	)escriptio	n <u>View</u>	Location Map (url to the pdf location map)	
Twp	Rge	Mer	Longitude	Latitude
30	1	W5	114°6'	51°34'
ncorporat	ion Histo	-	·	
Incorporat	ion Histo Boundary	r <b>y</b> Document Sea	arch (url to search results page of Annexation PDF's)	
Incorporat <u>Municipal I</u> <u>Status</u> :	tion Histor Boundary Tow	<b>ry</b> Document Sea n	arch (url to search results page of Annexation PDF's)	September 01, 1966
Incorporat <u>Municipal I</u> <u>Status</u> : <u>Authority</u> :	tion Histor Boundary Tow Ord	r <b>y</b> Document Sea n er in Council 1	arch (url to search results page of Annexation PDF's) <u>Effective Date</u> : <u>Authority Date</u> :	September 01, 1966 August 23, 1966
Incorporat <u>Municipal I</u> <u>Status</u> : <u>Authority</u> : <u>Gazette</u> :	tion Histor Boundary Tow Ord Aug	r <b>y</b> Document Sea n er in Council 1 31, 1966, p. 1	arch (url to search results page of Annexation PDF's) <u>Effective Date</u> : 564/66 <u>Authority Date</u> : 586	•
Incorporat <u>Municipal I</u> <u>Status</u> : <u>Authority</u> : <u>Gazette</u> :	tion Histor Boundary Tow Ord Aug	r <b>y</b> Document Sea n er in Council 1 31, 1966, p. 1	arch (url to search results page of Annexation PDF's) <u>Effective Date</u> : <u>Authority Date</u> :	•
Incorporat	tion Histor Boundary Tow Ord Aug	r <b>y</b> Document Sea n er in Council 1 31, 1966, p. 1 med as the Tov	arch (url to search results page of Annexation PDF's) <u>Effective Date</u> : 564/66 <u>Authority Date</u> : 586	•
Incorporat <u>Municipal I</u> <u>Status</u> : <u>Authority</u> : <u>Gazette</u> : <u>Comments</u>	tion Histor Boundary Tow Ord Aug <u>s</u> : Forn Villa	r <b>y</b> Document Sea n er in Council 1 31, 1966, p. 1 med as the Tov	arch (url to search results page of Annexation PDF's) Effective Date: 564/66 S86 vn of Carstairs. Effective Date: Effective Date:	August 23, 1966
Incorporat Municipal I Status: Authority: Gazette: Comment: Status:	tion Histor Boundary Tow Ord Aug s: Forn Silla Ord Jun	ry Document Sea n er in Council 1 31, 1966, p. 1 med as the Tov nge er in Council 1 15, 1903, p. 4	arch (url to search results page of Annexation PDF's) Effective Date: 564/66 S86 vn of Carstairs. Effective Date: Effective Date:	August 23, 1966 May 15, 1903

The Municipal Profiles are a compilation of statistical, financial, and other information about municipalities in the Province of Alberta. The information is based on reports submitted and data made available to Alberta Municipal Affairs as of today. The Ministry is not responsible for the accuracy of the information. Users are encouraged to verify the accuracy of the information contained in the Municipal Profiles before relving on it



### **Contacts Profile**

Created on 5/3/2024 12:49:07PM

## Town of Carstairs

Web Site: <u>www.carstairs.ca</u> Email: rickb@carstairs.ca

### Hours of Operation:

8:00am-4:00pm Mon-Fri

#### Mayor

Lance Colby Email: lancec@carstairs.ca

#### Councillors

Dean Allan Martin Ratz Sheldon Ball Jerry Roberts Angela Fricke Shannon Wilcox

#### **Chief Administrative Officer**

Rick Blair Email: rickb@carstairs.ca

#### **MLA & Constituency**

Honourable Nathan Cooper, Olds-Didsbury-Three Hills

The Municipal Profiles are a compilation of statistical, financial, and other information about municipalities in the Province of Alberta. The information is based on reports submitted and data made available to Alberta Municipal Affairs as of today. The Ministry is not responsible for the accuracy of the information. Users are encouraged to verify the accuracy of the information contained in the Municipal Profiles before relying on it

Municipal Code: 0056

PO Box 370 Carstairs, AB T0M 0N0 **Phone:** 403-337-3341 **Fax:** 403-337-3343



### Statistics Profile Created on 5/3/2024 12:50:52PM

Town of Carstairs

Municipal Code:0056

#### Membership in regional services commissions

Mountain View Regional Waste Management Commission Mountain View Regional Water Services Commission

	<u>2021</u>	<u>2020</u>	<u>2019</u>	<u>2018</u>	<u>2017</u>
Population			4,077	4,077	4,077
Total Full-Time Municipal Positions	48	42	37	30	30
Total Area of Municipality (Hectares)	1,116.0	1,116.0	1,116.0	1,100.0	1,100.0
Number of Hamlets (Specialized Municipalities & Municipal Districts Only)					
Length of all Open Roads Maintained (Kilometers)	36.06	36.06	36.06	31.63	31.63
Water Mains Length (Kilometers)	31.54	31.54	30.51	29.53	29.53
Wastewater Mains Length (Kilometers)	35.90	35.90	35.09	32.78	32.78
Storm Drainage Mains Length (Kilometers)	13.12	13.12	13.12	12.69	12.69
Number of Residences (Summer Villages Only)					
Number of Dwelling Units	2,060	1,953	1,952	1,858	1,902



Created on 5/3/2024 12:52:17PM

### Town of Carstairs

2021 2020 <u>2019</u> Assets \$6,017,572 \$4,618,208 \$2,926,374 Cash and Temporary Investments Taxes & Grants in Place of Taxes Receivable Current 158,929 270,669 244,505 103,492 Arrears 52,223 106,288 0 0 Allowance **Receivable From Other Governments** 216,991 35.896 464,294 Loans Receivable 0 0 407,575 438,552 393,920 Trade and Other Receivables **Debt Charges Recoverable** 0 0 Inventories Held for Resale Land 506,520 422,595 422,595 Other 0 0 Long Term Investments 0 0 0 Other Current Assets 0 0 0 Other Long Term Assets **Total Financial Assets** \$7,359,810 \$5,892,208 \$4,555,180 Liabilities \$0 \$0 \$0 **Temporary Loans Payable** Payable to Other Governments 0 0 1,411,613 319,275 325,604 Accounts Payable & Accrued Liabilities **Deposit Liabilities** 19,800 16,900 16,100 **Deferred Revenue** 186,449 723,390 100,786 Long Term Debt 3,955,326 3,498,931 4,988,740 Other Current Liabilities 277,736 203,073 254,168 Other Long Term Liabilities 0 111,946 124,353 **Total Liabilities** \$5,949,657 \$4,924,610 \$5,758,656 \$1,410,153 \$967,598 \$(1,203,476) Net Financial Assets (Net Debt) **Non-Financial Assets** 

Accumulated Surplus	\$57,810,256	\$54,595,063	\$53,187,476
Total Non-Financial Assets	\$56,400,103	\$53,627,465	\$54,390,952
Prepaid Expenses	0	9,965	5,871
Inventory for Consumption	15,965	0	0
Tangible Capital Assets	\$56,384,138	\$53,617,500	\$54,385,081

The Municipal Profiles are a compilation of statistical, financial, and other information about municipalities in the Province of Alberta . The information is based on reports submitted and data made available to Alberta Municipal Affairs as of today. The Ministry is not responsible for the accuracy of the information. Users are encouraged to verify the accuracy of the information contained in the Municipal Profiles before relvina on it

Municipal Code: 0056

0

0

0

0

0

0

0

0



Created on 5/3/2024 12:52:17PM

Town of Carstairs		М	Municipal Code: 0056	
	<u>2021</u>	<u>2020</u>	<u>2019</u>	
Accumulated Surplus				
Unrestricted Surplus	1,090,607	561,215	479,965	
Restricted Surplus	4,389,570	3,915,279	3,311,170	
Equity in Tangible Capital Assets	52,330,079	50,118,569	49,396,341	

	<u>2021</u>	<u>2020</u>	<u>2019</u>
Debt Limit Information			
Debt limit	16,055,811	15,703,235	12,651,588
Actual debt	3,955,326	3,498,931	4,988,740
Debt servicing limit	2,675,969	2,617,206	2,108,598
Actual servicing	1,045,800	1,190,706	1,079,722
Education Taxes	1,702,140	1,698,409	1,650,644



## Property Tax Rates Profile

Created on 5/3/2024 12:53:32PM

## Town of Carstairs

Municipal Code: 0056

### Property Tax Rates (expressed in mills)

2022	<u>Residential/</u> <u>Farmland</u>	Non-Residential
Municipal Tax Rate	6.7955	8.7103
Education - Alberta School Foundation Fund Tax Rate	2.5097	3.8490
Allowance For Non-Collection of Requisitioned Taxes	0	0
Seniors Lodge Accommodation Tax Rate	0.3495	0.3495

2021	<u>Residential/</u> <u>Farmland</u>	<u>Non-Residential</u>
Municipal Tax Rate	6.8577	8.6710
Education - Alberta School Foundation Fund Tax Rate	2.6114	3.6867
Allowance For Non-Collection of Requisitioned Taxes	0	0
Seniors Lodge Accommodation Tax Rate	0.3810	0.3810

2020	<u>Residential/</u> <u>Farmland</u>	Non-Residential
Municipal Tax Rate	6.8169	8.6302
Education - Alberta School Foundation Fund Tax Rate	2.5817	3.8757
Allowance For Non-Collection of Requisitioned Taxes	0	0
Seniors Lodge Accommodation Tax Rate	0.3853	0.3885

1berta Government

### Assessment Profile

Created on 5/3/2024 12:54:56PM

Town of Carstairs			Municipal Code: 0056
	<u>2024</u>	<u>2023</u>	<u>2022</u>
Equalized Assessment			
Residential	\$746,053,380	\$610,788,136	\$570,910,082
Farmland	345,000	333,390	333,920
Non-residential	56,776,318	55,643,359	53,779,258
Non-residential linear	11,184,270	10,536,740	10,320,000
Non-residential railway	0	0	0
Non-res. co-generating M&E	0	0	0
Machinery and equipment	105,070	98,620	124,990
Total =	\$814,464,038	\$677,400,245	\$635,468,250
Equalized municipal tax rates*	0	0	0.0069
* The formula is to divide prior year's Municipal	Property Taxes by current	year's Total Equalized Ass	essment
Assessment Statistics			
Total assessment services cost	\$0	\$0	\$0
Number of Asst. Complaints Heard by Assessment Review Board	0	0	0

Gove	erta P		Location and History Pro Created on 5/3/2024 12:47:13PM		
Town o	of Casto	or			Municipal Code:
Location I	Descriptio	า	View Location Map (url to the pdf lo	cation map)	
Twp	Rge	Mer		Longitude	Latitude
37	14	W4		111°53'	52°13'
Incorpora	tion Histor	y J	Paintearth No. 18		
Incorpora	tion Histor	y J	Paintearth No. 18 ent <u>Search</u> (url to search results page	of Annexation PDF's)	
Incorpora	tion Histor	<b>y</b> Docume		of Annexation PDF's) Effective Date:	June 27, 191
Incorpora Municipal	tion Histor Boundary Tow	<b>y</b> Docume			June 27, 191 July 07, 191
Incorpora <u>Municipal</u> <u>Status</u> : <u>Authority</u> <u>Gazette</u> :	tion Histor Boundary Tow : Orde	y Docume n er in Cou	e <u>nt Search</u> <i>(url to search results page</i> uncil 359/10 J. p. 369	Effective Date:	
Incorpora <u>Municipal</u> <u>Status</u> : <u>Authority</u> <u>Gazette</u> :	tion Histor Boundary Tow : Orde	y Docume n er in Cou	e <mark>nt Search</mark> (url to search results page uncil 359/10	Effective Date:	
Incorpora <u>Municipal</u> <u>Status</u> :	tion Histor Boundary Tow : Orde	<b>y</b> Docume n er in Cou 30, 1910 cted as t	e <u>nt Search</u> <i>(url to search results page</i> uncil 359/10 J. p. 369	Effective Date:	
Incorpora <u>Municipal</u> <u>Status</u> : <u>Authority</u> <u>Gazette</u> : <u>Commen</u>	tion Histor Boundary Tow : Orde Jul 3 ts: Erec Villa	y Docume n er in Cou 30, 1910 cted as t ge	e <u>nt Search</u> <i>(url to search results page</i> uncil 359/10 J. p. 369	Effective Date: Authority Date:	July 07, 191
Incorpora <u>Municipal</u> <u>Status</u> : <u>Authority</u> <u>Gazette</u> : <u>Comment</u> <u>Status</u> :	tion Histor Boundary Tow : Orde Jul 3 ts: Erec Villa	y Docume n er in Cou 30, 1910 cted as t ge ge er in Cou	ent Search <i>(url to search results page</i> uncil 359/10 , p. 369 he Town of Castor.	Effective Date: Authority Date: Effective Date:	July 07, 191 November 26, 190

The Municipal Profiles are a compilation of statistical, financial, and other information about municipalities in the Province of Alberta. The information is based on reports submitted and data made available to Alberta Municipal Affairs as of today. The Ministry is not responsible for the accuracy of the information. Users are encouraged to verify the accuracy of the information contained in the Municipal Profiles before relving on it



### **Contacts Profile**

Created on 5/3/2024 12:49:07PM

## Town of Castor

#### Municipal Code: 0058

Castor, AB T0C 0X0 Phone: 403-882-3215

Fax: 403-882-2700

PO Box 479

Web Site: <u>www.castor.ca</u> Email: donna@townofcastor.ca

#### Hours of Operation:

8:30am-4:30pm Mon-Fri

#### Mayor

Richard Elhard **Email:** mayorelhard@gmail.com

#### Councillors

Trudy Kilner Donald Sisson Kevin McDougall Brenda Wismer Robert Peach Cecil Yates

#### **Chief Administrative Officer**

Donna Rowland Email: donna@townofcastor.ca

#### **MLA & Constituency**

Honourable Nate Horner, Drumheller-Stettler



# **Statistics Profile**

Created on 5/3/2024 12:50:52PM

## Town of Castor

Municipal Code:0058

#### Membership in regional services commissions

Shirley McClellan Regional Water Services Commission

	<u>2021</u>	<u>2020</u>	<u>2019</u>	<u>2018</u>	<u>2017</u>
Population			929	929	929
Total Full-Time Municipal Positions	10	10	10	10	10
Total Area of Municipality (Hectares)	270.0	270.0	270.0	272.8	272.8
Number of Hamlets (Specialized Municipalities & Municipal Districts Only)					
Length of all Open Roads Maintained (Kilometers)	14.32	14.32	14.32	14.32	14.32
Water Mains Length (Kilometers)	10.00	10.00	10.00	10.00	10.00
Wastewater Mains Length (Kilometers)	16.10	16.10	16.10	16.10	16.10
Storm Drainage Mains Length (Kilometers)					
Number of Residences (Summer Villages Only)					
Number of Dwelling Units	458	458	458	458	458

lberta Government

Created on 5/3/2024 12:52:17PM

### Town of Castor

Municipal Code: 0058

	2021	2020	2019
Assets			<u></u>
Cash and Temporary Investments	\$630,992	\$597,617	\$339,269
Taxes & Grants in Place of Taxes Receivable			
Current	90,505	117,824	101,204
Arrears	104,814	147,895	151,015
Allowance	0	0	0
Receivable From Other Governments	10,317	32,590	6,757
Loans Receivable	0	0	0
Trade and Other Receivables	844,446	474,953	432,461
Debt Charges Recoverable	0	0	0
Inventories Held for Resale			
Land	310,785	310,785	310,785
Other	0	0	0
Long Term Investments	26,054	26,054	26,054
Other Current Assets	0	0	0
Other Long Term Assets	0	0	0
Total Financial Assets	\$2,017,913	\$1,707,718	\$1,367,545
Liabilities			•••
Temporary Loans Payable	\$0	\$0	\$0
Payable to Other Governments	0	0	0
Accounts Payable & Accrued Liabilities	330,489	406,016	191,387
Deposit Liabilities	0	0	0
Deferred Revenue	144,961	88,525	237,973
Long Term Debt	1,185,389	1,384,399	1,578,884
Other Current Liabilities	0	0	0
Other Long Term Liabilities	71,159	81,397	66,717
Total Liabilities	\$1,731,998	\$1,960,337	\$2,074,961
Net Financial Assets (Net Debt)	\$285,915	\$(252,619)	\$(707,416)
Non-Financial Assets			
Tangible Capital Assets	\$11,854,268	\$11,859,461	\$11,714,900
Inventory for Consumption	0	0	0
Prepaid Expenses	8,796	7,787	11,748
Total Non-Financial Assets	\$11,863,064	\$11,867,248	\$11,726,648
Accumulated Surplus	<u>\$12,148,979</u>	\$11,614,629	\$11,019,232



Created on 5/3/2024 12:52:17PM

Town of Castor		Μι	inicipal Code: 0058
	<u>2021</u>	<u>2020</u>	<u>2019</u>
Accumulated Surplus			
Unrestricted Surplus	981,616	641,083	592,599
Restricted Surplus	498,484	498,484	290,617
Equity in Tangible Capital Assets	10,668,879	10,475,062	10,136,016

	<u>2021</u>	<u>2020</u>	<u>2019</u>
Debt Limit Information			
Debt limit	5,869,181	5,395,413	5,239,488
Actual debt	1,185,389	1,384,399	1,578,884
Debt servicing limit	978,197	899,236	873,248
Actual servicing	205,464	256,557	260,968
Education Taxes	214,546	213,086	210,596



## Property Tax Rates Profile

Created on 5/3/2024 12:53:32PM

## Town of Castor

Municipal Code: 0058

### Property Tax Rates (expressed in mills)

2022	<u>Residential/</u> <u>Farmland</u>	<u>Non-Residential</u>
Municipal Tax Rate	11.6618	18.7142
Education - Alberta School Foundation Fund Tax Rate	2.6100	4.0000
Allowance For Non-Collection of Requisitioned Taxes	0	0
Seniors Lodge Accommodation Tax Rate	0.5190	0.5190

2021	<u>Residential/</u> <u>Farmland</u>	<u>Non-Residential</u>
Municipal Tax Rate	11.6060	18.6246
Education - Alberta School Foundation Fund Tax Rate	2.5570	3.8880
Allowance For Non-Collection of Requisitioned Taxes	0	0
Seniors Lodge Accommodation Tax Rate	0.5060	0.5060

2020	<u>Residential/</u> <u>Farmland</u>	Non-Residential
Municipal Tax Rate	11.4911	18.4402
Education - Alberta School Foundation Fund Tax Rate	2.5690	3.6190
Allowance For Non-Collection of Requisitioned Taxes	0	0
Seniors Lodge Accommodation Tax Rate	0.4930	0.4930

1berta Government

### Assessment Profile

Created on 5/3/2024 12:54:56PM

Town of Castor		Ν	Iunicipal Code: 0058
	<u>2024</u>	<u>2023</u>	<u>2022</u>
Equalized Assessment			
Residential	\$63,399,443	\$62,936,390	\$63,217,117
Farmland	26,460	26,460	26,460
Non-residential	12,597,739	12,183,189	12,635,145
Non-residential linear	1,617,470	1,468,610	1,432,440
Non-residential railway	0	0	0
Non-res. co-generating M&E	0	0	0
Machinery and equipment	87,430	82,060	80,090
Total	\$77,728,542	\$76,696,709	\$77,391,252
Equalized municipal tax rates*	0	0	0.0162
* The formula is to divide prior year's Municipal F	Property Taxes by current y	ear's Total Equalized Asse	essment
Assessment Statistics			
Total assessment services cost	\$0	\$0	\$0
Number of Asst. Complaints Heard by Assessment Review Board	0	0	0

Gove	rnment		ocation and History Profile reated on 5/3/2024 12:47:13PM		
Town o	of Clare	sholm			Municipal Code: 00
Location	Descriptio	n <u>v</u>	View Location Map (url to the pdf location ma	ap)	
Twp	Rge	Mer		Longitude	Latitude
12	27	W4		113°35'	50°2'
ncorpora	tion Histor	ry	Strict of Willow Creek No. 26	ation PDF's)	
Incorpora Municipal	ition Histor	r <b>y</b> Document	Search (url to search results page of Annex	,	August 24, 4005
Incorpora <u>Municipal</u> <u>Status</u> :	tion Histor Boundary Tow	r <b>y</b> Document	<u>Search</u> (url to search results page of Annex	ffective Date:	August 31, 1905
Incorpora <u>Municipal</u> <u>Status</u> : Authority	tion Histor Boundary Tow	r <b>y</b> Document n clamation (	<u>Search</u> (url to search results page of Annex <u>Et</u> Order in Council 398/05	,	-
Incorpora <u>Municipal</u> <u>Status</u> : <u>Authority</u> <u>Gazette</u> :	tion Histor Boundary Tow <u>r</u> : Prod Oct ts: Ered	r <b>y</b> Document n clamation ( 31, 1905, j cted as the	<u>Search</u> (url to search results page of Annex <u>Et</u> Order in Council 398/05	ffective Date: uthority Date: laresholm as a to	August 19, 1905
Incorpora <u>Municipal</u> <u>Status</u> : <u>Authority</u> <u>Gazette</u> : <u>Commen</u>	tion Histor Boundary Tow <u>r</u> : Prod Oct ts: Ered	r <b>y</b> Document n clamation ( 31, 1905, p cted as the official act	Search (url to search results page of Annex.         Eff         Order in Council 398/05         D. 4         Town of Claresholm. The incorporation of C         carried out by the Northwest Territorial Administration	ffective Date: uthority Date: laresholm as a to	August 19, 1905
Incorpora	tion Histor Boundary Tow <u>r</u> : Prod Oct <u>ts</u> : Erec last Villa <u>r</u> : Ord	ry Document n clamation ( 31, 1905, p cted as the official act ge er in Cound	Search (url to search results page of Annex.         Drder in Council 398/05         Drder in Council 398/0	ffective Date: uthority Date: laresholm as a to nistration.	August 19, 1905 wn was the
Incorpora <u>Municipal</u> <u>Status</u> : <u>Authority</u> <u>Gazette</u> : <u>Commen</u> <u>Status</u> :	tion Histor Boundary Tow Tow CCt CCt Erec Iast Villa Crd Jun	ry Document n clamation ( 31, 1905, p cted as the official act official act ge er in Cound 15, 1903, p	Search (url to search results page of Annex.         Drder in Council 398/05         Drder in Council 398/0	ffective Date: uthority Date: laresholm as a to nistration. ffective Date:	August 19, 1905 wn was the May 30, 1903

The Municipal Profiles are a compilation of statistical, financial, and other information about municipalities in the Province of Alberta. The information is based on reports submitted and data made available to Alberta Municipal Affairs as of today. The Ministry is not responsible for the accuracy of the information. Users are encouraged to verify the accuracy of the information contained in the Municipal Profiles before relving on it



### **Contacts Profile**

Created on 5/3/2024 12:49:08PM

## Town of Claresholm

## Web Site: www.claresholm.ca

Email: info@claresholm.ca

#### Hours of Operation:

8:30am-4:00pm Mon-Thur; 8:30am-12:00pm, 1:00pm-4:00pm Fri

#### Mayor

Brad Schlossberger Email: brad.schlossberger@claresholm.ca

#### Councillors

Kieth Carlson Kandice Meister Mike Cutler Diana P. Ross Rod Kettles Craig Zimmer

#### **Chief Administrative Officer**

Abe Tinney Email: abe@claresholm.ca

#### MLA & Constituency

Chelsae Petrovic, Livingstone-Macleod

The Municipal Profiles are a compilation of statistical, financial, and other information about municipalities in the Province of Alberta. The information is based on reports submitted and data made available to Alberta Municipal Affairs as of today. The Ministry is not responsible for the accuracy of the information. Users are encouraged to verify the accuracy of the information contained in the Municipal Profiles before relying on it

Municipal Code: 0065

PO Box 1000 Claresholm, AB T0L 0T0 **Phone:** 403-625-3381 **Fax:** 403-625-3869



**Statistics Profile** Created on 5/3/2024 12:50:52PM

## Town of Claresholm

Municipal Code:0065

#### Membership in regional services commissions

**Oldman River Regional Services Commission** 

Willow Creek Regional Waste Management Services Commission

	<u>2021</u>	<u>2020</u>	<u>2019</u>	<u>2018</u>	<u>2017</u>
Population			3,780	3,780	3,780
Total Full-Time Municipal Positions	28	28	28	28	27
Total Area of Municipality (Hectares)	1,026.0	1,024.0	1,024.0	1,023.4	1,023.4
Number of Hamlets (Specialized Municipalities & Municipal Districts Only)					
Length of all Open Roads Maintained (Kilometers)	51.38	51.03	50.03	42.08	42.08
Water Mains Length (Kilometers)	53.45	53.45	53.45	70.63	70.63
Wastewater Mains Length (Kilometers)	40.34	40.34	40.34	49.01	49.01
Storm Drainage Mains Length (Kilometers)	13.11	13.11	13.11	11.90	11.90
Number of Residences (Summer Villages Only)					
Number of Dwelling Units	1,795	1,795	1,780	1,779	1,778



Created on 5/3/2024 12:52:17PM

### Town of Claresholm

Municipal Code: 0065

Assets	<u>2021</u>	<u>2020</u>	<u>2019</u>
	\$3,180,024	\$5,492,547	\$3,466,495
Cash and Temporary Investments Taxes & Grants in Place of Taxes Receivable	ψ <b>5</b> , 100,024	φ <b>0,</b> +92,047	ψJ,+00,+9J
Current	182,635	165,480	121,022
Arrears	46,216	34,262	39,110
Allowance	40,210	0,202	00,110
Receivable From Other Governments	44,677	50,735	118,190
Loans Receivable	0	0	0
Trade and Other Receivables	592,416	622,978	465,560
Debt Charges Recoverable	0	0	0
Inventories Held for Resale	-	-	-
Land	12,442	12,845	122,820
Other	0	0	0
Long Term Investments	2,400,000	0	0
Other Current Assets	0	0	0
Other Long Term Assets	0	0	0
Total Financial Assets	\$6,458,410	\$6,378,847	\$4,333,197
Liabilities			
Temporary Loans Payable	\$0	\$0	\$0
Payable to Other Governments	0	0	0
Accounts Payable & Accrued Liabilities	767,001	1,203,964	731,492
Deposit Liabilities	13,494	15,005	10,505
Deferred Revenue	1,176,787	1,497,417	681,161
Long Term Debt	5,706,118	6,135,555	3,817,778
Other Current Liabilities	0	0	0
Other Long Term Liabilities	0	0	0
Total Liabilities	\$7,663,400	\$8,851,941	\$5,240,936
Net Financial Assets (Net Debt)	\$(1,204,990)	\$(2,473,094)	\$(907,739)
Non-Financial Assets			
Tangible Capital Assets	\$33,120,826	\$32,259,548	\$29,594,404
Inventory for Consumption	118,225	122,304	130,533
Prepaid Expenses	98,152	170,956	39,335
Total Non-Financial Assets	\$33,337,203	\$32,552,808	\$29,764,272
Accumulated Surplus	\$32,132,213	\$30,079,714	\$28,856,533



Created on 5/3/2024 12:52:17PM

Town of Claresholm		Μι	unicipal Code: 0065
	<u>2021</u>	<u>2020</u>	<u>2019</u>
Accumulated Surplus			
Unrestricted Surplus	1,554,855	1,554,855	1,554,854
Restricted Surplus	3,162,650	2,400,866	1,525,053
Equity in Tangible Capital Assets	27,414,708	26,123,993	25,776,626

	<u>2021</u>	<u>2020</u>	<u>2019</u>
Debt Limit Information			
Debt limit	12,519,360	11,881,164	10,368,467
Actual debt	5,706,118	6,135,555	3,817,778
Debt servicing limit	2,086,560	1,980,194	1,728,078
Actual servicing	557,453	666,622	630,952
Education Taxes	1,241,618	1,179,413	1,148,477



## Property Tax Rates Profile

Created on 5/3/2024 12:53:32PM

## Town of Claresholm

Municipal Code: 0065

### Property Tax Rates (expressed in mills)

2022	<u>Residential/</u> <u>Farmland</u>	<u>Non-Residential</u>
Municipal Tax Rate	6.9784	11.7152
Education - Alberta School Foundation Fund Tax Rate	2.5640	4.1994
Allowance For Non-Collection of Requisitioned Taxes	0	0
Seniors Lodge Accommodation Tax Rate	0.2623	0.2623

2021	<u>Residential/</u> <u>Farmland</u>	<u>Non-Residential</u>
Municipal Tax Rate	6.9020	11.5988
Education - Alberta School Foundation Fund Tax Rate	2.6396	3.0148
Allowance For Non-Collection of Requisitioned Taxes	0	0
Seniors Lodge Accommodation Tax Rate	0.2510	0.2510

2020	<u>Residential/</u> <u>Farmland</u>	<u>Non-Residential</u>
Municipal Tax Rate	6.7691	11.3770
Education - Alberta School Foundation Fund Tax Rate	2.5379	3.7339
Allowance For Non-Collection of Requisitioned Taxes	0	0
Seniors Lodge Accommodation Tax Rate	0.2605	0.2605

### **Assessment Profile**

1berta

Government

Created on 5/3/2024 12:54:56PM

Town of Claresholm			Municipal Code: 0065
	<u>2024</u>	<u>2023</u>	<u>2022</u>
Equalized Assessment			
Residential	\$417,570,246	\$377,491,643	\$355,791,745
Farmland	154,780	154,900	154,900
Non-residential	93,108,342	92,478,842	93,542,940
Non-residential linear	8,347,220	7,884,690	7,707,700
Non-residential railway	0	0	0
Non-res. co-generating M&E	0	0	0
Machinery and equipment	1,208,030	1,172,380	1,178,860
Total =	\$520,388,618	\$479,182,455	\$458,376,145
Equalized municipal tax rates*	0	0	0.0077
* The formula is to divide prior year's Municipal	Property Taxes by current y	year's Total Equalized Ass	sessment
Assessment Statistics			
Total assessment services cost	\$0	\$0	\$0
Number of Asst. Complaints Heard by Assessment Review Board	0	0	0

Gove	rnment		Location and History Profi Created on 5/3/2024 12:47:13PM		
Town	of Coald	lale			Municipal Code: 00
Location	Descriptio	n	View Location Map (url to the pdf loc	ation map)	
Twp	Rge	Mer		Longitude	Latitude
9	20	W4		112°37'	49°43'
ncorpora	ghbour: Le	у У	-		
Incorpora Municipal	ation Histor	<b>'y</b> Docume	County nt Search (url to search results page of		
Incorpora <u>Municipal</u> <u>Status</u> :	ation Histor Boundary Tow	<b>'y</b> Docume n	nt <u>Search</u> (url to search results page o	Effective Date:	January 07, 1952
Incorpora <u>Municipal</u> <u>Status</u> : Authority	tion Histor Boundary Tow	<b>'y</b> Docume n clamatior	nt <u>Search</u> (url to search results page of order in Council 08/52		January 07, 1952 January 07, 1952
Incorpora <u>Municipal</u> <u>Status</u> : <u>Authority</u> <u>Gazette</u> :	tion Histor Boundary Tow <u>:</u> Prod	<b>y</b> Docume n clamatior 15, 1952	nt <u>Search</u> (url to search results page of n Order in Council 08/52 2, p. 2	Effective Date:	•
Incorpora Municipal Status: Authority Gazette:	tion Histor Boundary Tow <u>:</u> Prod	<b>y</b> Docume n clamatior 15, 1952	nt <u>Search</u> (url to search results page of order in Council 08/52	Effective Date:	•
Incorpora <u>Municipal</u> <u>Status</u> : <u>Authority</u> <u>Gazette</u> : <u>Commen</u>	tion Histor Boundary Tow <u>:</u> Prod	<b>y</b> Docume n clamatior 15, 1952 ned as th	nt <u>Search</u> (url to search results page of n Order in Council 08/52 2, p. 2	Effective Date:	•
Incorpora	tion Histor Boundary Tow <u>r</u> : Prod Jan <u>ts</u> : Forr Villa	<b>y</b> Docume n clamatior 15, 1952 ned as th	nt <u>Search</u> (url to search results page of n Order in Council 08/52 2, p. 2 ne Town of Coaldale.	Effective Date: Authority Date:	January 07, 1952
Incorpora Municipal Status: Authority Gazette: Commen Status:	tion Histor Boundary Tow 2: Prod Jan ts: Forr ts: Forr Villa 2: Mini Jan	Ty Docume n clamatior 15, 1952 ned as th ge sterial O 15, 1920	nt <u>Search</u> (url to search results page of n Order in Council 08/52 2, p. 2 ne Town of Coaldale.	Effective Date: Authority Date: Effective Date:	January 07, 1952 December 27, 1919

The Municipal Profiles are a compilation of statistical, financial, and other information about municipalities in the Province of Alberta. The information is based on reports submitted and data made available to Alberta Municipal Affairs as of today. The Ministry is not responsible for the accuracy of the information. Users are encouraged to verify the accuracy of the information contained in the Municipal Profiles before relving on it



### **Contacts Profile**

Created on 5/3/2024 12:49:08PM

## Town of Coaldale

Web Site: <u>www.coaldale.ca</u> Email: admin@coaldale.ca

#### Hours of Operation:

8:30am-4:30pm Mon-Fri

#### Mayor

Jack Van Rijn Email: jack.vanrijn@coaldale.ca

#### Councillors

Jacen Abrey Dale Pickering Jason Beekman Lisa Reis Bill Chapman Jordan Sailer

#### **Chief Administrative Officer**

Kalen Hastings Email: kalen.hastings@coaldale.ca

#### **MLA & Constituency**

Honourable Grant Hunter, Taber-Warner

The Municipal Profiles are a compilation of statistical, financial, and other information about municipalities in the Province of Alberta. The information is based on reports submitted and data made available to Alberta Municipal Affairs as of today. The Ministry is not responsible for the accuracy of the information. Users are encouraged to verify the accuracy of the information contained in the Municipal Profiles before relying on it

Municipal Code: 0069

P.O. Box 1236 Coaldale, AB T1M 1N1 **Phone:** 403-345-1306 **Fax:** 403-345-1311



# Statistics Profile

Created on 5/3/2024 12:50:53PM

## Town of Coaldale

Municipal Code:0069

#### Membership in regional services commissions

Lethbridge Regional Water Services Commission

	<u>2021</u>	<u>2020</u>	<u>2019</u>	<u>2018</u>	<u>2017</u>
Population			8,691	8,215	8,215
Total Full-Time Municipal Positions	53	51	48	51	42
Total Area of Municipality (Hectares)	1,410.0	1,410.0	1,410.0	1,415.0	798.5
Number of Hamlets (Specialized Municipalities & Municipal Districts Only)					
Length of all Open Roads Maintained (Kilometers)	65.00	65.00	62.82	62.82	73.82
Water Mains Length (Kilometers)	66.00	66.00	65.01	65.01	64.04
Wastewater Mains Length (Kilometers)	71.00	71.00	68.00	59.30	70.10
Storm Drainage Mains Length (Kilometers)	28.00	28.00	26.53	26.53	24.26
Number of Residences (Summer Villages Only)					
Number of Dwelling Units	3,340	3,266	3,173	3,108	3,277



Created on 5/3/2024 12:52:18PM

### Town of Coaldale

<u>2021</u> 2020 <u>2019</u> Assets \$9,769,431 \$31,240,145 \$26,464,018 Cash and Temporary Investments Taxes & Grants in Place of Taxes Receivable Current 479,415 479,494 405.094 Arrears 187,230 165,987 93,099 0 0 0 Allowance **Receivable From Other Governments** 1,129,592 231,949 219,487 Loans Receivable 0 0 0 Trade and Other Receivables 1,163,882 1,208,335 864,226 **Debt Charges Recoverable** 0 0 0 Inventories Held for Resale Land 6,196 39,672 3,810,109 Other 0 0 0 21,465,978 0 0 Long Term Investments 0 0 0 Other Current Assets 0 0 0 Other Long Term Assets **Total Financial Assets** \$34,201,724 \$31,856,033 \$33,365,582 Liabilities \$0 \$0 \$0 **Temporary Loans Payable** Payable to Other Governments 0 0 0 6,424,184 3,101,384 2,765,194 Accounts Payable & Accrued Liabilities **Deposit Liabilities** 463,182 109,612 130,029 **Deferred Revenue** 4,843,132 7,693,878 2,007,610 Long Term Debt 16,730,268 14,844,478 14,455,562 Other Current Liabilities 227,660 0 0 0 Other Long Term Liabilities 0 0 **Total Liabilities** \$26,802,636 \$25,360,436 \$21,633,101 \$7,399,088 \$8,005,146 \$10,222,932 Net Financial Assets (Net Debt) **Non-Financial Assets** \$121,954,013 \$110,061,295 \$104,489,165 **Tangible Capital Assets** 251,355 Inventory for Consumption 251,355 259,534 Prepaid Expenses 125,715 90.285 123,142 **Total Non-Financial Assets** \$125,627,172 \$113,750,753 \$105,066,841 Accumulated Surplus \$133,026,260 \$121,755,899 \$115,289,773

The Municipal Profiles are a compilation of statistical, financial, and other information about municipalities in the Province of Alberta. The information is based on reports submitted and data made available to Alberta Municipal Affairs as of today. The Ministry is not responsible for the accuracy of the information. Users are encouraged to verify the accuracy of the information contained in the Municipal Profiles before relving on it

Municipal Code: 0069



Created on 5/3/2024 12:52:18PM

Town of Coaldale		М	unicipal Code: 0069
	<u>2021</u>	<u>2020</u>	<u>2019</u>
Accumulated Surplus			
Unrestricted Surplus	1,248,342	1,248,342	2,405,167
Restricted Surplus	23,385,854	24,901,824	23,724,288
Equity in Tangible Capital Assets	108,392,064	95,605,733	89,160,318

	<u>2021</u>	<u>2020</u>	<u>2019</u>
Debt Limit Information			
Debt limit	32,480,523	29,195,316	25,953,969
Actual debt	14,844,478	14,455,562	16,730,268
Debt servicing limit	5,413,421	4,865,886	4,325,662
Actual servicing	1,414,914	1,314,197	1,425,224
Education Taxes	2,851,508	2,712,597	2,551,952



## Property Tax Rates Profile

Created on 5/3/2024 12:53:33PM

## Town of Coaldale

Municipal Code: 0069

### Property Tax Rates (expressed in mills)

2022	<u>Residential/</u> <u>Farmland</u>	<u>Non-Residential</u>
Municipal Tax Rate	8.0628	10.2806
Education - Alberta School Foundation Fund Tax Rate	2.6134	3.8462
Allowance For Non-Collection of Requisitioned Taxes	0	0
Seniors Lodge Accommodation Tax Rate	0.1531	0.1531

2021	<u>Residential/</u> <u>Farmland</u>	<u>Non-Residential</u>
Municipal Tax Rate	8.0628	9.9272
Education - Alberta School Foundation Fund Tax Rate	2.5252	3.5547
Allowance For Non-Collection of Requisitioned Taxes	0	0
Seniors Lodge Accommodation Tax Rate	0.1456	0.1456

2020	<u>Residential/</u> <u>Farmland</u>	Non-Residential
Municipal Tax Rate	8.0843	10.2216
Education - Alberta School Foundation Fund Tax Rate	2.3461	3.5000
Allowance For Non-Collection of Requisitioned Taxes	0	0
Seniors Lodge Accommodation Tax Rate	0.1406	0.1406

1berta Government

### Assessment Profile

Created on 5/3/2024 12:54:57PM

Town of Coaldale			Municipal Code: 0069
	<u>2024</u>	<u>2023</u>	<u>2022</u>
Equalized Assessment			
Residential	\$1,078,255,448	\$977,745,989	\$947,496,711
Farmland	390,030	392,260	408,140
Non-residential	168,859,002	142,895,359	128,612,004
Non-residential linear	10,236,530	9,834,300	9,373,530
Non-residential railway	0	0	0
Non-res. co-generating M&E	0	0	0
Machinery and equipment	2,558,720	2,483,880	2,469,050
Total =	\$1,260,299,730	\$1,133,351,788	\$1,088,359,435
Equalized municipal tax rates*	0	0	0.0081
* The formula is to divide prior year's Municipal	I Property Taxes by current	year's Total Equalized As	sessment
Assessment Statistics			
Total assessment services cost	\$0	\$0	\$0
Number of Asst. Complaints Heard by Assessment Review Board	0	0	0

Town of C	Colburet			
				Municipal Code: 03
Location Desc	cription	View Location Map (url to th	e pdf location map)	
	<b>ge Me</b> r 2 W4	-	Longitude 112°56'	Latitude 49°45'
Rural neighbo	our: Lethbridg	le County		
ncorporation	History			
-	-	ent Search (url to search resu	Its page of Annexation PDF's)	
<u>Status</u> :	Town		Effective Date:	June 01, 1995
Authority:	ority: Order in Council 324/95		Authority Date:	April 12, 1998
Gazette:	May 31, 19	-		
<u>Comments</u> :	Established	d as the Town of Coalhurst.		
Status:	Village		Effective Date:	January 15, 1979
Authority:	Order in Co	ouncil 32/79	Authority Date:	January 09, 1979
Gazette:	Jan 31, 197	-		
<u>Comments</u> :	Formed as	the Village of Coalhurst.		
Status:	Hamlet		Effective Date:	December 31, 1936
Authority:	Order in Co	ouncil 1657/36	Authority Date:	December 01, 1936
Gazette:	Dec 15, 193	-	· · · <del>·</del> ·· ·	
		the Village of Coalhurst to beco ent District No. 68.	ome a hamlet. This area was add	ieu (0
<u>Comments</u> :	improveme			
<u>Comments</u> : <u>Status</u> :	Village		Effective Date:	December 17, 1913
<u>Comments</u> : <u>Status</u> : <u>Authority</u> : <u>Gazette</u> :	•		<u>Effective Date</u> : <u>Authority Date</u> :	December 17, 1913 December 17, 1913

The Municipal Profiles are a compilation of statistical, financial, and other information about municipalities in the Province of Alberta. The information is based on reports submitted and data made available to Alberta Municipal Affairs as of today. The Ministry is not responsible for the accuracy of the information. Users are encouraged to verify the accuracy of the information contained in the Municipal Profiles before relving on it



### **Contacts Profile**

Created on 5/3/2024 12:49:08PM

## Town of Coalhurst

Web Site: <u>www.coalhurst.ca</u> Email: main@coalhurst.ca

#### Hours of Operation: 9:00am-4:30pm Mon-Fri

Mayor

Lyndsay Montina Email: Imontina@coalhurst.ca

#### Councillors

Scott Akkermans Jesse Potrie Heather Caldwell

Deborah Florence

#### **Chief Administrative Officer**

Shawn Patience Email: cao@coalhurst.ca

#### **MLA & Constituency**

Honourable Joseph Schow, Cardston-Siksika

The Municipal Profiles are a compilation of statistical, financial, and other information about municipalities in the Province of Alberta. The information is based on reports submitted and data made available to Alberta Municipal Affairs as of today. The Ministry is not responsible for the accuracy of the information. Users are encouraged to verify the accuracy of the information contained in the Municipal Profiles before relying on it

Municipal Code: 0360

PO Box 456 Coalhurst, AB T0L 0V0 Phone: 403-381-3033 Fax: 403-381-2924



# Statistics Profile

Created on 5/3/2024 12:50:53PM

## Town of Coalhurst

Municipal Code:0360

#### Membership in regional services commissions

Oldman River Regional Services Commission

	<u>2021</u>	<u>2020</u>	<u>2019</u>	<u>2018</u>	<u>2017</u>
Population			2,784	2,767	2,668
Total Full-Time Municipal Positions	12	12	11	11	11
Total Area of Municipality (Hectares)	272.0	272.0	272.0	272.1	272.1
Number of Hamlets (Specialized Municipalities & Municipal Districts Only)					
Length of all Open Roads Maintained (Kilometers)	25.79	25.79	24.18	24.18	24.18
Water Mains Length (Kilometers)	24.65	24.65	30.68	30.68	30.68
Wastewater Mains Length (Kilometers)	20.89	20.89	25.00	25.00	25.00
Storm Drainage Mains Length (Kilometers)	2.08	2.08	2.08	2.08	2.08
Number of Residences (Summer Villages Only)					
Number of Dwelling Units	1,027	1,101	1,101	1,078	1,078



Created on 5/3/2024 12:52:18PM

### Town of Coalhurst

Municipal Code: 0360

Assets	<u>2021</u>	<u>2020</u>	<u>2019</u>
Cash and Temporary Investments	\$11,706,841	\$11,985,687	\$8,571,790
Taxes & Grants in Place of Taxes Receivable	• • • • • • •	· · · · · · · · · ·	¥-)- ,
Current	100,141	99,406	122,112
Arrears	36,834	51,196	28,164
Allowance	0	0	0
Receivable From Other Governments	0	526,084	0
Loans Receivable	0	0	0
Trade and Other Receivables	1,072,061	211,859	3,114,580
Debt Charges Recoverable	0	0	0
Inventories Held for Resale			
Land	0	0	0
Other	0	0	0
Long Term Investments	0	0	0
Other Current Assets	0	0	0
Other Long Term Assets	0	0	0
Total Financial Assets	\$12,915,877	\$12,874,232	\$11,836,646
Liabilities -			
Temporary Loans Payable	\$0	\$0	\$0
Payable to Other Governments	0	0	0
Accounts Payable & Accrued Liabilities	357,128	168,002	133,614
Deposit Liabilities	332,371	319,564	1,176,180
Deferred Revenue	1,558,149	2,397,578	1,808,355
Long Term Debt	3,646,461	3,796,202	3,941,105
Other Current Liabilities	0	0	0
Other Long Term Liabilities	0	0	0
Total Liabilities	\$5,894,109	\$6,681,346	\$7,059,254
Net Financial Assets (Net Debt)	\$7,021,768	\$6,192,886	\$4,777,392
Non-Financial Assets			
Tangible Capital Assets	\$29,134,841	\$28,072,623	\$26,875,956
Inventory for Consumption	0	0	0
Prepaid Expenses	0	0	33,091
Total Non-Financial Assets	\$29,134,841	\$28,072,623	\$26,909,047
Accumulated Surplus =	\$36,156,609	\$34,265,509	\$31,686,439



Created on 5/3/2024 12:52:18PM

Town of Coalhurst		М	unicipal Code: 0360
	<u>2021</u>	<u>2020</u>	<u>2019</u>
Accumulated Surplus			
Unrestricted Surplus	2,599,243	1,906,981	1,087,015
Restricted Surplus	7,161,987	7,148,234	6,704,639
Equity in Tangible Capital Assets	26,395,379	25,210,294	23,894,785

	<u>2021</u>	<u>2020</u>	<u>2019</u>
Debt Limit Information			
Debt limit	6,978,246	7,605,125	7,192,028
Actual debt	3,646,461	3,796,202	3,941,105
Debt servicing limit	1,163,041	1,267,521	1,198,671
Actual servicing	266,586	266,586	266,586
Education Taxes	718,221	690,923	678,758



# Property Tax Rates Profile

Created on 5/3/2024 12:53:33PM

# Town of Coalhurst

Municipal Code: 0360

### Property Tax Rates (expressed in mills)

2022	<u>Residential/</u> <u>Farmland</u>	<u>Non-Residential</u>
Municipal Tax Rate	7.2684	9.3908
Education - Alberta School Foundation Fund Tax Rate	2.6112	3.8294
Allowance For Non-Collection of Requisitioned Taxes	0.0815	0.0815
Seniors Lodge Accommodation Tax Rate	0.1519	0.1519

2021	<u>Residential/</u> <u>Farmland</u>	Non-Residential
Municipal Tax Rate	7.2684	9.3908
Education - Alberta School Foundation Fund Tax Rate	2.4421	3.2270
Allowance For Non-Collection of Requisitioned Taxes	0.0932	0.0932
Seniors Lodge Accommodation Tax Rate	0.1453	0.1453

2020	<u>Residential/</u> <u>Farmland</u>	Non-Residential
Municipal Tax Rate	7.2684	9.3908
Education - Alberta School Foundation Fund Tax Rate	2.6087	3.9656
Allowance For Non-Collection of Requisitioned Taxes	0.1273	0.1273
Seniors Lodge Accommodation Tax Rate	0.1408	0.1408

# Assessment Profile

Alberta

Government

Created on 5/3/2024 12:54:57PM

Town of Coalhurst			Municipal Code: 0360
	<u>2024</u>	<u>2023</u>	<u>2022</u>
Equalized Assessment			
Residential	\$311,391,942	\$276,875,112	\$267,912,765
Farmland	40,760	40,760	40,760
Non-residential	11,732,630	11,495,680	11,336,140
Non-residential linear	3,023,310	2,851,710	2,751,570
Non-residential railway	0	0	0
Non-res. co-generating M&E	0	0	0
Machinery and equipment	19,580	18,370	17,930
Total =	\$326,208,222	\$291,281,632	\$282,059,165
Equalized municipal tax rates*	0	0	0.0074
* The formula is to divide prior year's Municipal	Property Taxes by current	vear's Total Equalized Ass	sessment
Assessment Statistics			
Total assessment services cost	\$0	\$0	\$0
Number of Asst. Complaints Heard by Assessment Review Board	0	0	0

Albe Govern	nment		Location and History Profile Created on 5/3/2024 12:47:14PM	
Town o	f Cochi	rane		Municipal Code: 00
Location D	escriptior	ו	View Location Map (url to the pdf location map)	
Twp	Rge	Mer	Longitude	Latitude
26	4	W5	114°28'	51°11'
Incorporat	ion Histor	у У		
Incorporat	ion Histor	у У	w County ont Search (url to search results page of Annexation PDF's)	
Incorporat <u>Municipal E</u> <u>Status</u> :	ion Histor Boundary Tow	<b>y</b> Docume	ent Search (url to search results page of Annexation PDF's)	February 15, 1971
Incorporat <u>Municipal E</u> <u>Status</u> : <u>Authority</u> :	ion Histor Boundary I Tow Orde	y Docume n er in Cou	ant Search (url to search results page of Annexation PDF's)           Effective Date:           uncil 239/71	February 15, 1971 February 09, 1971
Incorporat <u>Municipal E</u> <u>Status</u> : <u>Authority</u> : <u>Gazette</u> :	ion Histor Boundary I Town Orde Feb	<b>y</b> Docume n er in Cou 27, 197	ant Search (url to search results page of Annexation PDF's) Effective Date: Authority Date: 1, p. 587	-
Incorporat <u>Municipal E</u> <u>Status</u> : <u>Authority</u> : <u>Gazette</u> :	ion Histor Boundary I Town Orde Feb	<b>y</b> Docume n er in Cou 27, 197	ant Search (url to search results page of Annexation PDF's)           Effective Date:           uncil 239/71	-
Rural neig Incorporat <u>Municipal E</u> <u>Status</u> : <u>Authority</u> : <u>Gazette</u> : <u>Comments</u> <u>Status</u> :	ion Histor Boundary I Town Orde Feb	<b>y</b> Docume n er in Cou 27, 197 ned as t	ant Search (url to search results page of Annexation PDF's) Effective Date: Authority Date: 1, p. 587	-
Incorporat <u>Municipal E</u> <u>Status</u> : <u>Authority</u> : <u>Gazette</u> : <u>Comments</u>	ion Histor Boundary I Town Orde Feb S: Forn Villa	y Docume n er in Cou 27, 197 ned as t	ant Search (url to search results page of Annexation PDF's)           Effective Date:           uncil 239/71           Authority Date:           1, p. 587           he Town of Cochrane.	February 09, 1971
Incorporat <u>Municipal E</u> <u>Status</u> : <u>Authority</u> : <u>Gazette</u> : <u>Comments</u> <u>Status</u> :	ion Histor Boundary Tow Orde Feb <u>s</u> : Forr Villa Orde	y Docume n er in Cou 27, 197 ned as t	ant Search (url to search results page of Annexation PDF's) Luncil 239/71 1, p. 587 he Town of Cochrane. Luncil 229/03 <u>Effective Date:</u> <u>Authority Date:</u> <u>Authority Date:</u>	February 09, 1971 June 17, 1903

The Municipal Profiles are a compilation of statistical, financial, and other information about municipalities in the Province of Alberta. The information is based on reports submitted and data made available to Alberta Municipal Affairs as of today. The Ministry is not responsible for the accuracy of the information. Users are encouraged to verify the accuracy of the information contained in the Municipal Profiles before relving on it



### **Contacts Profile**

Created on 5/3/2024 12:49:09PM

### Town of Cochrane

#### Web Site: <u>www.cochrane.ca</u> Email: cochrane@cochrane.ca

### Hours of Operation:

8:30am-4:30pm Mon-Fri

#### Mayor Jeff Genung Email: jeff.genung@cochrane.ca

#### Councillors

Marni Fedeyko Morgan Nagel Susan Flowers Alex Reed Tara McFadden Patrick Wilson

#### **Chief Administrative Officer**

Mike Derricott Email: mike.derricott@cochrane.ca

#### MLA & Constituency

Honourable Pete Guthrie, Airdrie-Cochrane

The Municipal Profiles are a compilation of statistical, financial, and other information about municipalities in the Province of Alberta. The information is based on reports submitted and data made available to Alberta Municipal Affairs as of today. The Ministry is not responsible for the accuracy of the information. Users are encouraged to verify the accuracy of the information contained in the Municipal Profiles before relying on it

Municipal Code: 0070

101 RancheHouse Road Cochrane, AB T4C 2K8 **Phone:** 403-851-2500 **Fax:** 403-932-6032



Statistics Profile Created on 5/3/2024 12:50:53PM

### Town of Cochrane

Municipal Code:0070

#### Membership in regional services commissions

(None)

	<u>2021</u>	<u>2020</u>	<u>2019</u>	<u>2018</u>	<u>2017</u>
Population			29,277	27,960	26,320
Total Full-Time Municipal Positions	191	171	207	185	162
Total Area of Municipality (Hectares)	3,173.0	3,173.0	3,173.0	3,094.7	3,094.7
Number of Hamlets (Specialized Municipalities & Municipal Districts Only)					
Length of all Open Roads Maintained (Kilometers)	152.55	151.65	187.20	171.54	176.50
Water Mains Length (Kilometers)	155.55	154.83	155.60	147.75	146.20
Wastewater Mains Length (Kilometers)	150.37	147.52	152.60	148.88	143.40
Storm Drainage Mains Length (Kilometers)	107.30	106.56	106.40	98.30	97.30
Number of Residences (Summer Villages Only)					
Number of Dwelling Units	12,909	12,135	12,383	11,819	11,669



Created on 5/3/2024 12:52:18PM

### Town of Cochrane

Municipal Code: 0070

Acceto	<u>2021</u>	<u>2020</u>	<u>2019</u>
Assets	\$85,402,344	\$72,121,528	\$65,194,025
Cash and Temporary Investments Taxes & Grants in Place of Taxes Receivable	\$00,402,044	<i>Ψ1</i> Ζ, 1Ζ1, JZO	\$00,194,020
Current	738,006	1,038,486	711,337
Arrears	293,563	275,414	174,052
Allowance	290,000	273,414	0
Receivable From Other Governments	2,238,493	10,016,011	665,651
Loans Receivable	2,200,400	0	000,001
Trade and Other Receivables	9,338,961	4,686,553	12,681,751
Debt Charges Recoverable	0	0	0
Inventories Held for Resale	0	Ŭ	0
Land	0	0	0
Other	2,625	4,155	4,155
Long Term Investments	155,798	2,017,688	6,958,134
Other Current Assets	0	_,,0	0
Other Long Term Assets	0	0	0
Total Financial Assets	\$98,169,790	\$90,159,835	\$86,389,105
Liabilities			+00,000,100
Temporary Loans Payable	\$0	\$0	\$0
Payable to Other Governments	0	0	0
Accounts Payable & Accrued Liabilities	11,154,606	7,707,529	11,397,741
Deposit Liabilities	1,486,982	1,822,309	1,941,443
Deferred Revenue	10,991,729	16,267,740	7,057,569
Long Term Debt	21,635,051	14,102,243	15,634,368
Other Current Liabilities	0	0	0
Other Long Term Liabilities	0	0	0
Total Liabilities	\$45,268,368	\$39,899,821	\$36,031,121
Net Financial Assets (Net Debt)	\$52,901,422	\$50,260,014	\$50,357,984
Non-Financial Assets			
Tangible Capital Assets	\$491,392,980	\$472,767,302	\$454,815,932
Inventory for Consumption	0	0	0
Prepaid Expenses	2,774	64,553	72,602
Total Non-Financial Assets	\$491,395,754	\$472,831,855	\$454,888,534
Accumulated Surplus	<u>\$544,297,176</u>	\$523,091,869	\$505,246,518



Created on 5/3/2024 12:52:18PM

Town of Cochrane		Μ	lunicipal Code: 0070
	<u>2021</u>	<u>2020</u>	<u>2019</u>
Accumulated Surplus			
Unrestricted Surplus	26,504,693	18,882,187	991,108
Restricted Surplus	48,034,554	45,544,623	65,073,846
Equity in Tangible Capital Assets	469,757,929	458,665,059	439,181,564

	<u>2021</u>	<u>2020</u>	<u>2019</u>
Debt Limit Information			
Debt limit	101,074,663	88,996,003	93,180,456
Actual debt	21,635,051	14,102,243	15,634,368
Debt servicing limit	16,845,777	14,832,667	15,530,076
Actual servicing	2,953,913	2,295,751	2,373,994
Education Taxes	15,500,204	15,224,439	14,753,120



# Property Tax Rates Profile

Created on 5/3/2024 12:53:33PM

# Town of Cochrane

Municipal Code: 0070

### Property Tax Rates (expressed in mills)

2022	<u>Residential/</u> <u>Farmland</u>	<u>Non-Residential</u>
Municipal Tax Rate	5.0165	7.5498
Education - Alberta School Foundation Fund Tax Rate	2.4301	3.9245
Allowance For Non-Collection of Requisitioned Taxes	0	0
Seniors Lodge Accommodation Tax Rate	0.0481	0.0481

2021	<u>Residential/</u> <u>Farmland</u>	Non-Residential
Municipal Tax Rate	4.9644	6.7114
Education - Alberta School Foundation Fund Tax Rate	2.6153	3.7743
Allowance For Non-Collection of Requisitioned Taxes	0	0
Seniors Lodge Accommodation Tax Rate	0.0535	0.0535

2020	<u>Residential/</u> <u>Farmland</u>	Non-Residential
Municipal Tax Rate	4.8365	6.6109
Education - Alberta School Foundation Fund Tax Rate	2.5460	3.5896
Allowance For Non-Collection of Requisitioned Taxes	0	0
Seniors Lodge Accommodation Tax Rate	0.0357	0.0357

1berta Government

### Assessment Profile

Created on 5/3/2024 12:54:57PM

Town of Cochrane			Municipal Code: 0070
	<u>2024</u>	<u>2023</u>	<u>2022</u>
Equalized Assessment			
Residential	\$6,636,705,904	\$5,660,052,236	\$5,111,340,500
Farmland	162,700	165,500	165,600
Non-residential	630,870,331	592,257,365	599,276,884
Non-residential linear	54,561,230	52,172,640	50,793,810
Non-residential railway	0	0	0
Non-res. co-generating M&E	0	0	0
Machinery and equipment	14,150,380	13,494,920	13,445,310
Total =	\$7,336,450,545	\$6,318,142,661	\$5,775,022,104
Equalized municipal tax rates*	0	0	0.0051
* The formula is to divide prior year's Municipal	l Property Taxes by current	year's Total Equalized As	sessment
Assessment Statistics			
Total assessment services cost	\$0	\$0	\$0
Number of Asst. Complaints Heard by Assessment Review Board	0	0	0

Abe	iment		Location and History Profile Created on 5/3/2024 12:47:14PM	
Town o	f Coror	nation		Municipal Code: 00
Location D	escriptio	n	View Location Map (url to the pdf location map)	
<b>Twp</b> 36	<b>Rge</b> 11	<b>Mer</b> W4	Longitude 111°27'	Latitude 52°5'
Incorporati	on Histor	у У	Paintearth No. 18	
Incorporati Municipal E	on Histor Boundary	<b>y</b> Docume	ent Search (url to search results page of Annexation PDF's)	April 20, 4042
Incorporati Municipal E <u>Status</u> :	on Histor Boundary Tow	<b>y</b> Docume	ent <u>Search</u> (url to search results page of Annexation PDF's) <u>Effective Date</u> :	April 29, 1912 May 03, 1912
Incorporati <u>Municipal E</u> <u>Status</u> : <u>Authority</u> :	on Histor Boundary Tow Orde	<b>y</b> Docume n er in Cou	ent Search (url to search results page of Annexation PDF's) Effective Date: uncil 377/12 <u>Authority Date</u> :	April 29, 1912 May 03, 1912
Incorporati Municipal E <u>Status</u> :	on Histor Boundary Tow Orde May	<b>y</b> Docume n er in Cou	ent <u>Search</u> (url to search results page of Annexation PDF's) <u>Effective Date</u> :	• •
Incorporati <u>Municipal E</u> <u>Status</u> : <u>Authority</u> : <u>Gazette</u> :	on Histor Boundary Tow Orde May	<b>y</b> Docume n er in Cou 15, 191 iicipal sta	ent Search (url to search results page of Annexation PDF's) uncil 377/12 2, p. 286, May 31,1912 p. 312	• •
Incorporati <u>Municipal E</u> <u>Status</u> : <u>Authority</u> : <u>Gazette</u> : <u>Comments</u>	on Histor Boundary Tow Orde May : Mun Villa	<b>Ty</b> Docume n er in Cou 15, 191 iicipal sta	ent Search (url to search results page of Annexation PDF's) Effective Date: uncil 377/12 <u>Authority Date</u> : 2, p. 286, May 31,1912 p. 312 atus and name changed from Village to Town of Coronation.	May 03, 1912
Incorporati Municipal E Status: Authority: Gazette: Comments Status:	on Histor Boundary Tow Orde May :: Mur Yilla Orde	y Docume n er in Cou 15, 191 iicipal sta ge er in Cou	ent Search (url to search results page of Annexation PDF's) Effective Date: uncil 377/12 <u>Authority Date</u> : 2, p. 286, May 31,1912 p. 312 atus and name changed from Village to Town of Coronation. Effective Date:	May 03, 1912



### **Contacts Profile**

Created on 5/3/2024 12:49:09PM

### Town of Coronation

#### Web Site: <u>www.town.coronation.ab.ca</u> Email: admin@town.coronation.ab.ca

#### Hours of Operation:

8:30am-4:30pm Mon-Fri

#### Mayor

Matthew Peacock Email: MatthewP@town.coronation.ab.ca

#### Councillors

Brett Alderdice Mark Stannard Ronald Checkel

Cody Hillmer

#### **Chief Administrative Officer**

Quinton Wintfley
Email: quintonf@town.coronation.ab.ca

#### MLA & Constituency

Honourable Nate Horner, Drumheller-Stettler

The Municipal Profiles are a compilation of statistical, financial, and other information about municipalities in the Province of Alberta. The information is based on reports submitted and data made available to Alberta Municipal Affairs as of today. The Ministry is not responsible for the accuracy of the information. Users are encouraged to verify the accuracy of the information contained in the Municipal Profiles before relying on it

Municipal Code: 0075

PO Box 219 Coronation, AB T0C 1C0 **Phone:** 403-578-3679 **Fax:** 403-578-3020



# **Statistics Profile**

Created on 5/3/2024 12:50:53PM

# Town of Coronation

Municipal Code:0075

#### Membership in regional services commissions

Shirley McClellan Regional Water Services Commission

	<u>2021</u>	<u>2020</u>	<u>2019</u>	<u>2018</u>	<u>2017</u>
Population			940	940	940
Total Full-Time Municipal Positions	9	9	9	9	9
Total Area of Municipality (Hectares)	357.0	357.0	357.0	369.0	369.0
Number of Hamlets (Specialized Municipalities & Municipal Districts Only)					
Length of all Open Roads Maintained (Kilometers)	22.00	22.00	22.00	22.00	22.00
Water Mains Length (Kilometers)	35.00	35.00	35.00	35.00	35.00
Wastewater Mains Length (Kilometers)	23.50	23.50	23.50	23.50	23.50
Storm Drainage Mains Length (Kilometers)					
Number of Residences (Summer Villages Only)					
Number of Dwelling Units	462	462	462	462	467



Created on 5/3/2024 12:52:18PM

### Town of Coronation

2021 2020 <u>2019</u> Assets \$2,539,114 \$1,641,954 \$2,258,697 Cash and Temporary Investments Taxes & Grants in Place of Taxes Receivable Current 176,281 184,568 134,367 Arrears 309,787 303,440 366,242 (83, 854)(74, 477)(64, 190)Allowance **Receivable From Other Governments** 210,027 14,425 124,093 Loans Receivable 0 0 0 Trade and Other Receivables 355,860 288,326 215.867 **Debt Charges Recoverable** 0 0 0 Inventories Held for Resale Land 597,097 606,194 494,967 Other 0 0 0 0 0 0 Long Term Investments 0 0 0 Other Current Assets 0 0 0 Other Long Term Assets **Total Financial Assets** \$4,104,312 \$3,581,173 \$2,913,300 Liabilities \$0 \$0 \$0 **Temporary Loans Payable** Payable to Other Governments 0 0 0 210,829 210,985 136,493 Accounts Payable & Accrued Liabilities **Deposit Liabilities** 4,030 2,950 1,650 **Deferred Revenue** 492,416 463,613 401,170 Long Term Debt 0 0 90,661 Other Current Liabilities 27,377 35,004 32,739 Other Long Term Liabilities 0 0 0 **Total Liabilities** \$734,652 \$712,552 \$662,713 \$3,369,660 \$2,868,621 \$2,250,587 Net Financial Assets (Net Debt) **Non-Financial Assets Tangible Capital Assets** \$9,321,860 \$9,312,906 \$9,298,081 Inventory for Consumption 0 0 0 0 0 0 Prepaid Expenses **Total Non-Financial Assets** \$9,321,860 \$9,312,906 \$9,298,081 Accumulated Surplus \$12,691,520 \$12,181,527 \$11,548,668

The Municipal Profiles are a compilation of statistical, financial, and other information about municipalities in the Province of Alberta. The information is based on reports submitted and data made available to Alberta Municipal Affairs as of today. The Ministry is not responsible for the accuracy of the information. Users are encouraged to verify the accuracy of the information contained in the Municipal Profiles before relving on it

Municipal Code: 0075



Created on 5/3/2024 12:52:18PM

Town of Coronation		Mu	nicipal Code: 0075
Accumulated Surplus	<u>2021</u>	<u>2020</u>	<u>2019</u>
Unrestricted Surplus	617,336	229,509	(214,136)
Restricted Surplus	2,752,324	2,639,112	2,555,384
Equity in Tangible Capital Assets	9,321,860	9,312,906	9,207,420

	<u>2021</u>	<u>2020</u>	<u>2019</u>
Debt Limit Information			
Debt limit	4,326,719	4,140,341	4,229,645
Actual debt	0	0	90,661
Debt servicing limit	721,120	690,057	704,941
Actual servicing	0	0	92,620
Education Taxes	222,535	220,781	218,782



# Property Tax Rates Profile

Created on 5/3/2024 12:53:33PM

# Town of Coronation

Municipal Code: 0075

### Property Tax Rates (expressed in mills)

2022	<u>Residential/</u> <u>Farmland</u>	<u>Non-Residential</u>
Municipal Tax Rate	14.4347	21.2347
Education - Alberta School Foundation Fund Tax Rate	2.6800	3.9000
Allowance For Non-Collection of Requisitioned Taxes	0	0
Seniors Lodge Accommodation Tax Rate	0.5293	0.5293

2021	<u>Residential/</u> <u>Farmland</u>	<u>Non-Residential</u>
Municipal Tax Rate	14.3222	21.1222
Education - Alberta School Foundation Fund Tax Rate	2.6990	3.8546
Allowance For Non-Collection of Requisitioned Taxes	0	0
Seniors Lodge Accommodation Tax Rate	0.5293	0.5293

2020	<u>Residential/</u> <u>Farmland</u>	Non-Residential
Municipal Tax Rate	14.0254	20.7986
Education - Alberta School Foundation Fund Tax Rate	2.5500	3.7500
Allowance For Non-Collection of Requisitioned Taxes	0	0
Seniors Lodge Accommodation Tax Rate	0.4911	0.4911

### **Assessment Profile**

1berta

Government

Created on 5/3/2024 12:54:58PM

Town of Coronation		Ν	/unicipal Code: 0075
	<u>2024</u>	<u>2023</u>	<u>2022</u>
Equalized Assessment			
Residential	\$55,780,362	\$55,533,759	\$55,192,792
Farmland	12,320	12,320	12,320
Non-residential	20,136,576	19,936,491	19,668,751
Non-residential linear	2,075,870	1,949,100	1,924,650
Non-residential railway	0	0	0
Non-res. co-generating M&E	0	0	0
Machinery and equipment	106,040	101,970	101,980
Total	\$78,111,168	\$77,533,640	\$76,900,493
Equalized municipal tax rates*	0	0	0.0164
* The formula is to divide prior year's Municipal I	Property Taxes by current y	ear's Total Equalized Asse	essment
Assessment Statistics			
Total assessment services cost	\$0	\$0	\$0
Number of Asst. Complaints Heard by Assessment Review Board	0	0	0

Govern	nment		Created on 5/3/2024 12:47:14P	М	
Town o	f Cross	field			Municipal Code: 00
_ocation D	escriptio	ı	View Location Map (url to the pdf l	ocation map)	
<b>Twp</b> 28	<b>Rge</b> 1	<b>Mer</b> W5		Longitude 114°2'	Latitude 51°26'
ncorporat	ion Histor	у У			
Incorporat	ion Histor Boundary	<b>y</b> Documer	nt Search (url to search results page		August 01, 1090
Incorporat <u>Municipal I</u> <u>Status</u> :	<b>ion Histor</b> Boundary Tow	<b>y</b> Documer	nt <u>Search</u> (url to search results page	Effective Date:	August 01, 1980
Incorporat <u>Municipal I</u> <u>Status</u> : <u>Authority</u> :	ion Histor Boundary Tow Orde	<b>y</b> Documer n er in Cou	nt <u>Search</u> (url to search results page Incil 719/80		August 01, 1980 July 23, 1980
Incorporat <u>Municipal I</u> <u>Status</u> : <u>Authority</u> : <u>Gazette</u> :	ion Histor Boundary Tow Orde Aug	<b>y</b> Documer n er in Cou 15, 1980	nt <u>Search</u> (url to search results page	Effective Date:	•
Rural neig Incorporat <u>Municipal I</u> <u>Status</u> : <u>Authority</u> : <u>Gazette</u> : <u>Comments</u> <u>Status</u> :	ion Histor Boundary Tow Orde Aug	<b>y</b> Documen n er in Cou 15, 1980 ned as th	nt <u>Search</u> (url to search results page Incil 719/80 ), p. 2795	Effective Date:	•
Incorporat <u>Municipal F</u> <u>Status</u> : <u>Authority</u> : <u>Gazette</u> : <u>Comments</u>	ion Histor Boundary Tow Orde Aug s: Forr Villa	y Documen n er in Cou 15, 1980 ned as th ge	nt <u>Search</u> (url to search results page Incil 719/80 ), p. 2795	Effective Date: Authority Date:	July 23, 1980
Incorporat Municipal I Status: Authority: Gazette: Comments Status:	ion Histor Boundary Tow Orde Aug s: Forr Villa Orde	y Documen n er in Cou 15, 1980 ned as th ge	nt <u>Search</u> (url to search results page Incil 719/80 D, p. 2795 ne Town of Crossfield.	Effective Date: Authority Date: Effective Date:	July 23, 198 June 03, 190

The Municipal Profiles are a compilation of statistical, financial, and other information about municipalities in the Province of Alberta. The information is based on reports submitted and data made available to Alberta Municipal Affairs as of today. The Ministry is not responsible for the accuracy of the information. Users are encouraged to verify the accuracy of the information contained in the Municipal Profiles before relving on it



### **Contacts Profile**

Created on 5/3/2024 12:49:10PM

### Town of Crossfield

#### Web Site: <u>www.crossfieldalberta.com</u> Email: town@crossfieldalberta.com

#### Hours of Operation:

9:00am-4:30pm Mon-Fri

#### Mayor

Kim Harris **Email:** mayorharris@crossfieldalberta.com

#### Councillors

Luke Brennan Michael Knight Joanne Fox Jo Lambert Justin Gustafson Shawn Vang

#### **Chief Administrative Officer**

Kinza Barney Email: kinzab@crossfieldalberta.com

#### **MLA & Constituency**

Honourable Nathan Cooper, Olds-Didsbury-Three Hills

The Municipal Profiles are a compilation of statistical, financial, and other information about municipalities in the Province of Alberta. The information is based on reports submitted and data made available to Alberta Municipal Affairs as of today. The Ministry is not responsible for the accuracy of the information. Users are encouraged to verify the accuracy of the information contained in the Municipal Profiles before relying on it

Municipal Code: 0079

PO Box 500 Crossfield, AB T0M 0S0 **Phone:** 403-946-5565 **Fax:** 403-946-4523



# **Statistics Profile**

Created on 5/3/2024 12:50:54PM

## Town of Crossfield

Municipal Code:0079

#### Membership in regional services commissions

Mountain View Regional Water Services Commission

	<u>2021</u>	<u>2020</u>	<u>2019</u>	<u>2018</u>	<u>2017</u>
Population			3,377	3,308	3,055
Total Full-Time Municipal Positions	22	22	22	23	19
Total Area of Municipality (Hectares)	1,184.0	1,184.0	1,184.0	1,177.2	1,177.2
Number of Hamlets (Specialized Municipalities & Municipal Districts Only)					
Length of all Open Roads Maintained (Kilometers)	39.97	36.84	36.84	36.84	36.84
Water Mains Length (Kilometers)	48.15	19.29	19.29	19.29	19.29
Wastewater Mains Length (Kilometers)	30.99	13.28	13.28	13.28	13.28
Storm Drainage Mains Length (Kilometers)	7.38	2.00	1.00	1.00	1.00
Number of Residences (Summer Villages Only)					
Number of Dwelling Units	1,425	1,288	1,252	1,248	1,210



Created on 5/3/2024 12:52:19PM

### Town of Crossfield

<u>2021</u> 2020 <u>2019</u> Assets \$4,699,119 \$10,095,211 \$3,376,479 Cash and Temporary Investments Taxes & Grants in Place of Taxes Receivable Current 394,967 301,360 189,479 137,335 Arrears 189,807 154,770 0 0 Allowance 2,875,074 1,570,663 **Receivable From Other Governments** 482,862 628,000 791,857 Loans Receivable 0 Trade and Other Receivables 577,589 404,142 588,353 **Debt Charges Recoverable** 0 0 Inventories Held for Resale Land 0 0 Other 0 0 0 0 Long Term Investments 0 0 Other Current Assets 0 0 Other Long Term Assets **Total Financial Assets** \$7,739,825 \$6,344,344 \$13,372,898 Liabilities \$0 \$0 \$0 **Temporary Loans Payable** Payable to Other Governments 0 1,881,890 33,065 607,268 0 1,219,002 Accounts Payable & Accrued Liabilities **Deposit Liabilities** 200,488 175,466 225,426 **Deferred Revenue** 1,660,587 1,397,619 1,132,173 Long Term Debt 8,468,914 7,994,728 8,937,096 Other Current Liabilities 0 0 Other Long Term Liabilities 0 0 **Total Liabilities** \$10,463,071 \$11,923,889 \$11,546,762 \$(4,118,727) \$(4,184,064) \$1,826,136 Net Financial Assets (Net Debt) **Non-Financial Assets Tangible Capital Assets** \$53,975,364 \$49,871,817 \$42,295,782 Inventory for Consumption 0 0 95,129 220,105 Prepaid Expenses 90,561 **Total Non-Financial Assets** \$54,070,493 \$49,962,378 \$42,515,887 **Accumulated Surplus** \$49,951,766 \$45,778,314 \$44,342,023

The Municipal Profiles are a compilation of statistical, financial, and other information about municipalities in the Province of Alberta . The information is based on reports submitted and data made available to Alberta Municipal Affairs as of today. The Ministry is not responsible for the accuracy of the information. Users are encouraged to verify the accuracy of the information contained in the Municipal Profiles before relvina on it

Municipal Code: 0079

0

0

0

0

0

0

0

0 0

0



Created on 5/3/2024 12:52:19PM

Town of Crossfield		M	unicipal Code: 0079
Accumulated Surplus	<u>2021</u>	<u>2020</u>	<u>2019</u>
Unrestricted Surplus	67,784	(438,595)	3,047,688
Restricted Surplus	3,903,346	4,814,006	7,935,649
Equity in Tangible Capital Assets	45,980,636	41,402,903	33,358,686

	<u>2021</u>	<u>2020</u>	<u>2019</u>
Debt Limit Information			
Debt limit	11,806,632	11,495,036	11,488,374
Actual debt	7,994,728	8,468,914	8,937,096
Debt servicing limit	1,967,772	1,915,839	1,914,729
Actual servicing	718,582	718,582	726,206
Education Taxes	1,771,030	1,775,327	1,708,801



# Property Tax Rates Profile

Created on 5/3/2024 12:53:33PM

# Town of Crossfield

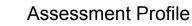
Municipal Code: 0079

### Property Tax Rates (expressed in mills)

2022	<u>Residential/</u> <u>Farmland</u>	<u>Non-Residential</u>
Municipal Tax Rate	6.8385	5.5585
Education - Alberta School Foundation Fund Tax Rate	2.6500	3.9000
Allowance For Non-Collection of Requisitioned Taxes	0	0
Seniors Lodge Accommodation Tax Rate	0.0546	0.0546

2021	<u>Residential/</u> <u>Farmland</u>	Non-Residential
Municipal Tax Rate	6.3484	6.3471
Education - Alberta School Foundation Fund Tax Rate	2.5600	3.7600
Allowance For Non-Collection of Requisitioned Taxes	0	0
Seniors Lodge Accommodation Tax Rate	0.0544	0.0544

2020	<u>Residential/</u> <u>Farmland</u>	Non-Residential
Municipal Tax Rate	5.6156	8.2529
Education - Alberta School Foundation Fund Tax Rate	2.5403	3.5281
Allowance For Non-Collection of Requisitioned Taxes	0	0
Seniors Lodge Accommodation Tax Rate	0.0367	0.0367



1berta

Government

Created on 5/3/2024 12:54:58PM

Town of Crossfield			Municipal Code: 0079
	<u>2024</u>	<u>2023</u>	<u>2022</u>
Equalized Assessment			
Residential	\$542,310,904	\$462,674,746	\$431,458,525
Farmland	359,000	367,370	367,370
Non-residential	182,766,084	181,357,527	174,647,997
Non-residential linear	8,000,270	7,676,620	7,277,740
Non-residential railway	0	0	0
Non-res. co-generating M&E	0	0	0
Machinery and equipment	5,346,620	5,409,740	5,366,940
Total =	\$738,782,878	\$657,486,003	\$619,118,572
Equalized municipal tax rates*	0	0	0.0062
* The formula is to divide prior year's Municipal	Property Taxes by current y	year's Total Equalized Ass	essment
Assessment Statistics			
Total assessment services cost	\$0	\$0	\$0
Number of Asst. Complaints Heard by Assessment Review Board	0	0	0

Gove	rnment	Created on 5/3/	/2024 12:47:15PM	
Town	of Days	and		Municipal Code: 00
Location	Descriptio	n <u>View Location M</u>	ap (url to the pdf location map)	
Twp	Rge	Mer	Longitude	Latitude
45	16	W4	112°15'	52°52'
ncorpora	ation Histo	-	search results name of Annevation PDE's)	
Incorpora Municipal	ation Histo Boundary	<b>Ty</b> Document Search (url to s	search results page of Annexation PDF's)	
Incorpora Municipal <u>Status</u> :	ation Histor Boundary Tow	r <b>y</b> Document Search (url to s n	Effective Date:	•
Incorpora <u>Municipal</u> <u>Status</u> : <u>Authority</u>	tion Histor Boundary Tow <u>r</u> : Ord	r <b>y</b> <u>Document Search</u> (url to s n er in Council 145/07		April 02, 1907 April 02, 1907
Incorpora <u>Municipal</u> <u>Status</u> : <u>Authority</u> <u>Gazette</u> :	tion Histor Boundary Tow <u>:</u> Ord Apr	ry Document Search (url to s n er in Council 145/07 15, 1907, p. 4	<u>Effective Date</u> : <u>Authority Date</u> :	•
Incorpora Municipal Status: Authority Gazette:	tion Histor Boundary Tow <u>:</u> Ord Apr	r <b>y</b> <u>Document Search</u> (url to s n er in Council 145/07	<u>Effective Date</u> : <u>Authority Date</u> :	•
Incorpora <u>Municipal</u> <u>Status</u> : <u>Authority</u> <u>Gazette</u> : <u>Commen</u>	tion Histor Boundary Tow <u>:</u> Ord Apr	r <b>y</b> <u>Document Search</u> (url to s n er in Council 145/07 15, 1907, p. 4 cted as the Town of Daysla	<u>Effective Date</u> : <u>Authority Date</u> :	April 02, 1907
Incorpora	tion Histor Boundary Tow <u>r</u> : Ord Apr <u>ts</u> : Erec Villa	r <b>y</b> <u>Document Search</u> (url to s n er in Council 145/07 15, 1907, p. 4 cted as the Town of Daysla	<u>Effective Date</u> : <u>Authority Date</u> : and.	•
Incorpora Municipal Status: Authority Gazette: Commen Status:	tion Histor Boundary Tow <u>c</u> : Ord Apr <u>ts</u> : Erec <u>Villa</u> <u>c</u> : Ord May	ry Document Search (url to s n er in Council 145/07 15, 1907, p. 4 cted as the Town of Daysla	Effective Date: Authority Date: and. <u>Effective Date</u> : <u>Authority Date</u> :	April 02, 1907 April 23, 1906

The Municipal Profiles are a compilation of statistical, financial, and other information about municipalities in the Province of Alberta. The information is based on reports submitted and data made available to Alberta Municipal Affairs as of today. The Ministry is not responsible for the accuracy of the information. Users are encouraged to verify the accuracy of the information contained in the Municipal Profiles before relving on it



### **Contacts Profile**

Created on 5/3/2024 12:49:10PM

# Town of Daysland

# Web Site: www.daysland.ca

Email: info@daysland.ca

#### Hours of Operation:

8:30am-4:30pm Mon-Thur, 8:30am-1:00pm Fri

#### Mayor

Wayne Button Email: wayne.button@daysland.ca

#### Councillors

Stephen Gay Dianne Roth Gary Longhe

James Robertson

#### **Chief Administrative Officer**

Jody Quickstad Email: cao@daysland.ca

#### MLA & Constituency

Jackie Lovely, Camrose

The Municipal Profiles are a compilation of statistical, financial, and other information about municipalities in the Province of Alberta. The information is based on reports submitted and data made available to Alberta Municipal Affairs as of today. The Ministry is not responsible for the accuracy of the information. Users are encouraged to verify the accuracy of the information contained in the Municipal Profiles before relying on it

Municipal Code: 0082

PO Box 610 Daysland, AB T0B 1A0 Phone: 780-374-3767 Fax: 780-374-2455



Statistics Profile Created on 5/3/2024 12:50:54PM

# Town of Daysland

Municipal Code:0082

#### Membership in regional services commissions

(None)

	<u>2021</u>	<u>2020</u>	<u>2019</u>	<u>2018</u>	<u>2017</u>
Population			824	824	824
Total Full-Time Municipal Positions	8	8	8	8	8
Total Area of Municipality (Hectares)	183.0	183.0	183.0	165.8	165.8
Number of Hamlets (Specialized Municipalities & Municipal Districts Only)					
Length of all Open Roads Maintained (Kilometers)	14.60	14.60	14.60	14.60	14.60
Water Mains Length (Kilometers)	9.21	9.21	9.21	9.21	9.21
Wastewater Mains Length (Kilometers)	10.95	10.95	10.95	10.95	10.95
Storm Drainage Mains Length (Kilometers)					
Number of Residences (Summer Villages Only)					
Number of Dwelling Units	359	359	359	358	362



Created on 5/3/2024 12:52:19PM

# Town of Daysland

Municipal Code: 0082

	2024	2020	2010
Assets	<u>2021</u>	<u>2020</u>	<u>2019</u>
Cash and Temporary Investments	\$2,981,787	\$1,602,880	\$1,058,186
Taxes & Grants in Place of Taxes Receivable			
Current	63,802	63,179	74,369
Arrears	123,710	134,899	121,293
Allowance	0	0	0
Receivable From Other Governments	493,966	420,873	371,066
Loans Receivable	0	0	0
Trade and Other Receivables	217,929	154,046	201,850
Debt Charges Recoverable	0	0	0
Inventories Held for Resale			
Land	160,089	160,089	118,401
Other	0	0	0
Long Term Investments	0	0	0
Other Current Assets	0	0	0
Other Long Term Assets	39,246	39,449	39,038
Total Financial Assets	\$4,080,529	\$2,575,415	\$1,984,203
Liabilities			
Temporary Loans Payable	\$0	\$0	\$0
Payable to Other Governments	0	0	0
Accounts Payable & Accrued Liabilities	471,816	183,433	192,651
Deposit Liabilities	0	0	19,184
Deferred Revenue	1,300,241	839,184	349,269
Long Term Debt	1,913,017	1,102,338	1,159,229
Other Current Liabilities	0	0	0
Other Long Term Liabilities	0	0	0
Total Liabilities	\$3,685,074	\$2,124,955	\$1,720,333
Net Financial Assets (Net Debt)	\$395,455	\$450,460	\$263,870
Non-Financial Assets			
Tangible Capital Assets	\$13,722,908	\$11,746,775	\$11,812,045
Inventory for Consumption	0	0	0
Prepaid Expenses	0	0	0
Total Non-Financial Assets	\$13,722,908	\$11,746,775	\$11,812,045
Accumulated Surplus	<u>\$14,118,363</u>	\$12,197,235	\$12,075,915



Created on 5/3/2024 12:52:19PM

Town of Daysland		Mu	inicipal Code: 0082
	<u>2021</u>	<u>2020</u>	<u>2019</u>
Accumulated Surplus			
Unrestricted Surplus	1,032,602	656,838	469,267
Restricted Surplus	1,275,870	895,960	953,832
Equity in Tangible Capital Assets	11,809,891	10,644,437	10,652,816

	<u>2021</u>	<u>2020</u>	<u>2019</u>
Debt Limit Information			
Debt limit	3,911,913	3,558,278	3,550,988
Actual debt	2,315,089	1,504,410	1,604,843
Debt servicing limit	651,986	593,046	591,831
Actual servicing	224,093	178,257	171,114
Education Taxes	187,329	191,723	225,097



# Property Tax Rates Profile

Created on 5/3/2024 12:53:34PM

# Town of Daysland

Municipal Code: 0082

### Property Tax Rates (expressed in mills)

2022	<u>Residential/</u> <u>Farmland</u>	<u>Non-Residential</u>
Municipal Tax Rate	10.7700	22.7000
Education - Alberta School Foundation Fund Tax Rate	2.3700	4.0160
Allowance For Non-Collection of Requisitioned Taxes	0	0
Seniors Lodge Accommodation Tax Rate	0.1270	0.1270

2021	<u>Residential/</u> <u>Farmland</u>	<u>Non-Residential</u>
Municipal Tax Rate	11.4923	24.6638
Education - Alberta School Foundation Fund Tax Rate	2.6251	3.9013
Allowance For Non-Collection of Requisitioned Taxes	0	0
Seniors Lodge Accommodation Tax Rate	0.1029	0.1029

2020	<u>Residential/</u> <u>Farmland</u>	Non-Residential
Municipal Tax Rate	10.7685	24.2379
Education - Alberta School Foundation Fund Tax Rate	3.0126	3.3713
Allowance For Non-Collection of Requisitioned Taxes	0	0
Seniors Lodge Accommodation Tax Rate	0.1348	0.1348

### **Assessment Profile**

1berta

Government

Created on 5/3/2024 12:54:58PM

Town of Daysland		Ν	lunicipal Code: 0082
	<u>2024</u>	<u>2023</u>	<u>2022</u>
Equalized Assessment			
Residential	\$76,146,833	\$68,757,117	\$64,754,495
Farmland	1,480	1,480	1,480
Non-residential	6,240,703	5,493,141	5,181,465
Non-residential linear	1,271,430	1,161,190	1,135,530
Non-residential railway	0	0	0
Non-res. co-generating M&E	0	0	0
Machinery and equipment	0	0	0
Total _	\$83,660,446	\$75,412,928	\$71,072,970
Equalized municipal tax rates*	0	0	0.0121
* The formula is to divide prior year's Municipal I	Property Taxes by current y	ear's Total Equalized Asse	essment
Assessment Statistics			
Total assessment services cost	\$0	\$0	\$0
Number of Asst. Complaints Heard by Assessment Review Board	0	0	0

Gover	rnment		Location and History Prof Created on 5/3/2024 12:47:15PM		
Town c	of Devo	n			Municipal Code: 00
Location [	Description	n	View Location Map (url to the pdf loc	cation map)	
Twp	Rge	Mer		Longitude	Latitude
50	26	W4		113°44'	53°22'
Incorpora	tion Histor	ry			
Incorpora	tion Histor	ry	nty nt Search (url to search results page o		
Incorpora Municipal <u>Status</u> :	tion Histor Boundary Tow	r <b>y</b> Docume n	nt Search (url to search results page of	Effective Date:	February 24, 1950
Incorpora <u>Municipal</u> <u>Status</u> : <u>Authority</u>	tion Histor Boundary Tow : Prod	r <b>y</b> Docume n clamatior	nt Search (url to search results page on Order in Council 183/50		February 24, 1950 February 24, 1950
Incorpora Municipal Status: Authority Gazette:	tion Histor Boundary Tow : Proc Feb	r <b>y</b> Docume n clamation . 28, 195	nt <u>Search</u> (url to search results page of n Order in Council 183/50	Effective Date:	•
Incorpora <u>Municipal</u> <u>Status</u> : <u>Authority</u> <u>Gazette</u> :	tion Histor Boundary Tow : Proc Feb	r <b>y</b> Docume n clamation . 28, 195	nt Search (url to search results page on Order in Council 183/50	Effective Date:	•
Incorpora	tion Histor Boundary Tow : Proc Feb	r <b>y</b> Docume n clamation . 28, 195 ned as ti	nt <u>Search</u> (url to search results page of n Order in Council 183/50	Effective Date:	•
Incorpora <u>Municipal</u> <u>Status</u> : <u>Authority</u> <u>Gazette</u> : <u>Comment</u>	tion Histor Boundary Tow : Proc Feb <u>:s</u> : Forr Villa	r <b>y</b> Docume n clamation . 28, 195 ned as ti	nt Search (url to search results page on Order in Council 183/50 i0, p. 259 he Town of Devon.	Effective Date: Authority Date:	February 24, 1950
Incorpora Municipal Status: Authority Gazette: Comment Status:	tion Histor Boundary Tow : Proo Feb :s: Forr Villa : Mini	ry Docume n clamation . 28, 195 med as th ned as th ge sterial O	nt Search (url to search results page on Order in Council 183/50 i0, p. 259 he Town of Devon.	Effective Date: Authority Date: Effective Date:	February 24, 1950 December 31, 1949



### **Contacts Profile**

Created on 5/3/2024 12:49:10PM

# Town of Devon

#### Web Site: <u>www.devon.ca</u> Email: information@devon.ca

#### Hours of Operation:

8:30am-4:30pm Mon-Fri

#### Mayor

Jeffrey P. Craddock Email: mayorcraddock@devon.ca

#### Councillors

Brian Bowles	Gurkirpal Dhanoa
Benjamin Gronberg	Michael Francis Hanley

Anita Fisher Tanya Hugh

#### **Chief Administrative Officer**

Corey Levasseur Email: clevasseur@devon.ca

#### MLA & Constituency

Andrew Boitchenko, Drayton Valley-Devon

The Municipal Profiles are a compilation of statistical, financial, and other information about municipalities in the Province of Alberta. The information is based on reports submitted and data made available to Alberta Municipal Affairs as of today. The Ministry is not responsible for the accuracy of the information. Users are encouraged to verify the accuracy of the information contained in the Municipal Profiles before relying on it

Municipal Code: 0086

1 Columbia Avenue West Devon, AB T9G 1A1 **Phone:** 780-987-8300 **Fax:** 780-987-4778



# Statistics Profile

Created on 5/3/2024 12:50:54PM

# Town of Devon

Municipal Code:0086

#### Membership in regional services commissions

Capital Region Assessment Services Commission

Leduc and District Regional Waste Management Commission

	<u>2021</u>	<u>2020</u>	<u>2019</u>	<u>2018</u>	<u>2017</u>
Population			6,578	6,578	6,578
Total Full-Time Municipal Positions	60	60	60	55	55
Total Area of Municipality (Hectares)	1,431.0	1,431.0	1,431.0	1,438.0	1,438.0
Number of Hamlets (Specialized Municipalities & Municipal Districts Only)					
Length of all Open Roads Maintained (Kilometers)	39.00	39.00	39.00	54.00	54.00
Water Mains Length (Kilometers)	40.00	39.00	39.00	45.00	45.00
Wastewater Mains Length (Kilometers)	37.00	37.00	37.00	36.00	36.00
Storm Drainage Mains Length (Kilometers)	24.00	24.00	24.00	24.00	24.00
Number of Residences (Summer Villages Only)					
Number of Dwelling Units	2,630	2,630	2,630	2,622	2,622

nontra 1

Created on 5/3/2024 12:52:19PM

### Town of Devon

<u>2021</u> 2020 <u>2019</u> Assets \$10,475,154 \$10,296,734 \$11,896,428 Cash and Temporary Investments Taxes & Grants in Place of Taxes Receivable Current 138,553 587,442 121,929 Arrears 92,352 44,175 49,496 (2.113)(2,113)(2,113)Allowance 705,165 1,373,081 **Receivable From Other Governments** 0 87,500 0 Loans Receivable 0 Trade and Other Receivables 2,454,190 1,808,078 4.016.656 **Debt Charges Recoverable** 0 108,238 0 Inventories Held for Resale Land 2,233,085 2,233,085 2,233,085 Other 0 0 0 3,293,947 0 3,708,675 Long Term Investments 0 1,307,970 0 Other Current Assets 0 Other Long Term Assets 0 0 **Total Financial Assets** \$19,477,833 \$19,356,384 \$20,424,462 Liabilities \$0 \$0 \$0 **Temporary Loans Payable** Payable to Other Governments 0 0 0 3,154,770 3,541,097 4,077,797 Accounts Payable & Accrued Liabilities **Deposit Liabilities** 463,907 72,050 64,637 **Deferred Revenue** 7,023,339 4,658,076 2,779,338 Long Term Debt 16,029,018 19,249,543 15,605,252 Other Current Liabilities 0 0 0 59,790 63,846 Other Long Term Liabilities 55,583 **Total Liabilities** \$29,947,142 \$23,936,265 \$23,014,636 \$(10,469,309) \$(4,579,881) \$(2,590,174) Net Financial Assets (Net Debt) **Non-Financial Assets** \$100,786,154 \$95,345,462 \$93,535,718 **Tangible Capital Assets** Inventory for Consumption 0 0 0 234,298 Prepaid Expenses 239,142 227.333 **Total Non-Financial Assets** \$101,025,296 \$95,579,760 \$93,763,051 **Accumulated Surplus** \$90,555,987 \$90,999,879 \$91,172,877

The Municipal Profiles are a compilation of statistical, financial, and other information about municipalities in the Province of Alberta. The information is based on reports submitted and data made available to Alberta Municipal Affairs as of today. The Ministry is not responsible for the accuracy of the information. Users are encouraged to verify the accuracy of the information contained in the Municipal Profiles before relving on it

Municipal Code: 0086



Created on 5/3/2024 12:52:19PM

Town of Devon	Municipal Code:		
	<u>2021</u>	<u>2020</u>	<u>2019</u>
Accumulated Surplus			
Unrestricted Surplus	3,985,872	3,367,233	5,361,548
Restricted Surplus	5,512,740	8,611,290	8,699,203
Equity in Tangible Capital Assets	81,057,375	79,021,356	77,112,126

	<u>2021</u>	<u>2020</u>	<u>2019</u>
Debt Limit Information			
Debt limit	25,802,363	25,134,672	25,359,359
Actual debt	19,425,126	15,900,354	16,420,305
Debt servicing limit	4,300,394	4,189,112	4,226,560
Actual servicing	1,116,151	906,082	906,082
Education Taxes	2,417,055	2,438,516	2,418,944



## Property Tax Rates Profile

Created on 5/3/2024 12:53:34PM

## Town of Devon

Municipal Code: 0086

### Property Tax Rates (expressed in mills)

2022	<u>Residential/</u> <u>Farmland</u>	<u>Non-Residential</u>
Municipal Tax Rate	6.1977	9.0724
Education - Alberta School Foundation Fund Tax Rate	2.5620	4.0738
Allowance For Non-Collection of Requisitioned Taxes	0	0
Seniors Lodge Accommodation Tax Rate	0.0256	0.0256

2021	<u>Residential/</u> <u>Farmland</u>	Non-Residential
Municipal Tax Rate	6.0504	8.9402
Education - Alberta School Foundation Fund Tax Rate	2.6574	3.8300
Allowance For Non-Collection of Requisitioned Taxes	0	0
Seniors Lodge Accommodation Tax Rate	0.0268	0.0268

2020	<u>Residential/</u> <u>Farmland</u>	Non-Residential
Municipal Tax Rate	5.9760	8.6205
Education - Alberta School Foundation Fund Tax Rate	2.6500	3.8228
Allowance For Non-Collection of Requisitioned Taxes	0	0
Seniors Lodge Accommodation Tax Rate	0.0274	0.0274

1berta Government

### Assessment Profile

Created on 5/3/2024 12:54:58PM

Town of Devon			Municipal Code: 0086
	<u>2024</u>	<u>2023</u>	<u>2022</u>
Equalized Assessment			
Residential	\$830,594,512	\$800,360,812	\$757,152,625
Farmland	361,780	362,880	365,680
Non-residential	117,401,484	108,638,929	109,134,519
Non-residential linear	13,527,520	12,336,070	12,973,000
Non-residential railway	0	0	0
Non-res. co-generating M&E	0	0	0
Machinery and equipment	312,340	300,250	297,160
Total	\$962,197,636	\$921,998,941	\$879,922,984
Equalized municipal tax rates*	0	0	0.0067
* The formula is to divide prior year's Municipal I	Property Taxes by current y	vear's Total Equalized Ass	essment
Assessment Statistics			
Total assessment services cost	\$0	\$0	\$0
Number of Asst. Complaints Heard by Assessment Review Board	0	0	0

<b>Abert</b> Governme	ent	Location and History Created on 5/3/2024 12:47		
Town of D	Diamond V	Valley		Municipal Code: 7662
Location Desc	cription	View Location Map (url to the	e pdf location map)	
Twp Ro	qe Me W	r	Longitude 。	Latitude
Rural neighbo		County		
Municipal Bou	indary Docum	nent Search (url to search result	ts page of Annexation PDF's)	
<u>Status</u> :	Town		Effective Date:	January 01, 2023
Authority:	Order in C	ouncil O.C. 156/2022	Authority Date:	May 25, 2022
Gazette:	page no 43	35- June 15,2022		
<u>Comments</u> :		amond Valley formed by the am f Turner Valley.	algamation of the Town of Black Di	amond and



## **Contacts Profile**

Created on 5/3/2024 12:49:11PM

## Town of Diamond Valley

### Web Site: <u>www.diamondvalley.town</u> Email: info@diamondvalley.town

#### Hours of Operation:

8:00am-4:00pm Mon-Fri

#### Mayor

Barry Crane Email: mayor@diamondvalley.town

#### Councillors

Jonathan Gordon Veronica Kloiber Cindy Marie Holladay Hazel Martin Brendan Kelly Heather Thomson

#### **Chief Administrative Officer**

Adam Davey
Email: cao@diamondvalley.town

#### **MLA & Constituency**

Honourable R.J. Sigurdson, Highwood

The Municipal Profiles are a compilation of statistical, financial, and other information about municipalities in the Province of Alberta. The information is based on reports submitted and data made available to Alberta Municipal Affairs as of today. The Ministry is not responsible for the accuracy of the information. Users are encouraged to verify the accuracy of the information contained in the Municipal Profiles before relying on it

Municipal Code: 7662

Box 10 Black Diamond, AB T0L 0H0 Phone: 403-933-4348 Fax:



### Statistics Profile Created on 5/3/2024 12:50:54PM

Municipal Code:

#### Membership in regional services commissions

Population

**Total Full-Time Municipal Positions** 

Total Area of Municipality (Hectares)

Number of Hamlets (Specialized Municipalities & Municipal Districts Only)

Length of all Open Roads Maintained (Kilometers)

Water Mains Length (Kilometers)

Wastewater Mains Length (Kilometers)

Storm Drainage Mains Length (Kilometers)

Number of Residences (Summer Villages Only)

Number of Dwelling Units

7662: DIAMOND VALLEY

No Financial data available for 2009 and later

lberta Government

## Property Tax Rates Profile

Created on 5/3/2024 12:53:34PM

Municipal Code:

Property Tax Rates (expressed in mills)

lberta Government

### Assessment Profile

Created on 5/3/2024 12:54:59PM

Town of Diamond Valley

Municipal Code: 7662

		<u>2024</u>
Equalized Assessment		
Residential		\$862,419,147
Farmland		202,100
Non-residential		74,942,729
Non-residential linear		9,195,660
Non-residential railway		0
Non-res. co-generating M&E		0
Machinery and equipment		2,633,620
	Total	\$949,393,256

Equalized municipal tax rates*	0
--------------------------------	---

\* The formula is to divide prior year's Municipal Property Taxes by current year's Total Equalized Assessment

### **Assessment Statistics**

Total assessment services cost	\$0
Number of Asst. Complaints Heard by Assessment Review Board	0

Governr	ment	Location and Histor Created on 5/3/2024 12:4		
Town of	Didsbu	iry		Municipal Code: 00
Location De	scription	View Location Map (url to the	ne pdf location map)	
Twp	Rge	Mer	Longitude	Latitude
31	1	W5	114°8'	51°40'
Incorporatio	on History			
Incorporatio	on History			
Incorporatio Municipal Bo <u>Status</u> :	on History oundary D Town	ocument Search (url to search resu	Effective Date:	September 27, 1906
Incorporation <u>Municipal Bo</u> <u>Status</u> : <u>Authority</u> :	on History Dundary D Town Order	ocument Search (url to search result in Council 549/06		September 27, 1906 September 26, 1906
Incorporation Municipal Bo Status: Authority: Gazette:	on History Dundary D Town Order Oct 1	ocument Search (url to search resu in Council 549/06 5, 1906, p. 5	Effective Date:	•
Incorporation Municipal Bo Status: Authority: Gazette:	on History Dundary D Town Order Oct 1	ocument Search (url to search result in Council 549/06	Effective Date:	•
Incorporatio Municipal Bo <u>Status</u> :	on History Dundary D Town Order Oct 1	ocument Search (url to search result in Council 549/06 5, 1906, p. 5 ed as the Town of Didsbury.	Effective Date:	September 26, 1906
Incorporation <u>Municipal Bo</u> <u>Status</u> : <u>Authority</u> : <u>Gazette</u> : <u>Comments</u> :	on History Dundary D Town Order Oct 1 Erecto Villag	ocument Search (url to search result in Council 549/06 5, 1906, p. 5 ed as the Town of Didsbury.	<u>Effective Date</u> : <u>Authority Date</u> :	•
Incorporation Municipal Bo Status: <u>Authority</u> : <u>Gazette</u> : <u>Comments</u> : <u>Status</u> :	on History Dundary D Town Order Oct 1 Erecto Villag Order Jan 3	ocument Search (url to search result in Council 549/06 5, 1906, p. 5 ed as the Town of Didsbury. e	Effective Date: Authority Date: Effective Date:	September 26, 1906 December 24, 1901

The Municipal Profiles are a compilation of statistical, financial, and other information about municipalities in the Province of Alberta. The information is based on reports submitted and data made available to Alberta Municipal Affairs as of today. The Ministry is not responsible for the accuracy of the information. Users are encouraged to verify the accuracy of the information contained in the Municipal Profiles before relving on it



## **Contacts Profile**

Created on 5/3/2024 12:49:11PM

## Town of Didsbury

Municipal Code: 0088

Fax: 403-335-9794

Didsbury, AB T0M 0W0 Phone: 403-335-3391

PO Box 790

Web Site: <u>www.didsbury.ca</u> Email: inquiries@didsbury.ca

### Hours of Operation:

8:30am-4:30pm Mon-Fri

#### Mayor

Rhonda Hunter Email: rhunter@didsbury.ca

#### Councillors

John Baswick Dorothy Moore Curt Engel Ethan Williams Joyce McCoy Bill Windsor

### **Chief Administrative Officer**

Ethan Gorner Email: egorner@didsbury.ca

### MLA & Constituency

Honourable Nathan Cooper, Olds-Didsbury-Three Hills



## Statistics Profile Created on 5/3/2024 12:50:54PM

Town of Didsbury

Municipal Code:0088

### Membership in regional services commissions

Mountain View Regional Waste Management Commission Mountain View Regional Water Services Commission

	<u>2021</u>	<u>2020</u>	<u>2019</u>	<u>2018</u>	<u>2017</u>
Population			5,268	5,268	5,268
Total Full-Time Municipal Positions	43	40	40	40	45
Total Area of Municipality (Hectares)	1,536.0	1,536.0	1,536.0	1,537.0	1,537.0
Number of Hamlets (Specialized Municipalities & Municipal Districts Only)					
Length of all Open Roads Maintained (Kilometers)	73.20	73.20	73.20	73.20	73.20
Water Mains Length (Kilometers)	47.00	47.00	47.00	47.00	47.00
Wastewater Mains Length (Kilometers)	35.90	35.90	35.90	35.90	35.90
Storm Drainage Mains Length (Kilometers)	11.40	10.80	10.00	10.00	10.00
Number of Residences (Summer Villages Only)					
Number of Dwelling Units	2,064	2,052	2,054	2,053	2,030

hosta 🛛

Created on 5/3/2024 12:52:19PM

### Town of Didsbury

<u>2021</u> 2020 <u>2019</u> Assets \$8,271,775 \$5,730,689 \$7,297,096 Cash and Temporary Investments Taxes & Grants in Place of Taxes Receivable Current 283,718 317,619 265.635 Arrears 67,120 146,698 77,239 0 0 0 Allowance 0 0 0 **Receivable From Other Governments** 284,504 277,123 0 Loans Receivable Trade and Other Receivables 2,824,109 1,429,484 1,904,450 **Debt Charges Recoverable** 0 0 0 Inventories Held for Resale Land 1,508,958 1,508,958 1,508,958 Other 0 0 0 0 0 0 Long Term Investments 0 0 0 Other Current Assets 0 0 0 Other Long Term Assets **Total Financial Assets** \$13,240,184 \$10,976,978 \$9,486,971 Liabilities \$0 \$0 \$0 **Temporary Loans Payable** Payable to Other Governments 0 0 0 901,602 877,730 567,464 Accounts Payable & Accrued Liabilities **Deposit Liabilities** 37,624 32,001 13,428 **Deferred Revenue** 3,934,661 2,477,397 2,295,194 Long Term Debt 3,196,289 3,790,458 4,354,769 Other Current Liabilities 0 699,189 0 0 0 Other Long Term Liabilities 0 **Total Liabilities** \$8,070,176 \$7,876,775 \$7,230,855 \$5,170,008 \$3,100,203 \$2,256,116 Net Financial Assets (Net Debt) **Non-Financial Assets Tangible Capital Assets** \$62,385,630 \$62,543,357 \$61,426,990 Inventory for Consumption 52,593 53,322 71,581 Prepaid Expenses 31,297 547,406 241,686 **Total Non-Financial Assets** \$62,469,520 \$63,144,085 \$61,740,257 **Accumulated Surplus** \$66,244,288 \$63,996,373 \$67,639,528

The Municipal Profiles are a compilation of statistical, financial, and other information about municipalities in the Province of Alberta. The information is based on reports submitted and data made available to Alberta Municipal Affairs as of today. The Ministry is not responsible for the accuracy of the information. Users are encouraged to verify the accuracy of the information contained in the Municipal Profiles before relving on it

Municipal Code: 0088



Created on 5/3/2024 12:52:19PM

Town of Didsbury	Didsbury M		
Accumulated Surplus	<u>2021</u>	<u>2020</u>	<u>2019</u>
Unrestricted Surplus	3,739,951	2,326,280	2,176,757
Restricted Surplus	4,710,236	5,165,109	4,747,395
Equity in Tangible Capital Assets	59,189,341	58,752,899	57,072,221

	<u>2021</u>	<u>2020</u>	<u>2019</u>
Debt Limit Information			
Debt limit	17,958,813	17,264,567	17,543,349
Actual debt	3,196,289	3,790,458	4,354,769
Debt servicing limit	2,993,136	2,877,428	2,923,892
Actual servicing	646,431	599,066	736,805
Education Taxes	1,542,415	1,556,874	1,603,776



## Property Tax Rates Profile

Created on 5/3/2024 12:53:34PM

## Town of Didsbury

Municipal Code: 0088

### Property Tax Rates (expressed in mills)

2022	<u>Residential/</u> <u>Farmland</u>	<u>Non-Residential</u>
Municipal Tax Rate	8.0237	9.0469
Education - Alberta School Foundation Fund Tax Rate	2.4257	3.4663
Allowance For Non-Collection of Requisitioned Taxes	0	0
Seniors Lodge Accommodation Tax Rate	0.3340	0.3340

2021	<u>Residential/</u> <u>Farmland</u>	Non-Residential
Municipal Tax Rate	8.5760	8.9330
Education - Alberta School Foundation Fund Tax Rate	2.6860	3.6550
Allowance For Non-Collection of Requisitioned Taxes	0	0
Seniors Lodge Accommodation Tax Rate	0.3910	0.3910

2020	<u>Residential/</u> <u>Farmland</u>	Non-Residential
Municipal Tax Rate	8.2250	8.7690
Education - Alberta School Foundation Fund Tax Rate	2.5100	3.8580
Allowance For Non-Collection of Requisitioned Taxes	0	0
Seniors Lodge Accommodation Tax Rate	0.3900	0.3900

1berta Government

### Assessment Profile

Created on 5/3/2024 12:54:59PM

Town of Didsbury			Municipal Code: 0088
	<u>2024</u>	<u>2023</u>	<u>2022</u>
Equalized Assessment			
Residential	\$593,629,505	\$541,011,382	\$480,229,607
Farmland	533,520	533,520	533,520
Non-residential	73,366,071	69,824,227	61,157,408
Non-residential linear	8,452,080	8,116,870	7,809,880
Non-residential railway	0	0	0
Non-res. co-generating M&E	0	0	0
Machinery and equipment	178,650	168,180	213,550
Total =	\$676,159,826	\$619,654,179	\$549,943,965
Equalized municipal tax rates*	0	0	0.0086
* The formula is to divide prior year's Municipal	Property Taxes by current y	year's Total Equalized Ass	sessment
Assessment Statistics			
Total assessment services cost	\$0	\$0	\$0
Number of Asst. Complaints Heard by Assessment Review Board	0	0	0

Govern	ment	Location and Histor Created on 5/3/2024 12:4		
Town of	Drayton	Valley		Municipal Code: 00
Location De	escription	View Location Map (url to the	he pdf location map)	
49		<b>Mer</b> W5 au County	<b>Longitude</b> 114°59'	Latitude 53°13'
	oundary Doc	ument Search (url to search resu		
<u>Status</u> : <u>Authority</u> : <u>Gazette</u> :	Mar 30,	Council 403/57 1957, p. 524	<u>Effective Date</u> : <u>Authority Date</u> :	February 01, 1957 March 11, 1957
<u>Comments</u>		hed as the Town of Drayton Valle hed as a town to be known as the	y.The New Town of Drayton Valle e Town of Drayton Valley.	y was
<u>Status</u> : <u>Authority</u> : <u>Gazette</u> : Comments	May 31,	Council 601/56 1956, p. 918 hed as the New Town of Drayton	<u>Effective Date</u> : <u>Authority Date</u> : Valley.	June 01, 1956 May 09, 1956
<u>Status</u> : <u>Authority</u> : Gazette:		ial Order 1956, p. 80	<u>Effective Date</u> : <u>Authority Date</u> :	January 01, 1956 December 30, 1955

The Municipal Profiles are a compilation of statistical, financial, and other information about municipalities in the Province of Alberta. The information is based on reports submitted and data made available to Alberta Municipal Affairs as of today. The Ministry is not responsible for the accuracy of the information. Users are encouraged to verify the accuracy of the information contained in the Municipal Profiles before relving on it



### **Contacts Profile**

Created on 5/3/2024 12:49:11PM

## Town of Drayton Valley

### Web Site: <u>www.draytonvalley.ca</u> Email: info@draytonvalley.ca

## Hours of Operation:

8:00am-5:00pm Mon-Fri

#### Mayor

Nancy Dodds Email: mayor@draytonvalley.ca

#### Councillors

William (Bill) Ballas Amila Gammana

Colin Clarke Tom McGee Rick Evans Monika Sherriffs

#### **Chief Administrative Officer**

Wally Ferris Email: wferris@draytonvalley.ca

#### **MLA & Constituency**

Andrew Boitchenko, Drayton Valley-Devon

The Municipal Profiles are a compilation of statistical, financial, and other information about municipalities in the Province of Alberta. The information is based on reports submitted and data made available to Alberta Municipal Affairs as of today. The Ministry is not responsible for the accuracy of the information. Users are encouraged to verify the accuracy of the information contained in the Municipal Profiles before relying on it

Municipal Code: 0091

PO Box 6837 Drayton Valley, AB T7A 1A1 **Phone:** 780-514-2200 **Fax:** 780-542-5753



## Town of Drayton Valley

Municipal Code:0091

### Membership in regional services commissions

(None)

	<u>2021</u>	<u>2020</u>	<u>2019</u>	<u>2018</u>	<u>2017</u>
Population			7,235	7,235	7,235
Total Full-Time Municipal Positions	88	124	124	102	100
Total Area of Municipality (Hectares)	3,150.0	3,150.0	3,150.0	3,154.0	3,154.0
Number of Hamlets (Specialized Municipalities & Municipal Districts Only)					
Length of all Open Roads Maintained (Kilometers)	94.39	94.39	94.39	94.39	94.39
Water Mains Length (Kilometers)	83.21	83.21	83.21	83.21	83.21
Wastewater Mains Length (Kilometers)	87.94	87.94	87.94	87.94	87.94
Storm Drainage Mains Length (Kilometers)	19.27	19.27	19.27	19.27	19.27
Number of Residences (Summer Villages Only)					
Number of Dwelling Units	2,911	2,911	2,911	2,703	2,703



Created on 5/3/2024 12:52:20PM

## Town of Drayton Valley

Municipal Code: 0091

Acceta	<u>2021</u>	<u>2020</u>	<u>2019</u>
Assets	\$20,603,899	\$11,039,743	\$22,548,696
Cash and Temporary Investments Taxes & Grants in Place of Taxes Receivable	\$20,003,099	φ11,059,745	\$22,540,090
	(58,635)	(22,122)	184,761
Current Arrears	416,023	1,064,856	602,669
Allowance	(71,481)	(657,275)	(619,766)
Receivable From Other Governments	325,859	747,326	3,378,502
Loans Receivable	0	0	0
Trade and Other Receivables	7,245,777	8,007,700	1,941,230
Debt Charges Recoverable	0	0,007,700	1,341,230
Inventories Held for Resale	0	0	0
Land	286,274	286,274	286,274
Other	0	0	200,214
Long Term Investments	0	0	0
Other Current Assets	0	0	0
Other Long Term Assets	0	0	0
- Total Financial Assets	\$28,747,716	\$20,466,502	\$28,322,366
Liabilities -	φ20,747,710	φ20,400,302	φ20,322,300 
Temporary Loans Payable	\$0	\$0	\$0
Payable to Other Governments	0	0	740,495
Accounts Payable & Accrued Liabilities	4,203,873	3,028,971	4,042,890
Deposit Liabilities	324,376	313,268	310,764
Deferred Revenue	6,794,226	3,649,226	5,174,450
Long Term Debt	15,929,481	11,222,916	12,500,418
Other Current Liabilities	0	0	0
Other Long Term Liabilities	3,870,000	3,650,000	3,300,000
Total Liabilities	\$31,121,956	\$21,864,381	\$26,069,017
Net Financial Assets (Net Debt)	\$(2,374,240)	\$(1,397,879)	\$2,253,349
Non-Financial Assets			
Tangible Capital Assets	\$131,125,683	\$125,569,362	\$120,846,948
Inventory for Consumption	158,118	88,651	125,965
Prepaid Expenses	57,054	37,561	27,218
Total Non-Financial Assets	\$131,340,855	\$125,695,574	\$121,000,131
Accumulated Surplus	\$128,966,615	\$124,297,695	\$123,253,480



Created on 5/3/2024 12:52:20PM

Town of Drayton Valley		Μ	lunicipal Code: 0091
Accumulated Surplus	<u>2021</u>	<u>2020</u>	<u>2019</u>
Unrestricted Surplus	1,614,772	1,036,474	5,252,991
Restricted Surplus	12,155,641	8,914,776	9,653,959
Equity in Tangible Capital Assets	115,196,202	114,346,445	108,346,530

	<u>2021</u>	<u>2020</u>	<u>2019</u>
Debt Limit Information			
Debt limit	37,385,859	36,274,122	39,830,123
Actual debt	15,929,481	11,222,916	12,500,418
Debt servicing limit	6,230,977	6,045,687	6,638,354
Actual servicing	2,067,390	1,740,020	1,755,381
Education Taxes	3,644,200	3,762,646	3,843,207



## Property Tax Rates Profile

Created on 5/3/2024 12:53:34PM

## Town of Drayton Valley

Municipal Code: 0091

### Property Tax Rates (expressed in mills)

2022	<u>Residential/</u> <u>Farmland</u>	<u>Non-Residential</u>
Municipal Tax Rate	6.6482	13.8529
Education - Alberta School Foundation Fund Tax Rate	2.6410	4.0373
Allowance For Non-Collection of Requisitioned Taxes	0	0
Seniors Lodge Accommodation Tax Rate	0.2292	0.2292

2021	<u>Residential/</u> <u>Farmland</u>	<u>Non-Residential</u>
Municipal Tax Rate	6.5448	13.3741
Education - Alberta School Foundation Fund Tax Rate	2.6563	4.0888
Allowance For Non-Collection of Requisitioned Taxes	0	0
Seniors Lodge Accommodation Tax Rate	0.2244	0.2244

2020	<u>Residential/</u> <u>Farmland</u>	Non-Residential
Municipal Tax Rate	6.2947	12.8196
Education - Alberta School Foundation Fund Tax Rate	2.5938	3.9186
Allowance For Non-Collection of Requisitioned Taxes	0	0
Seniors Lodge Accommodation Tax Rate	0.2203	0.2203

### **Assessment Profile**

1berta

Government

Created on 5/3/2024 12:54:59PM

Town of Drayton Valley			Municipal Code: 0091
	<u>2024</u>	<u>2023</u>	<u>2022</u>
Equalized Assessment			
Residential	\$693,023,203	\$688,815,323	\$686,840,442
Farmland	383,590	384,890	385,550
Non-residential	414,367,534	406,758,119	424,407,041
Non-residential linear	41,552,510	38,233,300	38,405,230
Non-residential railway	0	0	0
Non-res. co-generating M&E	0	0	0
Machinery and equipment	35,868,130	34,987,110	34,968,100
Total =	\$1,185,194,967	\$1,169,178,742	\$1,185,006,363
Equalized municipal tax rates*	0	0	0.0090
* The formula is to divide prior year's Municipal	Property Taxes by current	year's Total Equalized As	sessment
Assessment Statistics			
Total assessment services cost	\$0	\$0	\$0
Number of Asst. Complaints Heard by Assessment Review Board	0	0	0

Town of	Drumhelle	er		Municipal Code: 05
Location De	scription	View Location Map (url to the pdf locati	ion map)	
	Rge Me 20 W		Longitude 112°42'	Latitude 51°28'
Rural neighl	oour: Town of	Drumheller		
ncorporatio	n History			
Municipal Bo	oundary Docur	nent Search (url to search results page of a	Annexation PDF's)	
<u>Status</u> : Authority:	Town Order in C	Council 414/97	<u>Effective Date</u> : <u>Authority Date</u> :	January 01, 1998 September 24, 1997
<u>Gazette</u> : <u>Comments</u> :	Amalgama	997, p. 2114 ated The City of Drumheller and The Munic vn having the name "Town of Drumheller."	ipal District of Badland	s No. 7 to
<u>Status</u> :	City		Effective Date:	April 03, 1930
<u>Authority</u> : Gazette:	No Gazett Incorporat	ed into the City of Drumheller by an Act co	Authority Date:	April 03, 1930 of the City of
	Drumhelle	۱۲.		
<u>Comments</u> :	Drumhelle Town	۲. 	Effective Date:	
Comments: Status: Authority: Gazette:	Town Proclamat Mar 15, 19	er. tion Order in Council 265/16 916, p. 113 ted as the Town of Drumheller.	Effective Date: Authority Date:	March 02, 1916 March 06, 1916
<u>Status</u> : <u>Status</u> : <u>Authority</u> : <u>Gazette</u> : <u>Comments</u> : <u>Status</u> :	Town Proclamat Mar 15, 19	tion Order in Council 265/16 916, p. 113		,
<u>Comments</u> : <u>Status</u> : <u>Authority</u> : <u>Gazette</u> : <u>Comments</u> :	Town Proclamat Mar 15, 19 Incorporat Village Ministerial	tion Order in Council 265/16 916, p. 113 ted as the Town of Drumheller.	Authority Date:	March 06, 1916

The Municipal Profiles are a compilation of statistical, financial, and other information about municipalities in the Province of Alberta. The information is based on reports submitted and data made available to Alberta Municipal Affairs as of today. The Ministry is not responsible for the accuracy of the information. Users are encouraged to verify the accuracy of the information contained in the Municipal Profiles before relving on it



## **Contacts Profile**

Created on 5/3/2024 12:49:12PM

## Town of Drumheller

Web Site: <u>www.drumheller.ca</u> Email: cao@drumheller.ca

### Hours of Operation:

8:00am-4:30pm Mon-Fri

#### Mayor

Heather Joanne Colberg Email: mayor@drumheller.ca

#### Councillors

Lisa Justine Hansen-Zacharu Stephanie Price Patrick Kolafa Crystal Sereda Tony Lacher Tom Zariski

#### **Chief Administrative Officer**

Darryl Drohomerski Email: cao@drumheller.ca

#### MLA & Constituency

Honourable Nate Horner, Drumheller-Stettler

The Municipal Profiles are a compilation of statistical, financial, and other information about municipalities in the Province of Alberta. The information is based on reports submitted and data made available to Alberta Municipal Affairs as of today. The Ministry is not responsible for the accuracy of the information. Users are encouraged to verify the accuracy of the information contained in the Municipal Profiles before relying on it

Municipal Code: 0532

224 Centre Street Drumheller, AB T0J 0Y4 Phone: 403-823-1312 Fax: 403-823-7739



Statistics Profile Created on 5/3/2024 12:50:55PM

## Town of Drumheller

Municipal Code:0532

### Membership in regional services commissions

(None)

	<u>2021</u>	<u>2020</u>	<u>2019</u>	<u>2018</u>	<u>2017</u>
Population			7,982	7,982	7,982
Total Full-Time Municipal Positions	65	60	62	60	60
Total Area of Municipality (Hectares)	11,120.0	11,120.0	11,120.0	11,253.0	11,253.0
Number of Hamlets (Specialized Municipalities & Municipal Districts Only)					
Length of all Open Roads Maintained (Kilometers)	94.78	142.93	142.93	142.93	142.93
Water Mains Length (Kilometers)	128.51	121.95	121.95	121.95	121.95
Wastewater Mains Length (Kilometers)	81.62	85.80	85.80	85.80	85.80
Storm Drainage Mains Length (Kilometers)	28.18	28.41	28.41	28.41	28.41
Number of Residences (Summer Villages Only)					
Number of Dwelling Units	3,487	3,487	3,500	3,498	3,397



Created on 5/3/2024 12:52:20PM

### Town of Drumheller

2021 2020 <u>2019</u> Assets \$48,898,419 \$47,786,813 \$5,462,817 Cash and Temporary Investments Taxes & Grants in Place of Taxes Receivable Current 422,943 600,709 571,289 Arrears 857.320 966,556 972,511 (440, 332)(518, 223)(424, 225)Allowance **Receivable From Other Governments** 3,476,545 2,228,447 2,876,155 Loans Receivable 0 0 Trade and Other Receivables 2,781,648 1,556,906 1,296,467 **Debt Charges Recoverable** 0 0 Inventories Held for Resale Land 2,192,985 1,796,945 1,860,514 Other 0 0 0 0 27,562,526 Long Term Investments 201,250 76,959 94,612 Other Current Assets Other Long Term Assets 0 0 **Total Financial Assets** \$54,495,112 \$40,272,666 \$58,390,778 Liabilities \$0 \$0 **Temporary Loans Payable** Payable to Other Governments 0 0 4,468,985 2,259,307 2,680,280 Accounts Payable & Accrued Liabilities **Deposit Liabilities** 0 0 **Deferred Revenue** 23,992,382 24,315,898 11,308,677 Long Term Debt 7,097,616 7.822.678 8,521,612 Other Current Liabilities 0 0 560,701 510,540 484,601 Other Long Term Liabilities **Total Liabilities** \$36,119,684 \$34,908,423 \$22,995,170 \$22,271,094 \$19,586,689 \$17,277,496 Net Financial Assets (Net Debt) **Non-Financial Assets** \$150,973,353 \$146,542,862 \$140,495,217 **Tangible Capital Assets** Inventory for Consumption 1,130,798 924,442 594,652

The Municipal Profiles are a compilation of statistical, financial, and other information about municipalities in the Province of Alberta . The information is based on reports submitted and data made available to Alberta Municipal Affairs as of today. The Ministry is not responsible for the accuracy of the information. Users are encouraged to verify the accuracy of the information contained in the Municipal Profiles before relvina on it

Municipal Code: 0532

0

0

0

0

\$0

0

0

0



Created on 5/3/2024 12:52:20PM

Town of Drumheller		Μ	unicipal Code: 0532
	<u>2021</u>	<u>2020</u>	<u>2019</u>
Accumulated Surplus			
Unrestricted Surplus	477,059	(14,280)	420,798
Restricted Surplus	30,281,819	28,597,173	26,263,542
Equity in Tangible Capital Assets	143,875,737	138,720,184	131,973,605

	<u>2021</u>	<u>2020</u>	<u>2019</u>
Debt Limit Information			
Debt limit	32,036,352	30,901,224	30,248,757
Actual debt	7,097,616	7,822,678	8,521,612
Debt servicing limit	5,339,392	5,150,204	5,041,460
Actual servicing	1,051,973	1,057,423	1,023,679
Education Taxes	2,661,874	2,678,614	2,719,521



## Property Tax Rates Profile

Created on 5/3/2024 12:53:35PM

## Town of Drumheller


Municipal Code: 0532

### Property Tax Rates (expressed in mills)

2022	<u>Residential/</u> <u>Farmland</u>	<u>Non-Residential</u>
Municipal Tax Rate	8.7696	14.4637
Education - Alberta School Foundation Fund Tax Rate	2.7169	4.0663
Allowance For Non-Collection of Requisitioned Taxes	0	0
Seniors Lodge Accommodation Tax Rate	0.6233	0.6233

2021	<u>Residential/</u> <u>Farmland</u>	<u>Non-Residential</u>
Municipal Tax Rate	8.5822	14.0577
Education - Alberta School Foundation Fund Tax Rate	2.6497	4.0553
Allowance For Non-Collection of Requisitioned Taxes	0	0
Seniors Lodge Accommodation Tax Rate	0.6248	0.6248

2020	<u>Residential/</u> <u>Farmland</u>	Non-Residential
Municipal Tax Rate	8.3120	13.5215
Education - Alberta School Foundation Fund Tax Rate	2.6748	3.7092
Allowance For Non-Collection of Requisitioned Taxes	0	0
Seniors Lodge Accommodation Tax Rate	0.5822	0.5822



Government

Created on 5/3/2024 12:55:00PM

Town of Drumheller			Municipal Code: 0532
	<u>2024</u>	<u>2023</u>	<u>2022</u>
Equalized Assessment			
Residential	\$707,225,566	\$671,906,674	\$662,741,421
Farmland	1,412,000	1,402,000	1,401,540
Non-residential	200,409,647	191,748,115	200,316,759
Non-residential linear	33,004,760	31,670,960	30,851,250
Non-residential railway	0	0	0
Non-res. co-generating M&E	0	0	0
Machinery and equipment	2,668,790	2,615,950	2,815,280
Total =	\$944,720,763	\$899,343,699	\$898,126,250
Equalized municipal tax rates*	0	0	0.0100
* The formula is to divide prior year's Municipal	Property Taxes by current y	year's Total Equalized Ass	sessment
Assessment Statistics			
Total assessment services cost	\$0	\$0	\$0
Number of Asst. Complaints Heard by Assessment Review Board	0	0	0

Gove	erta rnment		cation and History Profile ated on 5/3/2024 12:47:17PM	
Town o	of Eckvi	le		Municipal Code: (
Location	Descriptior	n <u>Vie</u>	w Location Map (url to the pdf location map)	
Twp	Rge	Mer	Longitude	Latitude
39	3	W5	114°22'	52°21'
Incorpora	ation Histor	-	·	
Incorpora	ation Histor	у	earch (url to search results page of Annexation PDF's)	
Incorpora Municipal	ation Histor	<b>y</b> Document Se	·	July 01, 196
Incorpora	ation Histor Boundary I Tow <u>r</u> : Orde	<b>y</b> Document Se n er in Council	earch (url to search results page of Annexation PDF's) <u>Effective Date</u> : 1268/66 <u>Authority Date</u> :	July 01, 196 July 13, 196
Incorpora <u>Municipal</u> <u>Status</u> : <u>Authority</u> <u>Gazette</u> :	ation Histor Boundary I Town <u>r</u> : Orde July	<b>y</b> Document So n er in Council 30, 1966, p.	earch (url to search results page of Annexation PDF's) Effective Date: 1268/66 Authority Date: 1349	-
Incorpora <u>Municipal</u> <u>Status</u> : <u>Authority</u> <u>Gazette</u> :	ation Histor Boundary I Town <u>r</u> : Orde July	<b>y</b> Document So n er in Council 30, 1966, p.	earch (url to search results page of Annexation PDF's) <u>Effective Date</u> : 1268/66 <u>Authority Date</u> :	-
Incorpora Municipal <u>Status</u> :	ation Histor Boundary I Town <u>r</u> : Orde July	<b>y</b> Document Se n er in Council 30, 1966, p. ned as the Te	earch (url to search results page of Annexation PDF's) Effective Date: 1268/66 Authority Date: 1349	-
Incorpora <u>Municipal</u> <u>Status</u> : <u>Authority</u> <u>Gazette</u> : <u>Commen</u>	ation Histor Boundary I Town <u>(</u> : Orde July <u>ts</u> : Forr Villa	<b>y</b> Document Se n er in Council 30, 1966, p. ned as the Te	earch (url to search results page of Annexation PDF's)          Effective Date:         1268/66       Authority Date:         1349         own of Eckville.         Effective Date:	July 13, 196
Incorpora <u>Municipal</u> <u>Status</u> : <u>Authority</u> <u>Gazette</u> : <u>Commen</u> <u>Status</u> :	tion Histor Boundary Tow <u>r</u> : Orde July <u>ts</u> : Forr Villa <u>r</u> : Mini	<b>y</b> Document So n er in Council 30, 1966, p. ned as the To ge	earch (url to search results page of Annexation PDF's)           1268/66         Effective Date:           1349         Authority Date:           own of Eckville.         Effective Date:           Effective Date:         Authority Date:	July 13, 196 November 03, 192



## **Contacts Profile**

Created on 5/3/2024 12:49:12PM

## Town of Eckville

### Web Site: www.eckville.com

Email: info@eckville.com

#### Hours of Operation:

9:00am-4:00 pm Mon-Thurs; 9:00am-1:00pm Fri

#### Mayor

Colleen Ebden Email: colleen@eckville.com

#### Councillors

Karin Engen Jacqueline Palm-Fraser Dwayne Meyers Kevin See Collin Pacholek Delaney Thoreson

#### **Chief Administrative Officer**

Jack Ramsden Email: jackramsden@eckville.com

#### MLA & Constituency

Honourable Jason Nixon, Rimbey-Rocky Mountain House-Sundre

The Municipal Profiles are a compilation of statistical, financial, and other information about municipalities in the Province of Alberta. The information is based on reports submitted and data made available to Alberta Municipal Affairs as of today. The Ministry is not responsible for the accuracy of the information. Users are encouraged to verify the accuracy of the information contained in the Municipal Profiles before relying on it

Municipal Code: 0095

PO Box 578 Eckville, AB TOM 0X0 Phone: 403-746-2171 Fax: 403-746-2900



# Statistics Profile

Created on 5/3/2024 12:50:55PM

## Town of Eckville

Municipal Code:0095

### Membership in regional services commissions

Lacombe Regional Waste Services Commission

	<u>2021</u>	<u>2020</u>	<u>2019</u>	<u>2018</u>	<u>2017</u>
Population			1,163	1,163	1,125
Total Full-Time Municipal Positions	7	7	7	7	7
Total Area of Municipality (Hectares)	161.0	161.0	161.0	160.7	160.7
Number of Hamlets (Specialized Municipalities & Municipal Districts Only)					
Length of all Open Roads Maintained (Kilometers)	16.90	16.90	16.90	16.90	16.90
Water Mains Length (Kilometers)	17.40	17.40	17.40	17.40	17.40
Wastewater Mains Length (Kilometers)	21.17	21.17	21.17	21.17	21.17
Storm Drainage Mains Length (Kilometers)	6.38	6.38	6.38	6.38	6.38
Number of Residences (Summer Villages Only)					
Number of Dwelling Units	499	499	499	499	499

hosta

Created on 5/3/2024 12:52:20PM

### Town of Eckville

2021 2020 <u>2019</u> Assets \$1,502,299 \$1,872,965 \$1,918,911 Cash and Temporary Investments Taxes & Grants in Place of Taxes Receivable Current 65,364 82,665 68,848 Arrears 28,371 35,034 27,462 0 0 0 Allowance 201,140 15.085 23,732 **Receivable From Other Governments** 0 Loans Receivable 0 0 Trade and Other Receivables 165,788 264,689 399,806 **Debt Charges Recoverable** 0 0 0 Inventories Held for Resale Land 5,631 5.631 161,183 Other 0 0 0 0 0 0 Long Term Investments 0 0 0 Other Current Assets Other Long Term Assets 159,815 177,574 195,332 **Total Financial Assets** \$2,128,408 \$2,453,643 \$2,795,274 Liabilities \$0 \$0 \$0 **Temporary Loans Payable** Payable to Other Governments 0 0 54,003 239,931 196,954 206,792 Accounts Payable & Accrued Liabilities **Deposit Liabilities** 0 0 0 **Deferred Revenue** 233,831 294,834 327,347 Long Term Debt 834.054 917,633 837,103 Other Current Liabilities 0 0 0 0 0 0 Other Long Term Liabilities **Total Liabilities** \$1,409,421 \$1,307,816 \$1,425,245 \$820,592 \$1,044,222 \$1,370,029 Net Financial Assets (Net Debt) **Non-Financial Assets Tangible Capital Assets** \$11,739,716 \$10,754,108 \$10,385,117 Inventory for Consumption 0 0 0 22,279 448 15,215 Prepaid Expenses **Total Non-Financial Assets** \$12,208,690 \$11,206,509 \$10,726,042 **Accumulated Surplus** \$13,029,282 \$12,250,731 \$12,096,071

The Municipal Profiles are a compilation of statistical, financial, and other information about municipalities in the Province of Alberta. The information is based on reports submitted and data made available to Alberta Municipal Affairs as of today. The Ministry is not responsible for the accuracy of the information. Users are encouraged to verify the accuracy of the information contained in the Municipal Profiles before relving on it

Municipal Code: 0095



Created on 5/3/2024 12:52:20PM

Town of Eckville	kville		
	<u>2021</u>	<u>2020</u>	<u>2019</u>
Accumulated Surplus			
Unrestricted Surplus	1,024,194	1,078,644	1,186,638
Restricted Surplus	1,065,736	1,287,448	1,299,084
Equity in Tangible Capital Assets	10,939,352	9,884,639	9,610,349

	<u>2021</u>	<u>2020</u>	<u>2019</u>
Debt Limit Information			
Debt limit	3,446,438	3,555,153	3,449,031
Actual debt	834,054	917,633	837,103
Debt servicing limit	574,406	592,526	574,839
Actual servicing	111,936	111,936	101,465
Education Taxes	311,222	311,444	319,548



## Property Tax Rates Profile

Created on 5/3/2024 12:53:35PM

## Town of Eckville

Municipal Code: 0095

### Property Tax Rates (expressed in mills)

2022	<u>Residential/</u> <u>Farmland</u>	<u>Non-Residential</u>
Municipal Tax Rate	9.5590	14.5350
Education - Alberta School Foundation Fund Tax Rate	2.6910	3.8350
Allowance For Non-Collection of Requisitioned Taxes	0	0
Seniors Lodge Accommodation Tax Rate	0.0620	0.0620

2021	<u>Residential/</u> <u>Farmland</u>	Non-Residential
Municipal Tax Rate	9.4650	14.3910
Education - Alberta School Foundation Fund Tax Rate	2.5560	3.7870
Allowance For Non-Collection of Requisitioned Taxes	0	0
Seniors Lodge Accommodation Tax Rate	0.0620	0.0620

2020	<u>Residential/</u> <u>Farmland</u>	Non-Residential
Municipal Tax Rate	9.4650	14.3910
Education - Alberta School Foundation Fund Tax Rate	2.6460	3.7360
Allowance For Non-Collection of Requisitioned Taxes	0	0
Seniors Lodge Accommodation Tax Rate	0.0620	0.0620

1berta Government

### Assessment Profile

Created on 5/3/2024 12:55:00PM

Town of Eckville			Municipal Code: 0095
	<u>2024</u>	<u>2023</u>	<u>2022</u>
Equalized Assessment			
Residential	\$96,857,552	\$90,460,625	\$91,224,929
Farmland	0	0	0
Non-residential	19,199,627	18,393,420	18,079,849
Non-residential linear	2,303,920	2,105,570	2,081,870
Non-residential railway	0	0	0
Non-res. co-generating M&E	0	0	0
Machinery and equipment	0	0	0
Total =	\$118,361,099 	\$110,959,615	\$111,386,648
Equalized municipal tax rates*	0	0	0.0102
* The formula is to divide prior year's Municipal	Property Taxes by current y	vear's Total Equalized Ass	essment
Assessment Statistics			
Total assessment services cost	\$0	\$0	\$0
Number of Asst. Complaints Heard by Assessment Review Board	0	0	0

Gover			Location and History Profile Created on 5/3/2024 12:47:17PM		
Town o	f Edsor	ו			Municipal Code: 01
Location D	Descriptior	ו	View Location Map (url to the pdf location map)		
Twp	Rge	Mer	L	ongitude	Latitude
53	17	W5		116°26'	53°35'
Incorporat	ion Histor	у	-		
Incorporat	tion Histor Boundary I	<b>y</b> Documer	nt <u>Search</u> (url to search results page of Annexation		
Incorporat <u>Municipal I</u> <u>Status</u> :	tion Histor Boundary I Town	<b>y</b> Documer	nt <u>Search</u> (url to search results page of Annexation	ive Date:	September 21, 1911
Incorporat <u>Municipal I</u> <u>Status</u> : <u>Authority</u> :	tion Histor Boundary I Town Proc	<b>y</b> Documer n	nt Search (url to search results page of Annexation Effect Order in Council 840/11 Autho		September 21, 1911 November 03, 1911
Incorporat <u>Municipal I</u> <u>Status</u> : <u>Authority</u> : <u>Gazette</u> :	tion Histor Boundary I Town Proc Nov	<b>y</b> Documer n clamation 15, 1911	nt <u>Search</u> (url to search results page of Annexation Effect Order in Council 840/11 <u>Autho</u> , p. 696	ive Date:	•
Incorporat <u>Municipal I</u> <u>Status</u> : <u>Authority</u> : <u>Gazette</u> :	tion Histor Boundary I Town Proc Nov	<b>y</b> Documer n clamation 15, 1911	nt Search (url to search results page of Annexation Effect Order in Council 840/11 Autho	ive Date:	•
Rural neig Incorporat <u>Municipal I</u> <u>Status</u> : <u>Authority</u> : <u>Gazette</u> : <u>Comments</u> <u>Status</u> :	tion Histor Boundary I Town Proc Nov	<b>y</b> Documer n clamation 15, 1911 cted as th	nt Search (url to search results page of Annexation Effect Order in Council 840/11 <u>Autho</u> , p. 696 e Town of Edson.	ive Date:	•
Incorporat <u>Municipal I</u> <u>Status</u> : <u>Authority</u> : <u>Gazette</u> : <u>Comment</u> :	tion Histor Boundary I Town Proc Nov <u>s</u> : Erec Villa	<b>y</b> Documer n lamation 15, 1911 ted as th ge	t Search (url to search results page of Annexation <u>Effect</u> Order in Council 840/11 <u>Autho</u> , p. 696 e Town of Edson. <u>Effect</u>	ive Date: rity Date:	November 03, 1911
Incorporat Municipal I Status: Authority: Gazette: Comment: Status:	tion Histor Boundary I Town Proc Nov <u>s</u> : Erec Villa Orde	<b>y</b> Documer n lamation 15, 1911 ted as th ge	t Search (url to search results page of Annexation Effect Order in Council 840/11 <u>Autho</u> , p. 696 e Town of Edson. <u>Effect</u> ncil 42/11 <u>Autho</u>	ive Date: prity Date: ive Date:	November 03, 1911 January 09, 1911



## **Contacts Profile**

Created on 5/3/2024 12:49:13PM

# Town of Edson

Municipal Code: 0100

Edson, AB T7E 1T7 Phone: 780-723-4401

Fax: 780-723-8617

PO Box 6300

Web Site: www.edson.ca

#### Email: civiccentre@edson.ca

Hours of Operation: 8:00am-4:00pm Mon-Fri

Mayor Kevin Zahara Email: KevinZ@edson.ca

#### Councillors

Trevor Bevan Ed Moore Krystal Cacka Greg Pasychny Gean Chouinard Peter Taylor

#### **Chief Administrative Officer**

Christine Beveridge Email: christineb@edson.ca

### MLA & Constituency

Martin Long, West Yellowhead



Statistics Profile Created on 5/3/2024 12:50:56PM

# Town of Edson

Municipal Code:0100

#### Membership in regional services commissions

(None)

	<u>2021</u>	<u>2020</u>	<u>2019</u>	<u>2018</u>	<u>2017</u>
Population			8,414	8,414	8,414
Total Full-Time Municipal Positions	86	81	81	82	79
Total Area of Municipality (Hectares)	2,604.0	2,604.0	2,604.0	2,633.0	2,633.0
Number of Hamlets (Specialized Municipalities & Municipal Districts Only)					
Length of all Open Roads Maintained (Kilometers)	91.00	116.31	116.31	116.31	115.71
Water Mains Length (Kilometers)	84.00	87.10	87.10	86.95	85.49
Wastewater Mains Length (Kilometers)	74.00	72.00	72.00	71.91	70.99
Storm Drainage Mains Length (Kilometers)	36.00	31.71	31.71	31.71	31.31
Number of Residences (Summer Villages Only)					
Number of Dwelling Units	3,723	3,723	3,723	3,722	3,730

lberta Government

Created on 5/3/2024 12:52:20PM

### Town of Edson

	<u>2021</u>	<u>2020</u>	<u>2019</u>
Assets			
Cash and Temporary Investments	\$32,899,513	\$29,250,174	\$24,007,809
Taxes & Grants in Place of Taxes Receivable			
Current	660,336	703,981	710,964
Arrears	203,525	206,633	366,475
Allowance	(66,242)	(66,242)	(66,242)
Receivable From Other Governments	1,983,321	2,272,598	2,128,914
Loans Receivable	300,000	300,000	0
Trade and Other Receivables	1,012,559	1,111,543	761,049
Debt Charges Recoverable	0	0	0
Inventories Held for Resale			
Land	1,163,108	1,163,108	1,224,895
Other	1,136	990	1,286
Long Term Investments	4,167,544	0	0
Other Current Assets	32,484	18,515	46,304
Other Long Term Assets	0	0	0
Total Financial Assets	\$42,357,284	\$34,961,300	\$29,181,454
Liabilities			
Temporary Loans Payable	\$0	\$0	\$0
Payable to Other Governments	836,115	933,106	691,015
Accounts Payable & Accrued Liabilities	1,969,775	1,540,667	1,944,431
Deposit Liabilities	670,644	754,838	852,498
Deferred Revenue	7,925,778	5,309,537	3,807,510
Long Term Debt	11,585,883	12,646,198	12,992,568
Other Current Liabilities	0	0	0
Other Long Term Liabilities	1,943,955	1,936,100	1,785,300
Total Liabilities	\$24,932,150	\$23,120,446	\$22,073,322
Net Financial Assets (Net Debt)	\$17,425,134	\$11,840,854	\$7,108,132
Non-Financial Assets			
Tangible Capital Assets	\$113,226,844	\$112,688,032	\$112,828,114
Inventory for Consumption	743,236	543,239	630,160
Prepaid Expenses	63,986	199,684	221,617
Total Non-Financial Assets	\$114,034,066	\$113,430,955	\$113,679,891
Accumulated Surplus	\$131,459,200	\$125,271,809	\$120,788,023

The Municipal Profiles are a compilation of statistical, financial, and other information about municipalities in the Province of Alberta. The information is based on reports submitted and data made available to Alberta Municipal Affairs as of today. The Ministry is not responsible for the accuracy of the information. Users are encouraged to verify the accuracy of the information contained in the Municipal Profiles before reliving on it

Municipal Code: 0100



Created on 5/3/2024 12:52:20PM

#### Town of Edson Municipal Code: 0100 <u>2021</u> <u>2020</u> <u>2019</u> **Accumulated Surplus** 1,090,318 68,919 **Unrestricted Surplus** 169,295 **Restricted Surplus** 28,727,921 25,060,680 20,883,558 Equity in Tangible Capital Assets 101,640,961 100,041,834 99,835,546

	<u>2021</u>	<u>2020</u>	<u>2019</u>
Debt Limit Information			
Debt limit	44,331,015	40,791,561	39,983,628
Actual debt	11,585,883	12,646,198	12,992,568
Debt servicing limit	7,388,503	6,798,594	6,663,938
Actual servicing	1,488,836	1,503,082	1,419,140
Education Taxes	3,773,671	3,801,035	3,791,148



# Property Tax Rates Profile

Created on 5/3/2024 12:53:35PM

# Town of Edson

Municipal Code: 0100

### Property Tax Rates (expressed in mills)

2022	<u>Residential/</u> <u>Farmland</u>	<u>Non-Residential</u>
Municipal Tax Rate	6.3126	15.2443
Education - Alberta School Foundation Fund Tax Rate	2.6631	3.8880
Allowance For Non-Collection of Requisitioned Taxes	0	0
Seniors Lodge Accommodation Tax Rate	0.5195	0.5195

2021	<u>Residential/</u> <u>Farmland</u>	<u>Non-Residential</u>
Municipal Tax Rate	6.0950	14.9624
Education - Alberta School Foundation Fund Tax Rate	2.6854	4.0157
Allowance For Non-Collection of Requisitioned Taxes	0	0
Seniors Lodge Accommodation Tax Rate	0.4531	0.4531

2020	<u>Residential/</u> <u>Farmland</u>	Non-Residential
Municipal Tax Rate	5.7717	13.0712
Education - Alberta School Foundation Fund Tax Rate	2.5099	3.6006
Allowance For Non-Collection of Requisitioned Taxes	0	0
Seniors Lodge Accommodation Tax Rate	0.4452	0.4452

1berta Government

### Assessment Profile

Created on 5/3/2024 12:55:00PM

Town of Edson			Municipal Code: 0100
	<u>2024</u>	<u>2023</u>	<u>2022</u>
Equalized Assessment			
Residential	\$876,510,895	\$880,849,897	\$865,298,908
Farmland	29,300	27,580	27,580
Non-residential	375,703,891	363,165,027	354,437,800
Non-residential linear	26,550,420	25,714,720	25,223,320
Non-residential railway	0	0	0
Non-res. co-generating M&E	0	0	0
Machinery and equipment	43,081,350	40,832,380	31,467,750
Total =	\$1,321,875,856	\$1,310,589,604	\$1,276,455,358
Equalized municipal tax rates*	0	0	0.0089
* The formula is to divide prior year's Municipa	I Property Taxes by current	year's Total Equalized As	sessment
Assessment Statistics			
Total assessment services cost	\$0	\$0	\$0
Number of Asst. Complaints Heard by Assessment Review Board	0	0	0

Abe		Location and Hi Created on 5/3/2024	•	
Town o	f Elk P	oint		Municipal Code: 01
Location D	escriptio	n <u>View Location Map</u> (u	rl to the pdf location map)	
<b>Twp</b> 57	Rge 7	<b>Mer</b> W4	Longitude 110°54'	Latitude 53°54'
Rural neigi	on Histor	-		
Rural neig Incorporati Municipal E	on Histor	<b>'Y</b> Document Search (url to search	results page of Annexation PDF's)	lanuary 01, 1962
Rural neig Incorporati <u>Municipal E</u> <u>Status</u> :	on Histor Boundary Tow	r <b>y</b> Document Search (url to search	Effective Date:	January 01, 1962 January 09, 1962
Rural neig Incorporati <u>Municipal E</u> <u>Status</u> : <u>Authority</u> :	on Histor Boundary Tow Orde	r <b>y</b> <u>Document Search</u> (url to search n er in Council 33/62		•
Rural neig Incorporati <u>Municipal E</u> <u>Status</u> : <u>Authority</u> : <u>Gazette</u> :	on Histor Boundary Tow Orde Jan	r <b>y</b> Document Search (url to search	Effective Date:	•
Rural neig Incorporati <u>Municipal E</u> <u>Status</u> :	on Histor Boundary Tow Orde Jan	<b>ry</b> <u>Document Search</u> (url to search n er in Council 33/62 31, 1962, p. 183 ned as the Town of Elk Point.	Effective Date:	January 09, 1962
Rural neig Incorporati <u>Municipal E</u> <u>Status</u> : <u>Authority</u> : <u>Gazette</u> : <u>Comments</u>	on Histor Boundary Tow Orde Jan Jan s: Forr Villa	<b>ry</b> <u>Document Search</u> (url to search n er in Council 33/62 31, 1962, p. 183 ned as the Town of Elk Point.	<u>Effective Date</u> : <u>Authority Date</u> :	January 01, 1962 January 09, 1962 May 31, 1938 May 31, 1938
Rural neig Incorporati <u>Municipal E</u> <u>Status</u> : <u>Authority</u> : <u>Gazette</u> : <u>Comments</u> <u>Status</u> :	on Histor Boundary Tow Ord Jan <u>:</u> Forr Villa Mini	<b>ry</b> <u>Document Search</u> (url to search n er in Council 33/62 31, 1962, p. 183 ned as the Town of Elk Point.	Effective Date: Authority Date: Effective Date:	January 09, 1962 May 31, 1938

The Municipal Profiles are a compilation of statistical, financial, and other information about municipalities in the Province of Alberta. The information is based on reports submitted and data made available to Alberta Municipal Affairs as of today. The Ministry is not responsible for the accuracy of the information. Users are encouraged to verify the accuracy of the information contained in the Municipal Profiles before relving on it



### **Contacts Profile**

Created on 5/3/2024 12:49:13PM

# Town of Elk Point

#### Web Site: www.elkpoint.ca Email: town@elkpoint.ca

Hours of Operation: 8:30am-4:30pm Mon-Fri

#### Mavor

Parrish Chi-Kin Tung Email: parrishtung@elkpoint.ca

#### Councillors

Jason David Boorse **Dwayne Yaremkevich**  Wanda Lynn Cochrane

Tim Smereka

#### **Chief Administrative Officer**

Ken Gwozdz Email: cao@elkpoint.ca

#### **MLA & Constituency**

Scott Cyr, Bonnyville-Cold Lake-St. Paul

The Municipal Profiles are a compilation of statistical, financial, and other information about municipalities in the Province of Alberta . The information is based on reports submitted and data made available to Alberta Municipal Affairs as of today. The Ministry is not responsible for the accuracy of the information. Users are encouraged to verify the accuracy of the information contained in the Municipal Profiles before relvina on it 1

Municipal Code: 0101

PO Box 448 Elk Point, AB T0A 1A0 Phone: 780-724-3810 Fax: 780-724-2762



# Statistics Profile

Created on 5/3/2024 12:50:56PM

# Town of Elk Point

Municipal Code:0101

### Membership in regional services commissions

Elk Point/St. Paul Regional Water Commission

Evergreen Regional Waste Management Services Commission

	<u>2021</u>	<u>2020</u>	<u>2019</u>	<u>2018</u>	<u>2017</u>
Population			1,452	1,452	1,452
Total Full-Time Municipal Positions	11	11	11	11	10
Total Area of Municipality (Hectares)	476.0	476.0	476.0	194.2	194.2
Number of Hamlets (Specialized Municipalities & Municipal Districts Only)					
Length of all Open Roads Maintained (Kilometers)	28.00	28.00	28.00	28.00	28.00
Water Mains Length (Kilometers)	22.71	22.71	22.71	22.71	22.71
Wastewater Mains Length (Kilometers)	21.66	21.66	21.66	21.66	21.66
Storm Drainage Mains Length (Kilometers)	2.57	2.57	2.57	2.57	2.57
Number of Residences (Summer Villages Only)					
Number of Dwelling Units	685	685	685	685	685

lberta Government

Municipal Code: 0101

Created on 5/3/2024 12:52:21PM

### Town of Elk Point

Acceto	<u>2021</u>	<u>2020</u>	<u>2019</u>
Assets	\$2,816,007	\$1,939,262	\$1,467,966
Cash and Temporary Investments Taxes & Grants in Place of Taxes Receivable	φ2,010,007	φ1,959,202	φ1,407,900
	212,436	139,529	196,041
Current Arrears	116,977	64,311	206,993
Allowance	0	0,511	200,335
Receivable From Other Governments	815,368	220,183	107,588
Loans Receivable	124,543	109,787	141,298
Trade and Other Receivables	199,528	205,708	183,679
Debt Charges Recoverable	0	0	0
Inventories Held for Resale	0	Ŭ	0
Land	317,430	350,588	350,588
Other	0	0	0
Long Term Investments	10,970	732,631	10,378
Other Current Assets	0	0	0
Other Long Term Assets	0	0	0
Total Financial Assets	\$4,613,259	\$3,761,999	\$2,664,531
Liabilities –			
Temporary Loans Payable	\$0	\$0	\$0
Payable to Other Governments	82,175	0	0
Accounts Payable & Accrued Liabilities	479,642	532,249	311,494
Deposit Liabilities	59,749	57,775	30,775
Deferred Revenue	266,514	508,920	97,954
Long Term Debt	1,468,688	1,673,665	1,875,899
Other Current Liabilities	52,112	22,876	40,964
Other Long Term Liabilities	0	111,875	111,875
Total Liabilities	\$2,481,493	\$2,907,360	\$2,468,961
Net Financial Assets (Net Debt)	\$2,131,766	\$854,639	\$195,570
Non-Financial Assets			
Tangible Capital Assets	\$23,197,682	\$23,149,313	\$23,314,310
Inventory for Consumption	0	0	0
Prepaid Expenses	12,175	3,837	5,406
Total Non-Financial Assets	\$23,209,857	\$23,153,150	\$23,319,716
Accumulated Surplus	\$25,341,623	\$24,007,789	\$23,515,286



Created on 5/3/2024 12:52:21PM

Town of Elk Point		М	unicipal Code: 0101
	<u>2021</u>	<u>2020</u>	<u>2019</u>
Accumulated Surplus			
Unrestricted Surplus	2,091,632	995,671	577,480
Restricted Surplus	1,520,997	1,536,470	1,499,395
Equity in Tangible Capital Assets	21,728,994	21,475,648	21,438,411

	<u>2021</u>	<u>2020</u>	<u>2019</u>
Debt Limit Information			
Debt limit	6,200,268	5,547,903	5,953,961
Actual debt	1,624,470	1,861,537	2,080,294
Debt servicing limit	1,033,378	924,651	992,327
Actual servicing	1,041,175	249,695	252,535
Education Taxes	470,662	503,705	525,057



# Property Tax Rates Profile

Created on 5/3/2024 12:53:35PM

# Town of Elk Point

Municipal Code: 0101

### Property Tax Rates (expressed in mills)

2022	<u>Residential/</u> <u>Farmland</u>	<u>Non-Residential</u>
Municipal Tax Rate	9.7227	21.6268
Education - Alberta School Foundation Fund Tax Rate	2.4144	3.6593
Allowance For Non-Collection of Requisitioned Taxes	0	0
Seniors Lodge Accommodation Tax Rate	0.4068	0.4068

2021	<u>Residential/</u> <u>Farmland</u>	<u>Non-Residential</u>
Municipal Tax Rate	8.5880	22.4930
Education - Alberta School Foundation Fund Tax Rate	3.0480	4.5860
Allowance For Non-Collection of Requisitioned Taxes	0	0
Seniors Lodge Accommodation Tax Rate	0.4120	0.4120

2020	<u>Residential/</u> <u>Farmland</u>	Non-Residential
Municipal Tax Rate	7.4720	19.0250
Education - Alberta School Foundation Fund Tax Rate	2.8360	4.4320
Allowance For Non-Collection of Requisitioned Taxes	0	0
Seniors Lodge Accommodation Tax Rate	0.2380	0.2380

# Assessment Profile

1berta

Government

Created on 5/3/2024 12:55:01PM

Town of Elk Point			Municipal Code: 0101
	<u>2024</u>	<u>2023</u>	<u>2022</u>
Equalized Assessment			
Residential	\$105,289,424	\$101,726,684	\$99,267,421
Farmland	89,480	89,480	89,480
Non-residential	39,079,808	40,315,900	39,653,516
Non-residential linear	3,396,240	3,248,250	3,176,820
Non-residential railway	0	0	0
Non-res. co-generating M&E	0	0	0
Machinery and equipment	98,170	92,140	89,930
Total =	\$147,953,122	\$145,472,454	\$142,277,167
Equalized municipal tax rates*	0	0	0.0121
* The formula is to divide prior year's Municipal	Property Taxes by current y	year's Total Equalized Ass	sessment
Assessment Statistics			
Total assessment services cost	\$0	\$0	\$0
Number of Asst. Complaints Heard by Assessment Review Board	0	0	0

Gover	erta I		and History Profil 5/3/2024 12:47:18PM	e	
Town o	of Fairvi	ew			Municipal Code: 07
Location I	Descriptio	N View Location	n <u>Map</u> (url to the pdf loca	ation map)	
Twp	Rge	Mer		Longitude	Latitude
82	3	W6		118°23'	56°4'
Incorpora	tion Histor	-		f Approvation RDE(a)	
Incorpora Municipal	tion Histor	<b>y</b> Document Search (url	view No. 136 to search results page o		
Incorpora <u>Municipal</u> <u>Status</u> :	tion Histor Boundary Tow	y <u>Document Search</u> (url	to search results page o	Effective Date:	April 25, 1949
Incorpora <u>Municipal</u> <u>Status</u> : <u>Authority</u>	tion Histor Boundary Tow	y <u>Document Search</u> (url n lamation Order in Cou	to search results page o		April 25, 1949 April 25, 1949
Incorpora <u>Municipal</u> <u>Status</u> : <u>Authority</u> <u>Gazette</u> :	tion Histor Boundary Tow : Proo May	y <u>Document Search</u> (url	to search results page o	Effective Date:	•
Incorpora <u>Municipal</u> <u>Status</u> : <u>Authority</u> <u>Gazette</u> :	tion Histor Boundary Tow : Proo May	<b>y</b> <u>Document Search</u> (url n lamation Order in Cou 14, 1949 p. 505 ned as the Town of Fa	to search results page o	Effective Date:	•
Incorpora <u>Municipal</u> <u>Status</u> : <u>Authority</u> <u>Gazette</u> : <u>Comment</u>	tion Histor Boundary Tow r: Prod May ts: Forr Villa	<b>y</b> <u>Document Search</u> (url n lamation Order in Cou 14, 1949 p. 505 ned as the Town of Fa	to search results page o	Effective Date: Authority Date:	April 25, 1949
Incorpora <u>Municipal</u> <u>Status</u> : <u>Authority</u> <u>Gazette</u> : <u>Comment</u> <u>Status</u> :	tion Histor Boundary Tow : Proo May ts: Forr ts: Forr Villa	<b>y</b> <u>Document Search</u> (url n lamation Order in Cou 14, 1949 p. 505 ned as the Town of Fa	to search results page o	Effective Date: Authority Date: Effective Date:	April 25, 1949 March 28, 1929

The Municipal Profiles are a compilation of statistical, financial, and other information about municipalities in the Province of Alberta. The information is based on reports submitted and data made available to Alberta Municipal Affairs as of today. The Ministry is not responsible for the accuracy of the information. Users are encouraged to verify the accuracy of the information contained in the Municipal Profiles before relving on it



## **Contacts Profile**

Created on 5/3/2024 12:49:13PM

Town of Fairview

Municipal Code: 0106

Fairview, AB T0H 1L0 Phone: 780-835-5461

Fax: 780-835-3576

PO Box 730

Web Site: www.fairview.ca

Email: reception@fairview.ca

Hours of Operation: 8:30am-4:30pm Mon-Fri

#### Mayor

Gordon MacLeod Email: mayor@fairview.ca

#### Councillors

John Paul Buck Stan Golob Jo Anne Fleming Christopher Laue Amanda Leigh Golob Tim Schindel

#### **Chief Administrative Officer**

Daryl Greenhill Email: cao@fairview.ca

#### MLA & Constituency

Honourable Todd Loewen, Central Peace-Notley



# Statistics Profile

Created on 5/3/2024 12:50:56PM

### Town of Fairview

Municipal Code:0106

### Membership in regional services commissions

North Peace Regional Landfill Commission

	<u>2021</u>	<u>2020</u>	<u>2019</u>	<u>2018</u>	<u>2017</u>
Population			2,998	2,998	2,998
Total Full-Time Municipal Positions	26	23	23	23	23
Total Area of Municipality (Hectares)	1,141.0	1,141.0	1,141.0	1,068.0	1,068.0
Number of Hamlets (Specialized Municipalities & Municipal Districts Only)					
Length of all Open Roads Maintained (Kilometers)	50.00	50.00	50.00	50.00	50.00
Water Mains Length (Kilometers)	45.00	45.00	45.00	45.00	48.00
Wastewater Mains Length (Kilometers)	40.60	40.60	40.60	40.60	40.60
Storm Drainage Mains Length (Kilometers)	13.20	13.20	13.20	13.20	13.20
Number of Residences (Summer Villages Only)					
Number of Dwelling Units	1,470	1,470	1,470	1,470	1,470

renta 1

Created on 5/3/2024 12:52:21PM

### Town of Fairview

**Accumulated Surplus** 

2021 2020 <u>2019</u> Assets \$6,986,422 \$6,226,725 \$4,313,917 Cash and Temporary Investments Taxes & Grants in Place of Taxes Receivable 173,166 Current 175,140 162,671 Arrears 175,031 119,004 117,631 0 0 Allowance 0 0 **Receivable From Other Governments** 96,713 105.617 Loans Receivable Trade and Other Receivables 1,127,133 1,170,092 1,471,415 **Debt Charges Recoverable** 100.647 114,847 128,399 Inventories Held for Resale Land 243,572 204,650 204,650 Other 0 0 0 0 Long Term Investments 0 0 Other Current Assets 0 0 Other Long Term Assets **Total Financial Assets** \$8,902,684 \$8,116,075 \$6,398,683 Liabilities \$0 \$0 \$0 **Temporary Loans Payable** Payable to Other Governments 0 0 1,093,517 517,677 487,367 Accounts Payable & Accrued Liabilities **Deposit Liabilities** 283,852 17,964 50,609 **Deferred Revenue** 373,743 824,019 82,011 Long Term Debt 1,700,356 1,936,060 1,471,240 Other Current Liabilities 0 0 0 Other Long Term Liabilities 0 **Total Liabilities** \$3,222,352 \$2,556,047 \$3,060,016 \$5,680,332 \$5,056,059 \$3,842,636 Net Financial Assets (Net Debt) **Non-Financial Assets Tangible Capital Assets** \$37,642,843 \$37,001,103 \$38,205,925 Inventory for Consumption 0 0 27,056 138,995 Prepaid Expenses 15,436 **Total Non-Financial Assets** \$37,669,899 \$37,140,098 \$38,221,361

The Municipal Profiles are a compilation of statistical, financial, and other information about municipalities in the Province of Alberta . The information is based on reports submitted and data made available to Alberta Municipal Affairs as of today. The Ministry is not responsible for the accuracy of the information. Users are encouraged to verify the accuracy of the information contained in the Municipal Profiles before relvina on it

\$43,350,231

\$42,196,157

Municipal Code: 0106

0

0

0

0

0

0

0

0

0

0

0

\$42,063,997



Created on 5/3/2024 12:52:21PM

Town of Fairview		Ν	lunicipal Code: 0106
	<u>2021</u>	<u>2020</u>	<u>2019</u>
Accumulated Surplus			
Unrestricted Surplus	605,120	605,120	605,120
Restricted Surplus	6,472,859	6,175,442	5,060,613
Equity in Tangible Capital Assets	36,272,252	35,415,595	36,398,264

	<u>2021</u>	<u>2020</u>	<u>2019</u>
Debt Limit Information			
Debt limit	10,839,869	11,631,263	10,981,851
Actual debt	1,471,240	1,700,356	1,936,060
Debt servicing limit	1,806,645	1,938,544	1,830,309
Actual servicing	302,143	302,143	320,334
Education Taxes	832,287	856,969	859,668



# Property Tax Rates Profile

Created on 5/3/2024 12:53:35PM

# Town of Fairview

Municipal Code: 0106

### Property Tax Rates (expressed in mills)

2022	<u>Residential/</u> <u>Farmland</u>	<u>Non-Residential</u>
Municipal Tax Rate	9.7500	14.4500
Education - Alberta School Foundation Fund Tax Rate	2.7661	3.5519
Allowance For Non-Collection of Requisitioned Taxes	0	0
Seniors Lodge Accommodation Tax Rate	0.5151	0.5151

2021	<u>Residential/</u> <u>Farmland</u>	<u>Non-Residential</u>
Municipal Tax Rate	9.7500	14.4500
Education - Alberta School Foundation Fund Tax Rate	2.6265	3.9935
Allowance For Non-Collection of Requisitioned Taxes	0	0
Seniors Lodge Accommodation Tax Rate	0.4965	0.4965

2020	<u>Residential/</u> <u>Farmland</u>	Non-Residential
Municipal Tax Rate	9.7500	14.4500
Education - Alberta School Foundation Fund Tax Rate	2.5852	3.7708
Allowance For Non-Collection of Requisitioned Taxes	0	0
Seniors Lodge Accommodation Tax Rate	0.4535	0.4535

1berta Government

### Assessment Profile

Created on 5/3/2024 12:55:01PM

Town of Fairview		1	Municipal Code: 0106
	<u>2024</u>	<u>2023</u>	<u>2022</u>
Equalized Assessment			
Residential	\$223,294,532	\$220,328,743	\$225,339,255
Farmland	138,660	138,660	138,660
Non-residential	59,454,877	58,621,710	54,161,599
Non-residential linear	7,201,720	6,618,470	6,458,630
Non-residential railway	0	0	0
Non-res. co-generating M&E	0	0	0
Machinery and equipment	0	0	0
Total =	\$290,089,789	\$285,707,583	\$286,098,144
Equalized municipal tax rates*	0	0	0.0111
* The formula is to divide prior year's Municipal	Property Taxes by current y	vear's Total Equalized Ass	essment
Assessment Statistics			
Total assessment services cost	\$0	\$0	\$0
Number of Asst. Complaints Heard by Assessment Review Board	0	0	0

Govern	Location and Histor Created on 5/3/2024 12	•	
Town of	Falher		Municipal Code: 0
Location De	scription <u>View Location Map</u> (url to	the pdf location map)	
<b>Twp</b> 78	Rge Mer 21 W5	Longitude 117°12'	Latitude 55°44'
Rural neigh	bour: Municipal District of Smoky River No.	130	
Incorporatio	-		
Municipal Bo	oundary Document Search (url to search re	sults page of Annexation PDF's)	
<u>Status</u> :	Town	Effective Date:	January 01, 195
Authority:	Order In Council 1674/54	Authority Date:	December 10, 195
<u>Gazette</u> :	Dec 31, 1954, p. 2115		
<u>Comments</u> :	Formed as the Town of Falher.		
Status:	Village	Effective Date:	March 13, 192
Authority:	Ministerial Order	Authority Date:	March 13, 192
<u>Gazette</u> :	Mar 30, 1929, p. 230		
<u>Comments</u> :	Erected as the Village of Falher.		
Status:	Dissolved	Effective Date:	August 09, 192
Authority:	Ministerial Order	Authority Date:	August 09, 192
Gazette:	Aug 16, 1926		
<u>Comments</u> :	Dissolved the Village of Falher. This a	rea was added to Improvement Dist	rict No. 796.
Status:	Village	Effective Date:	September 05, 192
Authority:	Ministerial Order	Authority Date:	September 05, 192
<u>Gazette</u> :	Sep 15, 1923		
Comments:	Erected as the Village of Falher.		

The Municipal Profiles are a compilation of statistical, financial, and other information about municipalities in the Province of Alberta. The information is based on reports submitted and data made available to Alberta Municipal Affairs as of today. The Ministry is not responsible for the accuracy of the information. Users are encouraged to verify the accuracy of the information contained in the Municipal Profiles before relving on it



### **Contacts Profile**

Created on 5/3/2024 12:49:14PM

## Town of Falher

# Web Site: www.falher.ca

### Email: admin@falher.ca

Hours of Operation: 8:30am-4:30pm Mon-Fri

#### Mayor

Donna Buchinski Email: admin@falher.ca

#### Councillors

Lindsay Brown Roger Remillard Robert Lauze

Gaetane Pizycki

#### **Chief Administrative Officer**

James Bell Email: cao@falher.ca

#### MLA & Constituency

Honourable Todd Loewen, Central Peace-Notley

The Municipal Profiles are a compilation of statistical, financial, and other information about municipalities in the Province of Alberta. The information is based on reports submitted and data made available to Alberta Municipal Affairs as of today. The Ministry is not responsible for the accuracy of the information. Users are encouraged to verify the accuracy of the information contained in the Municipal Profiles before relying on it

Municipal Code: 0108

PO Box 155 Falher, AB T0H 1M0 Phone: 780-837-2247 Fax: 780-837-2647



### Statistics Profile Created on 5/3/2024 12:50:56PM

Town of Falher

Municipal Code:0108

#### Membership in regional services commissions

Smoky River Regional Waste Management Commission Smoky River Regional Water Management Commission

	<u>2021</u>	<u>2020</u>	<u>2019</u>	<u>2018</u>	<u>2017</u>
Population			1,047	1,047	1,047
Total Full-Time Municipal Positions	8	8	8	9	9
Total Area of Municipality (Hectares)	279.0	279.0	279.0	266.0	266.0
Number of Hamlets (Specialized Municipalities & Municipal Districts Only)					
Length of all Open Roads Maintained (Kilometers)	22.30	22.30	22.30	22.30	22.30
Water Mains Length (Kilometers)	15.40	15.40	15.40	15.00	15.40
Wastewater Mains Length (Kilometers)	12.60	12.60	12.60	12.60	12.00
Storm Drainage Mains Length (Kilometers)	4.10	4.10	4.10	4.10	4.00
Number of Residences (Summer Villages Only)					
Number of Dwelling Units	471	471	471	471	471

berta Government

Created on 5/3/2024 12:52:21PM

# Town of Falher

Assets	<u>2021</u>	<u>2020</u>	<u>2019</u>
Cash and Temporary Investments	\$2,446,746	\$2,587,368	\$2,334,970
Taxes & Grants in Place of Taxes Receivable	ψ2,140,740	φ2,007,000	ψ2,004,070
Current	33,786	30,016	37,032
Arrears	264,949	237,279	221,745
Allowance	(50,000)	(50,000)	(50,000)
Receivable From Other Governments	466,038	21,934	21,904
Loans Receivable	14,000	0	0
Trade and Other Receivables	228,965	206,228	216,199
Debt Charges Recoverable	0	0	0
Inventories Held for Resale			
Land	252,646	252,646	252,646
Other	0	0	0
Long Term Investments	828,806	819,783	795,354
Other Current Assets	0	0	0
Other Long Term Assets	0	0	0
Total Financial Assets	\$4,485,936	\$4,105,254	\$3,829,850
Liabilities —			
Temporary Loans Payable	\$0	\$0	\$0
Payable to Other Governments	0	0	0
Accounts Payable & Accrued Liabilities	201,654	278,064	228,873
Deposit Liabilities	74,175	70,005	70,406
Deferred Revenue	775,639	194,230	70,003
Long Term Debt	138,956	190,451	240,322
Other Current Liabilities	0	0	0
Other Long Term Liabilities	0	0	0
Total Liabilities	\$1,190,424	\$732,750	\$609,604
Net Financial Assets (Net Debt)	\$3,295,512	\$3,372,504	\$3,220,246
Non-Financial Assets			
Tangible Capital Assets	\$11,507,842	\$11,775,592	\$11,586,194
Inventory for Consumption	2,588	3,775	4,006
Prepaid Expenses	3,700	0	87
Total Non-Financial Assets	\$11,514,130	\$11,779,367	\$11,590,287
Accumulated Surplus	\$14,809,642	<u>\$15,151,871</u>	\$14,810,533

The Municipal Profiles are a compilation of statistical, financial, and other information about municipalities in the Province of Alberta. The information is based on reports submitted and data made available to Alberta Municipal Affairs as of today. The Ministry is not responsible for the accuracy of the information. Users are encouraged to verify the accuracy of the information contained in the Municipal Profiles before reliving on it

Municipal Code: 0108



Created on 5/3/2024 12:52:21PM

Town of Falher	Municipal Code: 0108		
Accumulated Surplus	<u>2021</u>	<u>2020</u>	<u>2019</u>
Unrestricted Surplus	172,474	214,443	214,443
Restricted Surplus	3,268,282	3,352,287	3,250,218
Equity in Tangible Capital Assets	11,368,886	11,585,141	11,345,872

	<u>2021</u>	<u>2020</u>	<u>2019</u>
Debt Limit Information			
Debt limit	4,193,024	4,676,732	4,749,351
Actual debt	138,956	190,451	240,322
Debt servicing limit	698,837	779,455	791,559
Actual servicing	38,404	59,105	59,105
Education Taxes	261,023	265,313	259,441



# Property Tax Rates Profile

Created on 5/3/2024 12:53:36PM

# Town of Falher

Municipal Code: 0108

### Property Tax Rates (expressed in mills)

2022	<u>Residential/</u> <u>Farmland</u>	<u>Non-Residential</u>
Municipal Tax Rate	13.5990	17.5010
Education - Alberta School Foundation Fund Tax Rate	2.7290	3.8630
Allowance For Non-Collection of Requisitioned Taxes	0	0
Seniors Lodge Accommodation Tax Rate	0.3150	0.3150

2021	<u>Residential/</u> <u>Farmland</u>	<u>Non-Residential</u>
Municipal Tax Rate	13.1220	16.8870
Education - Alberta School Foundation Fund Tax Rate	2.6000	4.1130
Allowance For Non-Collection of Requisitioned Taxes	0	0
Seniors Lodge Accommodation Tax Rate	0.3130	0.3130

2020	<u>Residential/</u> <u>Farmland</u>	Non-Residential
Municipal Tax Rate	13.0830	16.8370
Education - Alberta School Foundation Fund Tax Rate	2.4770	3.9890
Allowance For Non-Collection of Requisitioned Taxes	0	0
Seniors Lodge Accommodation Tax Rate	0.3170	0.3170

1berta Government

### Assessment Profile

Created on 5/3/2024 12:55:01PM

Town of Falher		Ν	/unicipal Code: 0108
	<u>2024</u>	<u>2023</u>	<u>2022</u>
Equalized Assessment			
Residential	\$56,646,860	\$57,826,777	\$57,603,009
Farmland	15,010	15,010	15,670
Non-residential	24,278,638	25,804,591	27,305,156
Non-residential linear	2,527,160	2,349,820	2,281,030
Non-residential railway	0	0	0
Non-res. co-generating M&E	0	0	0
Machinery and equipment	276,040	491,750	487,210
Total	\$83,743,708	\$86,487,948	\$87,692,075
Equalized municipal tax rates*	0	0	0.0145
* The formula is to divide prior year's Municipal F	Property Taxes by current y	ear's Total Equalized Asse	essment
Assessment Statistics			
Total assessment services cost	\$0	\$0	\$0
Number of Asst. Complaints Heard by Assessment Review Board	0	0	0

Governm	Created on 5/3/2024 12:47:18		
Town of	Fort Macleod		Municipal Code: 01
Location Des	cription <u>View Location Map</u> (url to the pd	f location map)	
	a <b>e Mer</b> 26 W4	Longitude 113°25'	Latitude 49°43'
Rural neighb	our: Municipal District of Willow Creek No. 26		
Incorporation Municipal Bo	n History undary Document Search (url to search results pa	ge of Annexation PDF's)	
<u>Status</u> : <u>Authority</u> : <u>Gazette</u> : <u>Comments</u> :	Town Ministerial Order Mar 15, 1952, p. 401 Name changed to the Town of Fort Macleod.	<u>Effective Date</u> : <u>Authority Date</u> :	April 01, 1952 February 29, 1952
<u>Status</u> : <u>Authority</u> : <u>Gazette</u> : <u>Comments</u> :	Town Town Act, Section 07, Chaper 02 Apr 15, 1912, p. 216 Erected as the Town of Macleod.	Effective Date: Authority Date:	March 29, 1912 March 29, 1912
<u>Status</u> : <u>Authority</u> : <u>Gazette</u> : Comments:	Town Statutes of Alberta, Chapter No. 56, p. 461 No Gazette Amended Ordinance #29 of the North-West Te Macleod, and to Amend Chapter 56 of the Acts	•	February 16, 1912 February 16, 1912 e the Town of
<u>Status</u> : <u>Authority</u> : <u>Gazette</u> : <u>Comments</u> :	Town North-West Territories Ordinance #29, 1892 No Gazette Erected as a Town Municipality under the name Macleod."	Effective Date: <u>Authority Date</u> : e of the "Municipality of the T	December 31, 1892 December 31, 1892 Town of

The Municipal Profiles are a compilation of statistical, financial, and other information about municipalities in the Province of Alberta. The information is based on reports submitted and data made available to Alberta Municipal Affairs as of today. The Ministry is not responsible for the accuracy of the information. Users are encouraged to verify the accuracy of the information contained in the Municipal Profiles before relving on it



### **Contacts Profile**

Created on 5/3/2024 12:49:14PM

### Town of Fort Macleod

Web Site: www.fortmacleod.com

Email: admin@fortmacleod.com

#### Hours of Operation:

8:30am-4:30pm Mon-Fri (Close at 1:30pm Fridays from Jun-Aug)

#### Mavor

Brent Feyter Email: brent.feyter@fortmacleod.com

#### Councillors

Christina Fox Aaron Poytress Mackenzie Hengerer Vacant

Jim Monteith Gordon Wolstenholme

#### **Chief Administrative Officer**

Anthony Burdett Email: cao@fortmacleod.com

#### **MLA & Constituency**

Chelsae Petrovic, Livingstone-Macleod

The Municipal Profiles are a compilation of statistical, financial, and other information about municipalities in the Province of Alberta . The information is based on reports submitted and data made available to Alberta Municipal Affairs as of today. The Ministry is not responsible for the accuracy of the information. Users are encouraged to verify the accuracy of the information contained in the Municipal Profiles before relvina on it 1

Municipal Code: 0115

PO Box 1420 Fort Macleod, AB T0L 0Z0 Phone: 403-553-4425 Fax: 403-553-2426



Statistics Profile Created on 5/3/2024 12:50:57PM

Town of Fort Macleod

Municipal Code:0115

#### Membership in regional services commissions

Oldman River Regional Services Commission

Willow Creek Regional Waste Management Services Commission

	<u>2021</u>	<u>2020</u>	<u>2019</u>	<u>2018</u>	<u>2017</u>
Population			2,967	2,967	2,967
Total Full-Time Municipal Positions	30	30	30	30	30
Total Area of Municipality (Hectares)	2,377.0	2,377.0	2,377.0	2,331.0	2,331.0
Number of Hamlets (Specialized Municipalities & Municipal Districts Only)					
Length of all Open Roads Maintained (Kilometers)	48.56	47.51	47.51	47.51	47.51
Water Mains Length (Kilometers)	52.01	51.57	51.57	51.57	51.57
Wastewater Mains Length (Kilometers)	41.56	41.36	41.36	41.36	41.36
Storm Drainage Mains Length (Kilometers)	11.98	11.98	11.98	11.98	11.98
Number of Residences (Summer Villages Only)					
Number of Dwelling Units	1,411	1,411	1,414	1,411	1,406



Created on 5/3/2024 12:52:21PM

### Town of Fort Macleod

Municipal Code: 0115

Assets	<u>2021</u>	<u>2020</u>	<u>2019</u>
Cash and Temporary Investments	\$545,871	\$7,426,293	\$1,795,591
Taxes & Grants in Place of Taxes Receivable	φ <del>0</del> +0,07 1	ΨΓ,420,200	ψ1,700,001
Current	233,631	297,619	215,106
Arrears	100,490	63,508	69,491
Allowance	00,400	0	00,401
Receivable From Other Governments	556,903	237,421	828,322
Loans Receivable	0	0	125,000
Trade and Other Receivables	85,411	210,605	561,966
Debt Charges Recoverable	0	0	0
Inventories Held for Resale	-	-	-
Land	747,852	655,110	653,919
Other	0	0	0
Long Term Investments	11,212,096	7,906,057	13,800,158
Other Current Assets	0	0	0
Other Long Term Assets	0	0	0
Total Financial Assets	\$13,482,254	\$16,796,613	\$18,049,553
Liabilities			
Temporary Loans Payable	\$0	\$0	\$0
Payable to Other Governments	45,448	23,310	198,615
Accounts Payable & Accrued Liabilities	749,760	1,097,731	755,563
Deposit Liabilities	309,896	312,160	256,068
Deferred Revenue	724,803	589,868	1,362,034
Long Term Debt	6,795,124	4,317,740	4,687,892
Other Current Liabilities	0	0	0
Other Long Term Liabilities	0	0	0
Total Liabilities	\$8,625,031	\$6,340,809	\$7,260,172
Net Financial Assets (Net Debt)	\$4,857,223	\$10,455,804	\$10,789,381
Non-Financial Assets			
Tangible Capital Assets	\$53,521,310	\$47,473,086	\$44,957,551
Inventory for Consumption	298,728	292,585	288,931
Prepaid Expenses	0	0	10,816
Total Non-Financial Assets	\$53,820,038	\$47,765,671	\$45,257,298
Accumulated Surplus	\$58,677,261	\$58,221,475	\$56,046,679



Created on 5/3/2024 12:52:21PM

Town of Fort Macleod		М	unicipal Code: 0115
Accumulated Surplus	<u>2021</u>	<u>2020</u>	<u>2019</u>
Unrestricted Surplus	1,936,509	1,935,334	1,920,032
Restricted Surplus	8,974,101	11,979,197	12,597,804
Equity in Tangible Capital Assets	47,766,651	44,306,944	41,528,843

	<u>2021</u>	<u>2020</u>	<u>2019</u>
Debt Limit Information			
Debt limit	11,502,821	11,529,941	16,744,451
Actual debt	6,795,124	4,317,740	4,687,892
Debt servicing limit	1,917,137	1,921,657	2,790,742
Actual servicing	763,641	511,191	511,191
Education Taxes	1,076,090	1,023,458	1,005,654



# Property Tax Rates Profile

Created on 5/3/2024 12:53:36PM

# Town of Fort Macleod

Municipal Code: 0115

### Property Tax Rates (expressed in mills)

2022	<u>Residential/</u> <u>Farmland</u>	<u>Non-Residential</u>
Municipal Tax Rate	6.3835	12.5122
Education - Alberta School Foundation Fund Tax Rate	2.5248	3.7974
Allowance For Non-Collection of Requisitioned Taxes	0	0
Seniors Lodge Accommodation Tax Rate	0.2585	0.2585

2021	<u>Residential/</u> <u>Farmland</u>	<u>Non-Residential</u>
Municipal Tax Rate	6.2278	12.2070
Education - Alberta School Foundation Fund Tax Rate	2.5731	3.7208
Allowance For Non-Collection of Requisitioned Taxes	0	0
Seniors Lodge Accommodation Tax Rate	0.2734	0.2734

2020	<u>Residential/</u> <u>Farmland</u>	Non-Residential
Municipal Tax Rate	6.2278	12.2070
Education - Alberta School Foundation Fund Tax Rate	2.4279	3.3039
Allowance For Non-Collection of Requisitioned Taxes	0	0
Seniors Lodge Accommodation Tax Rate	0.2703	0.2703

### **Assessment Profile**

1berta

Government

Created on 5/3/2024 12:55:01PM

Town of Fort Macleod			Municipal Code: 0115
	<u>2024</u>	<u>2023</u>	<u>2022</u>
Equalized Assessment			
Residential	\$339,266,531	\$295,275,224	\$270,399,151
Farmland	274,010	274,140	180,190
Non-residential	124,566,433	99,371,698	94,026,298
Non-residential linear	15,450,540	14,599,920	13,476,040
Non-residential railway	0	0	0
Non-res. co-generating M&E	0	0	0
Machinery and equipment	1,955,020	1,911,520	1,890,510
Total =	\$481,512,534	\$411,432,502	\$379,972,189
Equalized municipal tax rates*	0	0	0.0079
* The formula is to divide prior year's Municipal		-	
Assessment Statistics			
Total assessment services cost	\$0	\$0	\$0
Number of Asst. Complaints Heard by Assessment Review Board	0	0	0

Abe Govern	iment		Location and History Profile Created on 5/3/2024 12:47:18PM	<b>)</b>	
Town of	f Fox C	creek			Municipal Code: 01
_ocation D	escriptior	ı	View Location Map (url to the pdf location	ion map)	
Twp	Rge	Mer		Longitude	Latitude
62	19	W5		116°48'	54°24'
ncorporati	on Histor	y	District of Greenview No. 16		
ncorporati Municipal E	on Histor Boundary	<b>y</b> Docume	District of Greenview No. 16 nt Search (url to search results page of )		
Incorporati <u>Municipal E</u> <u>Status</u> :	on Histor Boundary Tow	y Documer	nt Search (url to search results page of <i>,</i>	Effective Date:	September 01, 1983
Incorporati <u>Municipal E</u> <u>Status</u> : <u>Authority</u> :	on Histor Boundary I Tow Orde	<b>y</b> Documer n er in Cou	nt Search (url to search results page of a		September 01, 1983 January 12, 1983
Incorporati <u>Municipal E</u> <u>Status</u> : <u>Authority</u> : <u>Gazette</u> :	on Histor Boundary Tow Orde Mar	<b>y</b> Documer n er in Cou 15, 1983	nt <u>Search</u> (url to search results page of a uncil 40/83 3, p. 640	Effective Date:	•
Incorporati <u>Municipal E</u> <u>Status</u> : <u>Authority</u> : <u>Gazette</u> :	on Histor Boundary Tow Orde Mar	<b>y</b> Documer n er in Cou 15, 1983	nt Search (url to search results page of a	Effective Date:	•
Incorporati <u>Municipal E</u> <u>Status</u> : <u>Authority</u> :	on Histor Boundary Tow Orde Mar	<b>y</b> Documen n er in Cou 15, 1983 ned as th	nt <u>Search</u> (url to search results page of a uncil 40/83 3, p. 640	Effective Date:	•
Incorporati <u>Municipal E</u> <u>Status</u> : <u>Authority</u> : <u>Gazette</u> : <u>Comments</u>	on Histor Boundary I Town Orde Mar g: Forr	<b>y</b> Documen n er in Cou 15, 1983 ned as th	nt <u>Search</u> (url to search results page of a uncil 40/83 3, p. 640	Effective Date: Authority Date:	January 12, 1983
Incorporati <u>Municipal E</u> <u>Status</u> : <u>Authority</u> : <u>Gazette</u> : <u>Comments</u> <u>Status</u> :	on Histor Boundary Tow Orde Mar :: Forr :: Forr Tow Orde Jul 3	y Documen n er in Cou 15, 1983 ned as th n er in Cou 31, 1967	nt Search (url to search results page of a uncil 40/83 3, p. 640 ne Town of Fox Creek.	Effective Date: Authority Date: Effective Date:	January 12, 1983 July 19, 1967

The Municipal Profiles are a compilation of statistical, financial, and other information about municipalities in the Province of Alberta. The information is based on reports submitted and data made available to Alberta Municipal Affairs as of today. The Ministry is not responsible for the accuracy of the information. Users are encouraged to verify the accuracy of the information contained in the Municipal Profiles before relving on it



### **Contacts Profile**

Created on 5/3/2024 12:49:14PM

Town of Fox Creek

### Web Site: www.foxcreek.ca

Email: communications@foxcreek.ca

#### Hours of Operation:

8:00am-4:30pm Mon-Fri; 8:00am-1:00pm Fri

#### Mayor

Sheila Gilmour Email: sheila@foxcreek.ca

#### Councillors

Meesha Bainton Jim Hailes Brenda Burridge Kerri Hudson Eric Scott Doran Kimberly Ann Norman

#### **Chief Administrative Officer**

Kristen Milne Email: kristen@foxcreek.ca

#### MLA & Constituency

Honourable Todd Loewen, Central Peace-Notley

The Municipal Profiles are a compilation of statistical, financial, and other information about municipalities in the Province of Alberta. The information is based on reports submitted and data made available to Alberta Municipal Affairs as of today. The Ministry is not responsible for the accuracy of the information. Users are encouraged to verify the accuracy of the information contained in the Municipal Profiles before relying on it

Municipal Code: 0119

PO Box 149 Fox Creek, AB T0H 1P0 **Phone:** 780-622-3896 **Fax:** 780-622-4247



### **Statistics Profile** Created on 5/3/2024 12:50:57PM

## Town of Fox Creek

Municipal Code:0119

### Membership in regional services commissions

Greenview Regional Waste Management Commission

	<u>2020</u>	<u>2019</u>	<u>2018</u>	<u>2017</u>	<u>2016</u>
Population		2,589	1,971	1,971	2,112
Total Full-Time Municipal Positions	47	51	44	30	30
Total Area of Municipality (Hectares)	1,288.0	1,288.0	856.0	856.0	856.0
Number of Hamlets (Specialized Municipalities & Municipal Districts Only)					
Length of all Open Roads Maintained (Kilometers)	37.00	37.00	37.00	37.00	37.00
Water Mains Length (Kilometers)	40.00	40.00	40.00	40.00	42.00
Wastewater Mains Length (Kilometers)	33.00	33.00	33.00	33.00	18.00
Storm Drainage Mains Length (Kilometers)	9.90	9.90	9.90	9.90	15.00
Number of Residences (Summer Villages Only)					
Number of Dwelling Units	868	871	871	872	870



Created on 5/3/2024 12:52:22PM

### Town of Fox Creek

2020 <u>2019</u> <u>2018</u> Assets \$14,314,049 \$21,260,493 \$19,732,224 Cash and Temporary Investments Taxes & Grants in Place of Taxes Receivable Current 615,392 490.335 359,631 Arrears 795,343 565,048 432,799 (395.051)(288, 473)(120,000)Allowance **Receivable From Other Governments** 5,785,702 6,278,185 8,292,258 Loans Receivable 0 0 0 Trade and Other Receivables 713,642 598,496 1,243,440 **Debt Charges Recoverable** 0 0 0 Inventories Held for Resale Land 2,927,043 2,549,121 1,095,833 Other 91,332 0 0 0 0 0 Long Term Investments 0 0 0 Other Current Assets 0 0 0 Other Long Term Assets **Total Financial Assets** \$31,702,564 \$29,924,936 \$25,709,342 Liabilities \$0 \$0 \$0 **Temporary Loans Payable** Payable to Other Governments 0 0 0 1,829,744 2,260,107 5,074,035 Accounts Payable & Accrued Liabilities **Deposit Liabilities** 533,906 543,718 514,730 **Deferred Revenue** 7,145,021 5,763,968 2,105,109 Long Term Debt 14,512,917 15,177,548 10,958,325 Other Current Liabilities 0 0 0 0 Other Long Term Liabilities 0 0 **Total Liabilities** \$24,021,588 \$23,745,341 \$18,652,199 \$7,680,976 \$6,179,595 \$7,057,143 Net Financial Assets (Net Debt) **Non-Financial Assets** \$86,211,884 \$86,176,663 \$83,623,474 **Tangible Capital Assets** Inventory for Consumption 0 0 0 19,796 3.098 Prepaid Expenses 69,376 **Total Non-Financial Assets** \$86,231,680 \$86,246,039 \$83,626,572 **Accumulated Surplus** \$93,912,656 \$92,425,634 \$90,683,715

The Municipal Profiles are a compilation of statistical, financial, and other information about municipalities in the Province of Alberta. The information is based on reports submitted and data made available to Alberta Municipal Affairs as of today. The Ministry is not responsible for the accuracy of the information. Users are encouraged to verify the accuracy of the information contained in the Municipal Profiles before relving on it

Municipal Code: 0119



Created on 5/3/2024 12:52:22PM

Town of Fox Creek		М	unicipal Code: 0119
	<u>2020</u>	<u>2019</u>	<u>2018</u>
Accumulated Surplus			
Unrestricted Surplus	10,826,170	10,590,510	8,965,948
Restricted Surplus	11,387,519	10,836,009	9,052,618
Equity in Tangible Capital Assets	71,698,967	70,999,115	72,665,149

	<u>2020</u>	<u>2019</u>	<u>2018</u>
Debt Limit Information			
Debt limit	15,570,113	17,495,811	17,615,666
Actual debt	14,512,917	15,177,548	10,958,325
Debt servicing limit	2,595,019	2,915,969	2,935,944
Actual servicing	1,123,686	1,123,686	149,024
Education Taxes	1,114,645	1,131,627	1,150,633



# Property Tax Rates Profile

Created on 5/3/2024 12:53:36PM

## Town of Fox Creek

Municipal Code: 0119

### Property Tax Rates (expressed in mills)

2022	<u>Residential/</u> <u>Farmland</u>	<u>Non-Residential</u>
Municipal Tax Rate	8.5830	14.7548
Education - Alberta School Foundation Fund Tax Rate	2.7443	4.3022
Allowance For Non-Collection of Requisitioned Taxes	0	0
Seniors Lodge Accommodation Tax Rate	0.3256	0.3256

2021	<u>Residential/</u> <u>Farmland</u>	<u>Non-Residential</u>
Municipal Tax Rate	7.5830	13.7548
Education - Alberta School Foundation Fund Tax Rate	2.6719	4.2326
Allowance For Non-Collection of Requisitioned Taxes	0	0
Seniors Lodge Accommodation Tax Rate	0.3277	0.3277

2020	<u>Residential/</u> <u>Farmland</u>	Non-Residential
Municipal Tax Rate	7.5830	13.7548
Education - Alberta School Foundation Fund Tax Rate	2.4146	3.4799
Allowance For Non-Collection of Requisitioned Taxes	0	0
Seniors Lodge Accommodation Tax Rate	0.3085	0.3085

### **Assessment Profile**

1berta

Government

Created on 5/3/2024 12:55:02PM

Town of Fox Creek			Municipal Code: 0119
	<u>2024</u>	<u>2023</u>	<u>2022</u>
Equalized Assessment			
Residential	\$197,161,512	\$191,497,508	\$201,133,950
Farmland	0	0	0
Non-residential	145,226,152	131,081,232	142,646,631
Non-residential linear	8,083,310	6,989,300	7,106,710
Non-residential railway	0	0	0
Non-res. co-generating M&E	0	0	0
Machinery and equipment	118,970	62,650	64,200
Total =	\$350,589,944	\$329,630,690	\$350,951,491
Equalized municipal tax rates*	0	0	0
* The formula is to divide prior year's Municipal	Property Taxes by current	year's Total Equalized As	sessment
Assessment Statistics			
Total assessment services cost	\$0	\$0	\$0
Number of Asst. Complaints Heard by Assessment Review Board	0	0	0

Gove	rnment		Location and History Profile Created on 5/3/2024 12:47:19PM	
Town o	of Gibbo	ons		Municipal Code: 01
Location	Descriptio	n	View Location Map (url to the pdf location map)	
Twp	Rge	Mer	Longitude	Latitude
56	23	W4	113°20'	53°50'
Incorpora	ghbour: St	ry		
Incorpora	tion Histo	ry	County nt Search (url to search results page of Annexation PDF's)	
Incorpora Municipal	tion Histo	ry Docume		April 01, 1977
Incorpora	tion Histo Boundary Tow <u>r</u> : Ord	r <b>y</b> Docume m er in Cou	nt Search (url to search results page of Annexation PDF's) Effective Date: uncil 333/77 Authority Date:	April 01, 1977 March 29, 1977
Incorpora <u>Municipal</u> <u>Status</u> : <u>Authority</u> <u>Gazette</u> :	tion Histo Boundary Tow <u>:</u> Ord Apr	ry Docume m er in Cou 30, 1977	nt Search (url to search results page of Annexation PDF's) Incil 333/77 T, p. 1071	•
Incorpora <u>Municipal</u> <u>Status</u> : <u>Authority</u> <u>Gazette</u> :	tion Histo Boundary Tow <u>:</u> Ord Apr	ry Docume m er in Cou 30, 1977	nt Search (url to search results page of Annexation PDF's) Effective Date: uncil 333/77 Authority Date:	•
Incorpora Municipal <u>Status</u> :	tion Histo Boundary Tow <u>:</u> Ord Apr	ry Docume n er in Cou 30, 1977 med as th	nt Search (url to search results page of Annexation PDF's) Incil 333/77 T, p. 1071	•
Incorpora <u>Municipal</u> <u>Status</u> : <u>Authority</u> <u>Gazette</u> : <u>Commen</u>	tion Histo Boundary Tow <u>c</u> : Ord Apr <u>ts</u> : Forn Villa	ry Docume n er in Cou 30, 1977 med as th	nt Search (url to search results page of Annexation PDF's) Incil 333/77 7, p. 1071 The Town of Gibbons. Effective Date: Authority Date: Effective Date:	March 29, 1977
Incorpora <u>Municipal</u> <u>Status</u> : <u>Authority</u> <u>Gazette</u> : <u>Commen</u> <u>Status</u> :	tion Histo Boundary Tow <u>c</u> : Ord Apr <u>ts</u> : Forn Villa <u>c</u> : Min	ry Docume on er in Cou 30, 1977 med as th	nt Search (url to search results page of Annexation PDF's) Incil 333/77 7, p. 1071 the Town of Gibbons. rder Figure Date: Authority Au	March 29, 1977 January 01, 1959

The Municipal Profiles are a compilation of statistical, financial, and other information about municipalities in the Province of Alberta. The information is based on reports submitted and data made available to Alberta Municipal Affairs as of today. The Ministry is not responsible for the accuracy of the information. Users are encouraged to verify the accuracy of the information contained in the Municipal Profiles before relving on it



## **Contacts Profile**

Created on 5/3/2024 12:49:15PM

## Town of Gibbons

### Web Site: www.gibbons.ca Email: gov@gibbons.ca

# Hours of Operation:

8:30am-4:30pm Mon-Fri

#### Mayor

Dan Deck Email: ddeck@gibbons.ca

#### Councillors

Loraine Berry Jaycinth Julian Millante Amber Harris Norman Sandahl Willis Kozak Dale Yushchyshyn

#### **Chief Administrative Officer**

Farrell O'Malley Email: fomalley@gibbons.ca

#### MLA & Constituency

Honourable Dale Nally, Morinville-St. Albert

The Municipal Profiles are a compilation of statistical, financial, and other information about municipalities in the Province of Alberta. The information is based on reports submitted and data made available to Alberta Municipal Affairs as of today. The Ministry is not responsible for the accuracy of the information. Users are encouraged to verify the accuracy of the information contained in the Municipal Profiles before relying on it

Municipal Code: 0124

PO Box 68 Gibbons, AB T0A 1N0 Phone: 780-923-3331 Fax: 780-923-3691



**Statistics Profile** 

Created on 5/3/2024 12:50:57PM

## Town of Gibbons

Municipal Code:0124

### Membership in regional services commissions

Alberta Capital Region Wastewater Commission

Capital Region Northeast Water Services Commission

Roseridge Waste Management Services Commission

	<u>2021</u>	<u>2020</u>	<u>2019</u>	<u>2018</u>	<u>2017</u>
Population			3,159	3,159	3,159
Total Full-Time Municipal Positions	25	25	20	20	20
Total Area of Municipality (Hectares)	959.0	959.0	959.0	939.7	750.7
Number of Hamlets (Specialized Municipalities & Municipal Districts Only)					
Length of all Open Roads Maintained (Kilometers)	28.29	28.29	28.29	28.29	27.31
Water Mains Length (Kilometers)	28.23	28.23	28.23	28.23	27.53
Wastewater Mains Length (Kilometers)	23.27	23.27	23.27	23.27	22.72
Storm Drainage Mains Length (Kilometers)	7.08	7.08	7.08	7.08	7.08
Number of Residences (Summer Villages Only)					
Number of Dwelling Units	1,247	1,244	1,244	1,238	1,238

berta Government

Created on 5/3/2024 12:52:22PM

### Town of Gibbons

Acceste	<u>2021</u>	<u>2020</u>	<u>2019</u>
Assets		<b>\$004.050</b>	¢4,000,050
Cash and Temporary Investments	\$269,355	\$884,053	\$1,286,658
Taxes & Grants in Place of Taxes Receivable	400 507	207 700	000 740
Current	166,587	227,708	230,748
Arrears	86,406	93,067	119,813
Allowance Receivable From Other Governments	(5,000)	(5,000)	(5,000)
	676,074	177,524	1,035,099
Loans Receivable	33,505	46,480	54,390
Trade and Other Receivables	385,729	303,832	327,921
Debt Charges Recoverable	0	0	0
Inventories Held for Resale	025 080	022 761	908,968
Land	925,980	923,761	
Other	0	0	0
Long Term Investments Other Current Assets	0	0 0	0
	-	-	0
Other Long Term Assets	0	0	0
Total Financial Assets	\$2,538,636	\$2,651,425	\$3,958,597
Temporary Loans Payable	\$975,828	\$585,091	\$0
Payable to Other Governments	0	0	0
Accounts Payable & Accrued Liabilities	853,468	311,499	425,645
Deposit Liabilities	44,167	35,697	46,818
Deferred Revenue	903,170	865,128	1,308,284
Long Term Debt	5,485,840	5,468,969	6,028,974
Other Current Liabilities	0	0	0
Other Long Term Liabilities	0	0	0
Total Liabilities	\$8,262,473	\$7,266,384	\$7,809,721
Net Financial Assets (Net Debt)	\$(5,723,837)	\$(4,614,959)	\$(3,851,124)
Non-Financial Assets			
Tangible Capital Assets	\$38,008,149	\$36,676,870	\$35,707,922
Inventory for Consumption	489,843	0	23,178
Prepaid Expenses	19,948	21,802	21,831
Total Non-Financial Assets	\$38,517,940	\$36,698,672	\$35,752,931
Accumulated Surplus	\$32,794,103	\$32,083,713	\$31,901,807

The Municipal Profiles are a compilation of statistical, financial, and other information about municipalities in the Province of Alberta. The information is based on reports submitted and data made available to Alberta Municipal Affairs as of today. The Ministry is not responsible for the accuracy of the information. Users are encouraged to verify the accuracy of the information contained in the Municipal Profiles before reliving on it

Municipal Code: 0124



Created on 5/3/2024 12:52:22PM

Town of Gibbons		Μι	unicipal Code: 0124
Accumulated Surplus	<u>2021</u>	<u>2020</u>	<u>2019</u>
Unrestricted Surplus	(325,621)	156,178	0
Restricted Surplus	0	0	1,195,145
Equity in Tangible Capital Assets	33,119,724	31,927,535	30,706,662

	<u>2021</u>	<u>2020</u>	<u>2019</u>
Debt Limit Information			
Debt limit	9,792,539	9,655,796	10,460,162
Actual debt	5,485,840	5,468,969	6,028,974
Debt servicing limit	1,632,090	1,609,299	1,743,360
Actual servicing	757,345	644,883	745,490
Education Taxes	1,014,379	989,267	1,012,199



# Property Tax Rates Profile

Created on 5/3/2024 12:53:36PM

## Town of Gibbons

Municipal Code: 0124

### Property Tax Rates (expressed in mills)

2022	<u>Residential/</u> <u>Farmland</u>	<u>Non-Residential</u>
Municipal Tax Rate	7.3163	13.5724
Education - Alberta School Foundation Fund Tax Rate	2.6089	3.8371
Allowance For Non-Collection of Requisitioned Taxes	0.3700	0.3700
Seniors Lodge Accommodation Tax Rate	0.0861	0.0861

2021	<u>Residential/</u> Farmland	<u>Non-Residential</u>
Municipal Tax Rate	6.9998	12.9850
Education - Alberta School Foundation Fund Tax Rate	2.6066	3.7970
Allowance For Non-Collection of Requisitioned Taxes	0.0370	0.0370
Seniors Lodge Accommodation Tax Rate	0.0996	0.0996

2020	<u>Residential/</u> <u>Farmland</u>	Non-Residential
Municipal Tax Rate	6.7854	12.5874
Education - Alberta School Foundation Fund Tax Rate	2.5255	3.3675
Allowance For Non-Collection of Requisitioned Taxes	0.0370	0.0370
Seniors Lodge Accommodation Tax Rate	0.0938	0.0938

1berta Government

### Assessment Profile

Created on 5/3/2024 12:55:02PM

Town of Gibbons			Municipal Code: 0124
	<u>2024</u>	<u>2023</u>	<u>2022</u>
Equalized Assessment			
Residential	\$351,705,951	\$342,586,445	\$341,321,920
Farmland	297,250	297,250	297,250
Non-residential	27,285,170	26,570,516	26,268,042
Non-residential linear	4,286,990	4,116,980	4,030,200
Non-residential railway	0	0	0
Non-res. co-generating M&E	0	0	0
Machinery and equipment	668,240	661,390	653,880
Total	\$384,243,601	\$374,232,581	\$372,571,292
Equalized municipal tax rates*	0	0	0.0076
* The formula is to divide prior year's Municipal		-	
		,,	
Assessment Statistics			
Total assessment services cost	\$0	\$0	\$0
Number of Asst. Complaints Heard by Assessment Review Board	0	0	0

Govern	nment		d History Profile 2024 12:47:19PM	
Town o	f Grim	shaw		Municipal Code: 01
Location D	escriptio	n <u>View Location Ma</u>	ap (url to the pdf location map)	
Twp	Rge	Mer	Longitude	Latitude
83	23	W5	117°36'	56°11'
Incorporat	ion Histo	-		
Incorporat	ion Histo	<b>'y</b> Document Search (url to s	earch results page of Annexation PDF's)	February 02, 1953
Incorporat <u>Municipal I</u> <u>Status</u> :	i <b>on Histo</b> Boundary Tow	<b>'y</b> Document Search (url to s		February 02, 1953 February 09, 1953
Incorporat <u>Municipal I</u> <u>Status</u> : <u>Authority</u> :	i <b>on Histo</b> Boundary Tow Ord	<b>'y</b> <u>Document Search</u> <i>(url to s</i>	earch results page of Annexation PDF's) <u>Effective Date</u> :	•
Incorporat <u>Municipal I</u> <u>Status</u> : <u>Authority</u> : <u>Gazette</u> :	t <b>ion Histo</b> Boundary Tow Ord Feb	<b>y</b> <u>Document Search</u> (url to s n er in Council 169/53	earch results page of Annexation PDF's) <u>Effective Date</u> : <u>Authority Date</u> :	•
Incorporat	t <b>ion Histo</b> Boundary Tow Ord Feb	<b>Y</b> <u>Document Search</u> (url to so n er in Council 169/53 . 14, 1953, p. 203 ned as the Town of Grimsh	earch results page of Annexation PDF's) <u>Effective Date</u> : <u>Authority Date</u> :	•
Incorporat <u>Municipal I</u> <u>Status</u> : <u>Authority</u> : <u>Gazette</u> : <u>Comments</u>	tion Histo Boundary Tow Ord Eeb <u>s</u> : Forn Villa	<b>Y</b> <u>Document Search</u> (url to so n er in Council 169/53 . 14, 1953, p. 203 ned as the Town of Grimsh	earch results page of Annexation PDF's) <u>Effective Date</u> : <u>Authority Date</u> : naw.	February 09, 1953
Incorporat Municipal I Status: Authority: Gazette: Comment: Status:	ion Histo Boundary Tow Ord Feb s: For Silla Min Feb	<b>Y</b> <u>Document Search</u> (url to so n er in Council 169/53 . 14, 1953, p. 203 ned as the Town of Grimsh ge	earch results page of Annexation PDF's) <u>Effective Date</u> : <u>Authority Date</u> : naw. <u>Effective Date</u> : <u>Authority Date</u> :	February 09, 1953 February 18, 1930

The Municipal Profiles are a compilation of statistical, financial, and other information about municipalities in the Province of Alberta. The information is based on reports submitted and data made available to Alberta Municipal Affairs as of today. The Ministry is not responsible for the accuracy of the information. Users are encouraged to verify the accuracy of the information contained in the Municipal Profiles before relving on it



## **Contacts Profile**

Created on 5/3/2024 12:49:15PM

## Town of Grimshaw

## Web Site: www.grimshaw.ca

### Email: cao@grimshaw.ca

Hours of Operation: 8:30am-4:30pm Mon-Fri

#### Mayor

Wendy Wald Email: mayor@grimshaw.ca

#### Councillors

Christina Bissell Carmen Johnson Steve Hennings Stacey Messner Phillip Jacobs Colleen Sklapsky

#### **Chief Administrative Officer**

Brian Allen Email: cao@grimshaw.ca

#### **MLA & Constituency**

Honourable Dan Williams, Peace River

The Municipal Profiles are a compilation of statistical, financial, and other information about municipalities in the Province of Alberta. The information is based on reports submitted and data made available to Alberta Municipal Affairs as of today. The Ministry is not responsible for the accuracy of the information. Users are encouraged to verify the accuracy of the information contained in the Municipal Profiles before relying on it

Municipal Code: 0137

PO Box 377 Grimshaw, AB T0H 1W0 **Phone:** 780-332-4626 **Fax:** 780-332-1250



### Statistics Profile Created on 5/3/2024 12:50:57PM

Cleated 011 5/5/2024 12:50

## Town of Grimshaw

Municipal Code:0137

### Membership in regional services commissions

Long Lake Regional Waste Management Services Commission

	<u>2021</u>	<u>2020</u>	<u>2019</u>	<u>2018</u>	<u>2017</u>
Population			2,718	2,718	2,718
Total Full-Time Municipal Positions	19	19	19	19	18
Total Area of Municipality (Hectares)	637.0	637.0	637.0	636.6	636.6
Number of Hamlets (Specialized Municipalities & Municipal Districts Only)					
Length of all Open Roads Maintained (Kilometers)	44.63	44.63	44.63	44.63	44.63
Water Mains Length (Kilometers)	37.78	37.78	37.78	37.78	37.78
Wastewater Mains Length (Kilometers)	30.38	30.38	30.38	30.38	30.38
Storm Drainage Mains Length (Kilometers)					
Number of Residences (Summer Villages Only)					
Number of Dwelling Units	1,211	1,210	1,210	1,210	1,213



Created on 5/3/2024 12:52:22PM

### Town of Grimshaw

Acceto	<u>2021</u>	<u>2020</u>	<u>2019</u>
Assets	\$6,471,667	\$5,351,109	\$5,484,881
Cash and Temporary Investments Taxes & Grants in Place of Taxes Receivable	φ0,471,007	φ <u></u> 0,351,109	φ <u></u> ,404,001
	152,541	158,563	125,737
Current Arrears	74,358	103,581	118,281
Allowance	,550 0	0	110,201
Receivable From Other Governments	1,403,209	951,936	235,265
Loans Receivable	0	0	0
Trade and Other Receivables	0	0	0
Debt Charges Recoverable	0	0	0
Inventories Held for Resale	-	-	-
Land	97,464	98,096	66,223
Other	0	0	0
Long Term Investments	0	0	0
Other Current Assets	4,232	4,232	4,232
Other Long Term Assets	0	0	0
Total Financial Assets	\$8,203,471	\$6,667,517	\$6,034,619
Liabilities –			
Temporary Loans Payable	\$0	\$0	\$0
Payable to Other Governments	0	0	0
Accounts Payable & Accrued Liabilities	520,511	348,391	575,712
Deposit Liabilities	3,803	3,803	3,803
Deferred Revenue	742,132	222,971	92,053
Long Term Debt	442,810	471,732	500,000
Other Current Liabilities	0	0	0
Other Long Term Liabilities	0	0	0
Total Liabilities	\$1,709,256	\$1,046,897	\$1,171,568
Net Financial Assets (Net Debt)	\$6,494,215	\$5,620,620	\$4,863,051
Non-Financial Assets			
Tangible Capital Assets	\$24,961,103	\$25,065,644	\$25,148,113
Inventory for Consumption	0	0	0
Prepaid Expenses	150,808	119,817	112,521
Total Non-Financial Assets	\$25,111,911	\$25,185,461	\$25,260,634
Accumulated Surplus	\$31,606,126	\$30,806,081	\$30,123,685

The Municipal Profiles are a compilation of statistical, financial, and other information about municipalities in the Province of Alberta. The information is based on reports submitted and data made available to Alberta Municipal Affairs as of today. The Ministry is not responsible for the accuracy of the information. Users are encouraged to verify the accuracy of the information contained in the Municipal Profiles before reliving on it

Municipal Code: 0137



Created on 5/3/2024 12:52:22PM

Town of Grimshaw		Μι	unicipal Code: 0137
Accumulated Surplus	<u>2021</u>	<u>2020</u>	<u>2019</u>
Unrestricted Surplus	2,979,033	2,761,431	2,526,279
Restricted Surplus	4,108,800	3,450,738	2,949,293
Equity in Tangible Capital Assets	24,518,293	24,593,912	24,648,113

	<u>2021</u>	<u>2020</u>	<u>2019</u>
Debt Limit Information			
Debt limit	9,079,022	8,125,950	8,429,472
Actual debt	442,810	471,732	500,000
Debt servicing limit	1,513,170	1,354,325	1,404,912
Actual servicing	39,597	39,597	0
Education Taxes	682,796	705,826	766,343



# Property Tax Rates Profile

Created on 5/3/2024 12:53:36PM

## Town of Grimshaw

Municipal Code: 0137

### Property Tax Rates (expressed in mills)

2022	<u>Residential/</u> <u>Farmland</u>	<u>Non-Residential</u>
Municipal Tax Rate	9.2923	12.7063
Education - Alberta School Foundation Fund Tax Rate	2.7678	3.5199
Allowance For Non-Collection of Requisitioned Taxes	0	0
Seniors Lodge Accommodation Tax Rate	0.5149	0.5149

2021	<u>Residential/</u> <u>Farmland</u>	<u>Non-Residential</u>
Municipal Tax Rate	9.2792	12.6884
Education - Alberta School Foundation Fund Tax Rate	2.6586	3.6657
Allowance For Non-Collection of Requisitioned Taxes	0	0
Seniors Lodge Accommodation Tax Rate	0.4898	0.4898

2020	<u>Residential/</u> <u>Farmland</u>	Non-Residential
Municipal Tax Rate	9.1080	12.4543
Education - Alberta School Foundation Fund Tax Rate	2.7110	3.9063
Allowance For Non-Collection of Requisitioned Taxes	0	0
Seniors Lodge Accommodation Tax Rate	0.4792	0.4792



### Assessment Profile

Created on 5/3/2024 12:55:02PM

Town of Grimshaw			Municipal Code: 0137
	<u>2024</u>	<u>2023</u>	<u>2022</u>
Equalized Assessment			
Residential	\$210,196,578	\$196,783,375	\$198,538,878
Farmland	97,880	97,880	97,880
Non-residential	44,481,405	47,124,215	40,953,659
Non-residential linear	5,677,400	5,293,300	5,085,770
Non-residential railway	0	0	0
Non-res. co-generating M&E	0	0	0
Machinery and equipment	180,570	170,320	186,180
Total =	\$260,633,833	\$249,469,090	\$244,862,367
Equalized municipal tax rates*	0	0	0.0096
• * The formula is to divide prior year's Municipal	Property Taxes by current y	/ear's Total Equalized Ass	essment
Assessment Statistics			
Total assessment services cost	\$0	\$0	\$0
Number of Asst. Complaints Heard by Assessment Review Board	0	0	0

Gover	nment		Location and History Pro Created on 5/3/2024 12:47:19P		
Town c	of Hann	а			Municipal Code: 01
Location D	Descriptio	า	View Location Map (url to the pdf	location map)	
Twp	Rge	Mer		Longitude	Latitude
31	14	W4		111°54'	51°38'
Incorporat	tion Histor	у			
Incorporat	tion Histor	у	eas Board <u>nt Search</u> (url to search results pag	e of Annexation PDF's)	
Incorporat	tion Histor Boundary Tow	<b>'y</b> Docume n	nt Search (url to search results pag	Effective Date:	April 14, 1914
Incorporat <u>Municipal</u> <u>Status</u> : <u>Authority</u> :	tion Histor Boundary Tow : Proc	<b>'y</b> <u>Docume</u> n clamatior	<u>nt Search</u> ( <i>url to search results pag</i> n Order in Council 400/14		April 14, 1914 April 16, 1914
Incorporat Municipal Status: Authority: Gazette:	tion Histor Boundary Tow : Proc Apr	<b>y</b> Docume n clamatior 30, 1914	n <u>t Search</u> ( <i>url to search results pag</i> n Order in Council 400/14 ŀ, p. 311	Effective Date:	•
Incorporat Municipal Status: Authority: Gazette:	tion Histor Boundary Tow : Proc Apr	<b>y</b> Docume n clamatior 30, 1914	<u>nt Search</u> ( <i>url to search results pag</i> n Order in Council 400/14	Effective Date:	•
<u>Status</u> :	tion Histor Boundary Tow : Proc Apr	<b>y</b> Docume n clamatior 30, 1914 cted as th	n <u>t Search</u> ( <i>url to search results pag</i> n Order in Council 400/14 ŀ, p. 311	Effective Date:	•
Incorporat Municipal Status: Authority: Gazette: Comment	tion Histor Boundary Tow : Proc Apr <u>s</u> : Erec Villa	<b>y</b> Docume n clamatior 30, 1914 cted as th ge	n <u>t Search</u> ( <i>url to search results pag</i> n Order in Council 400/14 ŀ, p. 311	Effective Date: Authority Date:	April 16, 1914
Incorporat Municipal Status: Authority: Gazette: Comment Status:	tion Histor Boundary Tow : Proo Apr <u>s</u> : Erec Villa : Ordo Jan	<b>y</b> Docume n clamatior 30, 1914 cted as th ge er in Cou 15, 1913	nt <u>Search</u> (url to search results pag n Order in Council 400/14 k, p. 311 ne Town of Hanna. uncil 1173/12	Effective Date: Authority Date: Effective Date:	April 16, 1914 December 31, 1912

The Municipal Profiles are a compilation of statistical, financial, and other information about municipalities in the Province of Alberta. The information is based on reports submitted and data made available to Alberta Municipal Affairs as of today. The Ministry is not responsible for the accuracy of the information. Users are encouraged to verify the accuracy of the information contained in the Municipal Profiles before relving on it



### **Contacts Profile**

Created on 5/3/2024 12:49:15PM

## Town of Hanna

#### Web Site: <u>www.hanna.ca</u> Email: admin@hanna.ca

# Hours of Operation:

8:30am-4:30pm Mon-Fri

#### Mayor

Danny Povaschuk Email: dpovaschuk@hanna.ca

#### Councillors

Sandra Beaudoin Kyle Olsen Fred Crowle Vernon Thuroo Sandra C. Murphy Angie Warwick

#### **Chief Administrative Officer**

Kim Neill Email: kneill@hanna.ca

#### MLA & Constituency

Honourable Nate Horner, Drumheller-Stettler

The Municipal Profiles are a compilation of statistical, financial, and other information about municipalities in the Province of Alberta. The information is based on reports submitted and data made available to Alberta Municipal Affairs as of today. The Ministry is not responsible for the accuracy of the information. Users are encouraged to verify the accuracy of the information contained in the Municipal Profiles before relying on it

Municipal Code: 0141

PO Box 430 Hanna, AB T0J 1P0 Phone: 403-854-4433 Fax: 403-854-2772



### Statistics Profile Created on 5/3/2024 12:50:58PM

Town of Hanna

Municipal Code:0141

#### Membership in regional services commissions

Big Country Waste Management Services Commission Henry Kroeger Regional Water Services Commission

	<u>2021</u>	<u>2020</u>	<u>2019</u>	<u>2018</u>	<u>2017</u>
Population			2,559	2,559	2,559
Total Full-Time Municipal Positions	23	24	24	24	24
Total Area of Municipality (Hectares)	908.0	908.0	908.0	876.2	876.2
Number of Hamlets (Specialized Municipalities & Municipal Districts Only)					
Length of all Open Roads Maintained (Kilometers)	34.73	34.73	34.64	34.64	34.64
Water Mains Length (Kilometers)	38.09	40.01	40.01	40.01	40.01
Wastewater Mains Length (Kilometers)	29.28	29.28	29.28	29.28	29.28
Storm Drainage Mains Length (Kilometers)	13.88	13.88	13.88	13.88	13.88
Number of Residences (Summer Villages Only)					
Number of Dwelling Units	1,383	1,384	1,380	1,382	1,382

nonta 1

Created on 5/3/2024 12:52:22PM

### Town of Hanna

<u>2021</u> 2020 <u>2019</u> Assets \$3,451,631 \$4,895,188 \$4,568,578 Cash and Temporary Investments Taxes & Grants in Place of Taxes Receivable Current 48,960 132,487 196,386 Arrears 45,208 163,502 175,490 0 0 0 Allowance 1,341,707 1,042,141 277,892 **Receivable From Other Governments** 68,000 88,000 Loans Receivable 0 Trade and Other Receivables 810,433 453,815 537,998 **Debt Charges Recoverable** 0 0 0 Inventories Held for Resale Land 1,245,862 1,406,264 1,979,000 Other 0 0 0 1,794,437 1,995,984 1,826,983 Long Term Investments 0 0 0 Other Current Assets 0 0 0 Other Long Term Assets **Total Financial Assets** \$10,181,795 \$8,713,824 \$9,650,327 Liabilities \$0 \$0 \$0 **Temporary Loans Payable** Payable to Other Governments 0 0 0 189,195 280,743 300,822 Accounts Payable & Accrued Liabilities **Deposit Liabilities** 12,383 9,258 6,981 **Deferred Revenue** 1,964,314 679,108 1,945,929 Long Term Debt 308,870 257,633 283,954 Other Current Liabilities 324,851 324,732 343,036 Other Long Term Liabilities 0 0 0 **Total Liabilities** \$2,748,376 \$1,596,099 \$2,887,334 \$7,433,419 \$7,117,725 \$6,762,993 Net Financial Assets (Net Debt) **Non-Financial Assets Tangible Capital Assets** \$30,318,036 \$30,890,624 \$29,496,186 Inventory for Consumption 0 0 0 279 Prepaid Expenses 247 807 **Total Non-Financial Assets** \$30,377,991 \$30,890,903 \$29,496,993 Accumulated Surplus \$37,811,410 \$38,008,628 \$36,259,986

The Municipal Profiles are a compilation of statistical, financial, and other information about municipalities in the Province of Alberta. The information is based on reports submitted and data made available to Alberta Municipal Affairs as of today. The Ministry is not responsible for the accuracy of the information. Users are encouraged to verify the accuracy of the information contained in the Municipal Profiles before relving on it

Municipal Code: 0141



Created on 5/3/2024 12:52:22PM

Town of Hanna		М	unicipal Code: 0141
Accumulated Surplus	<u>2021</u>	<u>2020</u>	<u>2019</u>
Unrestricted Surplus	5,290,232	5,255,458	5,079,670
Restricted Surplus	2,460,775	2,146,500	1,993,000
Equity in Tangible Capital Assets	30,060,403	30,606,670	29,187,316

	<u>2021</u>	<u>2020</u>	<u>2019</u>
Debt Limit Information			
Debt limit	10,606,455	10,430,907	10,196,081
Actual debt	257,633	283,954	308,870
Debt servicing limit	1,767,743	1,738,485	1,699,347
Actual servicing	41,282	41,282	41,282
Education Taxes	668,717	665,935	674,452



# Property Tax Rates Profile

Created on 5/3/2024 12:53:37PM

## Town of Hanna

Municipal Code: 0141

### Property Tax Rates (expressed in mills)

2022	<u>Residential/</u> <u>Farmland</u>	Non-Residential
Municipal Tax Rate	11.1225	14.1128
Education - Alberta School Foundation Fund Tax Rate	2.6711	3.8485
Allowance For Non-Collection of Requisitioned Taxes	0	0
Seniors Lodge Accommodation Tax Rate	0.7493	0.7493

2021	<u>Residential/</u> <u>Farmland</u>	<u>Non-Residential</u>
Municipal Tax Rate	11.1225	14.2554
Education - Alberta School Foundation Fund Tax Rate	2.6354	3.9570
Allowance For Non-Collection of Requisitioned Taxes	0	0
Seniors Lodge Accommodation Tax Rate	0.6764	0.6764

2020	<u>Residential/</u> <u>Farmland</u>	Non-Residential
Municipal Tax Rate	11.1225	14.2554
Education - Alberta School Foundation Fund Tax Rate	2.5844	3.5281
Allowance For Non-Collection of Requisitioned Taxes	0	0
Seniors Lodge Accommodation Tax Rate	0.5962	0.5962

1berta Government

### Assessment Profile

Created on 5/3/2024 12:55:03PM

Town of Hanna			Municipal Code: 0141
	<u>2024</u>	<u>2023</u>	<u>2022</u>
Equalized Assessment			
Residential	\$167,855,231	\$168,066,785	\$166,543,227
Farmland	94,630	94,630	94,630
Non-residential	54,224,114	53,710,908	51,205,931
Non-residential linear	8,293,290	7,805,490	7,790,690
Non-residential railway	0	0	0
Non-res. co-generating M&E	0	0	0
Machinery and equipment	1,348,660	1,393,760	1,505,650
Total =	\$231,815,925	\$231,071,573	\$227,140,128
Equalized municipal tax rates*	0	0	0.0122
* The formula is to divide prior year's Municipal	Property Taxes by current y	year's Total Equalized Ass	essment
Assessment Statistics			
Total assessment services cost	\$0	\$0	\$0
Number of Asst. Complaints Heard by Assessment Review Board	0	0	0

Gover	nment	Location and H Created on 5/3/202	5	
Town o	f Hardi	sty		Municipal Code: 01
Location D	escriptio	n <u>View Location Map</u> (	url to the pdf location map)	
Twp	Rge	Mer	Longitude	Latitude
43	9	W4	111°18'	52°40'
Incorporat	ion Histor	-	ch results page of Approvation BDE's)	
Incorporat	ion Histor Boundary	<b>'y</b> <u>Document Search</u> (url to search	ch results page of Annexation PDF's)	
Incorporat Municipal I <u>Status</u> :	i <b>on Histo</b> i Boundary Tow	<b>'y</b> <u>Document Search</u> (url to search n	Effective Date:	
Incorporat <u>Municipal</u> <u>Status</u> : <u>Authority</u> :	i <b>on Histo</b> r Boundary Tow Mini	<b>'y</b> <u>Document Search</u> (url to search n sterial Order		
Incorporat <u>Municipal</u> <u>Status</u> : <u>Authority</u> : <u>Gazette</u> :	ion Histor Boundary Tow Mini Dec	<b>Y</b> <u>Document Search</u> (url to search n sterial Order 15, 1910, p. 657	Effective Date: Authority Date:	
Incorporat Municipal Status: Authority: Gazette:	ion Histor Boundary Tow Mini Dec	<b>'y</b> <u>Document Search</u> (url to search n sterial Order	Effective Date: Authority Date:	
Incorporat <u>Municipal</u> <u>Status</u> : <u>Authority</u> :	ion Histor Boundary Tow Mini Dec	<b>Y</b> <u>Document Search</u> (url to search n sterial Order 15, 1910, p. 657 rporated as the Town of Hardis	Effective Date: Authority Date:	November 09, 1910
Incorporat <u>Municipal</u> <u>Status</u> : <u>Authority</u> : <u>Gazette</u> : <u>Comment</u>	ion Histor Boundary Tow Mini Dec <u>s</u> : Inco Villa	<b>Y</b> <u>Document Search</u> (url to search n sterial Order 15, 1910, p. 657 rporated as the Town of Hardis	Effective Date: Authority Date: sty	November 09, 1910 November 09, 1910 December 11, 1906 December 11, 1906
Incorporat Municipal I Status: Authority: Gazette: Comment: Status:	ion Histor Boundary Tow Mini Dec <u>s</u> : Inco Villa Ord Dec	<b>y</b> <u>Document Search</u> (url to search n sterial Order 15, 1910, p. 657 rporated as the Town of Hardis ge	Effective Date: Authority Date: sty <u>Effective Date</u> : <u>Authority Date</u> :	November 09, 1910 December 11, 1906

The Municipal Profiles are a compilation of statistical, financial, and other information about municipalities in the Province of Alberta. The information is based on reports submitted and data made available to Alberta Municipal Affairs as of today. The Ministry is not responsible for the accuracy of the information. Users are encouraged to verify the accuracy of the information contained in the Municipal Profiles before relving on it



### **Contacts Profile**

Created on 5/3/2024 12:49:16PM

# Town of Hardisty

#### Web Site: <u>www.hardisty.ca</u> Email: payments@hardisty.ca

Hours of Operation:

9:00am-4:30pm Mon-Fri

#### Mayor

Wayne Jackson Email: w.jackson@hardisty.ca

#### Councillors

Brett William Baumgartner Christine Ruzicka Wade Kroening

Julianne Dawn Pasztor

#### **Chief Administrative Officer**

Bobbi Usselman Email: bobbi@hardisty.ca

#### MLA & Constituency

Jackie Lovely, Camrose

The Municipal Profiles are a compilation of statistical, financial, and other information about municipalities in the Province of Alberta. The information is based on reports submitted and data made available to Alberta Municipal Affairs as of today. The Ministry is not responsible for the accuracy of the information. Users are encouraged to verify the accuracy of the information contained in the Municipal Profiles before relying on it

Municipal Code: 0143

PO Box 10 Hardisty, AB T0B 1V0 Phone: 780-888-3623 Fax: 780-888-2200



Statistics Profile Created on 5/3/2024 12:50:58PM

### Town of Hardisty

Municipal Code:0143

#### Membership in regional services commissions

(None)

	<u>2021</u>	<u>2020</u>	<u>2019</u>	<u>2018</u>	<u>2017</u>
Population			554	554	554
Total Full-Time Municipal Positions	5	4	4	4	3
Total Area of Municipality (Hectares)	510.0	510.0	510.0	416.0	416.0
Number of Hamlets (Specialized Municipalities & Municipal Districts Only)					
Length of all Open Roads Maintained (Kilometers)	21.00	21.00	21.00	21.00	21.00
Water Mains Length (Kilometers)	10.00	10.00	10.00	10.00	10.00
Wastewater Mains Length (Kilometers)	12.00	12.00	12.00	12.00	11.00
Storm Drainage Mains Length (Kilometers)	3.00	3.00	3.00	3.00	1.00
Number of Residences (Summer Villages Only)					
Number of Dwelling Units	393	393	393	393	393

lberta Government

Created on 5/3/2024 12:52:23PM

## Town of Hardisty

Accesto	<u>2021</u>	<u>2020</u>	<u>2019</u>
Assets	\$4,051,710	\$3,142,855	\$1,779,662
Cash and Temporary Investments Taxes & Grants in Place of Taxes Receivable	φ+,001,710	ψ <b>0</b> , 1 <del>1</del> 2,000	φ1,779,002
Current	96,679	61,685	52,050
Arrears	109,377	97,216	115,963
Allowance	(24,596)	(24,596)	(24,596)
Receivable From Other Governments	440,514	495,812	920,946
Loans Receivable	0	80,109	78,569
Trade and Other Receivables	82,103	141,206	71,914
Debt Charges Recoverable	0	0	0
Inventories Held for Resale	Ū	0	C C
Land	106,658	106,413	106,168
Other	65,920	67,172	68,277
Long Term Investments	0	0	0
Other Current Assets	63,898	0	0
Other Long Term Assets	0	0	0
Total Financial Assets	\$4,992,263	\$4,167,872	\$3,168,953
Liabilities —	,,,,,,,,,,,,,,,,,,,,,,,,,,,,,,,,,,,,,,,	· · · · ·	, , , , , , , , , , , , , , , , , , , ,
Temporary Loans Payable	\$0	\$0	\$0
Payable to Other Governments	0	0	0
Accounts Payable & Accrued Liabilities	119,067	163,879	198,254
Deposit Liabilities	24,141	47,397	125,129
Deferred Revenue	784,464	430,672	103,410
Long Term Debt	39,914	54,602	68,610
Other Current Liabilities	0	0	0
Other Long Term Liabilities	0	0	0
Total Liabilities	\$967,586	\$696,550	\$495,403
Net Financial Assets (Net Debt)	\$4,024,677	\$3,471,322	\$2,673,550
Non-Financial Assets			
Tangible Capital Assets	\$8,186,670	\$8,400,406	\$8,512,164
Inventory for Consumption	0	0	0
Prepaid Expenses	0	0	0
Total Non-Financial Assets	\$8,186,670	\$8,400,406	\$8,512,164
Accumulated Surplus	\$12,211,347	\$11,871,728	\$11,185,714

The Municipal Profiles are a compilation of statistical, financial, and other information about municipalities in the Province of Alberta. The information is based on reports submitted and data made available to Alberta Municipal Affairs as of today. The Ministry is not responsible for the accuracy of the information. Users are encouraged to verify the accuracy of the information contained in the Municipal Profiles before reliving on it

Municipal Code: 0143



Created on 5/3/2024 12:52:23PM

Town of Hardisty		Mu	nicipal Code: 0143
	<u>2021</u>	<u>2020</u>	<u>2019</u>
Accumulated Surplus			
Unrestricted Surplus	2,231,875	1,981,829	1,491,887
Restricted Surplus	1,832,716	1,544,095	1,250,273
Equity in Tangible Capital Assets	8,146,756	8,345,804	8,443,554

	<u>2021</u>	<u>2020</u>	<u>2019</u>
Debt Limit Information			
Debt limit	3,248,085	3,368,102	3,203,343
Actual debt	39,914	54,602	68,610
Debt servicing limit	541,348	561,350	533,891
Actual servicing	17,132	17,132	17,132
Education Taxes	289,597	299,782	297,621



# Property Tax Rates Profile

Created on 5/3/2024 12:53:37PM

## Town of Hardisty

Municipal Code: 0143

### Property Tax Rates (expressed in mills)

2022	<u>Residential/</u> <u>Farmland</u>	<u>Non-Residential</u>
Municipal Tax Rate	8.1100	12.9986
Education - Alberta School Foundation Fund Tax Rate	2.6579	3.8836
Allowance For Non-Collection of Requisitioned Taxes	0	0
Seniors Lodge Accommodation Tax Rate	0.1128	0.1777

2021	<u>Residential/</u> <u>Farmland</u>	<u>Non-Residential</u>
Municipal Tax Rate	8.1100	12.9986
Education - Alberta School Foundation Fund Tax Rate	2.6380	3.6443
Allowance For Non-Collection of Requisitioned Taxes	0	0
Seniors Lodge Accommodation Tax Rate	0.0889	0.1407

2020	<u>Residential/</u> <u>Farmland</u>	Non-Residential
Municipal Tax Rate	8.3679	14.0000
Education - Alberta School Foundation Fund Tax Rate	2.5996	4.0442
Allowance For Non-Collection of Requisitioned Taxes	0	0
Seniors Lodge Accommodation Tax Rate	0.1323	0.1353

1berta Government

### Assessment Profile

Created on 5/3/2024 12:55:03PM

Town of Hardisty		Ν	/unicipal Code: 0143
	<u>2024</u>	<u>2023</u>	<u>2022</u>
Equalized Assessment			
Residential	\$68,324,590	\$70,659,306	\$69,314,640
Farmland	22,480	22,480	22,480
Non-residential	28,163,361	27,550,784	27,460,354
Non-residential linear	1,724,770	1,616,140	1,675,690
Non-residential railway	0	0	0
Non-res. co-generating M&E	0	0	0
Machinery and equipment	12,790	12,010	12,090
Total	\$98,247,991	\$99,860,720	\$98,485,254
Equalized municipal tax rates*	0	0	0.0107
* The formula is to divide prior year's Municipal F	Property Taxes by current y	ear's Total Equalized Asse	essment
Assessment Statistics			
Total assessment services cost	\$0	\$0	\$0
Number of Asst. Complaints Heard by Assessment Review Board	0	0	0

Govern	iment		Location and History Profile Created on 5/3/2024 12:47:20PM		
Town of	f High	Level			Municipal Code: 01
Location D	escriptio	n	View Location Map (url to the pdf location map	p)	
Twp	Rge	Mer		Longitude	Latitude
110	19	W5		117°8'	58°31'
Incorporati	on Histor	ry			
Incorporati Municipal E	on Histor Boundary	r <b>y</b> Documer	nt <u>Search</u> (url to search results page of Annexa	-	August 04, 1000
<u>Status</u> :	on Histor Boundary Tow	<b>ry</b> <u>Documer</u> 'n	n <u>t Search</u> (url to search results page of Annexa	ffective Date:	•
Incorporati <u>Municipal E</u> <u>Status</u> : <u>Authority</u> :	on Histor Boundary Tow Orde	r <b>y</b> <u>Documer</u> n er in Cou	n <u>t Search</u> (url to search results page of Annexa	-	•
Incorporati <u>Municipal E</u> <u>Status</u> : <u>Authority</u> : <u>Gazette</u> :	on Histor Boundary Tow Ord No (	<b>ry</b> <u>Documer</u> n er in Cou Gazette.	n <u>t Search</u> (url to search results page of Annexa	ffective Date:	•
Incorporati Municipal E <u>Status</u> :	on Histor Boundary Tow Ord No (	<b>ry</b> Documer n er in Cou Gazette. med as th	nt <u>Search</u> (url to search results page of Annexa Ef ncil 750/83 <u>Au</u> ne Town of High Level.	ffective Date:	August 31, 1983 September 01, 1983 June 01, 1965
Incorporati <u>Municipal E</u> <u>Status</u> : <u>Authority</u> : <u>Gazette</u> : <u>Comments</u>	on Histor Boundary Tow Ord No ( g: Forr	r <b>y</b> Documer n er in Cou Gazette. med as th	nt <u>Search</u> (url to search results page of Annexa ncil 750/83 <u>Au</u> ne Town of High Level. <u>Ef</u>	ffective Date: uthority Date:	September 01, 1983
Incorporati Municipal E Status: Authority: Gazette: Comments Status:	on Histor Boundary Tow Ord No ( :: Forr Tow Ord	r <b>y</b> Documer n er in Cou Gazette. med as th	nt Search (url to search results page of Annexa ncil 750/83 <u>Ef</u> ne Town of High Level. <u>Ef</u> ncil 967/65 <u>Au</u>	ffective Date: uthority Date: ffective Date:	September 01, 1983 June 01, 1965

The Municipal Profiles are a compilation of statistical, financial, and other information about municipalities in the Province of Alberta. The information is based on reports submitted and data made available to Alberta Municipal Affairs as of today. The Ministry is not responsible for the accuracy of the information. Users are encouraged to verify the accuracy of the information contained in the Municipal Profiles before relving on it



## **Contacts Profile**

Created on 5/3/2024 12:49:16PM

Town of High Level

Web Site: <u>www.highlevel.ca</u> Email: town@highlevel.ca

### Hours of Operation: 8:30am-4:30pm Mon-Fri

Mavor

Crystal McAteer Email: Mayor@highlevel.ca

#### Councillors

Brent Allan Anderson Boyd Ernest Langford Terrance Jessiman Mark Liboiron Joshua (Josh) Lambert Jan Welke

#### Interim Chief Administrative Officer

Ron Leaf **Email:** cao@highlevel.ca

#### MLA & Constituency

Honourable Dan Williams, Peace River

The Municipal Profiles are a compilation of statistical, financial, and other information about municipalities in the Province of Alberta. The information is based on reports submitted and data made available to Alberta Municipal Affairs as of today. The Ministry is not responsible for the accuracy of the information. Users are encouraged to verify the accuracy of the information contained in the Municipal Profiles before relying on it

Municipal Code: 0146

10511 - 103 Street High Level, AB T0H 1Z0 **Phone:** 780-926-2201 **Fax:** 780-926-2899



## Statistics Profile Created on 5/3/2024 12:50:58PM

Town of High Level

Municipal Code:0146

### Membership in regional services commissions

Mackenzie Regional Waste Management Commission

	<u>2021</u>	<u>2020</u>	<u>2019</u>	<u>2018</u>	<u>2017</u>
Population			3,992	3,992	3,992
Total Full-Time Municipal Positions	49	44	42	49	47
Total Area of Municipality (Hectares)	2,106.0	2,106.0	2,106.0	2,085.6	2,085.6
Number of Hamlets (Specialized Municipalities & Municipal Districts Only)					
Length of all Open Roads Maintained (Kilometers)	69.41	69.41	69.41	69.41	69.41
Water Mains Length (Kilometers)	60.25	60.25	58.85	58.85	58.85
Wastewater Mains Length (Kilometers)	45.04	45.04	44.69	44.69	44.69
Storm Drainage Mains Length (Kilometers)	2.10	2.10	2.10	2.10	2.10
Number of Residences (Summer Villages Only)					
Number of Dwelling Units	1,467	1,324	1,324	1,324	1,322

1berta Government

Created on 5/3/2024 12:52:23PM

# Town of High Level

Assets	<u>2021</u>	<u>2020</u>	<u>2019</u>
Cash and Temporary Investments	\$347,720	\$2,633,694	\$324,929
Taxes & Grants in Place of Taxes Receivable	f - , -	· ,,	· · · · ·
Current	243,505	156,186	199,609
Arrears	0	131,762	160,813
Allowance	0	0	0
Receivable From Other Governments	4,316,191	3,463,397	5,561,512
Loans Receivable	0	0	0
Trade and Other Receivables	1,139,285	728,173	843,095
Debt Charges Recoverable	0	0	6,934
Inventories Held for Resale			
Land	0	0	0
Other	30,181	35,498	18,871
Long Term Investments	2,221,300	2,118,300	4,649,098
Other Current Assets	2,273,153	2,633,884	246,944
Other Long Term Assets	0	320,981	0
Total Financial Assets	\$10,571,335	\$12,221,875	\$12,011,805
Liabilities	<b>\$</b> 0	<b>*</b> 0	<b>\$</b> 0
Temporary Loans Payable	\$0	\$0	\$0
Payable to Other Governments	0	0	274,462
Accounts Payable & Accrued Liabilities	1,693,324	2,301,342	1,126,382
Deposit Liabilities	29,945	30,313	30,463
Deferred Revenue	1,714,582	3,223,219	2,488,116
Long Term Debt	2,686,830	2,479,646	2,963,758
Other Current Liabilities	664,238	320,981	246,944
Other Long Term Liabilities	4,215,959	4,110,081	4,168,422
Total Liabilities	\$11,004,878	\$12,465,582	\$11,298,547
Net Financial Assets (Net Debt)	\$(433,543)	\$(243,707)	\$713,258
Non-Financial Assets			
Tangible Capital Assets	\$106,855,387	\$108,173,933	\$109,745,064
Inventory for Consumption	137,525	157,301	163,355
Prepaid Expenses	190,726	236,272	249,586
Total Non-Financial Assets	\$107,183,638	\$108,567,506	\$110,158,005
Accumulated Surplus	\$106,750,095	\$108,323,799	\$110,871,263

The Municipal Profiles are a compilation of statistical, financial, and other information about municipalities in the Province of Alberta. The information is based on reports submitted and data made available to Alberta Municipal Affairs as of today. The Ministry is not responsible for the accuracy of the information. Users are encouraged to verify the accuracy of the information contained in the Municipal Profiles before relving on it

Municipal Code: 0146



Created on 5/3/2024 12:52:23PM

Town of High Level			unicipal Code: 0146
	<u>2021</u>	<u>2020</u>	<u>2019</u>
Accumulated Surplus			
Unrestricted Surplus	(348,731)	(2,158,950)	(2,370,942)
Restricted Surplus	2,930,269	4,788,462	6,460,899
Equity in Tangible Capital Assets	104,168,557	105,694,287	106,781,306

	<u>2021</u>	<u>2020</u>	<u>2019</u>
Debt Limit Information			
Debt limit	19,116,272	17,647,179	18,730,955
Actual debt	2,686,830	2,479,646	2,963,758
Debt servicing limit	3,186,045	2,941,197	3,121,826
Actual servicing	606,336	599,870	605,474
Education Taxes	1,174,854	1,187,097	1,185,539



# Property Tax Rates Profile

Created on 5/3/2024 12:53:37PM

# Town of High Level

Municipal Code: 0146

### Property Tax Rates (expressed in mills)

2022	<u>Residential/</u> <u>Farmland</u>	<u>Non-Residential</u>
Municipal Tax Rate	9.9084	12.0073
Education - Alberta School Foundation Fund Tax Rate	2.5531	3.4200
Allowance For Non-Collection of Requisitioned Taxes	0	0
Seniors Lodge Accommodation Tax Rate	0.3152	0.3152

2021	<u>Residential/</u> <u>Farmland</u>	Non-Residential
Municipal Tax Rate	9.9084	11.5073
Education - Alberta School Foundation Fund Tax Rate	2.4952	3.6759
Allowance For Non-Collection of Requisitioned Taxes	0	0
Seniors Lodge Accommodation Tax Rate	0.3562	0.3562

2020	<u>Residential/</u> <u>Farmland</u>	Non-Residential
Municipal Tax Rate	9.9084	11.5073
Education - Alberta School Foundation Fund Tax Rate	2.5434	3.8192
Allowance For Non-Collection of Requisitioned Taxes	0	0
Seniors Lodge Accommodation Tax Rate	0.2143	0.2143

### **Assessment Profile**

1berta

Government

Created on 5/3/2024 12:55:03PM

Town of High Level			Municipal Code: 0146
	<u>2024</u>	<u>2023</u>	<u>2022</u>
Equalized Assessment			
Residential	\$252,944,866	\$247,780,397	\$243,031,367
Farmland	8,620	8,620	8,620
Non-residential	183,626,089	173,157,147	141,570,986
Non-residential linear	22,708,180	21,771,000	20,374,720
Non-residential railway	0	0	0
Non-res. co-generating M&E	0	0	0
Machinery and equipment	99,279,110	91,268,870	57,555,550
Total =	\$558,566,865	\$533,986,034	\$462,541,243
Equalized municipal tax rates*	0	0	0.0108
* The formula is to divide prior year's Municipal	Property Taxes by current	year's Total Equalized Ass	sessment
Assessment Statistics			
Total assessment services cost	\$0	\$0	\$0
Number of Asst. Complaints Heard by Assessment Review Board	0	0	0

Abe Govern			History Profile		
Town o	f High l	Prairie			Municipal Code: 01
Location D	escriptio	View Location Ma	ap (url to the pdf location	n map)	
<b>Twp</b> 74	<b>Rge</b> 17	<b>Mer</b> W5		Longitude 116°29'	Latitude 55°26'
		g Lakes County <b>y</b>			
Incorporati	ion Histor		earch results page of An	nexation PDF's)	
Incorporati Municipal E	i <b>on Histor</b> Boundary Tow	<b>y</b> <u>Document Search</u> (url to s		Effective Date:	January 10, 1950
Incorporati <u>Municipal E</u> <u>Status</u> : <u>Authority</u> :	ion Histor Boundary Tow Proc	<b>y</b> <u>Document Search</u> (url to s n lamation Order in Council			January 10, 1950 January 10, 1950
Incorporati Municipal E <u>Status</u> : <u>Authority</u> : <u>Gazette</u> :	ion Histor Boundary Tow Proc Jan	<b>y</b> <u>Document Search</u> (url to so n lamation Order in Council 31, 1950 p. 121	19/50	Effective Date:	
Incorporati Municipal E <u>Status</u> : <u>Authority</u> : <u>Gazette</u> :	ion Histor Boundary Tow Proc Jan	<b>y</b> <u>Document Search</u> (url to s n lamation Order in Council	19/50	Effective Date:	
Incorporati	ion Histor Boundary Tow Proc Jan	<b>y</b> <u>Document Search</u> (url to so n lamation Order in Council 31, 1950 p. 121 ned as the Town of High Pl	19/50	Effective Date:	
Incorporati <u>Municipal E</u> <u>Status</u> : <u>Authority</u> : <u>Gazette</u> : <u>Comments</u>	ion Histor Boundary Tow Proc Jan <u>:</u> Forr Villa	<b>y</b> <u>Document Search</u> (url to so n lamation Order in Council 31, 1950 p. 121 ned as the Town of High Pl	19/50	Effective Date: Authority Date:	January 10, 1950
Incorporati Municipal E Status: Authority: Gazette: Comments Status:	ion Histor Boundary Tow Proc Jan <u>s</u> : Forr Villa Mini	<b>y</b> <u>Document Search</u> (url to so clamation Order in Council 31, 1950 p. 121 ned as the Town of High Pl ge	19/50	Effective Date: Authority Date: Effective Date:	January 10, 1950 April 06, 1945



## **Contacts Profile**

Created on 5/3/2024 12:49:17PM

## Town of High Prairie

Web Site: <u>www.highprairie.ca</u> Email: cao@highprairie.ca

### Hours of Operation: 8:30am-4:30pm Mon-Fri

Mayor Brian Panasiuk Email: mayor@highprairie.ca

#### Councillors

Donna Deynaka Judy Stenhouse John Samuel Dunn Robert James Waikle Sacha Fernandes Martens Therese N Yacyshyn

#### **Chief Administrative Officer**

Bill McKennan Email: cao@highprairie.ca

#### MLA & Constituency

Scott Sinclair, Lesser Slave Lake

The Municipal Profiles are a compilation of statistical, financial, and other information about municipalities in the Province of Alberta. The information is based on reports submitted and data made available to Alberta Municipal Affairs as of today. The Ministry is not responsible for the accuracy of the information. Users are encouraged to verify the accuracy of the information contained in the Municipal Profiles before relying on it

Municipal Code: 0147

PO Box 179 High Prairie, AB T0G 1E0 Phone: 780-523-3388 Fax: 780-523-5930



Statistics Profile Created on 5/3/2024 12:50:58PM

## Town of High Prairie

Municipal Code:0147

#### Membership in regional services commissions

(None)

	<u>2021</u>	<u>2020</u>	<u>2019</u>	<u>2018</u>	<u>2017</u>
Population			2,564	2,564	2,564
Total Full-Time Municipal Positions	37	37	37	45	27
Total Area of Municipality (Hectares)	671.0	671.0	671.0	668.0	668.0
Number of Hamlets (Specialized Municipalities & Municipal Districts Only)					
Length of all Open Roads Maintained (Kilometers)	38.00	38.00	36.00	38.00	38.00
Water Mains Length (Kilometers)	27.50	27.50	27.50	27.50	27.50
Wastewater Mains Length (Kilometers)	24.50	24.50	24.50	24.50	24.50
Storm Drainage Mains Length (Kilometers)	9.00	9.00	9.00	9.00	9.00
Number of Residences (Summer Villages Only)					
Number of Dwelling Units	1,045	1,040	1,040	1,038	1,036



Created on 5/3/2024 12:52:23PM

## Town of High Prairie

Municipal Code: 0147

Assets	<u>2021</u>	<u>2020</u>	<u>2019</u>
	\$8,829,333	\$7,693,743	\$6,623,198
Cash and Temporary Investments Taxes & Grants in Place of Taxes Receivable	<b>40,029,000</b>	ψ1,030,1 <del>4</del> 0	ψ0,023,130
Current	160,275	262,863	133,222
Arrears	141,205	141,205	29,539
Allowance	0	(75,177)	20,000
Receivable From Other Governments	376,186	773,621	2,133,373
Loans Receivable	0	0	0
Trade and Other Receivables	1,659,140	1,121,528	0
Debt Charges Recoverable	0	0	0
Inventories Held for Resale			
Land	0	0	54,928
Other	0	0	0
Long Term Investments	1,080,444	1,062,022	869,571
Other Current Assets	0	0	0
Other Long Term Assets	0	0	0
Total Financial Assets	\$12,246,583	\$10,979,805	\$9,843,831
Liabilities			
Temporary Loans Payable	\$0	\$0	\$0
Payable to Other Governments	146,255	0	0
Accounts Payable & Accrued Liabilities	1,190,762	1,746,537	1,529,673
Deposit Liabilities	185,039	128,389	128,499
Deferred Revenue	857,982	1,379,174	1,016,476
Long Term Debt	1,937,026	2,399,143	2,481,042
Other Current Liabilities	0	0	0
Other Long Term Liabilities	369,041	340,769	306,229
Total Liabilities	\$4,686,105	\$5,994,012	\$5,461,919
Net Financial Assets (Net Debt)	\$7,560,478	\$4,985,793	\$4,381,912
Non-Financial Assets			
Tangible Capital Assets	\$45,440,963	\$46,479,076	\$46,742,422
Inventory for Consumption	211,570	203,114	177,162
Prepaid Expenses	16,623	28,928	5,752
Total Non-Financial Assets	\$45,669,156	\$46,711,118	\$46,925,336
Accumulated Surplus	\$53,229,634	\$51,696,911	\$51,307,248



Created on 5/3/2024 12:52:23PM

Town of High Prairie	Municipal Code		
	<u>2021</u>	<u>2020</u>	<u>2019</u>
Accumulated Surplus			
Unrestricted Surplus	5,869,807	4,698,410	6,406,751
Restricted Surplus	3,855,890	2,918,568	639,117
Equity in Tangible Capital Assets	43,503,937	44,079,933	44,261,380

	<u>2021</u>	<u>2020</u>	<u>2019</u>
Debt Limit Information			
Debt limit	16,134,126	15,478,286	15,379,766
Actual debt	1,937,026	2,399,143	2,481,042
Debt servicing limit	2,689,021	2,579,714	2,563,294
Actual servicing	437,932	529,302	529,303
Education Taxes	863,926	833,485	801,608



# Property Tax Rates Profile

Created on 5/3/2024 12:53:37PM

# Town of High Prairie

Municipal Code: 0147

### Property Tax Rates (expressed in mills)

2022	<u>Residential/</u> <u>Farmland</u>	<u>Non-Residential</u>
Municipal Tax Rate	10.2472	15.6643
Education - Alberta School Foundation Fund Tax Rate	2.5621	3.7929
Allowance For Non-Collection of Requisitioned Taxes	0	0
Seniors Lodge Accommodation Tax Rate	0.3102	0.3102

2021	<u>Residential/</u> <u>Farmland</u>	<u>Non-Residential</u>
Municipal Tax Rate	9.7199	15.2845
Education - Alberta School Foundation Fund Tax Rate	2.8929	3.8393
Allowance For Non-Collection of Requisitioned Taxes	0	0
Seniors Lodge Accommodation Tax Rate	0.2865	0.2865

2020	<u>Residential/</u> <u>Farmland</u>	Non-Residential
Municipal Tax Rate	9.4946	14.7945
Education - Alberta School Foundation Fund Tax Rate	2.4894	3.6471
Allowance For Non-Collection of Requisitioned Taxes	0	0
Seniors Lodge Accommodation Tax Rate	0.3303	0.3303

### **Assessment Profile**

1berta

Government

Created on 5/3/2024 12:55:04PM

Town of High Prairie			Municipal Code: 0147
	<u>2024</u>	<u>2023</u>	<u>2022</u>
Equalized Assessment			
Residential	\$180,766,626	\$175,216,917	\$175,233,938
Farmland	95,940	95,940	95,940
Non-residential	105,265,976	100,718,994	101,882,802
Non-residential linear	5,523,700	5,155,050	5,043,680
Non-residential railway	0	0	0
Non-res. co-generating M&E	0	0	0
Machinery and equipment	25,734,670	24,194,490	23,727,160
Total =	\$317,386,912	\$305,381,391	\$305,983,520
Equalized municipal tax rates*	0	0	0.0124
* The formula is to divide prior year's Municipal		year's Total Equalized Ass	
Assessment Statistics			
Total assessment services cost	\$0	\$0	\$0
Number of Asst. Complaints Heard by Assessment Review Board	0	0	0

Gover	encos rnment	Cre	eated on 5/3/2024 12:47:21PM	
Town c	of High	River		Municipal Code: 01
Location [	Descriptio	n <u>Vie</u>	w Location Map (url to the pdf location map)	
Twp	Rge	Mer	Longitude	Latitude
19	28	W4	113°52'	50°35'
Incorpora	tion Histor	•	·	
ncorpora	tion Histor	ry	ty <u>earch</u> (url to search results page of Annexation PDF's)	
Incorpora Municipal <u>Status</u> :	tion Histor Boundary Tow	<b>ry</b> Document Si m	earch (url to search results page of Annexation PDF's) <u>Effective Date</u> :	•
Incorpora <u>Municipal</u> <u>Status</u> : Authority	tion Histor Boundary Tow : Ord	<b>ry</b> <u>Document S</u> m er in Council	earch (url to search results page of Annexation PDF's) Effective Date: 87/06 Authority Date:	February 12, 1906 February 15, 1906
Incorpora <u>Municipal</u> <u>Status</u> : <u>Authority</u> <u>Gazette</u> :	tion Histor Boundary Tow : Ord Feb	<b>ry</b> <u>Document S</u> n er in Council 28, 1906, p.	earch (url to search results page of Annexation PDF's) Effective Date: 87/06 Authority Date: 3	•
Incorpora <u>Municipal</u> <u>Status</u> : <u>Authority</u> <u>Gazette</u> :	tion Histor Boundary Tow : Ord Feb	<b>ry</b> <u>Document S</u> n er in Council 28, 1906, p.	earch (url to search results page of Annexation PDF's) Effective Date: 87/06 Authority Date:	•
Incorpora <u>Municipal</u> <u>Status</u> : <u>Authority</u> <u>Gazette</u> : <u>Comment</u>	tion Histor Boundary Tow : Ord Feb	<b>ry</b> <u>Document S</u> rn er in Council 28, 1906, p. cted as the To	earch (url to search results page of Annexation PDF's) Effective Date: 87/06 Authority Date: 3	•
Incorpora	tion Histor Boundary Tow : Ord Feb ts: Erec Villa	<b>ry</b> <u>Document S</u> rn er in Council 28, 1906, p. cted as the To	earch (url to search results page of Annexation PDF's) Effective Date: 87/06 3 Fown of High River. Effective Date: Effective Date:	February 15, 1906
Incorpora Municipal Status: Authority Gazette: Comment Status:	tion Histor Boundary Tow : Ord Feb ts: Erec Villa : Ord	<b>ry</b> Document So on er in Council 28, 1906, p. cted as the To age	earch (url to search results page of Annexation PDF's) 87/06 3 iown of High River. 455/01 Effective Date: Authority Date: <u>Effective Date:</u> Authority Date:	February 15, 1906 December 05, 1901



## **Contacts Profile**

Created on 5/3/2024 12:49:17PM

Town of High River

Municipal Code: 0148

Fax: 403-652-2396

309B Macleod Trail SW

High River, AB T1V 1Z5 Phone: 403-652-2110

### Web Site: <u>www.highriver.ca</u> Email: legislativeservices@highriver.ca Hours of Operation:

8:30am-4:30pm Mon-Fri

#### Mayor

Craig L. Snodgrass Email: csnodgrass@highriver.ca

### Councillors

Jamie (James) Barton Jamie Kinghorn Jenny Jones Michael Nychyk Kelly Rianne Killick-Smit Brenda Walsh

### **Chief Administrative Officer**

Christopher Prosser Email: cprosser@highriver.ca

#### MLA & Constituency

Chelsae Petrovic, Livingstone-Macleod



### Statistics Profile Created on 5/3/2024 12:50:59PM

## Town of High River

Municipal Code:0148

### Membership in regional services commissions

Foothills Regional Emergency Services Commission Foothills Regional Services Commission

	<u>2021</u>	<u>2020</u>	<u>2019</u>	<u>2018</u>	<u>2017</u>
Population			14,052	13,584	13,584
Total Full-Time Municipal Positions	154	125	125	142	138
Total Area of Municipality (Hectares)	2,302.0	2,200.0	2,200.0	2,202.3	2,202.3
Number of Hamlets (Specialized Municipalities & Municipal Districts Only)					
Length of all Open Roads Maintained (Kilometers)	98.45	96.36	96.36	95.45	94.44
Water Mains Length (Kilometers)	109.68	109.84	109.84	111.75	101.43
Wastewater Mains Length (Kilometers)	90.34	90.34	90.34	92.66	83.72
Storm Drainage Mains Length (Kilometers)	57.83	55.35	55.35	55.35	83.72
Number of Residences (Summer Villages Only)					
Number of Dwelling Units	6,267	6,059	6,059	6,011	5,393

lberta Government

Created on 5/3/2024 12:52:23PM

## Town of High River

	<u>2021</u>	<u>2020</u>	<u>2019</u>
Assets	• · • · • • • · · ·		
Cash and Temporary Investments	\$13,167,314	\$17,939,498	\$34,059,895
Taxes & Grants in Place of Taxes Receivable			
Current	700,700	767,764	676,090
Arrears	179,662	286,846	191,359
Allowance	(56,956)	(58,312)	(32,934)
Receivable From Other Governments	406,737	3,601,715	1,736,188
Loans Receivable	0	0	0
Trade and Other Receivables	3,488,363	2,863,507	3,269,426
Debt Charges Recoverable	0	0	0
Inventories Held for Resale		_	
Land	0	0	0
Other	0	0	0
Long Term Investments	56,525,161	55,626,586	0
Other Current Assets	0	0	52,025,961
Other Long Term Assets	0	0	0
Total Financial Assets —	\$74,410,981	\$81,027,604	\$91,925,985
Temporary Loans Payable	\$0	\$0	\$0
Payable to Other Governments	0	0	0
Accounts Payable & Accrued Liabilities	2,350,370	4,845,092	3,091,720
Deposit Liabilities	755,158	691,641	706,406
Deferred Revenue	30,004,477	39,800,593	60,387,059
Long Term Debt	6,593,490	7,565,265	8,509,001
Other Current Liabilities	773,225	0	0,000,001
Other Long Term Liabilities	0	0	0
	\$40,476,720		\$72,694,186
—	£22 024 264	\$28,125,013	¢10 221 700
Net Financial Assets (Net Debt)	\$33,934,261	\$20, 125,015	\$19,231,799
Non-Financial Assets			
Tangible Capital Assets	\$262,142,033	\$259,384,480	\$243,211,869
Inventory for Consumption	398,921	448,613	461,415
Prepaid Expenses	132,682	174,464	81,123
Total Non-Financial Assets	\$262,673,636	\$260,007,557	\$243,754,407
Accumulated Surplus	\$296,607,897	\$288,132,570	\$262,986,206

The Municipal Profiles are a compilation of statistical, financial, and other information about municipalities in the Province of Alberta. The information is based on reports submitted and data made available to Alberta Municipal Affairs as of today. The Ministry is not responsible for the accuracy of the information. Users are encouraged to verify the accuracy of the information contained in the Municipal Profiles before reliving on it

Municipal Code: 0148



Created on 5/3/2024 12:52:23PM

Town of High River		Μ	lunicipal Code: 0148
	<u>2021</u>	<u>2020</u>	<u>2019</u>
Accumulated Surplus			
Unrestricted Surplus	6,677,802	5,658,008	5,020,453
Restricted Surplus	34,381,552	30,655,347	23,262,885
Equity in Tangible Capital Assets	255,548,543	251,819,215	234,702,868

	<u>2021</u>	<u>2020</u>	<u>2019</u>
Debt Limit Information			
Debt limit	51,867,470	52,755,381	51,309,633
Actual debt	6,593,490	7,565,265	8,509,001
Debt servicing limit	8,644,578	8,792,564	8,551,606
Actual servicing	1,199,667	1,199,667	1,199,668
Education Taxes	5,561,349	5,717,090	5,704,459



# Property Tax Rates Profile

Created on 5/3/2024 12:53:37PM

# Town of High River

Municipal Code: 0148

### Property Tax Rates (expressed in mills)

2022	<u>Residential/</u> <u>Farmland</u>	<u>Non-Residential</u>
Municipal Tax Rate	6.4597	8.3976
Education - Alberta School Foundation Fund Tax Rate	2.4771	3.9638
Allowance For Non-Collection of Requisitioned Taxes	0	0
Seniors Lodge Accommodation Tax Rate	0.1097	0.1426

2021	<u>Residential/</u> <u>Farmland</u>	Non-Residential
Municipal Tax Rate	6.8025	8.8433
Education - Alberta School Foundation Fund Tax Rate	2.4878	4.2441
Allowance For Non-Collection of Requisitioned Taxes	0	0
Seniors Lodge Accommodation Tax Rate	0.1170	0.1521

2020	<u>Residential/</u> <u>Farmland</u>	Non-Residential
Municipal Tax Rate	6.8162	8.8611
Education - Alberta School Foundation Fund Tax Rate	2.6768	4.1156
Allowance For Non-Collection of Requisitioned Taxes	0	0
Seniors Lodge Accommodation Tax Rate	0.1187	0.1543

### **Assessment Profile**

1berta

Government

Created on 5/3/2024 12:55:04PM

Town of High River			Municipal Code: 0148
	<u>2024</u>	<u>2023</u>	<u>2022</u>
Equalized Assessment			
Residential	\$2,025,169,164	\$1,854,935,143	\$1,705,373,774
Farmland	486,600	487,100	487,600
Non-residential	316,443,881	312,106,536	311,746,501
Non-residential linear	18,296,900	17,442,820	16,678,150
Non-residential railway	0	0	0
Non-res. co-generating M&E	0	0	0
Machinery and equipment	121,710	114,830	114,480
Total =	\$2,360,518,255	\$2,185,086,429	\$2,034,400,505
Equalized municipal tax rates*	0	0	0.0071
* The formula is to divide prior year's Municipa	I Property Taxes by current	year's Total Equalized As	sessment
Assessment Statistics			
Total assessment services cost	\$0	\$0	\$0
Number of Asst. Complaints Heard by Assessment Review Board	0	0	0

Gove	rnment		Location and History Profile Created on 5/3/2024 12:47:21PM	
Town o	of Hinto	n		Municipal Code: 01
Location	Descriptio	n	View Location Map (url to the pdf location map)	
Twp	Rge	Mer	Longitude	Latitude
51	25	W5	117°35'	53°24'
Incorpora	ghbour: Ye	ſy		
Incorpora Municipal	ation Histor	r <b>y</b> Docume	nt <u>Search</u> (url to search results page of Annexation PDF's)	
Incorpora <u>Municipal</u> <u>Status</u> :	ation Histor Boundary Tow	r <b>y</b> Docume n	nt Search (url to search results page of Annexation PDF's) <u>Effective Date</u> :	,
Incorpora <u>Municipal</u> <u>Status</u> : <u>Authority</u>	tion Histor Boundary Tow : Ord	r <b>y</b> Docume n er in Cou	nt Search (url to search results page of Annexation PDF's) <u>Effective Date</u> : uncil 1661/58 <u>Authority Date</u> :	,
Incorpora <u>Municipal</u> <u>Status</u> : <u>Authority</u> <u>Gazette</u> :	tion Histor Boundary Tow <u>:</u> Ord Nov	r <b>y</b> Docume n er in Cou 29, 1958	nt Search (url to search results page of Annexation PDF's) Effective Date: Authority Date: 8, p. 1890	,
Incorpora <u>Municipal</u> <u>Status</u> : <u>Authority</u> <u>Gazette</u> :	tion Histor Boundary Tow <u>:</u> Ord Nov	r <b>y</b> Docume n er in Cou 29, 1958	nt Search (url to search results page of Annexation PDF's) <u>Effective Date</u> : uncil 1661/58 <u>Authority Date</u> :	,
Incorpora	tion Histor Boundary Tow <u>:</u> Ord Nov	r <b>y</b> Docume n er in Cou 29, 1958 ablished	nt Search (url to search results page of Annexation PDF's) Effective Date: Authority Date: 8, p. 1890	November 14, 1958
Incorpora <u>Municipal</u> <u>Status</u> : <u>Authority</u> <u>Gazette</u> : <u>Commen</u>	tion Histor Boundary Tow <u>c</u> : Ord Nov <u>ts</u> : Esta Tow	r <b>y</b> Docume n er in Cou 29, 1956 ablished n	nt Search (url to search results page of Annexation PDF's) Effective Date: uncil 1661/58 Authority Date: 8, p. 1890 as the Town of Hinton.	December 29, 1958 November 14, 1958 November 01, 1956 November 06, 1956
Incorpora <u>Municipal</u> <u>Status</u> : <u>Authority</u> <u>Gazette</u> : <u>Commen</u> <u>Status</u> :	tion Histor Boundary Tow <u>c</u> : Ord Nov <u>ts</u> : Esta Tow <u>c</u> : Ord	ry Docume n er in Cou 29, 1958 ablished n n er in Cou	nt Search (url to search results page of Annexation PDF's) uncil 1661/58 8, p. 1890 as the Town of Hinton. Effective Date: <u>Effective Date</u> : <u>Effective Date</u> :	November 14, 1958 November 01, 1956

The Municipal Profiles are a compilation of statistical, financial, and other information about municipalities in the Province of Alberta. The information is based on reports submitted and data made available to Alberta Municipal Affairs as of today. The Ministry is not responsible for the accuracy of the information. Users are encouraged to verify the accuracy of the information contained in the Municipal Profiles before relving on it



## **Contacts Profile**

Created on 5/3/2024 12:49:17PM

## Town of Hinton

# Web Site: www.hinton.ca

Email: jpanasiuk@hinton.ca

#### Hours of Operation: 8:00am-4:00pm Mon-Fri

Mavor

#### Nichol

Nicholas Nissen Email: mayornicholasnissen@hinton.ca

#### Councillors

Kristen Lee Chambers Albert Ostashek Trevor Lawrence Haas JoAnn (Jo) Race Ryan Maguhn Stuart Taylor

#### **Chief Administrative Officer**

Jordan Panasiuk Email: jpanasiuk@hinton.ca

### MLA & Constituency

Martin Long, West Yellowhead

The Municipal Profiles are a compilation of statistical, financial, and other information about municipalities in the Province of Alberta. The information is based on reports submitted and data made available to Alberta Municipal Affairs as of today. The Ministry is not responsible for the accuracy of the information. Users are encouraged to verify the accuracy of the information contained in the Municipal Profiles before relying on it

Municipal Code: 0151

2nd Floor, 131 Civic Centre Road Hinton, AB T7V 2E5 **Phone:** 780-865-6016 **Fax:** 780-865-5706



Statistics Profile Created on 5/3/2024 12:50:59PM

## Town of Hinton

Municipal Code:0151

### Membership in regional services commissions

(None)

	<u>2021</u>	<u>2020</u>	<u>2019</u>	<u>2018</u>	<u>2017</u>
Population			9,882	9,882	9,882
Total Full-Time Municipal Positions	96	103	104	104	103
Total Area of Municipality (Hectares)	3,312.0	3,312.0	3,312.0	3,314.4	3,314.4
Number of Hamlets (Specialized Municipalities & Municipal Districts Only)					
Length of all Open Roads Maintained (Kilometers)	98.94	105.00	105.00	105.00	105.00
Water Mains Length (Kilometers)	79.58	80.03	80.03	80.03	80.03
Wastewater Mains Length (Kilometers)	64.70	65.43	65.43	65.43	65.43
Storm Drainage Mains Length (Kilometers)	28.50	28.50	28.50	28.50	28.50
Number of Residences (Summer Villages Only)					
Number of Dwelling Units	3,937	3,937	3,936	4,344	4,344

berta Government

Municipal Code: 0151

Created on 5/3/2024 12:52:24PM

### Town of Hinton

	<u>2021</u>	<u>2020</u>	<u>2019</u>
Assets	<b>*</b> *****		
Cash and Temporary Investments	\$3,328,237	\$2,226,016	\$2,948,237
Taxes & Grants in Place of Taxes Receivable			
Current	372,346	578,560	506,038
Arrears	208,573	88,553	91,716
Allowance	(33,306)	0	0
Receivable From Other Governments	258,912	719,639	1,252,591
Loans Receivable	151,892	201,892	1,521,501
Trade and Other Receivables	1,632,129	1,568,038	2,124,860
Debt Charges Recoverable	0	0	0
Inventories Held for Resale			
Land	2,960	2,960	2,960
Other	0	0	0
Long Term Investments	16,983,828	13,361,765	9,040,940
Other Current Assets	0	0	0
Other Long Term Assets	0	0	0
Total Financial Assets <sup>—</sup>	\$22,905,571	\$18,747,423	\$17,488,843
Temporary Loans Payable	\$0	\$0	\$0
Payable to Other Governments	0	0	0
Accounts Payable & Accrued Liabilities	3,136,372	2,069,483	3,172,129
Deposit Liabilities	434,916	509,186	371,775
Deferred Revenue	3,058,843	2,410,713	885,256
Long Term Debt	4,716,771	4,494,227	5,611,100
Other Current Liabilities	0	0	0
Other Long Term Liabilities	146,095	138,240	88,543
Total Liabilities	\$11,492,997	\$9,621,849	\$10,128,803
Net Financial Assets (Net Debt)	\$11,412,574	\$9,125,574	\$7,360,040
Non-Financial Assets			
Tangible Capital Assets	\$152,978,171	\$152,711,862	\$153,284,995
Inventory for Consumption	300,249	310,536	284,284
Prepaid Expenses _	124,940	66,908	52,386
Total Non-Financial Assets	\$153,403,360	\$153,089,306	\$153,621,665
Accumulated Surplus	<u>\$164,815,934</u>	\$162,214,880	\$160,981,705



Created on 5/3/2024 12:52:24PM

Town of Hinton		Ν	Iunicipal Code: 0151
Accumulated Surplus	<u>2021</u>	<u>2020</u>	<u>2019</u>
Unrestricted Surplus	(793,663)	(685,231)	(594,923)
Restricted Surplus	16,188,552	13,413,861	12,552,536
Equity in Tangible Capital Assets	149,421,045	149,486,250	149,024,092

	<u>2021</u>	<u>2020</u>	<u>2019</u>
Debt Limit Information			
Debt limit	40,584,213	41,615,642	45,265,170
Actual debt	4,716,771	4,494,227	5,611,100
Debt servicing limit	6,764,036	6,935,940	7,544,195
Actual servicing	813,122	1,317,188	1,584,458
Education Taxes	4,773,429	4,092,881	4,350,768



# Property Tax Rates Profile

Created on 5/3/2024 12:53:38PM

## Town of Hinton

Municipal Code: 0151

### Property Tax Rates (expressed in mills)

2022	<u>Residential/</u> <u>Farmland</u>	<u>Non-Residential</u>
Municipal Tax Rate	5.5123	9.3709
Education - Alberta School Foundation Fund Tax Rate	2.5855	4.2006
Allowance For Non-Collection of Requisitioned Taxes	0	0
Seniors Lodge Accommodation Tax Rate	0.5197	0.5197

2021	<u>Residential/</u> <u>Farmland</u>	<u>Non-Residential</u>
Municipal Tax Rate	5.4578	9.2782
Education - Alberta School Foundation Fund Tax Rate	3.0588	3.8078
Allowance For Non-Collection of Requisitioned Taxes	0	0
Seniors Lodge Accommodation Tax Rate	0.4553	0

2020	<u>Residential/</u> <u>Farmland</u>	Non-Residential
Municipal Tax Rate	5.4117	9.1999
Education - Alberta School Foundation Fund Tax Rate	2.4646	2.7809
Allowance For Non-Collection of Requisitioned Taxes	0	0
Seniors Lodge Accommodation Tax Rate	0.4368	0.4368

1berta Government

### Assessment Profile

Created on 5/3/2024 12:55:04PM

Town of Hinton			Municipal Code: 0151
	<u>2024</u>	<u>2023</u>	<u>2022</u>
Equalized Assessment			
Residential	\$1,134,259,595	\$1,141,856,029	\$1,130,077,980
Farmland	5,600	5,600	5,590
Non-residential	425,154,420	401,339,231	396,222,799
Non-residential linear	37,236,430	35,864,840	35,403,090
Non-residential railway	0	0	0
Non-res. co-generating M&E	0	0	0
Machinery and equipment	293,712,470	280,830,080	276,031,150
Total	\$1,890,368,515	\$1,859,895,780	\$1,837,740,609
Equalized municipal tax rates*	0	0	0.0070
* The formula is to divide prior year's Municipa	al Property Taxes by current	t year's Total Equalized As	ssessment
Assessment Statistics			
Total assessment services cost	\$0	\$0	\$0
Number of Asst. Complaints Heard by Assessment Review Board	0	0	0

Gover	ertoj rnment		Location and History Pro Created on 5/3/2024 12:47:21P		
Town o	of Innisf	ail			Municipal Code: 01
Location I	Descriptio	n	View Location Map (url to the pdf	location map)	
Twp	Rge	Mer		Longitude	Latitude
35	28	W4		113°57'	52°2'
Incorpora	ghbour: Re	ry		re of Approvation RDE(a)	
Incorpora	tion Histo	ry	County <u>nt Search</u> (url to search results pag	e of Annexation PDF's)	
Incorpora	tion Histo	r <b>y</b> Docume		e of Annexation PDF's) <u>Effective Date</u> :	November 20, 1903
Incorpora <u>Municipal</u> <u>Status</u> : <u>Authority</u>	tion Histor Boundary Tow	<b>ry</b> <u>Docume</u> n clamatior	nt Search (url to search results pag		November 20, 1903 November 20, 1903
Incorpora <u>Municipal</u> <u>Status</u> : <u>Authority</u> <u>Gazette</u> :	tion Histor Boundary Tow : Prod Dec	<b>ry</b> Docume n clamatior 15, 1903	nt <u>Search</u> (url to search results pag n Order in Council 415/03 3, p. 6	Effective Date:	,
Incorpora <u>Municipal</u> <u>Status</u> : <u>Authority</u> <u>Gazette</u> :	tion Histor Boundary Tow : Prod Dec	<b>ry</b> Docume n clamatior 15, 1903	nt Search (url to search results pag	Effective Date:	,
Incorpora Municipal	tion Histor Boundary Tow : Prod Dec	r <b>y</b> Docume n clamatior 15, 1903 cted as th	nt <u>Search</u> (url to search results pag n Order in Council 415/03 3, p. 6	Effective Date:	,
Incorpora <u>Municipal</u> <u>Status</u> : <u>Authority</u> <u>Gazette</u> : <u>Comment</u>	tion Histor Boundary Tow r: Prod Dec ts: Ered Villa	r <b>y</b> Docume n clamatior 15, 1903 cted as th	nt Search (url to search results pag n Order in Council 415/03 3, p. 6 he Town of Innisfail.	Effective Date: Authority Date:	November 20, 1903
Incorpora <u>Municipal</u> <u>Status</u> : <u>Authority</u> <u>Gazette</u> : <u>Comment</u> <u>Status</u> :	tion Histor Boundary Tow <u>r</u> : Prod Dec <u>ts</u> : Ered Villa <u>r</u> : Ord	ry Docume n clamatior 15, 1903 cted as th	nt <u>Search</u> (url to search results pag n Order in Council 415/03 3, p. 6 he Town of Innisfail.	Effective Date: Authority Date: Effective Date:	November 20, 1903 December 15, 1899

The Municipal Profiles are a compilation of statistical, financial, and other information about municipalities in the Province of Alberta. The information is based on reports submitted and data made available to Alberta Municipal Affairs as of today. The Ministry is not responsible for the accuracy of the information. Users are encouraged to verify the accuracy of the information contained in the Municipal Profiles before relving on it



## **Contacts Profile**

Created on 5/3/2024 12:49:18PM

## Town of Innisfail

#### Web Site: www.innisfail.ca Email: reception@innisfail.ca

### Hours of Operation:

8:30am-4:30pm Mon-Fri

#### Mavor

Jean Barclay Email: mayor@innisfail.ca

#### Councillors

Gavin Bates	
Jason Damon Wayne Heista	

Dale Norman Dunham **Cindy Messaros** 

Don Harrison Janice Wing

#### **Chief Administrative Officer**

Todd Becker Email: todd.becker@innisfail.ca

#### **MLA & Constituency**

Honourable Devin Dreeshen, Innisfail-Sylvan Lake

The Municipal Profiles are a compilation of statistical, financial, and other information about municipalities in the Province of Alberta . The information is based on reports submitted and data made available to Alberta Municipal Affairs as of today. The Ministry is not responsible for the accuracy of the information. Users are encouraged to verify the accuracy of the information contained in the Municipal Profiles before relvina on it 1

Municipal Code: 0180

4943 - 53 Street Innisfail, AB T4G 1A1 Phone: 403-227-3376 Fax: 403-227-4045



### Statistics Profile Created on 5/3/2024 12:50:59PM

Town of Innisfail

Municipal Code:0180

### Membership in regional services commissions

Central Alberta Regional Waste Management Commission Mountain View Regional Water Services Commission

South Red Deer Regional Wastewater Commission

	<u>2021</u>	<u>2020</u>	<u>2019</u>	<u>2018</u>	<u>2017</u>
Population			7,847	7,847	7,847
Total Full-Time Municipal Positions	55	55	50	50	50
Total Area of Municipality (Hectares)	1,937.0	1,937.0	1,937.0	1,953.0	1,953.0
Number of Hamlets (Specialized Municipalities & Municipal Districts Only)					
Length of all Open Roads Maintained (Kilometers)	205.00	205.00	205.00	205.00	205.00
Water Mains Length (Kilometers)	62.68	62.68	62.64	62.51	62.51
Wastewater Mains Length (Kilometers)	59.66	59.66	59.66	59.54	59.54
Storm Drainage Mains Length (Kilometers)	36.39	36.39	35.77	35.19	35.19
Number of Residences (Summer Villages Only)					
Number of Dwelling Units	3,860	3,840	3,836	3,825	3,821

lberta Government

Created on 5/3/2024 12:52:24PM

## Town of Innisfail

	<u>2021</u>	<u>2020</u>	<u>2019</u>
Assets			
Cash and Temporary Investments	\$18,866,845	\$17,314,689	\$15,883,989
Taxes & Grants in Place of Taxes Receivable			
Current	159,735	223,707	192,242
Arrears	50,548	80,034	202,718
Allowance	0	0	0
Receivable From Other Governments	0	0	0
Loans Receivable	0	0	0
Trade and Other Receivables	3,677,847	3,621,873	2,209,675
Debt Charges Recoverable	0	0	0
Inventories Held for Resale			
Land	9,526,902	4,603,495	4,694,746
Other	0	0	0
Long Term Investments	0	0	0
Other Current Assets	0	0	0
Other Long Term Assets	0	0	0
Total Financial Assets	\$32,281,877	\$25,843,798	\$23,183,370
Liabilities			
Temporary Loans Payable	\$0	\$0	\$0
Payable to Other Governments	0	0	0
Accounts Payable & Accrued Liabilities	1,829,199	2,086,179	1,418,536
Deposit Liabilities	162,646	127,700	187,805
Deferred Revenue	2,556,099	2,430,846	896,474
Long Term Debt	0	0	100,900
Other Current Liabilities	0	0	0
Other Long Term Liabilities	0	0	0
Total Liabilities	\$4,547,944	\$4,644,725	\$2,603,715
Net Financial Assets (Net Debt)	\$27,733,933	\$21,199,073	\$20,579,655
Non-Financial Assets			
Tangible Capital Assets	\$85,567,990	\$90,973,996	\$89,656,145
Inventory for Consumption	0	0	0
Prepaid Expenses	36,546	18,827	218,617
Total Non-Financial Assets	\$85,604,536	\$90,992,823	\$89,874,762
Accumulated Surplus	\$113,338,469	\$112,191,896	\$110,454,417

The Municipal Profiles are a compilation of statistical, financial, and other information about municipalities in the Province of Alberta. The information is based on reports submitted and data made available to Alberta Municipal Affairs as of today. The Ministry is not responsible for the accuracy of the information. Users are encouraged to verify the accuracy of the information contained in the Municipal Profiles before reliving on it

Municipal Code: 0180



Created on 5/3/2024 12:52:24PM

Town of Innisfail		M	unicipal Code: 0180
	<u>2021</u>	<u>2020</u>	<u>2019</u>
Accumulated Surplus			
Unrestricted Surplus	8,818,799	3,886,514	4,464,234
Restricted Surplus	18,951,680	17,331,386	16,334,038
Equity in Tangible Capital Assets	85,567,990	90,973,996	89,656,145

	<u>2021</u>	<u>2020</u>	<u>2019</u>
Debt Limit Information			
Debt limit	28,277,939	27,334,644	36,944,275
Actual debt	0	0	100,900
Debt servicing limit	4,712,990	4,555,774	6,157,379
Actual servicing	0	0	110,990
Education Taxes	2,848,937	2,857,608	2,858,740



# Property Tax Rates Profile

Created on 5/3/2024 12:53:38PM

## Town of Innisfail

Municipal Code: 0180

### Property Tax Rates (expressed in mills)

2022	<u>Residential/</u> <u>Farmland</u>	<u>Non-Residential</u>
Municipal Tax Rate	6.7410	8.3177
Education - Alberta School Foundation Fund Tax Rate	2.6761	3.5016
Allowance For Non-Collection of Requisitioned Taxes	0	0
Seniors Lodge Accommodation Tax Rate	0.0195	0.0195

2021	<u>Residential/</u> <u>Farmland</u>	Non-Residential
Municipal Tax Rate	6.6088	8.1546
Education - Alberta School Foundation Fund Tax Rate	2.6592	3.7486
Allowance For Non-Collection of Requisitioned Taxes	0	0
Seniors Lodge Accommodation Tax Rate	0.0195	0.0195

2020	<u>Residential/</u> <u>Farmland</u>	Non-Residential
Municipal Tax Rate	6.6088	8.1546
Education - Alberta School Foundation Fund Tax Rate	2.6592	3.7486
Allowance For Non-Collection of Requisitioned Taxes	0	0
Seniors Lodge Accommodation Tax Rate	0.0195	0.0195

1berta Government

### Assessment Profile

Created on 5/3/2024 12:55:04PM

Town of Innisfail			Municipal Code: 0180
	<u>2024</u>	<u>2023</u>	<u>2022</u>
Equalized Assessment			
Residential	\$844,581,609	\$816,954,240	\$810,024,418
Farmland	422,920	422,920	428,670
Non-residential	244,303,955	225,633,660	219,868,335
Non-residential linear	37,681,130	35,084,860	34,842,540
Non-residential railway	0	0	0
Non-res. co-generating M&E	0	0	0
Machinery and equipment	63,115,550	57,196,340	57,551,640
Total =	\$1,190,105,164	\$1,135,292,020	\$1,122,715,603
Equalized municipal tax rates*	0	0	0.0069
* The formula is to divide prior year's Municipal	I Property Taxes by current	year's Total Equalized As	sessment
Assessment Statistics			
Total assessment services cost	\$0	\$0	\$0
Number of Asst. Complaints Heard by Assessment Review Board	0	0	0

Alb	rernment		ocation and History Profile reated on 5/3/2024 12:47:22PM		
Town	of Irrica	าล			Municipal Code: 01
Location	n Descriptio	n <u>V</u> i	iew Location Map (url to the pdf location map)		
Twp	Rge	Mer	Long	gitude	Latitude
27	26	W4	1	113°37'	51°19'
Incorpor	aighbour: Ro	ry		DE's)	
Incorpor	ration Histor	<b>y</b> Document (	County <u>Search</u> (url to search results page of Annexation Pl <u>Effective</u>	-	June 09, 2005
Incorpor Municipa	ration Histor al Boundary Tow	r <b>y</b> Document S	Search (url to search results page of Annexation Pl	<u>e Date</u> :	June 09, 2005 March 15, 2005
Incorpor <u>Municipa</u> <u>Status</u> :	ration Histor al Boundary Tow t <u>y</u> : Ord	r <b>y</b> Document s n er in Counc	Search (url to search results page of Annexation Pl Effective Sil 142/2005 <u>Authority</u>	<u>e Date</u> : y Date:	March 15, 2005
Incorpor <u>Municipa</u> <u>Status</u> : <u>Authorit</u>	ration Histor al Boundary Tow t <u>y</u> : Ord : n <u>ts</u> : Cha	ry Document s n er in Counc nges the st	Search (url to search results page of Annexation Pl	<u>e Date</u> : y Date:	March 15, 2005
Incorpor <u>Municipa</u> <u>Status</u> : <u>Authorit</u> <u>Gazette</u> :	ration Histor al Boundary Tow t <u>y</u> : Ord : n <u>ts</u> : Cha	ry Document S n er in Counc nges the st ne of the Vill	Search (url to search results page of Annexation Pl Effective Muthority atus of the Village of Irricana from a village to a tow	<u>• Date</u> : <u>y Date</u> : vn , and ch	March 15, 2005
Incorpor <u>Municipa</u> <u>Status</u> : <u>Authorit</u> <u>Gazette</u> : <u>Commer</u>	ration Histor al Boundary Tow t <u>y</u> : Ord : nts: Cha nam Villa	ry Document S n er in Counc nges the st ne of the Vill	Search (url to search results page of Annexation Pl Effective Authority atus of the Village of Irricana from a village to a tow lage of Irricana to the "Town of Irricana".	<u>Date</u> : y Date: vn, and ch	March 15, 2005 anges the
Incorpor <u>Municipa</u> <u>Status</u> : <u>Authorit</u> <u>Gazette</u> : <u>Commen</u> <u>Status</u> :	ration Histor al Boundary Tow t <u>v</u> : Ord : <u>nts</u> : Cha nam Villa t <u>v</u> : Ord : Jun	ry Document S n er in Counc nges the st ne of the Vill nge er in Counc 30, 1911, p	Search (url to search results page of Annexation Plants)         Effective         Sil 142/2005         Status of the Village of Irricana from a village to a tow lage of Irricana to the "Town of Irricana".         Effective         Sil 456/11	<u>Date</u> : y Date: vn, and ch	March 15, 2005 anges the June 09, 1911



## **Contacts Profile**

Created on 5/3/2024 12:49:18PM

## Town of Irricana

Web Site: townofirricana.ca Email: irricana@irricana.com

## Hours of Operation:

8:30am-4:30pm Mon-Fri

#### Mayor Jim Bryson Email: jbryson@irricana.com

Councillors

Nathanial Fleming Julie Sim

Lisa McAree

Kim Schmaltz

#### **Chief Administrative Officer**

Doug Hafichuk Email: dhafichuk@irricana.com

#### MLA & Constituency

Honourable Nathan Cooper, Olds-Didsbury-Three Hills

The Municipal Profiles are a compilation of statistical, financial, and other information about municipalities in the Province of Alberta. The information is based on reports submitted and data made available to Alberta Municipal Affairs as of today. The Ministry is not responsible for the accuracy of the information. Users are encouraged to verify the accuracy of the information contained in the Municipal Profiles before relying on it

Municipal Code: 0183

PO Box 100 Irricana, AB T0M 1B0 Phone: 403-935-4672 Fax: 403-935-4670



# Statistics Profile

Created on 5/3/2024 12:50:59PM

## Town of Irricana

Municipal Code:0183

### Membership in regional services commissions

Aqua 7 Regional Water Commission

	<u>2021</u>	<u>2020</u>	<u>2019</u>	<u>2018</u>	<u>2017</u>
Population			1,216	1,216	1,216
Total Full-Time Municipal Positions	7	7	6	8	8
Total Area of Municipality (Hectares)	322.0	322.0	322.0	273.0	273.0
Number of Hamlets (Specialized Municipalities & Municipal Districts Only)					
Length of all Open Roads Maintained (Kilometers)	21.00	21.00	21.00	21.00	21.00
Water Mains Length (Kilometers)	12.00	12.00	12.00	12.00	12.00
Wastewater Mains Length (Kilometers)	11.00	11.00	11.00	11.00	11.00
Storm Drainage Mains Length (Kilometers)	2.50	2.50	2.50	2.50	2.50
Number of Residences (Summer Villages Only)					
Number of Dwelling Units	505	505	505	505	492

honta

Created on 5/3/2024 12:52:24PM

### Town of Irricana

<u>2021</u> 2020 <u>2019</u> Assets \$796,080 \$843,462 \$982,087 Cash and Temporary Investments Taxes & Grants in Place of Taxes Receivable 79,986 Current 111.634 120,853 Arrears 14,327 0 13,731 0 0 0 Allowance 1,036,916 37,406 **Receivable From Other Governments** 949,116 0 Loans Receivable 0 0 107,801 Trade and Other Receivables 115,455 711,403 **Debt Charges Recoverable** 0 0 0 Inventories Held for Resale Land 578,354 578,354 578,353 Other 0 0 0 0 0 0 Long Term Investments 0 0 0 Other Current Assets 0 0 0 Other Long Term Assets **Total Financial Assets** \$2,743,319 \$2,606,791 \$2,305,208 Liabilities \$0 \$0 \$0 **Temporary Loans Payable** Payable to Other Governments 0 0 0 183.235 355,906 132,924 Accounts Payable & Accrued Liabilities **Deposit Liabilities** 119,066 43,263 100,459 **Deferred Revenue** 1,621,797 1,525,729 988,757 Long Term Debt 545,340 613.782 679,327 Other Current Liabilities 0 0 0 0 0 0 Other Long Term Liabilities **Total Liabilities** \$2,538,680 \$1,901,467 \$2,469,438 \$273,881 \$68,111 \$403,741 Net Financial Assets (Net Debt) **Non-Financial Assets Tangible Capital Assets** \$9,926,880 \$10,171,478 \$10,458,600 Inventory for Consumption 0 0 0 13,819 Prepaid Expenses 35,156 13,819 **Total Non-Financial Assets** \$9,962,036 \$10,185,297 \$10,472,419 **Accumulated Surplus** \$10,235,917 \$10,253,408 \$10,876,160

The Municipal Profiles are a compilation of statistical, financial, and other information about municipalities in the Province of Alberta. The information is based on reports submitted and data made available to Alberta Municipal Affairs as of today. The Ministry is not responsible for the accuracy of the information. Users are encouraged to verify the accuracy of the information contained in the Municipal Profiles before relving on it

Municipal Code: 0183



Created on 5/3/2024 12:52:24PM

Town of Irricana		Μι	unicipal Code: 0183
	<u>2021</u>	<u>2020</u>	<u>2019</u>
Accumulated Surplus			
Unrestricted Surplus	40,961	(162,865)	194,755
Restricted Surplus	474,192	474,192	474,192
Equity in Tangible Capital Assets	9,720,764	9,942,081	10,207,213

	<u>2021</u>	<u>2020</u>	<u>2019</u>
Debt Limit Information			
Debt limit	2,908,047	2,799,848	3,190,833
Actual debt	545,340	613,782	679,327
Debt servicing limit	484,674	466,641	531,806
Actual servicing	94,760	94,760	94,760
Education Taxes	339,324	344,833	350,705



# Property Tax Rates Profile

Created on 5/3/2024 12:53:38PM

# Town of Irricana

Municipal Code: 0183

### Property Tax Rates (expressed in mills)

2022	<u>Residential/</u> <u>Farmland</u>	<u>Non-Residential</u>
Municipal Tax Rate	8.7466	8.6118
Education - Alberta School Foundation Fund Tax Rate	2.6500	3.9000
Allowance For Non-Collection of Requisitioned Taxes	0	0
Seniors Lodge Accommodation Tax Rate	0.0540	0.0540

2021	<u>Residential/</u> <u>Farmland</u>	<u>Non-Residential</u>
Municipal Tax Rate	8.5945	9.0945
Education - Alberta School Foundation Fund Tax Rate	2.5600	3.7600
Allowance For Non-Collection of Requisitioned Taxes	0	0
Seniors Lodge Accommodation Tax Rate	0.0542	0.0542

2020	<u>Residential/</u> <u>Farmland</u>	Non-Residential
Municipal Tax Rate	8.0272	9.1970
Education - Alberta School Foundation Fund Tax Rate	2.5600	3.7600
Allowance For Non-Collection of Requisitioned Taxes	0	0
Seniors Lodge Accommodation Tax Rate	0.0380	0.0380

1berta Government

### Assessment Profile

Created on 5/3/2024 12:55:05PM

Town of Irricana			Municipal Code: 0183
	<u>2024</u>	<u>2023</u>	<u>2022</u>
Equalized Assessment			
Residential	\$131,100,867	\$125,073,462	\$120,409,156
Farmland	64,000	64,110	64,380
Non-residential	6,472,880	6,116,248	5,810,493
Non-residential linear	1,896,840	1,754,970	1,706,050
Non-residential railway	0	0	0
Non-res. co-generating M&E	0	0	0
Machinery and equipment	0	0	0
Total =	\$139,534,587	\$133,008,790	\$127,990,079
Equalized municipal tax rates*	0	0	0.0083
* The formula is to divide prior year's Municipal		-	
Assessment Statistics			
Total assessment services cost	\$0	\$0	\$0
Number of Asst. Complaints Heard by Assessment Review Board	0	0	0

Gover	rnment		Location and History Pro Created on 5/3/2024 12:47:22P		
Town c	of Killarr	ו			Municipal Code: 01
Location [	Descriptio	ı	View Location Map (url to the pdf	location map)	
Twp	Rge	Mer		Longitude	Latitude
44	13	W4		111°51'	52°47'
Incorpora	ghbour: Fla	у			
Incorpora	tion Histor	у	county <u>nt Search</u> (url to search results pag	e of Annexation PDF's)	
Incorpora	tion Histor	<b>'y</b> Docume		e of Annexation PDF's) <u>Effective Date</u> :	May 01, 1965
Incorpora <u>Municipal</u> <u>Status</u> :	tion Histor Boundary Tow	<b>'y</b> Docume n			May 01, 1965 April 05, 1965
Incorpora <u>Municipal</u> <u>Status</u> : <u>Authority</u>	tion Histor Boundary Tow : Orde Apr	<b>y</b> Docume n er in Cou 30, 1965	nt <u>Search</u> (url to search results pag uncil 603/65 5, p. 901	Effective Date:	•
Incorpora <u>Municipal</u> <u>Status</u> : <u>Authority</u> <u>Gazette</u> :	tion Histor Boundary Tow : Orde Apr	<b>y</b> Docume n er in Cou 30, 1965	nt Search (url to search results pag uncil 603/65	Effective Date:	•
Incorpora Municipal	tion Histor Boundary Tow : Orde Apr	<b>y</b> Docume n er in Cou 30, 1965 ned as t	nt <u>Search</u> (url to search results pag uncil 603/65 5, p. 901	Effective Date:	•
Incorpora <u>Municipal</u> <u>Status</u> : <u>Authority</u> <u>Gazette</u> : <u>Comment</u>	tion Histor Boundary Tow : Orde Apr ts: Forr Villa	y Docume n er in Cou 30, 1965 ned as t	nt <u>Search</u> (url to search results pag uncil 603/65 5, p. 901	Effective Date: Authority Date:	April 05, 1965
Incorpora <u>Municipal</u> <u>Status</u> : <u>Authority</u> <u>Gazette</u> : <u>Comment</u> <u>Status</u> :	tion Histor Boundary Tow : Orde Apr ts: Forr Villa : Orde	y Docume n er in Cou 30, 1965 ned as t	nt <u>Search</u> (url to search results pag uncil 603/65 5, p. 901 he Town of Killam.	Effective Date: Authority Date: Effective Date:	April 05, 1965 December 29, 1906

The Municipal Profiles are a compilation of statistical, financial, and other information about municipalities in the Province of Alberta. The information is based on reports submitted and data made available to Alberta Municipal Affairs as of today. The Ministry is not responsible for the accuracy of the information. Users are encouraged to verify the accuracy of the information contained in the Municipal Profiles before relving on it



### **Contacts Profile**

Created on 5/3/2024 12:49:18PM

### Town of Killam

Web Site: <u>www.town.killam.ab.ca</u> Email: tkillam@telusplanet.net

#### Hours of Operation:

8:30am-4:00pm Mon-Fri

CEO

Vacant Email:

#### Councillors

Leslie Fee Vacant

Kevin Kinzer

Brenda McDermott

#### **Chief Administrative Officer**

Kimberly Borgel Email: cao@town.killam.ab.ca

#### **MLA & Constituency**

Jackie Lovely, Camrose

The Municipal Profiles are a compilation of statistical, financial, and other information about municipalities in the Province of Alberta. The information is based on reports submitted and data made available to Alberta Municipal Affairs as of today. The Ministry is not responsible for the accuracy of the information. Users are encouraged to verify the accuracy of the information contained in the Municipal Profiles before relying on it

Municipal Code: 0188

PO Box 189 Killam, AB T0B 2L0 Phone: 780-385-3977 Fax: 780-385-2120



Statistics Profile Created on 5/3/2024 12:51:00PM

# Town of Killam

Municipal Code:0188

#### Membership in regional services commissions

(None)

	<u>2021</u>	<u>2020</u>	<u>2019</u>	<u>2018</u>	<u>2017</u>
Population			989	989	989
Total Full-Time Municipal Positions	7	8	8	8	8
Total Area of Municipality (Hectares)	601.0	601.0	601.0	594.0	594.0
Number of Hamlets (Specialized Municipalities & Municipal Districts Only)					
Length of all Open Roads Maintained (Kilometers)	25.60	25.60	25.60	25.60	25.60
Water Mains Length (Kilometers)	14.20	14.20	14.20	14.20	14.20
Wastewater Mains Length (Kilometers)	9.80	9.80	9.80	9.80	9.80
Storm Drainage Mains Length (Kilometers)	3.00	3.00	3.00	3.00	3.00
Number of Residences (Summer Villages Only)					
Number of Dwelling Units	430	430	430	430	430

lberta Government

Municipal Code: 0188

Created on 5/3/2024 12:52:24PM

### Town of Killam

	<u>2021</u>	<u>2020</u>	<u>2019</u>
Assets		<b>*</b> ~~~~	
Cash and Temporary Investments	\$1,552,339	\$928,985	\$1,032,370
Taxes & Grants in Place of Taxes Receivable	05 750	40.407	17 004
Current	35,756	48,187	47,661
Arrears	15,501	27,387	21,517
Allowance	0	0	0
Receivable From Other Governments	353,585	467,778	355,783
Loans Receivable	57,403	0	0
Trade and Other Receivables	289,724	232,200	227,255
Debt Charges Recoverable	0	77,136	105,399
Inventories Held for Resale			
Land	682,384	749,918	765,647
Other	8,741	0	0
Long Term Investments	0	0	0
Other Current Assets	0	0	0
Other Long Term Assets	43,717	29,246	29,877
Total Financial Assets —	\$3,039,150	\$2,560,837	\$2,585,509
	\$0	\$0	\$0
Temporary Loans Payable Payable to Other Governments	ФФ 0	ψ0 0	ψ0 0
-	· ·	-	-
Accounts Payable & Accrued Liabilities	237,035	179,445	187,188
Deposit Liabilities	3,612	2,722	74,704
Deferred Revenue	540,639	533,795	679,720
Long Term Debt	750,259	904,467	1,069,406
Other Current Liabilities	0	0	0
Other Long Term Liabilities	0	0	0
Total Liabilities	\$1,531,545	\$1,620,429	\$2,011,018
Net Financial Assets (Net Debt)	\$1,507,605	\$940,408	\$574,491
Non-Financial Assets			
Tangible Capital Assets	\$8,544,771	\$8,104,690	\$7,917,610
Inventory for Consumption	0	0	0
Prepaid Expenses	6,807	0	0
Total Non-Financial Assets	\$8,551,578	\$8,104,690	\$7,917,610
Accumulated Surplus	\$10,059,183	\$9,045,098	\$8,492,101



Created on 5/3/2024 12:52:24PM

Town of Killam		Mu	nicipal Code: 0188
	<u>2021</u>	<u>2020</u>	<u>2019</u>
Accumulated Surplus			
Unrestricted Surplus	663,508	434,779	351,099
Restricted Surplus	1,272,342	1,026,415	846,507
Equity in Tangible Capital Assets	8,123,333	7,583,904	7,294,495

	<u>2021</u>	<u>2020</u>	<u>2019</u>
Debt Limit Information			
Debt limit	4,477,083	4,497,810	4,325,111
Actual debt	750,259	904,467	1,069,406
Debt servicing limit	746,181	749,635	720,852
Actual servicing	168,490	177,634	190,673
Education Taxes	277,527	278,131	278,550



# Property Tax Rates Profile

Created on 5/3/2024 12:53:38PM

# Town of Killam

Municipal Code: 0188

### Property Tax Rates (expressed in mills)

2022	<u>Residential/</u> <u>Farmland</u>	<u>Non-Residential</u>
Municipal Tax Rate	8.7804	17.4857
Education - Alberta School Foundation Fund Tax Rate	2.6786	3.8516
Allowance For Non-Collection of Requisitioned Taxes	0	0
Seniors Lodge Accommodation Tax Rate	0.1328	0.1328

2021	<u>Residential/</u> <u>Farmland</u>	<u>Non-Residential</u>
Municipal Tax Rate	8.9371	17.0648
Education - Alberta School Foundation Fund Tax Rate	2.6380	4.1391
Allowance For Non-Collection of Requisitioned Taxes	0	0
Seniors Lodge Accommodation Tax Rate	0.1087	0.1087

2020	<u>Residential/</u> <u>Farmland</u>	Non-Residential
Municipal Tax Rate	8.5091	16.0896
Education - Alberta School Foundation Fund Tax Rate	2.5054	4.0644
Allowance For Non-Collection of Requisitioned Taxes	0	0
Seniors Lodge Accommodation Tax Rate	0.1322	0.1322

1berta Government

### Assessment Profile

Created on 5/3/2024 12:55:05PM

Town of Killam		1	Municipal Code: 0188
	<u>2024</u>	<u>2023</u>	<u>2022</u>
Equalized Assessment			
Residential	\$71,943,089	\$71,177,205	\$70,834,084
Farmland	134,690	134,690	134,690
Non-residential	21,220,740	21,014,581	20,242,965
Non-residential linear	2,122,200	1,976,850	1,916,300
Non-residential railway	0	0	0
Non-res. co-generating M&E	0	0	0
Machinery and equipment	0	0	0
Total =	\$95,420,719	\$94,303,326	\$93,128,039
Equalized municipal tax rates*	0	0	0.0112
* The formula is to divide prior year's Municipal	Property Taxes by current y	ear's Total Equalized Ass	essment
Assessment Statistics			
Total assessment services cost	\$0	\$0	\$0
Number of Asst. Complaints Heard by Assessment Review Board	0	0	0

Gover	nment	Create	ed on 5/3/2024 12:47:22PM	
Town o	of Lamo	nt		Municipal Code: 0
Location D	Descriptio	n <u>View</u>	<u>Location Map</u> (url to the pdf location map)	
Twp	Rge	Mer	Longitud	de Latitude
55	19	W4	112°4	48' 53°46'
Incorporat	tion Histor	•	ch (url to search results page of Appendion PDE's	5)
Incorporat Municipal	tion Histor Boundary	<b>y</b> Document Sear	ch (url to search results page of Annexation PDF's	
Incorporat Municipal <u>Status</u> :	tion Histor Boundary Tow	<b>y</b> Document Sear n	Effective Dat	<u>te</u> : May 31, 196
Incorporat <u>Municipal</u> <u>Status</u> : <u>Authority</u> :	tion Histor Boundary Tow : Ord	<b>y</b> Document Sear n er in Council 98	6/68 Effective Dat	<u>te</u> : May 31, 196
Incorporat Municipal Status: Authority: Gazette:	tion Histor Boundary Tow : Orde Jun	<b>y</b> Document Sear n	6/68 <u>Authority Da</u> 38	<u>te</u> : May 31, 196
Incorporat Municipal Status: Authority: Gazette:	tion Histor Boundary Tow : Orde Jun	<b>y</b> Document Sear n er in Council 98 15, 1968, p. 14	6/68 <u>Authority Da</u> 38	<u>te</u> : May 31, 196
Incorporat <u>Municipal</u> <u>Status</u> : <u>Authority</u> :	tion Histor Boundary Tow : Orde Jun	<b>y</b> Document Sear n er in Council 98 15, 1968, p. 14 ned as the Town	6/68 <u>Authority Da</u> 38	t <u>e:</u> May 31, 196 t <u>te</u> : May 28, 196
Incorporat <u>Municipal</u> <u>Status</u> : <u>Authority</u> : <u>Gazette</u> : <u>Comment</u>	tion Histor Boundary Tow : Orde Jun <u>s</u> : Forr Villa	<b>y</b> Document Sear n er in Council 98 15, 1968, p. 14 ned as the Town	6/68 <u>Authority Da</u> 38 n of Lamont.	t <u>e:</u> May 31, 196 <u>tte:</u> May 28, 196 <u>tte:</u> June 14, 191
Incorporat Municipal Status: Authority: Gazette: Comment Status:	tion Histor Boundary Tow : Ordu Jun <u>s</u> : Forr Villa : Ordu Jun	<b>y</b> Document Sear n er in Council 98 15, 1968, p. 14 ned as the Town	6/68 <u>Authority Da</u> 38 n of Lamont. <u>Effective Dat</u> <u>Authority Da</u>	t <u>e:</u> May 31, 196 <u>tte:</u> May 28, 196 <u>tte:</u> June 14, 191

The Municipal Profiles are a compilation of statistical, financial, and other information about municipalities in the Province of Alberta. The information is based on reports submitted and data made available to Alberta Municipal Affairs as of today. The Ministry is not responsible for the accuracy of the information. Users are encouraged to verify the accuracy of the information contained in the Municipal Profiles before relving on it



# **Contacts Profile**

Created on 5/3/2024 12:49:19PM

# Town of Lamont

#### Web Site: <u>www.lamont.ca</u> Email: general@lamont.ca

### Hours of Operation: 8:30am-4:00pm Mon-Fri

Mayor Kirk Perrin Email: kirk.p@lamont.ca

#### Councillors

Jody Foulds Perry Koroluk Al Harvey Linda Sieker Colleen Holowaychuk David Taylor

#### Interim Chief Administrative Officer

Tyler Edworthy Email: tyler.e@lamont.ca

#### MLA & Constituency

Honourable Jackie Armstrong-Homeniuk, Fort Saskatchewan-Vegreville

The Municipal Profiles are a compilation of statistical, financial, and other information about municipalities in the Province of Alberta. The information is based on reports submitted and data made available to Alberta Municipal Affairs as of today. The Ministry is not responsible for the accuracy of the information. Users are encouraged to verify the accuracy of the information contained in the Municipal Profiles before relying on it

Municipal Code: 0197

PO Bag 330 Lamont, AB T0B 2R0 Phone: 780-895-2010 Fax: 780-895-2595



# Statistics Profile

Created on 5/3/2024 12:51:00PM

### Town of Lamont

Municipal Code:0197

#### Membership in regional services commissions

John S. Batiuk Regional Water Commission

St. Michael Regional Solid Waste Commission

	<u>2021</u>	<u>2020</u>	<u>2019</u>	<u>2018</u>	<u>2017</u>
Population			1,774	1,774	1,774
Total Full-Time Municipal Positions	14	14	13	13	13
Total Area of Municipality (Hectares)	921.0	921.0	921.0	910.0	910.0
Number of Hamlets (Specialized Municipalities & Municipal Districts Only)					
Length of all Open Roads Maintained (Kilometers)	20.00	20.00	20.00	20.00	20.00
Water Mains Length (Kilometers)	15.00	15.00	15.00	15.00	15.00
Wastewater Mains Length (Kilometers)	16.00	16.00	16.00	16.00	16.00
Storm Drainage Mains Length (Kilometers)	2.00	2.00	2.00	2.00	2.00
Number of Residences (Summer Villages Only)					
Number of Dwelling Units	718	718	718	718	715

lberta Government

Municipal Code: 0197

Created on 5/3/2024 12:52:25PM

# Town of Lamont

Accesto	<u>2021</u>	<u>2020</u>	<u>2019</u>
Assets	ф <u>г 007 404</u>		¢4.004.000
Cash and Temporary Investments	\$5,867,161	\$5,060,767	\$4,961,890
Taxes & Grants in Place of Taxes Receivable	02.924	70.069	140.076
Current	92,834	72,068	142,276
Arrears	104,991 (46,172)	145,255 (137,264)	66,717 (131,130)
Allowance Receivable From Other Governments	43,403	216,158	(131,130) 28,421
Loans Receivable	43,403	210,130	20,421
Trade and Other Receivables	231,209	373,775	414,117
Debt Charges Recoverable	0	0	0
Inventories Held for Resale	0	Ŭ	0
Land	0	0	118,000
Other	0	0	0
Long Term Investments	0	0	0
Other Current Assets	0	0	0
Other Long Term Assets	0	0	0
Total Financial Assets	\$6,293,426	\$5,730,759	\$5,600,291
Liabilities —			
Temporary Loans Payable	\$0	\$0	\$0
Payable to Other Governments	0	0	0
Accounts Payable & Accrued Liabilities	252,777	173,296	265,727
Deposit Liabilities	495,278	491,929	488,715
Deferred Revenue	64,784	325,591	51,273
Long Term Debt	1,042,881	1,143,022	1,239,530
Other Current Liabilities	0	0	0
Other Long Term Liabilities	0	0	0
Total Liabilities	\$1,855,720	\$2,133,838	\$2,045,245
Net Financial Assets (Net Debt)	\$4,437,706	\$3,596,921	\$3,555,046
Non-Financial Assets			
Tangible Capital Assets	\$18,048,721	\$18,391,599	\$18,410,094
Inventory for Consumption	500	500	500
Prepaid Expenses	0	2,735	1,754
Total Non-Financial Assets	\$18,049,221	\$18,394,834	\$18,412,348
Accumulated Surplus	\$22,486,927	\$21,991,755	\$21,967,394



Created on 5/3/2024 12:52:25PM

Town of Lamont	Μι	inicipal Code: 0197	
	<u>2021</u>	<u>2020</u>	<u>2019</u>
Accumulated Surplus			
Unrestricted Surplus	2,924,191	2,248,237	2,162,743
Restricted Surplus	2,556,896	2,494,941	2,634,087
Equity in Tangible Capital Assets	17,005,840	17,248,577	17,170,564

	<u>2021</u>	<u>2020</u>	<u>2019</u>
Debt Limit Information			
Debt limit	5,574,978	5,324,825	5,473,404
Actual debt	1,042,881	1,143,022	1,239,530
Debt servicing limit	929,163	887,471	912,234
Actual servicing	145,102	145,102	145,102
Education Taxes	465,492	481,526	492,563



# Property Tax Rates Profile

Created on 5/3/2024 12:53:38PM

# Town of Lamont

Municipal Code: 0197

### Property Tax Rates (expressed in mills)

2022	<u>Residential/</u> <u>Farmland</u>	<u>Non-Residential</u>
Municipal Tax Rate	11.2875	13.8222
Education - Alberta School Foundation Fund Tax Rate	2.6546	4.4692
Allowance For Non-Collection of Requisitioned Taxes	0	0
Seniors Lodge Accommodation Tax Rate	0.4192	0.4192

2021	<u>Residential/</u> <u>Farmland</u>	<u>Non-Residential</u>
Municipal Tax Rate	10.7051	13.4632
Education - Alberta School Foundation Fund Tax Rate	2.7042	4.1282
Allowance For Non-Collection of Requisitioned Taxes	0	0
Seniors Lodge Accommodation Tax Rate	0.3996	0.3996

2020	<u>Residential/</u> <u>Farmland</u>	Non-Residential
Municipal Tax Rate	10.4635	13.2161
Education - Alberta School Foundation Fund Tax Rate	2.6931	3.3097
Allowance For Non-Collection of Requisitioned Taxes	0	0
Seniors Lodge Accommodation Tax Rate	0.3991	0.3991

1berta Government

### Assessment Profile

Created on 5/3/2024 12:55:05PM

Town of Lamont			Municipal Code: 0197
	<u>2024</u>	<u>2023</u>	<u>2022</u>
Equalized Assessment			
Residential	\$136,015,666	\$135,961,183	\$133,364,277
Farmland	198,000	198,000	198,000
Non-residential	24,770,711	23,955,340	24,301,368
Non-residential linear	3,012,710	2,766,560	2,986,220
Non-residential railway	0	0	0
Non-res. co-generating M&E	0	0	0
Machinery and equipment	211,820	202,860	366,940
Total =	\$164,208,907	\$163,083,943	\$161,216,805
Equalized municipal tax rates*	0	0	0.0112
• * The formula is to divide prior year's Municipal		year's Total Equalized Ass	essment
Assessment Statistics			
Total assessment services cost	\$0	\$0	\$0
Number of Asst. Complaints Heard by Assessment Review Board	0	0	0

Gove	erta I		Location and History Profile Created on 5/3/2024 12:47:23PM	
Town	of Legal			Municipal Code: 02
Location	Descriptio	n	View Location Map (url to the pdf location map)	
Twp	Rge	Mer	Longitude	Latitude
57	25	W4	113°35'	53°57'
Incorpora	ghbour: St	ry		
Incorpora	ation Histor	ry	County <u>Int Search</u> (url to search results page of Annexation PDF's)	
Incorpora Municipa	ation Histor	r <b>y</b> Documer		January 01, 1998
Incorpora Municipa <u>Status</u> :	ation Histor Boundary Tow	r <b>y</b> Documer n	nt <u>Search</u> (url to search results page of Annexation PDF's)	January 01, 1998 October 28, 1997
Incorpora <u>Municipa</u> <u>Status</u> : <u>Authority</u>	ation Histor I Boundary Tow <u>/</u> : Ord Nov	r <b>y</b> Documer n er in Cou . 29, 199	nt Search (url to search results page of Annexation PDF's) Effective Date: Authority Date: 7, p. 2369	2
Incorpora <u>Municipa</u> <u>Status</u> : <u>Authority</u> <u>Gazette</u> :	ation Histor I Boundary Tow <u>(</u> : Ord Nov	r <b>y</b> Documer n er in Cou . 29, 199	nt Search (url to search results page of Annexation PDF's) Effective Date: Authority Date:	2
Incorpora <u>Municipa</u> <u>Status</u> : <u>Authority</u> <u>Gazette</u> : <u>Commen</u>	ation Histor I Boundary Tow <u>(</u> : Ord Nov	r <b>y</b> Documer n er in Cou . 29, 199 prporated	nt Search (url to search results page of Annexation PDF's) Effective Date: Authority Date: 7, p. 2369	
Incorpora	ation Histor I Boundary Tow Tow <u>ts</u> : Ord Nov <u>ts</u> : Incc	r <b>y</b> Documer n er in Cou . 29, 199 prporated	nt Search (url to search results page of Annexation PDF's) Effective Date: Authority Date: 7, p. 2369 as the Town of Legal. Effective Date: Effective Date:	October 28, 1997
Incorpora Municipa Status: Authority Gazette: Commen Status:	ation Histor I Boundary Tow <u>(</u> : Ord Nov <u>(ts</u> : Inco Villa <u>(</u> : Mini	ry Documer n er in Cou . 29, 199 rporated	nt Search (url to search results page of Annexation PDF's) Effective Date: Authority Date: 7, p. 2369 as the Town of Legal. Effective Date: Effective Date:	October 28, 1997 February 20, 1914

The Municipal Profiles are a compilation of statistical, financial, and other information about municipalities in the Province of Alberta. The information is based on reports submitted and data made available to Alberta Municipal Affairs as of today. The Ministry is not responsible for the accuracy of the information. Users are encouraged to verify the accuracy of the information contained in the Municipal Profiles before relving on it



### **Contacts Profile**

Created on 5/3/2024 12:49:19PM

# Town of Legal

### Web Site: www.legal.ca

#### Email: main@legal.ca

#### Hours of Operation:

8:30am-4:30pm Mon-Fri

#### Mayor

Trina Jones Email: tjones@legal.ca

#### Councillors

Andy Beaton Carol Tremblay Pat Hills

Fred Malott

#### **Chief Administrative Officer**

Robert Proulx Email: rproulx@legal.ca

#### **MLA & Constituency**

Honourable Dale Nally, Morinville-St. Albert

The Municipal Profiles are a compilation of statistical, financial, and other information about municipalities in the Province of Alberta. The information is based on reports submitted and data made available to Alberta Municipal Affairs as of today. The Ministry is not responsible for the accuracy of the information. Users are encouraged to verify the accuracy of the information contained in the Municipal Profiles before relying on it

Municipal Code: 0202

PO Box 390 Legal, AB T0G 1L0 Phone: 780-961-3773 Fax: 780-961-4133



### Statistics Profile Created on 5/3/2024 12:51:00PM

Town of Legal

Municipal Code:0202

#### Membership in regional services commissions

Roseridge Waste Management Services Commission

	<u>2021</u>	<u>2020</u>	<u>2019</u>	<u>2018</u>	<u>2017</u>
Population			1,345	1,345	1,345
Total Full-Time Municipal Positions	9	9	8	8	8
Total Area of Municipality (Hectares)	327.0	327.0	327.0	322.0	322.0
Number of Hamlets (Specialized Municipalities & Municipal Districts Only)					
Length of all Open Roads Maintained (Kilometers)	19.17	19.17	19.17	17.75	17.75
Water Mains Length (Kilometers)	36.09	36.09	36.09	30.94	30.94
Wastewater Mains Length (Kilometers)	8.87	8.87	8.87	7.35	7.35
Storm Drainage Mains Length (Kilometers)	0.58	0.58	0.58	0.25	0.25
Number of Residences (Summer Villages Only)					
Number of Dwelling Units	491	491	487	490	487

lberta Government

Created on 5/3/2024 12:52:25PM

# Town of Legal

Municipal Code: 0202

Assets	<u>2021</u>	<u>2020</u>	<u>2019</u>
Cash and Temporary Investments	\$3,918,567	\$3,435,208	\$3,344,879
Taxes & Grants in Place of Taxes Receivable	ψ3,910,507	ψ <b>3,-</b> 33,200	ψ0,044,079
Current	34,055	31,795	25,860
Arrears	18,033	14,471	7,504
Allowance	0	0	0
Receivable From Other Governments	135,060	620,822	523,954
Loans Receivable	0	0	0
Trade and Other Receivables	37,002	40,453	23,454
Debt Charges Recoverable	0	0	0
Inventories Held for Resale			
Land	1	1	1
Other	0	0	0
Long Term Investments	0	0	0
Other Current Assets	0	0	0
Other Long Term Assets	0	0	0
Total Financial Assets	\$4,142,718	\$4,142,750	\$3,925,652
Liabilities			
Temporary Loans Payable	\$0	\$0	\$0
Payable to Other Governments	0	0	0
Accounts Payable & Accrued Liabilities	363,393	186,999	305,834
Deposit Liabilities	1,550	2,400	2,350
Deferred Revenue	303,935	738,428	716,226
Long Term Debt	900,000	0	0
Other Current Liabilities	0	0	0
Other Long Term Liabilities	0	0	0
Total Liabilities	\$1,568,878	\$927,827	\$1,024,410
Net Financial Assets (Net Debt)	\$2,573,840	\$3,214,923	\$2,901,242
Non-Financial Assets			
Tangible Capital Assets	\$11,173,747	\$9,660,587	\$9,520,350
Inventory for Consumption	0	0	0
Prepaid Expenses	1,118	833	3,923
Total Non-Financial Assets	\$11,174,865	\$9,661,420	\$9,524,273
Accumulated Surplus	<u>\$13,748,705</u>	\$12,876,343	\$12,425,515



Created on 5/3/2024 12:52:25PM

#### Town of Legal Municipal Code: 0202 <u>2021</u> <u>2020</u> <u>2019</u> **Accumulated Surplus Unrestricted Surplus** 1,465,671 1,375,810 1,206,101 **Restricted Surplus** 2,009,287 1,839,946 1,699,064 Equity in Tangible Capital Assets 10,273,747 9,660,587 9,520,350

	<u>2021</u>	<u>2020</u>	<u>2019</u>
Debt Limit Information			
Debt limit	3,967,079	4,046,676	3,873,943
Actual debt	900,000	0	0
Debt servicing limit	661,180	674,446	645,657
Actual servicing	304,426	0	0
Education Taxes	349,578	344,193	345,039



# Property Tax Rates Profile

Created on 5/3/2024 12:53:39PM

# Town of Legal

Municipal Code: 0202

### Property Tax Rates (expressed in mills)

2022	<u>Residential/</u> <u>Farmland</u>	<u>Non-Residential</u>
Municipal Tax Rate	7.9616	18.1884
Education - Alberta School Foundation Fund Tax Rate	2.6671	3.8735
Allowance For Non-Collection of Requisitioned Taxes	0	0
Seniors Lodge Accommodation Tax Rate	0.0879	0.0879

2021	<u>Residential/</u> <u>Farmland</u>	<u>Non-Residential</u>
Municipal Tax Rate	7.7339	17.8144
Education - Alberta School Foundation Fund Tax Rate	2.5968	3.8130
Allowance For Non-Collection of Requisitioned Taxes	0	0
Seniors Lodge Accommodation Tax Rate	0.0993	0.0993

2020	<u>Residential/</u> <u>Farmland</u>	Non-Residential
Municipal Tax Rate	7.6503	17.8635
Education - Alberta School Foundation Fund Tax Rate	2.5220	3.8088
Allowance For Non-Collection of Requisitioned Taxes	0	0
Seniors Lodge Accommodation Tax Rate	0.0945	0.0945

1berta Government

### Assessment Profile

Created on 5/3/2024 12:55:06PM

Town of Legal			Municipal Code: 0202
	<u>2024</u>	<u>2023</u>	<u>2022</u>
Equalized Assessment			
Residential	\$123,404,179	\$121,800,440	\$122,587,317
Farmland	139,170	139,170	139,170
Non-residential	7,206,415	7,303,805	7,193,970
Non-residential linear	1,569,040	1,506,810	1,477,260
Non-residential railway	0	0	0
Non-res. co-generating M&E	0	0	0
Machinery and equipment	145,930	139,560	138,660
Total =	\$132,464,734	\$130,889,785	\$131,536,377
Equalized municipal tax rates*	0	0	0.0084
* The formula is to divide prior year's Municipal		year's Total Equalized Ass	essment
Assessment Statistics			
Total assessment services cost	\$0	\$0	\$0
Number of Asst. Complaints Heard by Assessment Review Board	0	0	0

Gover	nment		Location and History Profile Created on 5/3/2024 12:47:23PM	
Town c	of Magra	ath		Municipal Code: 02
Location D	Descriptio	n	View Location Map (url to the pdf location map)	
Twp	Rge	Mer	Longitude	Latitude
5	22	W4	112°52'	49°25'
Incorporat	tion Histor	ſy		
Incorporat	tion Histor	ſy	County ant Search (url to search results page of Annexation PDF's)	
<u>Status</u> :	tion Histor Boundary Tow	r <b>y</b> Docume n	ent <u>Search</u> (url to search results page of Annexation PDF's) <u>Effective Date</u> :	-
Incorporat <u>Municipal</u> <u>Status</u> : <u>Authority</u> :	tion Histor Boundary Tow : Ord	r <b>y</b> Docume n er in Cou	ent Search (url to search results page of Annexation PDF's)           Effective Date:           uncil 419/07	-
Incorporat Municipal Status: Authority: Gazette:	tion Histor Boundary Tow : Orde Aug	r <b>y</b> Docume n er in Cou 15, 190	ent Search (url to search results page of Annexation PDF's) uncil 419/07 7, p. 5	-
Incorporat Municipal Status: Authority: Gazette:	tion Histor Boundary Tow : Orde Aug	r <b>y</b> Docume n er in Cou 15, 190	ent Search (url to search results page of Annexation PDF's)           Effective Date:           uncil 419/07	-
Incorporat Municipal	tion Histor Boundary Tow : Orde Aug	r <b>y</b> Docume n er in Cou 15, 190 ige of Ma	ent Search (url to search results page of Annexation PDF's) uncil 419/07 7, p. 5	June 18, 1907
Incorporat Municipal Status: Authority: Gazette: Comment	tion Histor Boundary Tow : Ord Aug <u>s</u> : Villa Villa	r <b>y</b> Docume n er in Cou 15, 190 ge of Ma	ent Search (url to search results page of Annexation PDF's) Effective Date: uncil 419/07 7, p. 5 agrath changes status to the Town of Magrath.	July 24, 1907 June 18, 1907 August 20, 1901 August 20, 1901
Incorporat Municipal Status: Authority: Gazette: Comment Status:	tion Histor Boundary Tow : Ordu Aug <u>s</u> : Villa : Villa : Ordu Aug	ry Docume n er in Cou 15, 190 ge of Ma ge er in Cou 31, 190	ent Search (url to search results page of Annexation PDF's) Effective Date: uncil 419/07 Authority Date: 7, p. 5 agrath changes status to the Town of Magrath. Effective Date: uncil 377/01 Effective Date: Authority Date:	June 18, 1907 August 20, 1901

The Municipal Profiles are a compilation of statistical, financial, and other information about municipalities in the Province of Alberta. The information is based on reports submitted and data made available to Alberta Municipal Affairs as of today. The Ministry is not responsible for the accuracy of the information. Users are encouraged to verify the accuracy of the information contained in the Municipal Profiles before relving on it



### **Contacts Profile**

Created on 5/3/2024 12:49:20PM

# Town of Magrath

#### Web Site: <u>www.magrath.ca</u> Email: james@magrath.ca

#### Hours of Operation: 9:00am-5:00pm Mon-Fri

Mayor Byrne Cook Email: byrne@magrath.ca

#### Councillors

Ken Baker Darryl Christensen Gerard Baril Cynthia Ralph Joshua Bourelle Aaron Zaugg

#### **Chief Administrative Officer**

James Suffredine Email: james@magrath.ca

#### **MLA & Constituency**

Honourable Joseph Schow, Cardston-Siksika

The Municipal Profiles are a compilation of statistical, financial, and other information about municipalities in the Province of Alberta. The information is based on reports submitted and data made available to Alberta Municipal Affairs as of today. The Ministry is not responsible for the accuracy of the information. Users are encouraged to verify the accuracy of the information contained in the Municipal Profiles before relying on it

Municipal Code: 0211

PO Box 520 Magrath, AB T0K 1J0 Phone: 403-758-3212 Fax: 403-758-6333



### Statistics Profile Created on 5/3/2024 12:51:00PM

Town of Magrath

Municipal Code:0211

#### Membership in regional services commissions

Chief Mountain Regional Solid Waste Services Commission Magrath and District Regional Water Services Commission Oldman River Regional Services Commission

	<u>2021</u>	<u>2020</u>	<u>2019</u>	<u>2018</u>	<u>2017</u>
Population			2,435	2,435	2,435
Total Full-Time Municipal Positions	14	14	14	14	14
Total Area of Municipality (Hectares)	582.0	582.0	582.0	626.4	626.4
Number of Hamlets (Specialized Municipalities & Municipal Districts Only)					
Length of all Open Roads Maintained (Kilometers)	26.00	22.00	22.00	22.00	22.00
Water Mains Length (Kilometers)	24.47	20.54	20.33	20.10	20.10
Wastewater Mains Length (Kilometers)	34.04	19.50	19.23	19.00	19.00
Storm Drainage Mains Length (Kilometers)	13.35	7.10	7.00	7.00	7.00
Number of Residences (Summer Villages Only)					
Number of Dwelling Units	830	819	819	819	819

lberta Government

Municipal Code: 0211

Created on 5/3/2024 12:52:25PM

# Town of Magrath

Acceto	<u>2021</u>	<u>2020</u>	<u>2019</u>
Assets	\$924,098	\$2,116,458	\$1,318,248
Cash and Temporary Investments Taxes & Grants in Place of Taxes Receivable	\$924,090	φ2,110,400	ψ1,510,2 <del>4</del> 0
	25,512	96,840	156,765
Current Arrears	133,828	76,720	91,744
Allowance	133,820	0	0
Receivable From Other Governments	401,868	193,873	519,809
Loans Receivable	0	0	0
Trade and Other Receivables	281,251	169,169	186,934
Debt Charges Recoverable	0	0	0
Inventories Held for Resale		· ·	·
Land	587,576	587,576	318,935
Other	0	0	0
Long Term Investments	0	0	0
Other Current Assets	0	0	0
Other Long Term Assets	0	0	0
Total Financial Assets	\$2,354,133	\$3,240,636	\$2,592,435
Liabilities –			
Temporary Loans Payable	\$0	\$0	\$0
Payable to Other Governments	0	0	0
Accounts Payable & Accrued Liabilities	542,086	740,016	553,480
Deposit Liabilities	0	0	0
Deferred Revenue	28,859	545,834	405,000
Long Term Debt	1,342,385	1,523,570	1,715,396
Other Current Liabilities	0	0	0
Other Long Term Liabilities	0	0	0
Total Liabilities	\$1,913,330	\$2,809,420	\$2,673,876
Net Financial Assets (Net Debt)	\$440,803	\$431,216	\$(81,441)
Non-Financial Assets			
Tangible Capital Assets	\$28,599,204	\$26,765,792	\$25,743,941
Inventory for Consumption	108,974	85,894	76,113
Prepaid Expenses	106,351	102,174	92,585
Total Non-Financial Assets	\$28,814,529	\$26,953,860	\$25,912,639
Accumulated Surplus	\$29,255,332	\$27,385,076	\$25,831,198



Created on 5/3/2024 12:52:25PM

Town of Magrath		M	unicipal Code: 0211
	<u>2021</u>	<u>2020</u>	<u>2019</u>
Accumulated Surplus			
Unrestricted Surplus	1,818,095	1,031,106	1,103,811
Restricted Surplus	180,418	1,111,748	698,842
Equity in Tangible Capital Assets	27,256,819	25,242,222	24,028,545

	<u>2021</u>	<u>2020</u>	<u>2019</u>
Debt Limit Information			
Debt limit	6,537,378	5,793,495	6,043,074
Actual debt	1,342,385	1,523,570	1,715,396
Debt servicing limit	1,089,563	965,583	1,007,179
Actual servicing	213,245	213,245	252,701
Education Taxes	578,858	553,156	533,034



# Property Tax Rates Profile

Created on 5/3/2024 12:53:39PM

# Town of Magrath

Municipal Code: 0211

### Property Tax Rates (expressed in mills)

2022	<u>Residential/</u> <u>Farmland</u>	<u>Non-Residential</u>
Municipal Tax Rate	8.1155	12.5115
Education - Alberta School Foundation Fund Tax Rate	2.5807	3.9320
Allowance For Non-Collection of Requisitioned Taxes	0	0
Seniors Lodge Accommodation Tax Rate	0.2066	0.2066

2021	<u>Residential/</u> <u>Farmland</u>	<u>Non-Residential</u>
Municipal Tax Rate	7.8023	12.5100
Education - Alberta School Foundation Fund Tax Rate	2.6201	3.4314
Allowance For Non-Collection of Requisitioned Taxes	0	0
Seniors Lodge Accommodation Tax Rate	0.2114	0.2114

2020	<u>Residential/</u> <u>Farmland</u>	Non-Residential
Municipal Tax Rate	7.5750	12.5100
Education - Alberta School Foundation Fund Tax Rate	2.4512	3.3504
Allowance For Non-Collection of Requisitioned Taxes	0	0
Seniors Lodge Accommodation Tax Rate	0.2070	0.2070

1berta Government

### Assessment Profile

Created on 5/3/2024 12:55:06PM

Town of Magrath			Municipal Code: 0211			
	<u>2024</u>	<u>2023</u>	<u>2022</u>			
Equalized Assessment						
Residential	\$249,499,256	\$219,892,720	\$208,343,783			
Farmland	69,910	70,400	68,040			
Non-residential	13,029,448	11,457,952	11,368,245			
Non-residential linear	3,682,340	2,473,340	2,430,630			
Non-residential railway	0	0	0			
Non-res. co-generating M&E	0	0	0			
Machinery and equipment	1,450,090	1,403,920	1,652,580			
Total =	\$267,731,044	\$235,298,332	\$223,863,278			
Equalized municipal tax rates*	0	0	0.0083			
Equalized municipal tax rates*       0       0       0.0083         * The formula is to divide prior year's Municipal Property Taxes by current year's Total Equalized Assessment						
Assessment Statistics						
Total assessment services cost	\$0	\$0	\$0			
Number of Asst. Complaints Heard by Assessment Review Board	0	0	0			

Gover	rnment		Location and History Profile Created on 5/3/2024 12:47:23PM		
Town o	of Mann	ing			Municipal Code: 02
Location I	Descriptio	n	View Location Map (url to the pdf locati	on map)	
Twp	Rge	Mer		Longitude	Latitude
91	23	W5		117°37'	56°55'
Incorpora	tion Histo	ry	Northern Lights		
Incorpora <u>Municipal</u>	tion Histo Boundary	r <b>y</b> Docume	Northern Lights <u>nt Search</u> (url to search results page of A		
Incorpora <u>Municipal</u> <u>Status</u> :	tion Histor Boundary Tow	r <b>y</b> Docume	nt Search (url to search results page of A	Effective Date:	•
Incorpora <u>Municipal</u> <u>Status</u> : Authority	tion Histor Boundary Tow : Ord	r <b>y</b> Docume n er in Cou	nt Search (url to search results page of A		January 01, 1957 January 17, 1957
Incorpora <u>Municipal</u> <u>Status</u> : <u>Authority</u> <u>Gazette</u> :	tion Histor Boundary Tow : Ord Feb	r <b>y</b> Docume n er in Cou 15, 195	nt <u>Search</u> (url to search results page of A uncil 81/57 7, p. 231	Effective Date:	•
Incorpora <u>Municipal</u> <u>Status</u> : <u>Authority</u> <u>Gazette</u> :	tion Histor Boundary Tow : Ord Feb	r <b>y</b> Docume n er in Cou 15, 195	nt Search (url to search results page of A	Effective Date:	•
Incorpora <u>Municipal</u> <u>Status</u> : Authority	tion Histor Boundary Tow : Ord Feb	r <b>y</b> Docume n er in Cou 15, 195 med as t	nt <u>Search</u> (url to search results page of A uncil 81/57 7, p. 231	Effective Date:	•
Incorpora <u>Municipal</u> <u>Status</u> : <u>Authority</u> <u>Gazette</u> : <u>Comment</u>	tion Histor Boundary Tow : Ord Es: Forn Villa	r <b>y</b> Docume n er in Cou 15, 195 med as t	nt Search (url to search results page of A uncil 81/57 7, p. 231 he Town of Manning.	Effective Date: Authority Date:	January 17, 1957
Incorpora <u>Municipal</u> <u>Status</u> : <u>Authority</u> <u>Gazette</u> : <u>Comment</u> <u>Status</u> :	tion Histor Boundary Tow : Ord Feb ts: Forn Villa : Min Dec	ry Docume n er in Cou 15, 195 ned as t ned as t ge sterial C 31, 195	nt Search (url to search results page of A uncil 81/57 7, p. 231 he Town of Manning.	Effective Date: Authority Date: Effective Date:	January 17, 1957 December 31, 1951



### **Contacts Profile**

Created on 5/3/2024 12:49:20PM

# Town of Manning

### Web Site: www.manning.ca

Email: info@manning.ca

#### Hours of Operation:

8:00am-5:00pm Mon-Thur; 8:00am-3:00pm Fri

#### Mayor

Robert J. McLeod Email: mcleodrobj@gmail.com

#### Councillors

Trevor Fredrickson Morley Schamehorn Keith Hutchison

**Gregory Pasichnuk** 

#### **Chief Administrative Officer**

April Doll Email: cao@manning.ca

#### **MLA & Constituency**

Honourable Dan Williams, Peace River

The Municipal Profiles are a compilation of statistical, financial, and other information about municipalities in the Province of Alberta . The information is based on reports submitted and data made available to Alberta Municipal Affairs as of today. The Ministry is not responsible for the accuracy of the information. Users are encouraged to verify the accuracy of the information contained in the Municipal Profiles before relvina on it 1

Municipal Code: 0212

PO Box 125 Manning, AB T0H 2M0 Phone: 780-836-3606 Fax: 780-836-3570



### Statistics Profile Created on 5/3/2024 12:51:01PM

Town of Manning

Municipal Code:0212

#### Membership in regional services commissions

Long Lake Regional Waste Management Services Commission

	<u>2021</u>	<u>2020</u>	<u>2019</u>	<u>2018</u>	<u>2017</u>
Population			1,183	1,183	1,183
Total Full-Time Municipal Positions	10	9	8	8	8
Total Area of Municipality (Hectares)	418.0	418.0	418.0	258.0	258.0
Number of Hamlets (Specialized Municipalities & Municipal Districts Only)					
Length of all Open Roads Maintained (Kilometers)	14.00	14.00	14.00	14.00	14.00
Water Mains Length (Kilometers)	15.50	15.50	15.50	15.50	15.50
Wastewater Mains Length (Kilometers)	12.00	12.00	12.00	12.00	12.00
Storm Drainage Mains Length (Kilometers)	3.00	3.00	3.00	3.00	3.00
Number of Residences (Summer Villages Only)					
Number of Dwelling Units	655	654	654	654	654

herta

Created on 5/3/2024 12:52:25PM

### Town of Manning

<u>2021</u> 2020 <u>2019</u> Assets \$1,025,960 \$148,802 \$941,223 Cash and Temporary Investments Taxes & Grants in Place of Taxes Receivable 94,457 Current 123,333 122,604 Arrears 19,018 126,036 34,227 0 0 Allowance 842,409 452,059 208,639 **Receivable From Other Governments** Loans Receivable 0 0 Trade and Other Receivables 487,722 366,122 438,891 **Debt Charges Recoverable** 0 0 Inventories Held for Resale Land 0 0 Other 0 0 496.257 172,192 163.257 Long Term Investments 0 0 Other Current Assets 0 0 Other Long Term Assets **Total Financial Assets** \$2,180,965 \$2,965,823 \$1,116,420 Liabilities \$0 \$0 \$0 **Temporary Loans Payable** Payable to Other Governments 0 0 385,545 255,426 193,337 Accounts Payable & Accrued Liabilities **Deposit Liabilities** 3,405 3,855 5,105 **Deferred Revenue** 1,162,185 726,676 400,526 Long Term Debt 1,414,765 1,551,359 1,414,337 Other Current Liabilities 0 0 0 0 Other Long Term Liabilities **Total Liabilities** \$2,965,900 \$2,537,316 \$2,013,305 \$(77) \$(356,351) \$(896,885) Net Financial Assets (Net Debt) **Non-Financial Assets Tangible Capital Assets** \$23,583,820 \$24,415,892 \$25,227,076 Inventory for Consumption 228,185 199,593 171,860 Prepaid Expenses 93,357 96,241 94,203 **Total Non-Financial Assets** \$23,905,362 \$24,711,726 \$25,493,139 **Accumulated Surplus** \$23,905,285 \$24,355,375 \$24,596,254

The Municipal Profiles are a compilation of statistical, financial, and other information about municipalities in the Province of Alberta . The information is based on reports submitted and data made available to Alberta Municipal Affairs as of today. The Ministry is not responsible for the accuracy of the information. Users are encouraged to verify the accuracy of the information contained in the Municipal Profiles before relvina on it

Municipal Code: 0212

0

0

0

0

0

0

0

0

0

0



Created on 5/3/2024 12:52:25PM

Town of Manning	M	unicipal Code: 0212	
	<u>2021</u>	<u>2020</u>	<u>2019</u>
Accumulated Surplus			
Unrestricted Surplus	1,638,500	1,392,893	685,569
Restricted Surplus	97,730	97,948	97,946
Equity in Tangible Capital Assets	22,169,055	22,864,534	23,812,739

	<u>2021</u>	<u>2020</u>	<u>2019</u>
Debt Limit Information			
Debt limit	6,679,968	7,071,363	6,826,583
Actual debt	1,414,765	1,551,358	1,414,337
Debt servicing limit	1,113,328	1,178,561	1,137,764
Actual servicing	159,041	159,041	147,139
Education Taxes	328,780	340,610	338,450



# Property Tax Rates Profile

Created on 5/3/2024 12:53:39PM

# Town of Manning

Municipal Code: 0212

## Property Tax Rates (expressed in mills)

2022	<u>Residential/</u> <u>Farmland</u>	<u>Non-Residential</u>
Municipal Tax Rate	12.6123	15.7508
Education - Alberta School Foundation Fund Tax Rate	2.9369	2.9751
Allowance For Non-Collection of Requisitioned Taxes	0	0
Seniors Lodge Accommodation Tax Rate	0.5134	0.5134

2021	<u>Residential/</u> <u>Farmland</u>	<u>Non-Residential</u>
Municipal Tax Rate	12.6123	15.7508
Education - Alberta School Foundation Fund Tax Rate	2.7557	4.4446
Allowance For Non-Collection of Requisitioned Taxes	0	0
Seniors Lodge Accommodation Tax Rate	0.5097	0.5097

2020	<u>Residential/</u> <u>Farmland</u>	Non-Residential
Municipal Tax Rate	12.6123	15.7508
Education - Alberta School Foundation Fund Tax Rate	2.5923	3.8444
Allowance For Non-Collection of Requisitioned Taxes	0	0
Seniors Lodge Accommodation Tax Rate	0.4420	0.4420

1berta Government

## Assessment Profile

Created on 5/3/2024 12:55:06PM

Town of Manning			Municipal Code: 0212
	<u>2024</u>	<u>2023</u>	<u>2022</u>
Equalized Assessment			
Residential	\$88,936,531	\$83,901,366	\$82,986,203
Farmland	13,770	13,770	13,770
Non-residential	25,698,632	26,743,730	25,673,697
Non-residential linear	2,168,930	2,081,580	2,076,430
Non-residential railway	0	0	0
Non-res. co-generating M&E	0	0	0
Machinery and equipment	0	0	0
Total	\$116,817,863	\$112,740,446	\$110,750,100
Equalized municipal tax rates*	0	0	0.0131
* The formula is to divide prior year's Municipal I	Property Taxes by current y	vear's Total Equalized Ass	essment
Assessment Statistics			
Total assessment services cost	\$0	\$0	\$0
Number of Asst. Complaints Heard by Assessment Review Board	0	0	0

Abe	<b>Ha</b> ment		Location and History Pro Created on 5/3/2024 12:47:24P		
Town of	f Maye	rthorp	e		Municipal Code: 02
Location De	escription	า	View Location Map (url to the pdf l	ocation map)	
<b>Twp</b> 57	Rge 8	Mer W5		Longitude 115°8'	Latitude 53°57'
Incorporati	on Histor	у	-		
Incorporati Municipal E	on Histor Boundary	<b>'y</b> Documer	nne County <u>nt Search</u> (url to search results pag		March 20, 1061
Incorporati <u>Municipal E</u> <u>Status</u> :	on Histor Soundary Tow	<b>'y</b> Documer n	nt <u>Search</u> (url to search results pag	Effective Date:	March 20, 1961 March 20, 1961
Incorporati <u>Municipal E</u> <u>Status</u> : <u>Authority</u> :	on Histor Boundary Tow Orde	<b>'y</b> Documer n er in Cou	nt Search (url to search results pag		March 20, 1961 March 20, 1961
Incorporati <u>Municipal E</u> <u>Status</u> : <u>Authority</u> : <u>Gazette</u> :	on Histor Coundary Tow Orde Mar	<b>y</b> Documei n er in Cou 30, 1961	nt Search (url to search results pag	Effective Date:	,
Rural neigl Incorporati <u>Municipal E</u> <u>Status</u> : <u>Authority</u> : <u>Gazette</u> : <u>Comments</u> <u>Status</u> :	on Histor Coundary Tow Orde Mar	<b>y</b> Documer n er in Cou 30, 1961 ned as th	nt <u>Search</u> ( <i>url to search results pag</i> uncil 412/61 1, p. 537	Effective Date:	,
Incorporati <u>Municipal E</u> <u>Status</u> : <u>Authority</u> : <u>Gazette</u> : <u>Comments</u>	on Histor Coundary Tow Orde Mar : Forr Villa	<b>y</b> Documer n er in Cou 30, 1961 ned as th	nt <u>Search</u> (url to search results pag uncil 412/61 1, p. 537 ne Town of Mayerthorpe.	Effective Date: Authority Date:	March 20, 1961
Incorporati Municipal E Status: Authority: Gazette: Comments Status:	on Histor Tow Orde Mar : Forr : Forr Villa Mini Mar	<b>y</b> Documer n er in Cou 30, 1961 ned as th ge sterial O 15, 1927	nt <u>Search</u> (url to search results pag uncil 412/61 1, p. 537 ne Town of Mayerthorpe.	Effective Date: Authority Date: Effective Date:	March 20, 1961 March 05, 1927



## **Contacts Profile**

Created on 5/3/2024 12:49:20PM

## Town of Mayerthorpe

#### Web Site: <u>www.mayerthorpe.ca</u> Email: admin@mayerthorpe.ca

#### Hours of Operation:

8:30am-4:30pm Mon-Fri

#### Mayor

Janet Jabush Email: janet.jabush@mayerthorpe.ca

#### Councillors

Pat Burns Sandra Morton

Anna Greenwood Esther E Sonnenberg Kyler Mason Rebecca Wells

#### Interim Chief Administrative Officer

Karen St. Martin Email: cao@mayerthorpe.ca

#### **MLA & Constituency**

Shane Getson, Lac Ste. Anne-Parkland

The Municipal Profiles are a compilation of statistical, financial, and other information about municipalities in the Province of Alberta. The information is based on reports submitted and data made available to Alberta Municipal Affairs as of today. The Ministry is not responsible for the accuracy of the information. Users are encouraged to verify the accuracy of the information contained in the Municipal Profiles before relying on it

Municipal Code: 0215

PO Box 420 Mayerthorpe, AB T0E 1N0 **Phone:** 780-786-2416 **Fax:** 780-786-4590



## Statistics Profile Created on 5/3/2024 12:51:01PM

Town of Mayerthorpe

Municipal Code:0215

#### Membership in regional services commissions

Capital Region Assessment Services Commission Highway 43 East Waste Commission

	<u>2021</u>	<u>2020</u>	<u>2019</u>	<u>2018</u>	<u>2017</u>
Population			1,320	1,320	1,320
Total Full-Time Municipal Positions	8	10	10	10	10
Total Area of Municipality (Hectares)	350.0	350.0	350.0	350.4	380.0
Number of Hamlets (Specialized Municipalities & Municipal Districts Only)					
Length of all Open Roads Maintained (Kilometers)	19.12	19.12	19.12	18.29	16.00
Water Mains Length (Kilometers)	20.93	20.93	20.51	20.51	18.57
Wastewater Mains Length (Kilometers)	18.47	18.47	18.47	17.66	15.50
Storm Drainage Mains Length (Kilometers)	4.11	4.11	4.11	3.43	3.50
Number of Residences (Summer Villages Only)					
Number of Dwelling Units	612	607	609	608	609



Created on 5/3/2024 12:52:26PM

# Town of Mayerthorpe

Municipal Code: 0215

Accesta	<u>2021</u>	<u>2020</u>	<u>2019</u>
Assets	\$5,916	\$397,219	\$461,200
Cash and Temporary Investments Taxes & Grants in Place of Taxes Receivable	ψ0,910	\$J97,219	φ+01,200
	215,660	222,599	114,147
Current Arrears	308,838	185,570	137,900
Allowance	(190,643)	(37,697)	(10,426)
Receivable From Other Governments	99,615	158,900	186,389
Loans Receivable	0,010	0	0
Trade and Other Receivables	163,656	166,218	234,826
Debt Charges Recoverable	0	0	0
Inventories Held for Resale	Ū	Ŭ	Ū
Land	70,020	70,020	70,020
Other	0	0	0
Long Term Investments	8,814	9,029	7,279
Other Current Assets	0	0	0
Other Long Term Assets	836,326	889,487	977,197
	\$1,518,202	\$2,061,345	\$2,178,532
Liabilities		+_,	+_,,
Temporary Loans Payable	\$137,047	\$350,000	\$0
Payable to Other Governments	0	0	0
Accounts Payable & Accrued Liabilities	574,605	439,821	467,519
Deposit Liabilities	2,575	2,375	2,375
Deferred Revenue	401,526	323,045	581,867
Long Term Debt	2,852,147	3,014,904	3,206,494
Other Current Liabilities	25,000	0	0
Other Long Term Liabilities	0	0	0
Total Liabilities	\$3,992,900	\$4,130,145	\$4,258,255
Net Financial Assets (Net Debt)	\$(2,474,698)	\$(2,068,800)	\$(2,079,723)
Non-Financial Assets			
Tangible Capital Assets	\$29,184,470	\$29,995,775	\$28,594,425
Inventory for Consumption	149,110	155,376	105,794
Prepaid Expenses	44,919	26,802	33,625
Total Non-Financial Assets	\$29,378,499	\$30,177,953	\$28,733,844
Accumulated Surplus	\$26,903,801	\$28,109,153	\$26,654,121



Created on 5/3/2024 12:52:26PM

Town of Mayerthorpe			unicipal Code: 0215
Accumulated Surplus	<u>2021</u>	<u>2020</u>	<u>2019</u>
Unrestricted Surplus	(700,890)	(241,360)	(194,117)
Restricted Surplus	436,042	480,155	483,108
Equity in Tangible Capital Assets	27,168,649	27,870,358	26,365,130

	<u>2021</u>	<u>2020</u>	<u>2019</u>
Debt Limit Information			
Debt limit	5,228,454	5,767,367	5,760,069
Actual debt	2,877,147	3,364,904	3,206,494
Debt servicing limit	871,409	961,228	960,012
Actual servicing	323,446	646,584	297,158
Education Taxes	296,077	294,671	306,163



# Property Tax Rates Profile

Created on 5/3/2024 12:53:39PM

# Town of Mayerthorpe

Municipal Code: 0215

## Property Tax Rates (expressed in mills)

2022	<u>Residential/</u> <u>Farmland</u>	<u>Non-Residential</u>
Municipal Tax Rate	12.2559	22.0923
Education - Alberta School Foundation Fund Tax Rate	2.5360	3.7760
Allowance For Non-Collection of Requisitioned Taxes	0	0
Seniors Lodge Accommodation Tax Rate	0.2148	0.2148

2021	<u>Residential/</u> Farmland	Non-Residential
Municipal Tax Rate	11.6631	19.8366
Education - Alberta School Foundation Fund Tax Rate	2.9298	3.8605
Allowance For Non-Collection of Requisitioned Taxes	0	0
Seniors Lodge Accommodation Tax Rate	0.2403	0.2403

2020	<u>Residential/</u> <u>Farmland</u>	Non-Residential
Municipal Tax Rate	10.5128	21.3681
Education - Alberta School Foundation Fund Tax Rate	2.6601	3.7279
Allowance For Non-Collection of Requisitioned Taxes	0	0
Seniors Lodge Accommodation Tax Rate	0.2223	0.2223

## **Assessment Profile**

1berta

Government

Created on 5/3/2024 12:55:07PM

Town of Mayerthorpe		٨	Iunicipal Code: 0215
	<u>2024</u>	<u>2023</u>	<u>2022</u>
Equalized Assessment			
Residential	\$77,361,480	\$75,333,243	\$70,443,280
Farmland	0	0	0
Non-residential	24,755,303	22,535,014	21,687,148
Non-residential linear	2,477,230	2,378,410	2,323,270
Non-residential railway	0	0	0
Non-res. co-generating M&E	0	0	0
Machinery and equipment	115,840	110,050	151,480
Total =	\$104,709,853	\$100,356,717	\$94,605,178
Equalized municipal tax rates*	0	0	0.0191
* The formula is to divide prior year's Municipal	Property Taxes by current y	year's Total Equalized Asse	essment
Assessment Statistics			
Total assessment services cost	\$0	\$0	\$0
Number of Asst. Complaints Heard by Assessment Review Board	0	0	0

Abe			eated on 5/3/2024 12:47:24		
Town o	f McLe	nnan			Municipal Code: 02
Location D	escriptio	n <u>Vi</u>	ew Location Map (url to the pdf	location map)	
<b>Twp</b> 77	<b>R<u>g</u>e</b> 19	Mer W5		Longitude 116°54'	Latitude 55°42'
ncorporat	ion Histo	ту У	rict of Smoky River No. 130		
Incorporati Municipal E	i <b>on Histo</b> Boundary	<b>y</b> Document S	rict of Smoky River No. 130 Search (url to search results pa	- ,	February 11 1948
Incorporati Municipal E <u>Status</u> :	i <b>on Histo</b> Boundary Tow	<b>y</b> Document S		Effective Date:	February 11, 1948 February 11, 1948
Incorporati Municipal E	i <b>on Histo</b> Boundary Tow Prod	<b>y</b> Document S	Search (url to search results pa rder in Council 140/48	- ,	February 11, 1948 February 11, 1948
Incorporati Municipal E <u>Status</u> : <u>Authority</u> : <u>Gazette</u> :	ion Histor Boundary Tow Proo Feb	<b>y</b> Document S n clamation O 28, 1948, p	Search (url to search results pa rder in Council 140/48	Effective Date:	•
Incorporati <u>Municipal E</u> <u>Status</u> : <u>Authority</u> :	ion Histor Boundary Tow Proo Feb	<b>y</b> Document S n clamation O 28, 1948, p ned as the	Search (url to search results pa rder in Council 140/48 5. 229	Effective Date:	•
Incorporati <u>Municipal E</u> <u>Status</u> : <u>Authority</u> : <u>Gazette</u> : <u>Comments</u>	ion Histor Boundary Tow Proo Feb a: Forr Villa	<b>y</b> Document S n clamation O 28, 1948, p ned as the	Search (url to search results pa rder in Council 140/48 0. 229 Town of McLennan.	Effective Date: Authority Date:	February 11, 1948
Incorporati Municipal E Status: Authority: Gazette: Comments Status:	ion Histor Boundary Tow Prod Feb s: Forr Silla Mini Jan	Document S n clamation O 28, 1948, p ned as the ge sterial Orde 31, 1944, p	Search (url to search results pa rder in Council 140/48 5. 229 Town of McLennan.	Effective Date: Authority Date: Effective Date:	February 11, 1948 February 01, 1944

The Municipal Profiles are a compilation of statistical, financial, and other information about municipalities in the Province of Alberta. The information is based on reports submitted and data made available to Alberta Municipal Affairs as of today. The Ministry is not responsible for the accuracy of the information. Users are encouraged to verify the accuracy of the information contained in the Municipal Profiles before relving on it



## **Contacts Profile**

Created on 5/3/2024 12:49:21PM

## Town of McLennan

Web Site: <u>www.mclennan.ca</u> Email: cao@mclennan.ca

# Hours of Operation:

9:00am-4:30pm Mon-Fri

#### Mayor

Jason Doris Email: jdoris@mclennan.ca

#### Councillors

Maggie Gervais Sue L'abbe-Delaurier Margaret Jacob Darlene Payou Marie-Anne Jones Yvonne Sawchyn

#### **Chief Administrative Officer**

Lorraine Willier Email: cao@mclennan.ca

#### MLA & Constituency

Honourable Todd Loewen, Central Peace-Notley

The Municipal Profiles are a compilation of statistical, financial, and other information about municipalities in the Province of Alberta. The information is based on reports submitted and data made available to Alberta Municipal Affairs as of today. The Ministry is not responsible for the accuracy of the information. Users are encouraged to verify the accuracy of the information contained in the Municipal Profiles before relying on it

Municipal Code: 0216

PO Box 356 McLennan, AB T0H 2L0 Phone: 780-324-3065 Fax: 780-324-2288



## Statistics Profile Created on 5/3/2024 12:51:01PM

Town of McLennan

Municipal Code:0216

#### Membership in regional services commissions

Smoky River Regional Waste Management Commission Smoky River Regional Water Management Commission

	<u>2021</u>	<u>2020</u>	<u>2019</u>	<u>2018</u>	<u>2017</u>
Population			791	791	791
Total Full-Time Municipal Positions	4	4	6	6	5
Total Area of Municipality (Hectares)	334.0	334.0	334.0	330.0	330.0
Number of Hamlets (Specialized Municipalities & Municipal Districts Only)					
Length of all Open Roads Maintained (Kilometers)	24.00	24.00	24.00	24.00	24.00
Water Mains Length (Kilometers)	9.00	9.00	9.00	9.00	9.00
Wastewater Mains Length (Kilometers)	11.00	11.00	11.00	11.00	11.00
Storm Drainage Mains Length (Kilometers)	1.00	1.00	1.00	1.00	1.00
Number of Residences (Summer Villages Only)					
Number of Dwelling Units	304	308	310	310	312



Created on 5/3/2024 12:52:26PM

## Town of McLennan

	<u>2021</u>	<u>2020</u>	<u>2019</u>
Assets			
Cash and Temporary Investments	\$1,850,573	\$1,196,217	\$954,836
Taxes & Grants in Place of Taxes Receivable			
Current	125,391	121,942	130,078
Arrears	695,763	692,171	761,131
Allowance	(277,925)	(223,332)	(180,000)
Receivable From Other Governments	0	0	73,833
Loans Receivable	0	0	0
Trade and Other Receivables	499,424	759,169	271,524
Debt Charges Recoverable	0	0	0
Inventories Held for Resale			
Land	44,694	44,694	44,694
Other	0	0	0
Long Term Investments	1,544	1,469	1,469
Other Current Assets	0	0	892
Other Long Term Assets	0	0	0
Total Financial Assets —	\$2,939,464	\$2,592,330	\$2,058,457
Temporary Loans Payable	\$0	\$0	\$0
Payable to Other Governments	8,573	13,731	32,416
Accounts Payable & Accrued Liabilities	64,123	76,816	65,966
Deposit Liabilities	25,234	25,834	24,749
Deferred Revenue	1,104,146	852,233	415,575
Long Term Debt	153,499		
Other Current Liabilities	0	177,199 0	199,757 0
	-	-	-
Other Long Term Liabilities	0		0
Total Liabilities	\$1,355,575	\$1,145,813	\$738,463
Net Financial Assets (Net Debt)	\$1,583,889	\$1,446,517	\$1,319,994
Non-Financial Assets			
Tangible Capital Assets	\$5,449,010	\$5,677,858	\$5,867,147
Inventory for Consumption	25,380	25,380	25,380
Prepaid Expenses	62,088	60,633	52,897
Total Non-Financial Assets	\$5,536,478	\$5,763,871	\$5,945,424
Accumulated Surplus	\$7,120,367	\$7,210,388	\$7,265,418

The Municipal Profiles are a compilation of statistical, financial, and other information about municipalities in the Province of Alberta. The information is based on reports submitted and data made available to Alberta Municipal Affairs as of today. The Ministry is not responsible for the accuracy of the information. Users are encouraged to verify the accuracy of the information contained in the Municipal Profiles before reliving on it

Municipal Code: 0216



Created on 5/3/2024 12:52:26PM

Town of McLennan			nicipal Code: 0216
Accumulated Surplus	<u>2021</u>	<u>2020</u>	<u>2019</u>
Accumulated Surplus			
Unrestricted Surplus	902,228	718,401	584,142
Restricted Surplus	769,129	814,129	814,129
Equity in Tangible Capital Assets	5,449,010	5,677,858	5,867,147

	<u>2021</u>	<u>2020</u>	<u>2019</u>
Debt Limit Information			
Debt limit	2,789,760	2,977,154	2,907,885
Actual debt	153,499	177,199	199,757
Debt servicing limit	464,960	496,192	484,648
Actual servicing	32,268	32,267	32,267
Education Taxes	121,414	107,426	121,488



# Property Tax Rates Profile

Created on 5/3/2024 12:53:39PM

# Town of McLennan

Municipal Code: 0216

## Property Tax Rates (expressed in mills)

2022	<u>Residential/</u> <u>Farmland</u>	<u>Non-Residential</u>
Municipal Tax Rate	16.4500	26.5000
Education - Alberta School Foundation Fund Tax Rate	2.7250	3.8410
Allowance For Non-Collection of Requisitioned Taxes	0	0
Seniors Lodge Accommodation Tax Rate	0.3084	0.3084

2021	<u>Residential/</u> <u>Farmland</u>	<u>Non-Residential</u>
Municipal Tax Rate	16.4500	26.5000
Education - Alberta School Foundation Fund Tax Rate	2.3500	4.6490
Allowance For Non-Collection of Requisitioned Taxes	0	0
Seniors Lodge Accommodation Tax Rate	0.3074	0.3074

2020	<u>Residential/</u> <u>Farmland</u>	Non-Residential
Municipal Tax Rate	17.3021	27.3221
Education - Alberta School Foundation Fund Tax Rate	2.5380	3.8870
Allowance For Non-Collection of Requisitioned Taxes	0	0
Seniors Lodge Accommodation Tax Rate	0.3103	0.3103

## **Assessment Profile**

1berta

Government

Created on 5/3/2024 12:55:07PM

Town of McLennan		٨	Iunicipal Code: 0216
	<u>2024</u>	<u>2023</u>	<u>2022</u>
Equalized Assessment			
Residential	\$31,007,396	\$32,492,414	\$33,314,275
Farmland	0	0	0
Non-residential	8,194,141	8,391,340	8,262,430
Non-residential linear	1,497,420	1,385,160	1,363,110
Non-residential railway	0	0	0
Non-res. co-generating M&E	0	0	0
Machinery and equipment	66,140	63,150	62,870
Total _	\$40,765,097	\$42,332,064	\$43,002,685
Equalized municipal tax rates*	0	0	0.0199
* The formula is to divide prior year's Municipal	Property Taxes by current y	ear's Total Equalized Asse	essment
Assessment Statistics			
Total assessment services cost	\$0	\$0	\$0
Number of Asst. Complaints Heard by Assessment Review Board	0	0	0

Abe			Location and History Pr Created on 5/3/2024 12:47:24		
Town of	f Milk F	River			Municipal Code: 02
Location De	escriptio	n	View Location Map (url to the pdf	location map)	
Twp	Rge	Mer		Longitude	Latitude
2	16	W4		112°5'	49°9'
Incorporati	nbour: Co on Histor	у У	Warner No. 5		
Incorporati	nbour: Co on Histor	у У	Warner No. 5 nt Search (url to search results pa	ge of Annexation PDF's)	
Incorporati Municipal E <u>Status</u> :	nbour: Co on Histor Boundary Tow	<b>y</b> Docume	<u>nt Search</u> (url to search results pa	Effective Date:	February 07, 1956
Incorporati <u>Municipal E</u> <u>Status</u> : <u>Authority</u> :	nbour: Co on Histor Boundary Tow Ord	<b>y</b> Docume n er in Cou	<u>nt Search</u> (url to search results pa uncil 139/56	- ,	February 07, 1956 February 07, 1956
Incorporati <u>Municipal E</u> <u>Status</u> : <u>Authority</u> : <u>Gazette</u> :	nbour: Co on Histor Boundary Tow Ord Mar	<b>y</b> Docume n er in Cou 15, 1950	<u>nt Search</u> (url to search results pa uncil 139/56 6, p. 405	Effective Date:	
Incorporati <u>Municipal E</u> <u>Status</u> : <u>Authority</u> : <u>Gazette</u> :	nbour: Co on Histor Boundary Tow Ord Mar	<b>y</b> Docume n er in Cou 15, 1950	<u>nt Search</u> (url to search results pa uncil 139/56	Effective Date:	
Incorporati Municipal E <u>Status</u> :	nbour: Co on Histor Boundary Tow Ord Mar	<b>y</b> Docume n er in Cou 15, 1950 ned as th	<u>nt Search</u> (url to search results pa uncil 139/56 6, p. 405	Effective Date:	
Incorporati <u>Municipal E</u> <u>Status</u> : <u>Authority</u> : <u>Gazette</u> : <u>Comments</u>	nbour: Co on Histor Boundary Tow Ord Mar :: Forr Villa	<b>y</b> Docume n er in Cou 15, 1950 ned as th	<u>nt Search</u> <i>(url to search results pa</i> uncil 139/56 6, p. 405 he Town of Milk River.	Effective Date: Authority Date:	February 07, 1956
Incorporati <u>Municipal E</u> <u>Status</u> : <u>Authority</u> : <u>Gazette</u> : <u>Comments</u> <u>Status</u> :	nbour: Co on Histor Boundary Tow Ord Mar :: Forr Villa Mini Jul 3	<b>Docume</b> n er in Cou 15, 1956 ned as th ge sterial O 31, 1916	<u>nt Search</u> <i>(url to search results pa</i> uncil 139/56 6, p. 405 he Town of Milk River.	Effective Date: Authority Date: Effective Date:	February 07, 1956 July 11, 1916

The Municipal Profiles are a compilation of statistical, financial, and other information about municipalities in the Province of Alberta. The information is based on reports submitted and data made available to Alberta Municipal Affairs as of today. The Ministry is not responsible for the accuracy of the information. Users are encouraged to verify the accuracy of the information contained in the Municipal Profiles before relving on it



## **Contacts Profile**

Created on 5/3/2024 12:49:21PM

# Town of Milk River

## Web Site: www.milkriver.ca

Email: main@milkriver.ca

#### Hours of Operation:

8:30am-4:30pm Mon-Thurs, 8:30am-3:30pm Fri

#### Mayor

Larry Liebelt Email: liebelt@milkriver.ca

#### Councillors

David Degenstein Anne Michaelis

Shayne S. Johnson

Peggy Losey

#### **Chief Administrative Officer**

Kelly Lloyd Email: cao@milkriver.ca

#### MLA & Constituency

Honourable Grant Hunter, Taber-Warner

The Municipal Profiles are a compilation of statistical, financial, and other information about municipalities in the Province of Alberta. The information is based on reports submitted and data made available to Alberta Municipal Affairs as of today. The Ministry is not responsible for the accuracy of the information. Users are encouraged to verify the accuracy of the information contained in the Municipal Profiles before relying on it

Municipal Code: 0218

PO Box 270 Milk River, AB T0K 1M0 **Phone:** 403-647-3773 **Fax:** 403-647-3772



## Statistics Profile Created on 5/3/2024 12:51:01PM

Municipal Code:0218

## Town of Milk River

#### Membership in regional services commissions

Chief Mountain Regional Solid Waste Services Commission

Oldman River Regional Services Commission

Ridge Regional Public Safety Services Commission

	<u>2021</u>	<u>2020</u>	<u>2019</u>	<u>2018</u>	<u>2017</u>
Population			827	827	827
Total Full-Time Municipal Positions	6	7	7	7	7
Total Area of Municipality (Hectares)	235.0	235.0	235.0	233.0	233.0
Number of Hamlets (Specialized Municipalities & Municipal Districts Only)					
Length of all Open Roads Maintained (Kilometers)	19.00	19.00	19.00	19.00	19.00
Water Mains Length (Kilometers)	14.00	14.00	14.00	14.00	14.00
Wastewater Mains Length (Kilometers)	15.00	15.00	15.00	15.00	15.00
Storm Drainage Mains Length (Kilometers)	1.00	1.00	1.00	1.00	1.00
Number of Residences (Summer Villages Only)					
Number of Dwelling Units	422	422	422	422	420

lberta Government

Municipal Code: 0218

Created on 5/3/2024 12:52:26PM

## Town of Milk River

Assets	<u>2021</u>	<u>2020</u>	<u>2019</u>
Cash and Temporary Investments	\$2,372,216	\$2,486,443	\$2,574,357
Taxes & Grants in Place of Taxes Receivable	<i>\\\\\\\\\\\\\\</i>	Ψ2,100,110	<i>\\\\\\\\\\\\\</i>
Current	56,255	75,920	74,643
Arrears	29,061	32,957	12,263
Allowance	(4,296)	0	0
Receivable From Other Governments	0	151,351	247,112
Loans Receivable	0	0	0
Trade and Other Receivables	211,103	29,343	49,750
Debt Charges Recoverable	0	0	0
Inventories Held for Resale			
Land	287,538	137,968	77,422
Other	0	0	0
Long Term Investments	0	0	0
Other Current Assets	0	0	0
Other Long Term Assets	0	0	0
Total Financial Assets —	\$2,951,877	\$2,913,982	\$3,035,547
Temporary Loans Payable	\$0	\$0	\$0
Payable to Other Governments	0	11,414	¢0 0
Accounts Payable & Accrued Liabilities	203,967	172,001	179,078
Deposit Liabilities	0	0	0
Deferred Revenue	0	28,771	20,517
Long Term Debt	0	0	0
Other Current Liabilities	0	0	0
Other Long Term Liabilities	0	0	0
Total Liabilities	\$203,967	\$212,186	\$199,595
Net Financial Assets (Net Debt)	\$2,747,910	\$2,701,796	\$2,835,952
Non-Financial Assets			
Tangible Capital Assets	\$11,897,759	\$11,971,262	\$11,499,712
Inventory for Consumption	40,268	40,268	55,325
Prepaid Expenses	1,192	0	4,485
Total Non-Financial Assets	\$11,939,219	\$12,011,530	\$11,559,522
Accumulated Surplus	\$14,687,129	\$14,713,326	\$14,395,474



Created on 5/3/2024 12:52:26PM

Town of Milk River		Μι	inicipal Code: 0218
Accumulated Surplus	<u>2021</u>	<u>2020</u>	<u>2019</u>
Unrestricted Surplus	1,599,837	1,604,334	1,758,032
Restricted Surplus	1,189,533	1,137,730	1,137,730
Equity in Tangible Capital Assets	11,897,759	11,971,262	11,499,712

	<u>2021</u>	<u>2020</u>	<u>2019</u>
Debt Limit Information			
Debt limit	2,800,857	2,751,354	2,823,683
Actual debt	0	0	0
Debt servicing limit	466,810	458,559	470,614
Actual servicing	0	0	0
Education Taxes	183,981	189,334	189,052



# Property Tax Rates Profile

Created on 5/3/2024 12:53:40PM

# Town of Milk River

Municipal Code: 0218

## Property Tax Rates (expressed in mills)

2022	<u>Residential/</u> <u>Farmland</u>	<u>Non-Residential</u>
Municipal Tax Rate	9.5016	21.0000
Education - Alberta School Foundation Fund Tax Rate	2.5762	3.6399
Allowance For Non-Collection of Requisitioned Taxes	0	0
Seniors Lodge Accommodation Tax Rate	0.3012	0.3012

2021	<u>Residential/</u> <u>Farmland</u>	<u>Non-Residential</u>
Municipal Tax Rate	9.5926	21.4426
Education - Alberta School Foundation Fund Tax Rate	2.6260	3.7800
Allowance For Non-Collection of Requisitioned Taxes	0	0
Seniors Lodge Accommodation Tax Rate	0.3350	0.3350

2020	<u>Residential/</u> <u>Farmland</u>	Non-Residential
Municipal Tax Rate	9.9157	24.8157
Education - Alberta School Foundation Fund Tax Rate	2.5926	3.4083
Allowance For Non-Collection of Requisitioned Taxes	0	0
Seniors Lodge Accommodation Tax Rate	0.3725	0.3725



Government

## Assessment Profile

Created on 5/3/2024 12:55:07PM

Town of Milk River			Municipal Code: 0218
	<u>2024</u>	<u>2023</u>	<u>2022</u>
Equalized Assessment			
Residential	\$63,884,480	\$59,898,141	\$56,337,785
Farmland	27,280	27,280	27,280
Non-residential	9,736,326	9,473,199	10,149,393
Non-residential linear	1,489,560	1,445,420	1,439,060
Non-residential railway	0	0	0
Non-res. co-generating M&E	0	0	0
Machinery and equipment	0	0	0
Total	\$75,137,646	\$70,844,040	\$67,953,518
Equalized municipal tax rates*	0	0	0.0117
* The formula is to divide prior year's Municipal F	Property Taxes by current y	ear's Total Equalized As	sessment
Assessment Statistics			
Total assessment services cost	\$0	\$0	\$0
Number of Asst. Complaints Heard by Assessment Review Board	0	0	0

Gove	erto P		Location and History Profile Created on 5/3/2024 12:47:25PM	
Town o	of Millet			Municipal Code: 02
Location	Descriptio	n	View Location Map (url to the pdf location map)	
Twp	Rge	Mer	Longitude	Latitude
47	24	W4	113°28'	53°6'
Incorpora	ation Histor	у У	Wetaskiwin No. 10	
Incorpora Municipal	ation Histor	<b>'y</b> Docume	Wetaskiwin No. 10 ent Search (url to search results page of Annexation PDF's) <u>Effective Date</u> :	September 01, 1983
Incorpora Municipal <u>Status</u> :	ation Histor Boundary Tow	<b>y</b> Docume	ent Search (url to search results page of Annexation PDF's)	•
Incorpora <u>Municipal</u> <u>Status</u> : <u>Authority</u>	ation Histor I Boundary Tow <u>/</u> : Ordo Sep	<b>y</b> Docume n er in Cou 30, 198	ent Search (url to search results page of Annexation PDF's) Effective Date: uncil 748/83 Authority Date: 3, p. 2777	•
Incorpora <u>Municipal</u> <u>Status</u> : <u>Authority</u> <u>Gazette</u> :	ation Histor I Boundary Tow <u>(</u> : Orde Sep	<b>y</b> Docume n er in Cou 30, 198	ent Search (url to search results page of Annexation PDF's) <u>Effective Date</u> : uncil 748/83 <u>Authority Date</u> :	•
Incorpora <u>Municipal</u> <u>Status</u> : <u>Authority</u> <u>Gazette</u> : <u>Commen</u>	ation Histor I Boundary Tow <u>(</u> : Orde Sep	<b>y</b> Docume n er in Cou 30, 198 ned as t	ent Search (url to search results page of Annexation PDF's) Effective Date: uncil 748/83 Authority Date: 3, p. 2777	August 31, 1983
Incorpora	ation Histor I Boundary Tow <u>(</u> : Orde Sep <u>tts</u> : Forr Villa	<b>y</b> Docume n er in Cou 30, 198 ned as t	ent Search (url to search results page of Annexation PDF's) Effective Date: uncil 748/83 3, p. 2777 he Town of Millet.	September 01, 1983 August 31, 1983 June 17, 1903 June 17, 1903
Incorpora <u>Municipal</u> <u>Status</u> : <u>Authority</u> <u>Gazette</u> : <u>Commen</u> <u>Status</u> :	ation Histor I Boundary Tow <u>t</u> : Ordu Sep <u>tts</u> : Forr Villa <u>t</u> : Ordu Jul	<b>Ty</b> Docume n er in Cou 30, 198 ned as t ge er in Cou 15, 1903	ent Search (url to search results page of Annexation PDF's) Effective Date: Authority Date: 3, p. 2777 he Town of Millet. Effective Date: Authority Date: Authority Date:	August 31, 1983 June 17, 1903



## **Contacts Profile**

Created on 5/3/2024 12:49:21PM

## Town of Millet

#### Web Site: <u>www.millet.ca</u> Email: millet@millet.ca

Hours of Operation: 8:30am-4:00pm Mon-Fri

#### Mayor Doug Peel

Email: millet@millet.ca

#### Councillors

Michael Bennett Susie Petrisor Rebecca Frost Mathew Starky Gerdie Hogstead Charlene Van de Kraats

#### **Chief Administrative Officer**

Lisa Schoening Email: millet@millet.ca

#### MLA & Constituency

Honourable Rick Wilson, Maskwacis-Wetaskiwin

The Municipal Profiles are a compilation of statistical, financial, and other information about municipalities in the Province of Alberta. The information is based on reports submitted and data made available to Alberta Municipal Affairs as of today. The Ministry is not responsible for the accuracy of the information. Users are encouraged to verify the accuracy of the information contained in the Municipal Profiles before relying on it

Municipal Code: 0219

PO Box 270 Millet, AB TOC 1Z0 Phone: 780-387-4554 Fax: 780-387-4459



## **Statistics Profile** Created on 5/3/2024 12:51:02PM

## Town of Millet

Municipal Code:0219

#### Membership in regional services commissions

Capital Region Assessment Services Commission

Capital Region Southwest Water Services Commission

	<u>2021</u>	<u>2020</u>	<u>2019</u>	<u>2018</u>	<u>2017</u>
Population			1,945	1,945	1,945
Total Full-Time Municipal Positions	13	12	14	14	14
Total Area of Municipality (Hectares)	667.0	667.0	667.0	643.4	357.0
Number of Hamlets (Specialized Municipalities & Municipal Districts Only)					
Length of all Open Roads Maintained (Kilometers)	36.00	36.00	36.00	36.00	28.00
Water Mains Length (Kilometers)	13.50	13.50	13.50	13.50	13.50
Wastewater Mains Length (Kilometers)	14.50	14.50	14.50	14.50	14.50
Storm Drainage Mains Length (Kilometers)	3.00	3.00	3.00	3.00	3.00
Number of Residences (Summer Villages Only)					
Number of Dwelling Units	894	894	894	894	894

berta Government

Created on 5/3/2024 12:52:26PM

## Town of Millet

Assets	<u>2021</u>	<u>2020</u>	<u>2019</u>
Cash and Temporary Investments	\$2,259,439	\$3,356,318	\$3,704,558
Taxes & Grants in Place of Taxes Receivable	¥ ,,	¥-))	··· · · · · · · · · · · · · · · · · ·
Current	113,623	206,597	187,611
Arrears	99,082	189,740	131,563
Allowance	(26,185)	0	0
Receivable From Other Governments	566,639	1,482,090	895,480
Loans Receivable	0	0	0
Trade and Other Receivables	592,103	365,041	324,191
Debt Charges Recoverable	0	0	0
Inventories Held for Resale			
Land	0	0	0
Other	0	0	0
Long Term Investments	0	0	0
Other Current Assets	0	0	0
Other Long Term Assets	0	0	0
Total Financial Assets	\$3,604,701	\$5,599,786	\$5,243,403
Liabilities			
Temporary Loans Payable	\$0	\$0	\$0
Payable to Other Governments	0	0	0
Accounts Payable & Accrued Liabilities	953,453	548,071	269,687
Deposit Liabilities	11,164	17,231	230,802
Deferred Revenue	348,690	1,518,483	1,766,200
Long Term Debt	1,642,241	401,986	441,384
Other Current Liabilities	0	0	0
Other Long Term Liabilities	0	0	0
Total Liabilities	\$2,955,548	\$2,485,771	\$2,708,073
Net Financial Assets (Net Debt)	\$649,153	\$3,114,015	\$2,535,330
Non-Financial Assets			
Tangible Capital Assets	\$19,628,418	\$15,521,062	\$15,028,637
Inventory for Consumption	1,007	1,310	2,016
Prepaid Expenses	146,149	84,831	72,575
Total Non-Financial Assets	\$19,777,948	\$15,636,496	\$15,110,320
Accumulated Surplus	\$20,427,101	\$18,750,511	\$17,645,650

The Municipal Profiles are a compilation of statistical, financial, and other information about municipalities in the Province of Alberta. The information is based on reports submitted and data made available to Alberta Municipal Affairs as of today. The Ministry is not responsible for the accuracy of the information. Users are encouraged to verify the accuracy of the information contained in the Municipal Profiles before relying on it

Municipal Code: 0219



Created on 5/3/2024 12:52:26PM

Town of Millet		Μι	unicipal Code: 0219
	<u>2021</u>	<u>2020</u>	<u>2019</u>
Accumulated Surplus			
Unrestricted Surplus	129,574	316,411	0
Restricted Surplus	2,311,350	3,315,024	3,058,397
Equity in Tangible Capital Assets	17,986,177	15,119,076	14,587,253

	<u>2021</u>	<u>2020</u>	<u>2019</u>
Debt Limit Information			
Debt limit	6,283,116	5,985,863	5,823,728
Actual debt	1,642,241	401,986	441,384
Debt servicing limit	1,047,186	997,644	970,621
Actual servicing	141,165	37,958	56,057
Education Taxes	592,580	602,596	604,163



# Property Tax Rates Profile

Created on 5/3/2024 12:53:40PM

# Town of Millet

Municipal Code: 0219

## Property Tax Rates (expressed in mills)

2022	<u>Residential/</u> <u>Farmland</u>	<u>Non-Residential</u>
Municipal Tax Rate	8.5107	14.9930
Education - Alberta School Foundation Fund Tax Rate	2.6405	3.8345
Allowance For Non-Collection of Requisitioned Taxes	0	0
Seniors Lodge Accommodation Tax Rate	0.2245	0.2245

2021	<u>Residential/</u> <u>Farmland</u>	<u>Non-Residential</u>
Municipal Tax Rate	8.4250	14.7850
Education - Alberta School Foundation Fund Tax Rate	2.7410	3.9760
Allowance For Non-Collection of Requisitioned Taxes	0	0
Seniors Lodge Accommodation Tax Rate	0.2100	0.2100

2020	<u>Residential/</u> <u>Farmland</u>	Non-Residential
Municipal Tax Rate	8.0860	14.3860
Education - Alberta School Foundation Fund Tax Rate	2.6430	3.9060
Allowance For Non-Collection of Requisitioned Taxes	0	0
Seniors Lodge Accommodation Tax Rate	0.2060	0.2060

1berta Government

## Assessment Profile

Created on 5/3/2024 12:55:07PM

Town of Millet			Municipal Code: 0219
	<u>2024</u>	<u>2023</u>	<u>2022</u>
Equalized Assessment			
Residential	\$201,115,581	\$185,766,650	\$181,940,755
Farmland	70,300	68,600	68,600
Non-residential	30,720,767	22,169,225	21,550,759
Non-residential linear	3,682,390	3,467,550	3,396,760
Non-residential railway	0	0	0
Non-res. co-generating M&E	0	0	0
Machinery and equipment	128,400	124,600	126,020
Total =	\$235,717,438	\$211,596,625	\$207,082,894
Equalized municipal tax rates*	0	0	0.0090
• * The formula is to divide prior year's Municipal	Property Taxes by current y	year's Total Equalized Ass	essment
Assessment Statistics			
Total assessment services cost	\$0	\$0	\$0
Number of Asst. Complaints Heard by Assessment Review Board	0	0	0

Govern	ment		Created on 5/3/2024 12:47:25PM	
Town of	Morin	ville		Municipal Code: 02
Location De	escriptio	n	View Location Map (url to the pdf location map)	
Twp	Rge	Mer	Longitude	Latitude
55	25	W4	113°39'	53°48'
-		-	nt Search (url to search results page of Annexation PDF's)	
Municipal B		<u>Docume</u>	nt <u>Search</u> (url to search results page of Annexation PDF's) Effective Date:	April 18, 1911
<u>Municipal B</u> <u>Status</u> :	<u>oundary</u> Tow	<u>Docume</u> n	,,, , ,, ,, ,, , ,, , ,, , ,, , ,, , ,, , , , , , , , , , , , , , , , , , , ,	April 18, 1911 April 21, 1911
Incorporation Municipal B Status: Authority: Gazette:	oundary Tow Proc	Documer Documer n clamatior	Effective Date:	•
<u>Municipal B</u> <u>Status</u> : <u>Authority</u> : <u>Gazette</u> :	oundary Tow Proc Apr	n Documer n clamatior 29, 1911	n Order in Council <u>Effective Date</u> : <u>Authority Date</u> :	•
<u>Municipal B</u> <u>Status</u> : <u>Authority</u> :	oundary Tow Proc Apr	n Documer clamatior 29, 1911 ablished 1	n Order in Council <u>Authority Date</u> : p. 201 and (Corrected Notice) May 15, 1911	•
<u>Municipal B</u> <u>Status</u> : <u>Authority</u> : <u>Gazette</u> : <u>Comments</u>	oundary Tow Proo Apr Esta Villa	n clamatior 29, 1911 ablished t	Definition of Morinville. Effective Date: <u>Authority Date</u> : <u>Authority Date}: <u>Authority Date}: <u>Author</u></u></u>	April 21, 1911

The Municipal Profiles are a compilation of statistical, financial, and other information about municipalities in the Province of Alberta. The information is based on reports submitted and data made available to Alberta Municipal Affairs as of today. The Ministry is not responsible for the accuracy of the information. Users are encouraged to verify the accuracy of the information contained in the Municipal Profiles before relving on it



## **Contacts Profile**

Created on 5/3/2024 12:49:22PM

# Town of Morinville

#### Web Site: www.morinville.ca

Email: info@morinville.ca

#### Hours of Operation:

8:00am-12:30pm, 1:00pm-4:30pm Mon-Fri

#### Mayor

Simon Boersma Email: simon.boersma@morinville.ca

#### Councillors

Jenn Anheliger Scott Richardson Rebecca E.M. Balanko Maurice St. Denis Stephen Dafoe Ray White

#### **Chief Administrative Officer**

Naleen Narayan Email: naleen.narayan@morinville.ca

#### MLA & Constituency

Honourable Dale Nally, Morinville-St. Albert

The Municipal Profiles are a compilation of statistical, financial, and other information about municipalities in the Province of Alberta. The information is based on reports submitted and data made available to Alberta Municipal Affairs as of today. The Ministry is not responsible for the accuracy of the information. Users are encouraged to verify the accuracy of the information contained in the Municipal Profiles before relying on it

Municipal Code: 0224

10125 - 100 Avenue Morinville, AB T8R 1L6 Phone: 780-939-4361 Fax: 780-939-5633



Statistics Profile Created on 5/3/2024 12:51:02PM

Town of Morinville

Municipal Code:0224

#### Membership in regional services commissions

Alberta Capital Region Wastewater Commission

Roseridge Waste Management Services Commission

	<u>2021</u>	<u>2020</u>	<u>2019</u>	<u>2018</u>	<u>2017</u>
Population			9,893	9,893	9,893
Total Full-Time Municipal Positions	84	84	89	77	74
Total Area of Municipality (Hectares)	1,132.0	1,132.0	1,132.0	1,134.0	1,134.0
Number of Hamlets (Specialized Municipalities & Municipal Districts Only)					
Length of all Open Roads Maintained (Kilometers)	65.87	65.87	65.87	65.87	65.87
Water Mains Length (Kilometers)	58.20	58.20	58.20	58.20	58.20
Wastewater Mains Length (Kilometers)	43.20	43.20	43.20	43.20	43.20
Storm Drainage Mains Length (Kilometers)	18.20	18.20	18.20	18.20	18.20
Number of Residences (Summer Villages Only)					
Number of Dwelling Units	3,954	3,954	3,954	3,880	3,801

hosta

Created on 5/3/2024 12:52:27PM

### Town of Morinville

<u>2021</u> 2020 <u>2019</u> Assets \$7,374,239 \$5,235,597 \$5,501,643 Cash and Temporary Investments Taxes & Grants in Place of Taxes Receivable Current 430,724 377,633 368,616 Arrears 182,305 181,197 334,012 (116, 210)(116, 210)(234.058)Allowance **Receivable From Other Governments** 1,441,285 3,306,247 4,173,360 972,185 Loans Receivable 0 0 Trade and Other Receivables 960,003 1,436,556 1.088,717 **Debt Charges Recoverable** 0 0 0 Inventories Held for Resale Land 0 0 0 Other 0 0 0 0 0 0 Long Term Investments 0 0 0 Other Current Assets 0 0 0 Other Long Term Assets **Total Financial Assets** \$11,244,531 \$10,421,020 \$11,232,290 Liabilities \$0 \$0 \$2,425,476 **Temporary Loans Payable** Payable to Other Governments 0 0 0 2,550,656 3,565,603 2,984,532 Accounts Payable & Accrued Liabilities **Deposit Liabilities** 249,365 279,622 215,158 **Deferred Revenue** 1,819,295 360,409 271,640 Long Term Debt 20,354,442 19,314,869 18,224,397 Other Current Liabilities 0 0 0 0 Other Long Term Liabilities 0 0 **Total Liabilities** \$23,934,185 \$24,560,076 \$24,121,203 \$(12,689,654) \$(14,139,056) \$(12,888,913) Net Financial Assets (Net Debt) **Non-Financial Assets Tangible Capital Assets** \$145,830,608 \$148,655,442 \$149,640,009 Inventory for Consumption 0 0 0 Prepaid Expenses 76,653 49,366 66.805 **Total Non-Financial Assets** \$145,907,261 \$148,704,808 \$149,706,814 Accumulated Surplus \$133,217,607 \$134,565,752 \$136,817,901

The Municipal Profiles are a compilation of statistical, financial, and other information about municipalities in the Province of Alberta. The information is based on reports submitted and data made available to Alberta Municipal Affairs as of today. The Ministry is not responsible for the accuracy of the information. Users are encouraged to verify the accuracy of the information contained in the Municipal Profiles before relving on it

Municipal Code: 0224



Created on 5/3/2024 12:52:27PM

Town of Morinville Municipal			lunicipal Code: 0224
	<u>2021</u>	<u>2020</u>	<u>2019</u>
Accumulated Surplus			
Unrestricted Surplus	0	0	0
Restricted Surplus	6,701,868	6,264,752	5,138,382
Equity in Tangible Capital Assets	126,515,739	128,301,000	131,679,519

	<u>2021</u>	<u>2020</u>	<u>2019</u>
Debt Limit Information			
Debt limit	33,824,420	34,650,162	33,326,901
Actual debt	19,314,869	20,354,442	18,224,397
Debt servicing limit	5,637,403	5,775,027	5,554,484
Actual servicing	1,631,707	1,631,708	1,446,408
Education Taxes	3,624,447	3,624,447	3,599,882



# Property Tax Rates Profile

Created on 5/3/2024 12:53:40PM

# Town of Morinville

Municipal Code: 0224

### Property Tax Rates (expressed in mills)

2022	<u>Residential/</u> <u>Farmland</u>	<u>Non-Residential</u>
Municipal Tax Rate	7.9697	8.7665
Education - Alberta School Foundation Fund Tax Rate	2.6092	3.4786
Allowance For Non-Collection of Requisitioned Taxes	0	0
Seniors Lodge Accommodation Tax Rate	0.0851	0.0851

2021	<u>Residential/</u> <u>Farmland</u>	<u>Non-Residential</u>
Municipal Tax Rate	7.5901	11.8510
Education - Alberta School Foundation Fund Tax Rate	2.5648	3.8213
Allowance For Non-Collection of Requisitioned Taxes	0	0
Seniors Lodge Accommodation Tax Rate	0.1000	0.1000

2020	<u>Residential/</u> <u>Farmland</u>	Non-Residential
Municipal Tax Rate	7.5126	8.2639
Education - Alberta School Foundation Fund Tax Rate	2.5253	3.8302
Allowance For Non-Collection of Requisitioned Taxes	0	0
Seniors Lodge Accommodation Tax Rate	0.0949	0.0949



### Assessment Profile

Created on 5/3/2024 12:55:08PM

Town of Morinville			Municipal Code: 0224
	<u>2024</u>	<u>2023</u>	<u>2022</u>
Equalized Assessment			
Residential	\$1,209,554,530	\$1,169,242,146	\$1,138,519,879
Farmland	271,500	271,270	271,270
Non-residential	172,054,302	165,620,901	173,357,120
Non-residential linear	12,607,830	11,723,440	11,982,720
Non-residential railway	0	0	0
Non-res. co-generating M&E	0	0	0
Machinery and equipment	2,445,640	2,030,810	2,083,010
Total =	\$1,396,933,802	\$1,348,888,567	\$1,326,213,999
Equalized municipal tax rates*	0	0	0.0078
* The formula is to divide prior year's Municipa	l Property Taxes by current	year's Total Equalized As	sessment
Assessment Statistics			
Total assessment services cost	\$0	\$0	\$0
Number of Asst. Complaints Heard by Assessment Review Board	0	0	0

Gover	rnment	Created on 5/3/2	History Profile 024 12:47:25PM	
Town c	of Mund	are		Municipal Code: 02
Location [	Descriptio	n <u>View Location Ma</u>	o (url to the pdf location map)	
Twp	Rge	Mer	Longitude	Latitude
53	16	W4	112°20'	53°36'
ncorpora	tion Histo	-	arch regulta page of Appayation RDE's)	
Incorpora Municipal	tion Histo Boundary	<b>'Y</b> Document Search (url to se	arch results page of Annexation PDF's)	
Incorpora Municipal <u>Status</u> :	tion Histor Boundary Tow	r <b>y</b> Document Search (url to se	Effective Date:	•
Incorpora <u>Municipal</u> <u>Status</u> : <u>Authority</u>	tion Histor Boundary Tow : Prod	r <b>y</b> <u>Document Search</u> (url to se n clamation Order in Council 9	Effective Date:	January 04, 1951 January 04, 1951
Incorpora Municipal Status: Authority Gazette:	tion Histor Boundary Tow : Prod	<b>ry</b> <u>Document Search</u> (url to se n clamation Order in Council 9 15, 1951, p. 1	/51 <u>Effective Date</u> : Authority Date:	•
Incorpora <u>Municipal</u> <u>Status</u> : <u>Authority</u> <u>Gazette</u> :	tion Histor Boundary Tow : Prod	r <b>y</b> <u>Document Search</u> (url to se n clamation Order in Council 9	/51 <u>Effective Date</u> : Authority Date:	•
Incorpora <u>Municipal</u> <u>Status</u> : <u>Authority</u>	tion Histor Boundary Tow : Prod	<b>Ty</b> <u>Document Search</u> (url to se n clamation Order in Council 9 15, 1951, p. 1 ned as the Town of Mundare	/51 <u>Effective Date</u> : Authority Date:	January 04, 1951
Incorpora <u>Municipal</u> <u>Status</u> : <u>Authority</u> <u>Gazette</u> : <u>Comment</u>	tion Histor Boundary Tow : Prod Jan <u>:s</u> : Forn Villa	<b>Ty</b> <u>Document Search</u> (url to se n clamation Order in Council 9 15, 1951, p. 1 ned as the Town of Mundare	/51 <u>Effective Date</u> : /51 <u>Authority Date</u> :	•
Incorpora Municipal Status: Authority Gazette: Comment Status:	tion Histor Boundary Tow : Prov Jan ts: Forn ts: Forn Villa : Ord Mar	<b>ry</b> <u>Document Search</u> (url to seen n clamation Order in Council 9 15, 1951, p. 1 med as the Town of Mundare	/51 <u>Effective Date</u> : Authority Date: Authority Date: <u>Effective Date</u> : <u>Authority Date</u> :	January 04, 1951 March 06, 1907

The Municipal Profiles are a compilation of statistical, financial, and other information about municipalities in the Province of Alberta. The information is based on reports submitted and data made available to Alberta Municipal Affairs as of today. The Ministry is not responsible for the accuracy of the information. Users are encouraged to verify the accuracy of the information contained in the Municipal Profiles before relving on it



### **Contacts Profile**

Created on 5/3/2024 12:49:22PM

# Town of Mundare

#### Web Site: www.mundare.ca Email: info@mundare.ca

### Hours of Operation:

9:00am-5:00pm Mon-Fri

#### Mayor

Cheryl Calinoiu Email: ccalinoiu@mundare.ca

#### Councillors

Danika Brison Irene Talaga

**Rick Patrie** 

Glen Rozumniak

#### **Chief Administrative Officer**

Colin Zyla Email: cao@mundare.ca

#### **MLA & Constituency**

Honourable Jackie Armstrong-Homeniuk, Fort Saskatchewan-Vegreville

The Municipal Profiles are a compilation of statistical, financial, and other information about municipalities in the Province of Alberta . The information is based on reports submitted and data made available to Alberta Municipal Affairs as of today. The Ministry is not responsible for the accuracy of the information. Users are encouraged to verify the accuracy of the information contained in the Municipal Profiles before relvina on it 1

Municipal Code: 0227

PO Box 348 Mundare, AB T0B 3H0 Phone: 780-764-3929 Fax: 780-764-2003



# Statistics Profile

Created on 5/3/2024 12:51:02PM

# Town of Mundare

Municipal Code:0227

#### Membership in regional services commissions

John S. Batiuk Regional Water Commission

St. Michael Regional Solid Waste Commission

	<u>2021</u>	<u>2020</u>	<u>2019</u>	<u>2018</u>	<u>2017</u>
Population			852	852	852
Total Full-Time Municipal Positions	6	6	6	6	6
Total Area of Municipality (Hectares)	424.0	424.0	424.0	427.0	427.0
Number of Hamlets (Specialized Municipalities & Municipal Districts Only)					
Length of all Open Roads Maintained (Kilometers)	18.00	18.00	18.00	18.00	18.00
Water Mains Length (Kilometers)	11.03	11.03	11.00	11.00	11.00
Wastewater Mains Length (Kilometers)	10.03	10.03	10.00	10.00	10.00
Storm Drainage Mains Length (Kilometers)	0.60	0.60	0.60	0.60	0.60
Number of Residences (Summer Villages Only)					
Number of Dwelling Units	453	449	449	449	449

lberta Government

Municipal Code: 0227

Created on 5/3/2024 12:52:27PM

### Town of Mundare

Annata	<u>2021</u>	<u>2020</u>	<u>2019</u>
Assets	¢1 106 294	¢067 604	¢677.047
Cash and Temporary Investments Taxes & Grants in Place of Taxes Receivable	\$1,106,284	\$967,504	\$677,847
	02.274	127 510	140 200
Current	92,274 245,060	137,510	142,380
Arrears	(139,935)	290,006 (134,435)	234,000 (134,435)
Allowance Receivable From Other Governments	372,055	101,919	321,869
Loans Receivable	0	0	521,809 0
	57,650	74,521	65,145
Trade and Other Receivables	0,050	0	03,143
Debt Charges Recoverable Inventories Held for Resale	0	0	0
Land	9,164	9,164	9,164
Other	0,10 <del>4</del>	3, 10 <del>4</del> 0	9,10 <del>4</del> 0
	0	0	0
Long Term Investments Other Current Assets	188	1,424	0
Other Long Term Assets	0	0	0
	\$1,742,740		\$1,315,970
Liabilities —	ψ1,1 <del>1</del> 2,1 <del>1</del> 0	ψ1,447,010	<i><i><i></i></i></i>
Temporary Loans Payable	\$0	\$0	\$0
Payable to Other Governments	0	0	0
Accounts Payable & Accrued Liabilities	104,298	323,197	162,066
Deposit Liabilities	7,627	5,627	6,427
Deferred Revenue	852,396	727,839	818,021
Long Term Debt	1,599,165	1,443,392	1,265,885
Other Current Liabilities	0	0	5,265
Other Long Term Liabilities	266,000	0	0
Total Liabilities	\$2,829,486	\$2,500,055	\$2,257,664
Net Financial Assets (Net Debt)	\$(1,086,746)	\$(1,052,442)	\$(941,694)
Non-Financial Assets			
Tangible Capital Assets	\$11,615,246	\$11,759,249	\$10,970,492
Inventory for Consumption	0	0	0
Prepaid Expenses	17,371	16,176	11,514
Total Non-Financial Assets	\$11,632,617	\$11,775,425	\$10,982,006
Accumulated Surplus	\$10,545,871	\$10,722,983	\$10,040,312



Created on 5/3/2024 12:52:27PM

Town of Mundare		Mu	nicipal Code: 0227
	<u>2021</u>	<u>2020</u>	<u>2019</u>
Accumulated Surplus			
Unrestricted Surplus	180,369	100,853	101,648
Restricted Surplus	349,421	306,273	234,057
Equity in Tangible Capital Assets	10,016,081	10,315,857	9,704,607

	<u>2021</u>	<u>2020</u>	<u>2019</u>
Debt Limit Information			
Debt limit	2,939,838	2,815,782	2,722,371
Actual debt	1,599,165	1,443,392	1,265,885
Debt servicing limit	489,973	469,297	453,729
Actual servicing	170,751	153,742	138,248
Education Taxes	258,149	266,168	260,929



# Property Tax Rates Profile

Created on 5/3/2024 12:53:40PM

# Town of Mundare

Municipal Code: 0227

### Property Tax Rates (expressed in mills)

2022	<u>Residential/</u> <u>Farmland</u>	<u>Non-Residential</u>
Municipal Tax Rate	8.1250	11.7766
Education - Alberta School Foundation Fund Tax Rate	2.6519	3.7844
Allowance For Non-Collection of Requisitioned Taxes	0	0
Seniors Lodge Accommodation Tax Rate	0.4314	0.4314

2021	<u>Residential/</u> <u>Farmland</u>	<u>Non-Residential</u>
Municipal Tax Rate	8.1050	12.6000
Education - Alberta School Foundation Fund Tax Rate	2.5895	3.8657
Allowance For Non-Collection of Requisitioned Taxes	0	0
Seniors Lodge Accommodation Tax Rate	0.3749	0.3749

2020	<u>Residential/</u> <u>Farmland</u>	Non-Residential
Municipal Tax Rate	8.0500	13.4300
Education - Alberta School Foundation Fund Tax Rate	2.5910	3.9241
Allowance For Non-Collection of Requisitioned Taxes	0	0
Seniors Lodge Accommodation Tax Rate	0.3913	0.3913

1berta Government

### Assessment Profile

Created on 5/3/2024 12:55:08PM

Town of Mundare		Ν	/unicipal Code: 0227
	<u>2024</u>	<u>2023</u>	<u>2022</u>
Equalized Assessment			
Residential	\$84,999,663	\$84,729,716	\$83,371,109
Farmland	85,740	85,740	85,740
Non-residential	12,179,098	10,793,627	10,150,310
Non-residential linear	1,907,450	1,779,930	1,867,410
Non-residential railway	0	0	0
Non-res. co-generating M&E	0	0	0
Machinery and equipment	1,438,580	1,361,640	1,329,650
Total =	\$100,610,531	\$98,750,653	\$96,804,219
Equalized municipal tax rates*	0	0	0.0101
* The formula is to divide prior year's Municipal	Property Taxes by current y	ear's Total Equalized Asse	essment
Assessment Statistics			
Total assessment services cost	\$0	\$0	\$0
Number of Asst. Complaints Heard by Assessment Review Board	0	0	0

Gover	entropy rnment		on and History Prof on 5/3/2024 12:47:25PM		
Town o	of Nanto	n			Municipal Code: 02
Location I	Descriptio	n <u>View Loc</u>	ation Map (url to the pdf lo	cation map)	
Twp	Rge	Mer		Longitude	Latitude
16	28	W4		113°46'	50°21'
Incorpora	tion Histor	y	Villow Creek No. 26	of Approvation PDE's)	
Incorpora Municipal	tion Histor	y Document Search	Villow Creek No. 26 (url to search results page		
Incorpora <u>Municipal</u> <u>Status</u> :	tion Histor Boundary Tow	y Document Search	(url to search results page	Effective Date:	August 09, 1907
Incorpora <u>Municipal</u> <u>Status</u> : Authority	tion Histor Boundary Tow : Prod	<b>y</b> Document Search n clamation Order in	(url to search results page		August 09, 1907 August 02, 1907
Incorpora <u>Municipal</u> <u>Status</u> : <u>Authority</u> <u>Gazette</u> :	tion Histor Boundary Tow : Proc	<b>y</b> Document Search n clamation Order in 15, 1907, p. 5	(url to search results page Council 466/07	Effective Date:	•
Incorpora <u>Municipal</u> <u>Status</u> : <u>Authority</u> <u>Gazette</u> :	tion Histor Boundary Tow : Proc	<b>y</b> Document Search n clamation Order in	(url to search results page Council 466/07	Effective Date:	•
Incorpora <u>Municipal</u> <u>Status</u> : <u>Authority</u> <u>Gazette</u> : <u>Comment</u>	tion Histor Boundary Tow : Proc	<b>y</b> Document Search n clamation Order in 15, 1907, p. 5 cted as the Town of	(url to search results page Council 466/07	Effective Date:	•
Incorpora	tion Histor Boundary Tow : Proc Aug ts: Erec Villa	<b>y</b> Document Search n clamation Order in 15, 1907, p. 5 cted as the Town of	<i>(url to search results page</i> Council 466/07 <sup>:</sup> Nanton.	Effective Date: Authority Date:	August 02, 1907
Incorpora <u>Municipal</u> <u>Status</u> : <u>Authority</u> <u>Gazette</u> : <u>Comment</u> <u>Status</u> :	tion Histor Boundary Tow : Proo Aug ts: Ereo ts: Ereo Villa : Ord	<b>y</b> Document Search n clamation Order in 15, 1907, p. 5 cted as the Town of ge	<i>(url to search results page</i> Council 466/07 <sup>-</sup> Nanton. 3	Effective Date: Authority Date: Effective Date:	August 02, 1907 June 22, 1903

The Municipal Profiles are a compilation of statistical, financial, and other information about municipalities in the Province of Alberta. The information is based on reports submitted and data made available to Alberta Municipal Affairs as of today. The Ministry is not responsible for the accuracy of the information. Users are encouraged to verify the accuracy of the information contained in the Municipal Profiles before relving on it



### **Contacts Profile**

Created on 5/3/2024 12:49:23PM

# Town of Nanton

Web Site: www.nanton.ca

#### Email: cao@nanton.ca

Hours of Operation: 8:30am-4:00pm Mon-Fri

#### Mayor

Jennifer Handley Email: jhandley@nanton.ca

#### Councillors

Victor Richard Czop David Kirk Mitchell John Dozeman Kenneth Sorenson Roger Miller Kevin Todd

#### **Chief Administrative Officer**

Neil Smith Email: cao@nanton.ca

#### MLA & Constituency

Chelsae Petrovic, Livingstone-Macleod

The Municipal Profiles are a compilation of statistical, financial, and other information about municipalities in the Province of Alberta. The information is based on reports submitted and data made available to Alberta Municipal Affairs as of today. The Ministry is not responsible for the accuracy of the information. Users are encouraged to verify the accuracy of the information contained in the Municipal Profiles before relying on it

Municipal Code: 0232

PO Box 609 Nanton, AB T0L 1R0 Phone: 403-646-2029 Fax: 403-646-2653



### Statistics Profile Created on 5/3/2024 12:51:02PM

Town of Nanton

Municipal Code:0232

#### Membership in regional services commissions

Foothills Regional Emergency Services Commission

- Foothills Regional Services Commission
- Oldman River Regional Services Commission

	<u>2021</u>	<u>2020</u>	<u>2019</u>	<u>2018</u>	<u>2017</u>
Population			2,181	2,181	2,181
Total Full-Time Municipal Positions	17	16	17	17	18
Total Area of Municipality (Hectares)	478.0	478.0	478.0	480.1	480.1
Number of Hamlets (Specialized Municipalities & Municipal Districts Only)					
Length of all Open Roads Maintained (Kilometers)	20.00	20.00	20.00	20.00	20.00
Water Mains Length (Kilometers)	23.68	23.68	23.68	23.68	23.68
Wastewater Mains Length (Kilometers)	19.50	19.50	19.50	19.50	19.50
Storm Drainage Mains Length (Kilometers)	5.92	5.92	5.92	5.92	5.92
Number of Residences (Summer Villages Only)					
Number of Dwelling Units	1,047	1,041	1,040	949	940

lberta Government

Created on 5/3/2024 12:52:27PM

### Town of Nanton

Municipal Code: 0232

	2021	<u>2020</u>	2019
Assets	<u></u>		
Cash and Temporary Investments	\$5,703,820	\$4,269,292	\$4,102,428
Taxes & Grants in Place of Taxes Receivable			
Current	82,144	142,810	35,725
Arrears	57,477	76,734	143,937
Allowance	0	0	0
Receivable From Other Governments	58,103	69,128	126,611
Loans Receivable	0	0	0
Trade and Other Receivables	299,183	0	0
Debt Charges Recoverable	0	272,708	266,047
Inventories Held for Resale			
Land	283,344	287,603	289,106
Other	0	0	0
Long Term Investments	504,833	727,272	714,482
Other Current Assets	0	0	0
Other Long Term Assets	0	0	0
Total Financial Assets	\$6,988,904	\$5,845,547	\$5,678,336
Temporary Loans Payable	\$0	\$0	\$0
Payable to Other Governments	0	0	0
Accounts Payable & Accrued Liabilities	290,696	385,563	468,096
Deposit Liabilities	117,361	0	117,671
Deferred Revenue	417,107	348,881	214,577
Long Term Debt	773,516	803,136	831,857
Other Current Liabilities	0	0	0
Other Long Term Liabilities	0	0	0
- Total Liabilities		<u>_</u>	\$1,632,201
- Net Financial Assets (Net Debt)	\$5,390,224	\$4,307,967	\$4,046,135
Non-Financial Assets			
Tangible Capital Assets	\$37,834,639	\$38,001,309	\$37,861,137
Inventory for Consumption	0	0	0
Prepaid Expenses	103,555	112,329	105,622
Total Non-Financial Assets	\$37,938,194	\$38,113,638	\$37,966,759
Accumulated Surplus	\$43,328,418	\$42,421,605	\$42,012,894



Created on 5/3/2024 12:52:27PM

Town of Nanton	Mu	inicipal Code: 0232	
Assumulated Sumlus	<u>2021</u>	<u>2020</u>	<u>2019</u>
Accumulated Surplus			
Unrestricted Surplus	380,827	153,765	126,318
Restricted Surplus	5,243,534	4,351,806	4,117,865
Equity in Tangible Capital Assets	37,704,057	37,916,034	37,768,711

	<u>2021</u>	<u>2020</u>	<u>2019</u>
Debt Limit Information			
Debt limit	8,552,453	8,291,079	7,887,239
Actual debt	773,516	803,136	831,857
Debt servicing limit	1,425,409	1,381,847	1,314,540
Actual servicing	52,557	52,557	52,557
Education Taxes	799,178	794,746	856,989



# Property Tax Rates Profile

Created on 5/3/2024 12:53:40PM

# Town of Nanton

Municipal Code: 0232

#### Property Tax Rates (expressed in mills)

2022	<u>Residential/</u> <u>Farmland</u>	<u>Non-Residential</u>
Municipal Tax Rate	9.6671	12.9204
Education - Alberta School Foundation Fund Tax Rate	2.6705	3.8432
Allowance For Non-Collection of Requisitioned Taxes	0	0
Seniors Lodge Accommodation Tax Rate	0.4279	0.4279

2021	<u>Residential/</u> <u>Farmland</u>	<u>Non-Residential</u>
Municipal Tax Rate	9.7681	13.1130
Education - Alberta School Foundation Fund Tax Rate	2.6106	3.8157
Allowance For Non-Collection of Requisitioned Taxes	0	0
Seniors Lodge Accommodation Tax Rate	0.4058	0.4058

2020	<u>Residential/</u> <u>Farmland</u>	Non-Residential
Municipal Tax Rate	9.3623	13.0067
Education - Alberta School Foundation Fund Tax Rate	2.4847	3.3793
Allowance For Non-Collection of Requisitioned Taxes	0	0
Seniors Lodge Accommodation Tax Rate	0.3758	0.3758

1berta Government

### Assessment Profile

Created on 5/3/2024 12:55:08PM

Town of Nanton			Municipal Code: 0232
	<u>2024</u>	<u>2023</u>	<u>2022</u>
Equalized Assessment			
Residential	\$270,007,861	\$248,592,196	\$240,668,194
Farmland	30,820	30,820	30,820
Non-residential	56,288,863	51,846,474	48,556,447
Non-residential linear	4,167,240	3,493,000	3,431,520
Non-residential railway	0	0	0
Non-res. co-generating M&E	0	0	0
Machinery and equipment	5,511,560	5,261,870	5,236,940
Total =	\$336,006,344	\$309,224,360	\$297,923,921
Equalized municipal tax rates*	0	0	0.0131
* The formula is to divide prior year's Municipal		-	
		, · · · · · · · · · · · · · · · ·	
Assessment Statistics			
Total assessment services cost	\$0	\$0	\$0
Number of Asst. Complaints Heard by Assessment Review Board	0	0	0

Govern	nment	•	Location and History Profile Created on 5/3/2024 12:47:26PM	
Town o	f Noble	eford		Municipal Code: 02
Location D	escriptio	n	View Location Map (url to the pdf location map)	
Twp	Rge	Mer	Longitude	Latitude
11	23	W4	113°3'	49°53'
Incorporat	ion Histo	ry		
Incorporat	ion Histo Boundary	r <b>y</b> Docume	ent <u>Search</u> (url to search results page of Annexation PDF's)	
Incorporat <u>Municipal E</u> <u>Status</u> :	ion Histo Boundary Tow	r <b>y</b> Docume	ent <u>Search</u> (url to search results page of Annexation PDF's) <u>Effective Date</u> :	<b>,</b>
<u>Status</u> : <u>Authority</u> :	ion Histor Boundary Tow O.C	r <b>y</b> Docume n . 028/20	ent Search (url to search results page of Annexation PDF's)           Effective Date:           18         Authority Date:	February 28, 2018 February 21, 2018
Incorporat <u>Municipal E</u> <u>Status</u> : <u>Authority</u> : <u>Gazette</u> :	ion Histor Boundary Tow O.C Mar	r <b>y</b> Docume n . 028/20 ch 15,20	ent Search (url to search results page of Annexation PDF's)           Effective Date:           18         Authority Date:           018, Page No 8         8	February 21, 2018
Incorporat <u>Municipal E</u> <u>Status</u> : <u>Authority</u> : <u>Gazette</u> :	ion Histor Boundary Tow O.C Mar	r <b>y</b> Docume n . 028/20 ch 15,20	ent Search (url to search results page of Annexation PDF's)           Effective Date:           18         Authority Date:	February 21, 2018
Incorporat <u>Municipal F</u> <u>Status</u> : <u>Authority</u> :	ion Histor Boundary Tow O.C Mar	r <b>y</b> Docume n . 028/20 ch 15,20 ctive Fel	ent Search (url to search results page of Annexation PDF's)           Effective Date:           18         Authority Date:           018, Page No 8         8	February 21, 2018 eford
Incorporat <u>Municipal E</u> <u>Status</u> : <u>Authority</u> : <u>Gazette</u> : <u>Comments</u>	ion Histor Boundary Tow O.C Mar <u>s</u> : Effe Villa	r <b>y</b> Docume n . 028/20 ch 15,20 ctive Fel	ent Search (url to search results page of Annexation PDF's) Effective Date: 18 Authority Date: 018, Page No 8 b.28,2018 the name of Village of Nobleford to the Town of Nobl Effective Date:	February 21, 2018
Incorporat Municipal E Status: Authority: Gazette: Comments Status:	ion Histor Boundary Tow O.C Mar <u>s</u> : Effe Villa Mini	ry Docume n . 028/20 ch 15,20 ctive Fel	ent Search (url to search results page of Annexation PDF's) Effective Date: 18 Authority Date: 018, Page No 8 b.28,2018 the name of Village of Nobleford to the Town of Nobl Effective Date:	February 21, 2018 eford February 28, 1918

The Municipal Profiles are a compilation of statistical, financial, and other information about municipalities in the Province of Alberta. The information is based on reports submitted and data made available to Alberta Municipal Affairs as of today. The Ministry is not responsible for the accuracy of the information. Users are encouraged to verify the accuracy of the information contained in the Municipal Profiles before relving on it



### **Contacts Profile**

Created on 5/3/2024 12:49:23PM

### Town of Nobleford

Web Site: <u>www.nobleford.ab.ca</u> Email: admin@nobleford.ca

### Hours of Operation:

9:00am-4:00pm Tue-Fri

#### Mayor

Joan Boeder Email: boeder.j@nobleford.ca

#### Councillors

Melissa Jensen Marinus de Leeuw

Corne Mans

William Oudshoorn

#### **Chief Administrative Officer**

Joseph (Joe) Hutter Email: cao@nobleford.ca

#### MLA & Constituency

Honourable Joseph Schow, Cardston-Siksika

The Municipal Profiles are a compilation of statistical, financial, and other information about municipalities in the Province of Alberta. The information is based on reports submitted and data made available to Alberta Municipal Affairs as of today. The Ministry is not responsible for the accuracy of the information. Users are encouraged to verify the accuracy of the information contained in the Municipal Profiles before relying on it

Municipal Code: 0236

PO Box 67, 906 Highway Avenue Nobleford, AB T0L 1S0 **Phone:** 403-824-3555 **Fax:** 403-824-3553



### Statistics Profile Created on 5/3/2024 12:51:03PM

Town of Nobleford

Municipal Code:0236

#### Membership in regional services commissions

Lethbridge Regional Waste Management Services Commission

Oldman River Regional Services Commission

	<u>2021</u>	<u>2020</u>	<u>2019</u>	<u>2018</u>	<u>2017</u>
Population			1,278	1,278	1,278
Total Full-Time Municipal Positions	5	4	4	4	4
Total Area of Municipality (Hectares)	203.0	203.0	203.0	207.4	207.4
Number of Hamlets (Specialized Municipalities & Municipal Districts Only)					
Length of all Open Roads Maintained (Kilometers)	14.56	14.56	14.56	14.56	14.56
Water Mains Length (Kilometers)	11.05	11.05	11.05	11.05	11.05
Wastewater Mains Length (Kilometers)	11.42	11.42	11.42	11.42	11.42
Storm Drainage Mains Length (Kilometers)	0.19	0.19	0.19	0.19	0.19
Number of Residences (Summer Villages Only)					
Number of Dwelling Units	480	480	490	485	480



Created on 5/3/2024 12:52:27PM

#### Town of Nobleford

Accumulated Surplus

2021 2020 <u>2019</u> Assets \$3,330,379 \$3,218,539 \$4,711,302 Cash and Temporary Investments Taxes & Grants in Place of Taxes Receivable 12,667 Current 12,335 13,159 Arrears 6,711 0 20,940 0 0 Allowance 465,045 **Receivable From Other Governments** 21,378 21,886 Loans Receivable 0 0 Trade and Other Receivables 190,667 152,470 234,867 **Debt Charges Recoverable** 0 0 Inventories Held for Resale Land 479,491 114,461 283,602 Other 0 0 955,128 945,069 935,206 Long Term Investments 0 0 Other Current Assets 0 0 Other Long Term Assets **Total Financial Assets** \$4,996,089 \$4,908,251 \$6,220,962 Liabilities \$0 \$0 \$0 **Temporary Loans Payable** Payable to Other Governments 0 0 3,680 69,878 339,542 300,645 Accounts Payable & Accrued Liabilities **Deposit Liabilities** 0 0 **Deferred Revenue** 216,383 33,229 1,823,730 Long Term Debt 205.649 187,878 222,645 Other Current Liabilities 0 0 0 0 Other Long Term Liabilities **Total Liabilities** \$474,139 \$578,420 \$2,350,700 \$4,521,950 \$4,329,831 \$3,870,262 Net Financial Assets (Net Debt) **Non-Financial Assets Tangible Capital Assets** \$14,107,626 \$14,096,231 \$11,703,512 Inventory for Consumption 0 0 0 24,998 49.025 Prepaid Expenses **Total Non-Financial Assets** \$14,107,626 \$14,121,229 \$11,752,537

The Municipal Profiles are a compilation of statistical, financial, and other information about municipalities in the Province of Alberta . The information is based on reports submitted and data made available to Alberta Municipal Affairs as of today. The Ministry is not responsible for the accuracy of the information. Users are encouraged to verify the accuracy of the information contained in the Municipal Profiles before relvina on it

\$18,629,576

Municipal Code: 0236

0

0

0

0

0

0

0

0

0

0

\$15,622,799

\$18,451,060



Created on 5/3/2024 12:52:27PM

Town of Nobleford		Ми	unicipal Code: 0236
	<u>2021</u>	<u>2020</u>	<u>2019</u>
Accumulated Surplus			
Unrestricted Surplus	100,000	100,000	100,000
Restricted Surplus	4,609,828	4,460,478	4,041,932
Equity in Tangible Capital Assets	13,919,748	13,890,582	11,480,867

	<u>2021</u>	<u>2020</u>	<u>2019</u>
Debt Limit Information			
Debt limit	1,914,392	2,312,816	2,070,114
Actual debt	187,878	205,650	222,644
Debt servicing limit	319,065	385,469	345,019
Actual servicing	26,864	26,864	26,864
Education Taxes	403,925	393,778	367,108



# Property Tax Rates Profile

Created on 5/3/2024 12:53:40PM

# Town of Nobleford

Municipal Code: 0236

### Property Tax Rates (expressed in mills)

2022	<u>Residential/</u> <u>Farmland</u>	<u>Non-Residential</u>
Municipal Tax Rate	2.5995	4.9914
Education - Alberta School Foundation Fund Tax Rate	2.5583	3.1132
Allowance For Non-Collection of Requisitioned Taxes	0	0
Seniors Lodge Accommodation Tax Rate	0.1408	0.1408

2021	<u>Residential/</u> <u>Farmland</u>	Non-Residential
Municipal Tax Rate	1.0000	3.5000
Education - Alberta School Foundation Fund Tax Rate	2.5600	3.7600
Allowance For Non-Collection of Requisitioned Taxes	0	0
Seniors Lodge Accommodation Tax Rate	0.1476	0.1476

2020	<u>Residential/</u> <u>Farmland</u>	Non-Residential
Municipal Tax Rate	1.0000	3.0000
Education - Alberta School Foundation Fund Tax Rate	2.5500	3.7500
Allowance For Non-Collection of Requisitioned Taxes	0	0
Seniors Lodge Accommodation Tax Rate	0.1449	0.1449



Government

### **Assessment Profile**

Created on 5/3/2024 12:55:09PM

Town of Nobleford			Municipal Code: 0236
	<u>2024</u>	<u>2023</u>	<u>2022</u>
Equalized Assessment			
Residential	\$135,401,195	\$129,231,461	\$117,016,643
Farmland	17,690	22,280	22,280
Non-residential	37,432,547	36,637,150	29,814,925
Non-residential linear	1,627,600	1,372,130	1,335,420
Non-residential railway	0	0	0
Non-res. co-generating M&E	0	0	0
Machinery and equipment	7,900,010	4,243,170	4,360,040
Total =	\$182,379,042	\$171,506,191	\$152,549,308
Equalized municipal tax rates*	0	0	0.0020
* The formula is to divide prior year's Municipal	Property Taxes by current	year's Total Equalized Ass	sessment
Assessment Statistics			
Total assessment services cost	\$0	\$0	\$0
Number of Asst. Complaints Heard by Assessment Review Board	0	0	0

Gove	erta ernment	Location and Created on 5/3/20	•	
Town o	of Okoto	oks		Municipal Code: 02
Location	Descriptio	n <u>View Location Map</u>	(url to the pdf location map)	
Twp	Rge	Mer	Longitude	Latitude
20	29	W4	113°59'	50°44'
Incorpora	ation Histo	-	rch results name of Annevation PDF's)	
Incorpora Municipal	ation Histor	<b>ry</b> Document Search (url to sea	rch results page of Annexation PDF's)	luno 01, 1004
Incorpora Municipal <u>Status</u> :	ation Histor Boundary Tow	<b>ry</b> <u>Document Search</u> (url to sea n	Effective Date:	June 01, 1904 May 20, 1904
Incorpora <u>Municipal</u> <u>Status</u> : <u>Authority</u>	ation Histor I Boundary Tow <u>/</u> : Prod	r <b>y</b> <u>Document Search</u> (url to sea n clamation Order in Council		,
Incorpora <u>Municipal</u> <u>Status</u> : <u>Authority</u> <u>Gazette</u> :	ation Histor Boundary Tow <u>(</u> : Prod May	<b>ry</b> <u>Document Search</u> (url to sea n	Effective Date:	,
Incorpora Municipal <u>Status</u> :	ation Histor Boundary Tow <u>(</u> : Prod May	<b>ry</b> <u>Document Search</u> (url to sean in clamation Order in Council v 31, 1904, p. 6 cted as the Town of Okotoks.	Effective Date:	June 01, 1904 May 20, 1904 October 25, 1899
Incorpora <u>Municipal</u> <u>Status</u> : <u>Authority</u> <u>Gazette</u> : <u>Commen</u>	ation Histo I Boundary Tow <u>(</u> : Prov May <u>(ts</u> : Erec Villa <u>(</u> : Ord	<b>ry</b> <u>Document Search</u> ( <i>url to sea</i> n clamation Order in Council v 31, 1904, p. 6 cted as the Town of Okotoks.	<u>Effective Date</u> : <u>Authority Date</u> :	May 20, 1904
Incorpora <u>Municipal</u> <u>Status</u> : <u>Authority</u> <u>Gazette</u> : <u>Commen</u> <u>Status</u> :	ation Histor <u>I Boundary</u> Tow <u>2</u> : Prod May <u>ts</u> : Ered <u>Villa</u> <u>2</u> : Ord Oct	ry <u>Document Search</u> (url to sea n clamation Order in Council v 31, 1904, p. 6 cted as the Town of Okotoks.	Effective Date: Authority Date: Effective Date: Authority Date:	May 20, 1904 October 25, 1899

The Municipal Profiles are a compilation of statistical, financial, and other information about municipalities in the Province of Alberta. The information is based on reports submitted and data made available to Alberta Municipal Affairs as of today. The Ministry is not responsible for the accuracy of the information. Users are encouraged to verify the accuracy of the information contained in the Municipal Profiles before relving on it



### **Contacts Profile**

Created on 5/3/2024 12:49:23PM

# Town of Okotoks

Municipal Code: 0238

Okotoks, AB T1S 1K1 Phone: 403-938-4404

Fax: 403-938-7387

PO Box 20

#### Web Site: <u>www.okotoks.ca</u> Email: legislativeservices@okotoks.ca

Hours of Operation:

8:30am-4:00pm Mon-Fri

#### Mayor

Tanya Thorn Email: tthorn@okotoks.ca

#### Councillors

Oliver Hallmark Brent Robinson Ken Heemeryck Rachel Swendseid Gord Lang Vacant

#### **Chief Administrative Officer**

Elaine Vincent Email: evincent@okotoks.ca

#### MLA & Constituency

Honourable R.J. Sigurdson, Highwood



### Statistics Profile Created on 5/3/2024 12:51:03PM

### Town of Okotoks

Municipal Code:0238

#### Membership in regional services commissions

Foothills Regional Emergency Services Commission Foothills Regional Services Commission

	<u>2021</u>	<u>2020</u>	<u>2019</u>	<u>2018</u>	<u>2017</u>
Population			29,002	29,002	28,881
Total Full-Time Municipal Positions	223	210	205	212	195
Total Area of Municipality (Hectares)	3,900.0	3,900.0	3,900.0	3,906.3	3,902.5
Number of Hamlets (Specialized Municipalities & Municipal Districts Only)					
Length of all Open Roads Maintained (Kilometers)	163.50	163.00	161.60	160.00	158.82
Water Mains Length (Kilometers)	151.50	150.00	149.40	147.00	158.69
Wastewater Mains Length (Kilometers)	133.60	132.00	131.20	129.20	131.48
Storm Drainage Mains Length (Kilometers)	133.30	129.00	128.00	126.80	130.66
Number of Residences (Summer Villages Only)					
Number of Dwelling Units	10,475	10,308	10,206	10,061	9,887

renta 1

Created on 5/3/2024 12:52:28PM

#### Town of Okotoks

**Accumulated Surplus** 

<u>2021</u> 2020 <u>2019</u> Assets \$33,692,596 \$22,171,941 \$12,214,570 Cash and Temporary Investments Taxes & Grants in Place of Taxes Receivable Current 1,253,386 1,820,002 1,827,351 Arrears 349,921 538,719 559,684 (7,720)(15.063)(13, 967)Allowance **Receivable From Other Governments** 382,776 332,906 3,034,025 80,000 150,000 170,000 Loans Receivable Trade and Other Receivables 7,185,505 8,262,692 10,460,433 **Debt Charges Recoverable** 0 0 Inventories Held for Resale Land 3,638,095 3,313,095 3,313,095 Other 119,628 128,660 140,118 39,850,861 38,787,017 37.250.835 Long Term Investments 0 0 Other Current Assets 0 0 Other Long Term Assets **Total Financial Assets** \$86,545,048 \$75,489,969 \$68,956,144 Liabilities \$0 \$0 \$0 **Temporary Loans Payable** Payable to Other Governments 0 0 10,353,417 12,215,810 8,234,112 Accounts Payable & Accrued Liabilities **Deposit Liabilities** 1,158,202 1,308,202 1,319,913 **Deferred Revenue** 5,667,874 6,559,956 2,106,783 Long Term Debt 24,271,722 21,923,582 18,444,115 Other Current Liabilities 0 0 Other Long Term Liabilities 0 0 **Total Liabilities** \$41,451,215 \$38,528,083 \$33,584,390 \$45,093,833 \$36,961,886 \$35,371,754 Net Financial Assets (Net Debt) **Non-Financial Assets** \$402,060,852 \$388,273,270 \$375,501,675 **Tangible Capital Assets** Inventory for Consumption 52,649 61,159 80,971 Prepaid Expenses 218,499 372,167 210,726 **Total Non-Financial Assets** \$402,332,000 \$388,706,596 \$375,793,372

The Municipal Profiles are a compilation of statistical, financial, and other information about municipalities in the Province of Alberta . The information is based on reports submitted and data made available to Alberta Municipal Affairs as of today. The Ministry is not responsible for the accuracy of the information. Users are encouraged to verify the accuracy of the information contained in the Municipal Profiles before relvina on it

\$447,425,833

\$425,668,482

Municipal Code: 0238

0

0

0

0

0

0

\$411,165,126



Created on 5/3/2024 12:52:28PM

Town of Okotoks		Ν	Iunicipal Code: 0238
Accumulated Surplus	<u>2021</u>	<u>2020</u>	<u>2019</u>
Unrestricted Surplus	21,174,261	17,019,113	10,979,193
Restricted Surplus	45,462,442	38,820,214	40,576,882
Equity in Tangible Capital Assets	380,789,130	369,829,155	359,609,051

	<u>2021</u>	<u>2020</u>	<u>2019</u>
Debt Limit Information			
Debt limit	101,021,529	94,957,052	94,231,919
Actual debt	24,271,722	18,444,115	21,923,582
Debt servicing limit	16,836,922	15,826,175	15,705,320
Actual servicing	2,022,782	1,681,815	4,112,351
Education Taxes	14,483,124	14,437,137	14,262,442



# Property Tax Rates Profile

Created on 5/3/2024 12:53:41PM

# Town of Okotoks

Municipal Code: 0238

#### Property Tax Rates (expressed in mills)

2022	<u>Residential/</u> <u>Farmland</u>	<u>Non-Residential</u>
Municipal Tax Rate	5.5240	8.1940
Education - Alberta School Foundation Fund Tax Rate	2.5290	3.7200
Allowance For Non-Collection of Requisitioned Taxes	0	0
Seniors Lodge Accommodation Tax Rate	0.1180	0.1180

2021	<u>Residential/</u> <u>Farmland</u>	<u>Non-Residential</u>
Municipal Tax Rate	5.5540	8.2460
Education - Alberta School Foundation Fund Tax Rate	2.6060	3.8280
Allowance For Non-Collection of Requisitioned Taxes	0	0
Seniors Lodge Accommodation Tax Rate	0.1240	0.1240

2020	<u>Residential/</u> <u>Farmland</u>	Non-Residential
Municipal Tax Rate	5.3990	8.0180
Education - Alberta School Foundation Fund Tax Rate	2.5690	3.7720
Allowance For Non-Collection of Requisitioned Taxes	0	0
Seniors Lodge Accommodation Tax Rate	0.1220	0.1220

1berta Government

### Assessment Profile

Created on 5/3/2024 12:55:09PM

Town of Okotoks			Municipal Code: 0238
	<u>2024</u>	<u>2023</u>	<u>2022</u>
Equalized Assessment			
Residential	\$5,381,460,147	\$4,774,855,414	\$4,466,915,691
Farmland	1,040,120	1,040,860	1,043,750
Non-residential	756,162,048	723,980,543	708,619,444
Non-residential linear	33,165,420	32,210,500	30,286,440
Non-residential railway	0	0	0
Non-res. co-generating M&E	0	0	0
Machinery and equipment	0	0	0
Total =	\$6,171,827,735	\$5,532,087,317	\$5,206,865,325
Equalized municipal tax rates*	0	0	0.0058
* The formula is to divide prior year's Municipal	Property Taxes by current	year's Total Equalized As	sessment
Assessment Statistics			
Total assessment services cost	\$0	\$0	\$0
Number of Asst. Complaints Heard by Assessment Review Board	0	0	0

Govern	ment		Ocation and History Profile Created on 5/3/2024 12:47:26PM	
Town of	Olds			Municipal Code: 02
Location De	escription	7	View Location Map (url to the pdf location map)	
Twp	Rge	Mer	Longitude	Latitude
32	1	W5	114°6'	51°47'
Incorporatio	on History			
Incorporation	on History		t <u>Search</u> (url to search results page of Annexation PDF's)	July 01. 1905
Incorporation Municipal B <u>Status</u> :	on History oundary De Town		t <u>Search</u> (url to search results page of Annexation PDF's) <u>Effective Date</u> :	July 01, 1905 June 13, 1905
Incorporation Municipal B <u>Status</u> : <u>Authority</u> :	on History oundary Do Town Order	ocument	t <u>Search</u> (url to search results page of Annexation PDF's)          Effective Date:         Authority Date:	•
Incorporation Municipal B Status: Authority: Gazette:	on History oundary Do Town Order June 3	ocument in Coun 30, 1905	t <u>Search</u> (url to search results page of Annexation PDF's)          Effective Date:         Authority Date:	•
Incorporation Municipal B Status: Authority: Gazette: Comments	on History oundary Do Town Order June 3	ocument in Coun 30, 1905 ed as the	t <u>Search</u> (url to search results page of Annexation PDF's) Effective Date: Authority Date: 5, p. 5	June 13, 1905
Rural neigh Incorporation Municipal B Status: Authority: Gazette: Comments Status: Authority:	on History oundary Do Town Order June 3 : Erecte Village	ocument in Coun 30, 1905 ed as the	t Search (url to search results page of Annexation PDF's) Effective Date: Authority Date: 5, p. 5 e Town of Olds. Effective Date: Effective Date:	•
Incorporation Municipal B Status: Authority: Gazette: Comments Status:	on History oundary De Town Order June 3 : Erecte Village Order Jun 0	ocument in Coun 30, 1905 ed as the e in Coun 1, 1896,	t Search (url to search results page of Annexation PDF's) Effective Date: Authority Date: a Town of Olds. Effective Date: Authority Date: Authority Date: Authority Date:	June 13, 1905 May 26, 1896



### **Contacts Profile**

Created on 5/3/2024 12:49:24PM

# Town of Olds

Municipal Code: 0239

4512 - 46 Street

Olds, AB T4H 1R5 Phone: 403-556-6981

Fax: 403-556-6537

Web Site: www.olds.ca

#### Email: admin@olds.ca

Hours of Operation: 8:30am-4:30pm Mon-Fri

Mayor

Judy Dahl Email: jdahl@olds.ca

#### Councillors

Wanda Laurel Blatz Heather Ryan James Andrew Cummings Donald Harvey Walsh Daniel Robert Daley Darren James Wilson

#### **Chief Administrative Officer**

Brent Williams Email: bwilliams@olds.ca

#### MLA & Constituency

Honourable Nathan Cooper, Olds-Didsbury-Three Hills



### Statistics Profile Created on 5/3/2024 12:51:03PM

### Town of Olds

Municipal Code:0239

#### Membership in regional services commissions

Mountain View Regional Waste Management Commission

Mountain View Regional Water Services Commission

South Red Deer Regional Wastewater Commission

	<u>2021</u>	<u>2020</u>	<u>2019</u>	<u>2018</u>	<u>2017</u>
Population			9,184	9,184	9,184
Total Full-Time Municipal Positions	69	70	69	70	69
Total Area of Municipality (Hectares)	1,690.0	1,492.0	1,492.0	1,502.6	1,502.6
Number of Hamlets (Specialized Municipalities & Municipal Districts Only)					
Length of all Open Roads Maintained (Kilometers)	111.00	104.80	104.80	104.60	103.70
Water Mains Length (Kilometers)	72.90	84.30	84.30	83.40	82.00
Wastewater Mains Length (Kilometers)	73.70	75.80	75.80	75.20	74.80
Storm Drainage Mains Length (Kilometers)	141.60	50.50	50.50	49.80	49.10
Number of Residences (Summer Villages Only)					
Number of Dwelling Units	3,764	4,190	4,190	4,190	4,157

berta Government

Created on 5/3/2024 12:52:28PM

### Town of Olds

	<u>2021</u>	<u>2020</u>	2019
Assets			
Cash and Temporary Investments	\$8,411,280	\$15,593,995	\$3,997,477
Taxes & Grants in Place of Taxes Receivable			
Current	463,657	434,339	440,120
Arrears	303,255	210,372	107,534
Allowance	0	0	0
Receivable From Other Governments	297,496	333,597	210,637
Loans Receivable	15,000,000	14,095,626	14,095,626
Trade and Other Receivables	8,662,555	4,525,310	6,178,126
Debt Charges Recoverable	0	0	0
Inventories Held for Resale			
Land	14,888	17,825	22,516
Other	0	0	0
Long Term Investments	81,749	81,760	81,742
Other Current Assets	0	0	0
Other Long Term Assets	0	0	0
Total Financial Assets	\$33,234,880	\$35,292,824	\$25,133,778
Liabilities			
Temporary Loans Payable	\$0	\$0	\$0
Payable to Other Governments	0	0	0
Accounts Payable & Accrued Liabilities	2,599,627	4,131,169	3,061,223
Deposit Liabilities	932,427	786,625	784,255
Deferred Revenue	4,062,616	1,626,071	474,785
Long Term Debt	20,771,994	31,936,804	22,100,186
Other Current Liabilities	0	0	0
Other Long Term Liabilities	0	0	0
Total Liabilities	\$28,366,664	\$38,480,669	\$26,420,449
Net Financial Assets (Net Debt)	\$4,868,216	\$(3,187,845)	\$(1,286,671)
Non-Financial Assets			
Tangible Capital Assets	\$101,143,007	\$95,297,594	\$91,224,540
Inventory for Consumption	0	0	0
Prepaid Expenses	43,998	19,975	187,170
Total Non-Financial Assets	\$101,187,005	\$95,317,569	\$91,411,710
Accumulated Surplus	\$106,055,221	\$92,129,724	\$90,125,039

The Municipal Profiles are a compilation of statistical, financial, and other information about municipalities in the Province of Alberta. The information is based on reports submitted and data made available to Alberta Municipal Affairs as of today. The Ministry is not responsible for the accuracy of the information. Users are encouraged to verify the accuracy of the information contained in the Municipal Profiles before reliving on it

Municipal Code: 0239



Created on 5/3/2024 12:52:28PM

Town of Olds			Municipal Code: 0239
Accumulated Surplus	<u>2021</u>	<u>2020</u>	<u>2019</u>
Unrestricted Surplus	5,576,230	4,274,480	1,422,655
Restricted Surplus	9,686,542	9,637,053	8,999,594
Equity in Tangible Capital Assets	80,840,645	78,218,191	79,702,790

	<u>2021</u>	<u>2020</u>	<u>2019</u>
Debt Limit Information			
Debt limit	36,042,534	36,880,847	36,635,333
Actual debt	34,119,669	35,458,486	25,781,895
Debt servicing limit	6,007,089	6,146,808	6,105,889
Actual servicing	2,336,138	2,221,833	1,544,730
Education Taxes	4,195,732	4,059,706	3,998,059



# Property Tax Rates Profile

Created on 5/3/2024 12:53:41PM

# Town of Olds

Municipal Code: 0239

#### Property Tax Rates (expressed in mills)

2022	<u>Residential/</u> <u>Farmland</u>	<u>Non-Residential</u>
Municipal Tax Rate	6.0602	8.2911
Education - Alberta School Foundation Fund Tax Rate	2.6722	3.8572
Allowance For Non-Collection of Requisitioned Taxes	0	0
Seniors Lodge Accommodation Tax Rate	0.3653	0.3653

2021	<u>Residential/</u> <u>Farmland</u>	Non-Residential
Municipal Tax Rate	5.9414	8.1285
Education - Alberta School Foundation Fund Tax Rate	2.5565	4.0260
Allowance For Non-Collection of Requisitioned Taxes	0	0
Seniors Lodge Accommodation Tax Rate	0.3853	0.3853

2020	<u>Residential/</u> <u>Farmland</u>	Non-Residential
Municipal Tax Rate	5.9414	8.1285
Education - Alberta School Foundation Fund Tax Rate	2.7551	3.0038
Allowance For Non-Collection of Requisitioned Taxes	0	0
Seniors Lodge Accommodation Tax Rate	0.3700	0.3700

1berta Government

### Assessment Profile

Created on 5/3/2024 12:55:09PM

Town of Olds			Municipal Code: 0239
	<u>2024</u>	<u>2023</u>	<u>2022</u>
Equalized Assessment			
Residential	\$1,243,462,149	\$1,134,102,212	\$1,127,544,066
Farmland	623,110	619,620	499,480
Non-residential	374,238,665	339,482,506	337,763,922
Non-residential linear	15,523,530	14,852,860	14,317,960
Non-residential railway	0	0	0
Non-res. co-generating M&E	0	0	0
Machinery and equipment	32,040,380	30,208,320	28,978,450
Total	\$1,665,887,834	\$1,519,265,518	\$1,509,103,878
Equalized municipal tax rates*	0	0	0.0064
* The formula is to divide prior year's Municipa	al Property Taxes by current	year's Total Equalized As	ssessment
Assessment Statistics			
Total assessment services cost	\$0	\$0	\$0
Number of Asst. Complaints Heard by Assessment Review Board	0	0	0

Gov	vernment		Location and History Profile Created on 5/3/2024 12:47:27PM	
Town	of Onow	/ay		Municipal Code: 02
Location	n Descriptio	n	View Location Map (url to the pdf location map)	
Twp	Rge	Mer	Longitude	Latitude
54	2	W5	114°12'	53°42'
-	ration Histor al Boundary	-	nt <u>Search</u> (url to search results page of Annexation PDF's)	
<u>Municipa</u>		<u>Documer</u>	nt <u>Search</u> (url to search results page of Annexation PDF's) <u>Effective Date</u> :	September 01, 2005
Municipa <u>Status</u> : Authorif	<u>al Boundary</u> Tow <u>ty</u> : Ord	<u>Documer</u> n		September 01, 2005 July 26, 2005
<u>Municipa</u> <u>Status</u> : <u>Authorif</u> <u>Gazette</u>	al Boundary Tow t <u>y</u> : Ord :	Documer n er in Cou	Effective Date:	July 26, 2005
<u>Municipa</u> <u>Status</u> : <u>Authorit</u> <u>Gazette</u> <u>Comme</u>	al Boundary Tow t <u>y</u> : Ord :	n er in Cour us and na	ncil 377/2005 <u>Effective Date</u> : <u>Authority Date</u> :	July 26, 2005
<u>Municipa</u> <u>Status</u> : <u>Authorit</u> <u>Gazette</u> <u>Comme</u> <u>Status</u> :	al Boundary Tow ty: Ord : ents: Stat	n er in Cour us and na	ncil 377/2005  Authority Date:  Authority Date:  ame change for the Village of Onoway to the Town of Onoway <u>Effective Date</u> :	July 26, 2005 June 25, 1923
-	al Boundary Tow t <u>y</u> : Ord : ents: Stat villa ty: Mini : Jul	n er in Cour us and na ge sterial Or 14, 1923,	ncil 377/2005 Effective Date: ame change for the Village of Onoway to the Town of Onoway rder Effective Date: p. 863	July 26, 2005 June 25, 1923 June 25, 1923
Municipa Status: Authorif Gazette Comme Status: Authorif	al Boundary Tow ty: Ord : ents: Stat Villa ty: Mini : Jul	n er in Cour us and na ge sterial Or 14, 1923, cted as th	ncil 377/2005  ame change for the Village of Onoway to the Town of Onoway  rder  Effective Date: Authority Date: Authority Date: Authority Date:	July 26, 2005 June 25, 1923 June 25, 1923

The Municipal Profiles are a compilation of statistical, financial, and other information about municipalities in the Province of Alberta. The information is based on reports submitted and data made available to Alberta Municipal Affairs as of today. The Ministry is not responsible for the accuracy of the information. Users are encouraged to verify the accuracy of the information contained in the Municipal Profiles before relving on it



### **Contacts Profile**

Created on 5/3/2024 12:49:24PM

# Town of Onoway

### Web Site: <u>www.onoway.ca</u>

#### Email: info@onoway.ca

Hours of Operation: 9:00am-4:00pm Mon-Fri

#### Mayor

Lenard Kwasny Email: lkwasny@onoway.ca

#### Councillors

Bridgitte Coninx Sheila Ann Pockett

Lisa Johnson

Robin Murray

#### **Chief Administrative Officer**

Jennifer Thompson Email: cao@onoway.ca

#### **MLA & Constituency**

Shane Getson, Lac Ste. Anne-Parkland

The Municipal Profiles are a compilation of statistical, financial, and other information about municipalities in the Province of Alberta. The information is based on reports submitted and data made available to Alberta Municipal Affairs as of today. The Ministry is not responsible for the accuracy of the information. Users are encouraged to verify the accuracy of the information contained in the Municipal Profiles before relying on it

Municipal Code: 0240

PO Box 540 Onoway, AB T0E 1V0 Phone: 780-967-5338 Fax: 780-967-3226



# **Statistics Profile**

Created on 5/3/2024 12:51:03PM

# Town of Onoway

Municipal Code:0240

#### Membership in regional services commissions

Capital Region Assessment Services Commission

Highway 43 East Waste Commission

West Inter Lake District Regional Water Services Commission

	<u>2021</u>	<u>2020</u>	<u>2019</u>	<u>2018</u>	<u>2017</u>
Population			1,029	1,029	1,029
Total Full-Time Municipal Positions	6	7	8	6	6
Total Area of Municipality (Hectares)	346.0	346.0	346.0	311.0	311.0
Number of Hamlets (Specialized Municipalities & Municipal Districts Only)					
Length of all Open Roads Maintained (Kilometers)	17.15	17.15	17.15	17.15	17.15
Water Mains Length (Kilometers)	8.38	8.38	8.38	8.38	8.38
Wastewater Mains Length (Kilometers)	4.85	4.85	4.85	4.85	4.85
Storm Drainage Mains Length (Kilometers)	1.56	1.56	1.56	1.56	1.18
Number of Residences (Summer Villages Only)					
Number of Dwelling Units	435	435	435	435	435



Created on 5/3/2024 12:52:28PM

### Town of Onoway

<u>2021</u> 2020 <u>2019</u> Assets \$984,129 \$518,733 \$553,351 Cash and Temporary Investments Taxes & Grants in Place of Taxes Receivable 49,478 Current 41,865 73,733 85,352 Arrears 84,288 69,931 (21,741)(21,741)(21,741)Allowance 37,185 **Receivable From Other Governments** 55,495 335,238 Loans Receivable 0 0 0 Trade and Other Receivables 143,309 127,958 192,655 **Debt Charges Recoverable** 0 0 0 Inventories Held for Resale Land 203,385 203,385 203,385 Other 0 0 0 0 0 0 Long Term Investments 0 0 0 Other Current Assets 0 0 0 Other Long Term Assets **Total Financial Assets** \$1,307,237 \$1,099,665 \$1,490,730 Liabilities \$0 \$0 \$0 **Temporary Loans Payable** Payable to Other Governments 100.000 200,000 300,000 301,409 179,303 207,752 Accounts Payable & Accrued Liabilities **Deposit Liabilities** 0 0 0 **Deferred Revenue** 137,602 280,035 65.893 Long Term Debt 1,483,350 1,398,161 1,564,691 Other Current Liabilities 0 0 0 0 0 Other Long Term Liabilities 0 **Total Liabilities** \$1,937,172 \$2,142,688 \$2,138,336 \$(446,442) \$(835,451) \$(1,038,671) Net Financial Assets (Net Debt) **Non-Financial Assets Tangible Capital Assets** \$11,642,015 \$11,502,359 \$11,858,913 Inventory for Consumption 0 0 0 12,782 19,423 Prepaid Expenses 5,341 **Total Non-Financial Assets** \$11,647,356 \$11,515,141 \$11,878,336 **Accumulated Surplus** \$11,200,914 \$10,679,690 \$10,839,665

The Municipal Profiles are a compilation of statistical, financial, and other information about municipalities in the Province of Alberta. The information is based on reports submitted and data made available to Alberta Municipal Affairs as of today. The Ministry is not responsible for the accuracy of the information. Users are encouraged to verify the accuracy of the information contained in the Municipal Profiles before relving on it

Municipal Code: 0240



Created on 5/3/2024 12:52:28PM

Town of Onoway	Μι	inicipal Code: 0240	
	<u>2021</u>	<u>2020</u>	<u>2019</u>
Accumulated Surplus			
Unrestricted Surplus	(82,232)	(200,000)	(405,306)
Restricted Surplus	1,039,292	860,681	950,749
Equity in Tangible Capital Assets	10,243,854	10,019,009	10,294,222

	<u>2021</u>	<u>2020</u>	<u>2019</u>
Debt Limit Information			
Debt limit	5,485,706	4,679,184	4,619,702
Actual debt	1,398,161	1,483,350	1,564,691
Debt servicing limit	914,284	779,864	769,950
Actual servicing	153,566	153,566	153,565
Education Taxes	323,535	336,793	329,820



# Property Tax Rates Profile

Created on 5/3/2024 12:53:41PM

# Town of Onoway

Municipal Code: 0240

### Property Tax Rates (expressed in mills)

2022	<u>Residential/</u> <u>Farmland</u>	<u>Non-Residential</u>
Municipal Tax Rate	7.4199	20.2500
Education - Alberta School Foundation Fund Tax Rate	2.6163	3.8453
Allowance For Non-Collection of Requisitioned Taxes	0	0
Seniors Lodge Accommodation Tax Rate	0.2169	0.2169

2021	<u>Residential/</u> <u>Farmland</u>	Non-Residential
Municipal Tax Rate	7.4606	19.7500
Education - Alberta School Foundation Fund Tax Rate	2.7512	3.8782
Allowance For Non-Collection of Requisitioned Taxes	0	0
Seniors Lodge Accommodation Tax Rate	0.0231	0.0231

2020	<u>Residential/</u> <u>Farmland</u>	Non-Residential
Municipal Tax Rate	6.7773	18.1812
Education - Alberta School Foundation Fund Tax Rate	2.4853	3.7770
Allowance For Non-Collection of Requisitioned Taxes	0	0
Seniors Lodge Accommodation Tax Rate	0.2278	0.2278

1berta Government

### Assessment Profile

Created on 5/3/2024 12:55:10PM

Town of Onoway			Municipal Code: 0240
	<u>2024</u>	<u>2023</u>	<u>2022</u>
Equalized Assessment			
Residential	\$84,337,560	\$77,405,000	\$73,713,214
Farmland	77,930	77,930	78,170
Non-residential	35,053,524	28,092,178	28,819,033
Non-residential linear	2,244,930	2,145,070	2,041,220
Non-residential railway	0	0	0
Non-res. co-generating M&E	0	0	0
Machinery and equipment	938,700	903,550	902,360
Total =	\$122,652,644	\$108,623,728	\$105,553,997
Equalized municipal tax rates*	0	0	0.0122
* The formula is to divide prior year's Municipal	Property Taxes by current y	/ear's Total Equalized Ass	essment
Assessment Statistics			
Total assessment services cost	\$0	\$0	\$0
Number of Asst. Complaints Heard by Assessment Review Board	0	0	0

Gove	rnment		Location and History Profile Created on 5/3/2024 12:47:27PM	
Town o	of Oyen			Municipal Code: 02
Location I	Descriptio	n	View Location Map (url to the pdf location map)	
Twp	Rge	Mer	Longitude	Latitude
27	4	W4	110°28'	51°22'
Incorpora	ghbour: Sp ation Histor	у		
Incorpora Municipal	ation Histor	<b>'y</b> Docume	nt Search (url to search results page of Annexation PDF's)	
Incorpora <u>Municipal</u> <u>Status</u> :	ation Histor Boundary Tow	<b>'y</b> <u>Docume</u> n	ent <u>Search</u> (url to search results page of Annexation PDF's)	•
Incorpora <u>Municipal</u> <u>Status</u> : <u>Authority</u>	ation Histor Boundary Tow <u>r</u> : Orde	<b>'y</b> Docume n er in Cou	ant Search (url to search results page of Annexation PDF's) <u>Effective Date</u> : uncil 1436/65 <u>Authority Date</u> :	•
Incorpora <u>Municipal</u> <u>Status</u> : <u>Authority</u> <u>Gazette</u> :	ation Histor Boundary Tow <u>(</u> : Orde Aug	<b>'y</b> Docume n er in Cou 31, 196	tent Search (url to search results page of Annexation PDF's) Effective Date: Uncil 1436/65 5, p. 1720	-
Incorpora <u>Municipal</u> <u>Status</u> : <u>Authority</u> <u>Gazette</u> :	ation Histor Boundary Tow <u>(</u> : Orde Aug	<b>'y</b> Docume n er in Cou 31, 196	ant Search (url to search results page of Annexation PDF's) <u>Effective Date</u> : uncil 1436/65 <u>Authority Date</u> :	-
Incorpora <u>Municipal</u> <u>Status</u> : <u>Authority</u> <u>Gazette</u> : <u>Comment</u>	ation Histor Boundary Tow <u>(</u> : Orde Aug	<b>'y</b> Docume n er in Cou 31, 196 ned as ti	tent Search (url to search results page of Annexation PDF's) Effective Date: Uncil 1436/65 5, p. 1720	August 17, 1965
Incorpora	tion Histor Boundary Tow <u>(</u> : Orde Aug <u>ts</u> : Forr Villa	<b>y</b> Docume n er in Cou 31, 196 ned as ti	ent Search (url to search results page of Annexation PDF's) Luncil 1436/65 <u>Effective Date</u> : 5, p. 1720 he Town of Oyen.	September 01, 1965 August 17, 1965 January 17, 1913 January 17, 1913
Incorpora <u>Municipal</u> <u>Status</u> : <u>Authority</u> <u>Gazette</u> : <u>Comment</u> <u>Status</u> :	tion Histor Boundary Tow <u>c</u> : Orde Aug <u>ts</u> : Forr Villa <u>c</u> : Orde	<b>y</b> Docume n er in Cou 31, 196 ned as ti	ent Search (url to search results page of Annexation PDF's) Effective Date: Authority Date: 5, p. 1720 he Town of Oyen. Effective Date: Authority Date: Authority Date:	August 17, 1965 January 17, 1913

The Municipal Profiles are a compilation of statistical, financial, and other information about municipalities in the Province of Alberta. The information is based on reports submitted and data made available to Alberta Municipal Affairs as of today. The Ministry is not responsible for the accuracy of the information. Users are encouraged to verify the accuracy of the information contained in the Municipal Profiles before relving on it



### **Contacts Profile**

Created on 5/3/2024 12:49:24PM

# Town of Oyen

#### Web Site: <u>www.townofoyen.com</u> Email: communications@oyen.ca

#### Hours of Operation:

8:30am-4:30 pm Mon-Fri

#### Mayor

Douglas A. Jones Email: d.jones@townofoyen.com

#### Councillors

Jack Hauck Ed Hogan Blake Hertz Robert Kacso Trevor Hittel James Walker

#### **Chief Administrative Officer**

Debbie Ross Email: cao@oyen.ca

#### MLA & Constituency

Honourable Nate Horner, Drumheller-Stettler

The Municipal Profiles are a compilation of statistical, financial, and other information about municipalities in the Province of Alberta. The information is based on reports submitted and data made available to Alberta Municipal Affairs as of today. The Ministry is not responsible for the accuracy of the information. Users are encouraged to verify the accuracy of the information contained in the Municipal Profiles before relying on it

Municipal Code: 0241

PO Box 360 Oyen, AB T0J 2J0 Phone: 403-664-3511 Fax: 403-664-3712



### Statistics Profile Created on 5/3/2024 12:51:04PM

## Town of Oyen

Municipal Code:0241

#### Membership in regional services commissions

Big Country Waste Management Services Commission Henry Kroeger Regional Water Services Commission

	<u>2021</u>	<u>2020</u>	<u>2019</u>	<u>2018</u>	<u>2017</u>
Population			1,022	1,022	1,022
Total Full-Time Municipal Positions	10	10	9	9	9
Total Area of Municipality (Hectares)	468.0	465.0	465.0	493.0	493.0
Number of Hamlets (Specialized Municipalities & Municipal Districts Only)					
Length of all Open Roads Maintained (Kilometers)	25.12	25.12	25.12	25.12	25.12
Water Mains Length (Kilometers)	22.40	22.40	22.40	22.40	22.40
Wastewater Mains Length (Kilometers)	12.16	12.16	12.16	12.16	12.16
Storm Drainage Mains Length (Kilometers)	1.56	1.56	1.56	1.56	1.56
Number of Residences (Summer Villages Only)					
Number of Dwelling Units	491	491	491	491	491

lberta Government

Created on 5/3/2024 12:52:29PM

# Town of Oyen

	<u>2021</u>	<u>2020</u>	<u>2019</u>
Assets			
Cash and Temporary Investments	\$0	\$971,299	\$657,994
Taxes & Grants in Place of Taxes Receivable			
Current	47,416	106,145	111,817
Arrears	34,568	111,585	61,805
Allowance	0	0	0
Receivable From Other Governments	457,246	427,573	355,948
Loans Receivable	345,707	454,931	535,714
Trade and Other Receivables	191,127	391,262	212,140
Debt Charges Recoverable	0	0	0
Inventories Held for Resale			
Land	307,467	301,194	304,059
Other	0	0	0
Long Term Investments	0	0	0
Other Current Assets	0	0	0
Other Long Term Assets	5,678	5,536	5,536
Total Financial Assets	\$1,389,209	\$2,769,525	\$2,245,013
Liabilities			
Temporary Loans Payable	\$579,319	\$0	\$0
Payable to Other Governments	21,251	0	0
Accounts Payable & Accrued Liabilities	208,890	634,222	638,146
Deposit Liabilities	0	0	1,329
Deferred Revenue	311,400	623,707	523,474
Long Term Debt	4,155,781	4,300,886	1,389,325
Other Current Liabilities	0	0	0
Other Long Term Liabilities	0	0	0
Total Liabilities	\$5,276,641	\$5,558,815	\$2,552,274
Net Financial Assets (Net Debt)	\$(3,887,432)	\$(2,789,290)	\$(307,261)
Non-Financial Assets			
Tangible Capital Assets	\$26,250,967	\$25,628,205	\$22,372,665
Inventory for Consumption	0	0	0
Prepaid Expenses	0	0	0
Total Non-Financial Assets	\$26,250,967	\$25,628,205	\$22,372,665
Accumulated Surplus	\$22,363,535	\$22,838,915	\$22,065,404

The Municipal Profiles are a compilation of statistical, financial, and other information about municipalities in the Province of Alberta. The information is based on reports submitted and data made available to Alberta Municipal Affairs as of today. The Ministry is not responsible for the accuracy of the information. Users are encouraged to verify the accuracy of the information contained in the Municipal Profiles before reliving on it

Municipal Code: 0241



Created on 5/3/2024 12:52:29PM

Town of Oyen			inicipal Code: 0241
	<u>2021</u>	<u>2020</u>	<u>2019</u>
Accumulated Surplus			
Unrestricted Surplus	129,260	1,145,230	723,266
Restricted Surplus	101,533	316,806	297,478
Equity in Tangible Capital Assets	22,132,742	21,376,879	21,044,660

	<u>2021</u>	<u>2020</u>	<u>2019</u>
Debt Limit Information			
Debt limit	5,682,841	4,800,526	4,443,261
Actual debt	4,735,100	4,300,886	1,389,325
Debt servicing limit	947,140	800,088	740,543
Actual servicing	241,494	247,933	129,535
Education Taxes	243,129	241,523	232,167



# Property Tax Rates Profile

Created on 5/3/2024 12:53:41PM

# Town of Oyen

Municipal Code: 0241

### Property Tax Rates (expressed in mills)

2022	<u>Residential/</u> <u>Farmland</u>	<u>Non-Residential</u>
Municipal Tax Rate	14.8744	14.8744
Education - Alberta School Foundation Fund Tax Rate	2.6645	5.5416
Allowance For Non-Collection of Requisitioned Taxes	0	0
Seniors Lodge Accommodation Tax Rate	0.7563	0.7563

2021	<u>Residential/</u> <u>Farmland</u>	<u>Non-Residential</u>
Municipal Tax Rate	14.8744	14.8744
Education - Alberta School Foundation Fund Tax Rate	2.5423	2.4786
Allowance For Non-Collection of Requisitioned Taxes	0	0
Seniors Lodge Accommodation Tax Rate	0.5604	0.5604

2020	<u>Residential/</u> <u>Farmland</u>	Non-Residential
Municipal Tax Rate	14.0355	14.0355
Education - Alberta School Foundation Fund Tax Rate	2.5719	3.3301
Allowance For Non-Collection of Requisitioned Taxes	0	0
Seniors Lodge Accommodation Tax Rate	0.5685	0.5685

1berta Government

### Assessment Profile

Created on 5/3/2024 12:55:10PM

Town of Oyen		Λ	/unicipal Code: 0241
	<u>2024</u>	<u>2023</u>	<u>2022</u>
Equalized Assessment			
Residential	\$70,652,215	\$69,097,718	\$67,457,464
Farmland	28,750	28,750	28,750
Non-residential	19,248,939	18,252,416	27,519,460
Non-residential linear	2,451,120	2,220,450	2,170,050
Non-residential railway	0	0	0
Non-res. co-generating M&E	0	0	0
Machinery and equipment	77,000	72,280	70,540
Total	\$92,458,024	\$89,671,614	\$97,246,264
Equalized municipal tax rates*	0	0	0.0150
* The formula is to divide prior year's Municipal F	Property Taxes by current y	ear's Total Equalized Asse	essment
Assessment Statistics			
Total assessment services cost	\$0	\$0	\$0
Number of Asst. Complaints Heard by Assessment Review Board	0	0	0

Gove	entrop I		ocation and History Prof reated on 5/3/2024 12:47:27PM		
Town o	of Peace	River			Municipal Code: 0
Location I	Description	7	liew Location Map (url to the pdf loo	cation map)	
<b>Twp</b> 84	<b>Rge</b> 21	Mer W5	strict of Peace No. 135	Longitude 117°17'	Latitude 56°15'
<u>Status</u> : <u>Authority</u> <u>Gazette</u> : <u>Commen</u> t	Nov	amation ( 29, 1919,	Drder in Council 2030/19 p. 795 Town of Peace River.	<u>Effective Date</u> : <u>Authority Date</u> :	December 01, 1919 November 28, 1919
<u>Status</u> : <u>Authority</u> <u>Gazette</u> : Comment	May <u>ts</u> : The r	terial Ord 31, 1916, name of th	-	<u>Effective Date</u> : <u>Authority Date</u> : er Crossing was changed	May 22, 1916 May 22, 1916 to the Village
<u>Status</u> : <u>Authority</u> <u>Gazette</u> : Comment	Jun 1	terial Ord 5, 1914,	-	Effective Date: Authority Date: as a Village under the na	June 02, 1914 June 02, 1914 me of the

The Municipal Profiles are a compilation of statistical, financial, and other information about municipalities in the Province of Alberta. The information is based on reports submitted and data made available to Alberta Municipal Affairs as of today. The Ministry is not responsible for the accuracy of the information. Users are encouraged to verify the accuracy of the information contained in the Municipal Profiles before relving on it



### **Contacts Profile**

Created on 5/3/2024 12:49:25PM

### Town of Peace River

#### Web Site: www.peaceriver.ca

Email: info@peaceriver.ca

#### Hours of Operation:

9:00am-4:30pm Mon-Thurs, 9:30am-4:30pm Fri

#### Mayor

Elaine Manzer Email: emanzer@peaceriver.ca

#### Councillors

Marc Boychuk Donald Good David Bradley Carr Byron Schamehorn Orren Ford Shelly Shannon

#### **Chief Administrative Officer**

Barbara Miller Email: cao@peaceriver.ca

#### **MLA & Constituency**

Honourable Dan Williams, Peace River

The Municipal Profiles are a compilation of statistical, financial, and other information about municipalities in the Province of Alberta. The information is based on reports submitted and data made available to Alberta Municipal Affairs as of today. The Ministry is not responsible for the accuracy of the information. Users are encouraged to verify the accuracy of the information contained in the Municipal Profiles before relying on it

Municipal Code: 0247

PO Box 6600 Peace River, AB T8S 1S4 **Phone:** 780-624-2574 **Fax:** 780-624-4664



### Statistics Profile Created on 5/3/2024 12:51:04PM

# Town of Peace River

Municipal Code:0247

#### Membership in regional services commissions

(None)

	<u>2021</u>	<u>2020</u>	<u>2019</u>	<u>2018</u>	<u>2017</u>
Population			6,842	6,842	6,842
Total Full-Time Municipal Positions	67	67	70	66	66
Total Area of Municipality (Hectares)	2,875.0	2,875.0	2,875.0	2,881.6	2,881.6
Number of Hamlets (Specialized Municipalities & Municipal Districts Only)					
Length of all Open Roads Maintained (Kilometers)	75.58	75.58	75.58	75.58	75.58
Water Mains Length (Kilometers)	89.55	89.55	89.55	88.05	87.05
Wastewater Mains Length (Kilometers)	64.48	64.48	64.48	64.48	63.70
Storm Drainage Mains Length (Kilometers)	23.56	21.50	21.50	21.50	21.50
Number of Residences (Summer Villages Only)					
Number of Dwelling Units	2,902	2,902	2,898	2,898	2,892



Created on 5/3/2024 12:52:29PM

### Town of Peace River

2021 2020 <u>2019</u> Assets \$8,754,520 \$6,468,305 \$5,027,087 Cash and Temporary Investments Taxes & Grants in Place of Taxes Receivable Current 759.866 1,013,775 539,388 Arrears 1.034,714 983,477 696,106 (736, 409)(72, 460)(72, 460)Allowance **Receivable From Other Governments** 8,047,800 6,364,003 3,538,739 Loans Receivable 0 0 0 Trade and Other Receivables 3,267,970 4,114,480 8,583,875 **Debt Charges Recoverable** 0 0 0 Inventories Held for Resale Land 28,881 28,881 28,881 Other 0 0 0 30 30 30 Long Term Investments 0 0 0 Other Current Assets Other Long Term Assets 1,318,526 1,523,183 1,732,345 **Total Financial Assets** \$22,475,898 \$20,423,674 \$20,073,991 Liabilities \$0 \$0 **Temporary Loans Payable** \$0 Payable to Other Governments 0 1,064,953 591 2,554,673 1,932,691 2,922,437 Accounts Payable & Accrued Liabilities **Deposit Liabilities** 71,933 73,334 68,906 **Deferred Revenue** 11,545,563 10,175,861 7,577,355 Long Term Debt 25,325,794 23.253.427 20,218,942 Other Current Liabilities 0 250,205 0 2,802,455 Other Long Term Liabilities 3,940,749 2,905,605 **Total Liabilities** \$43,688,917 \$39,405,871 \$33,590,686 \$(21,213,019) \$(18,982,197) \$(13,516,695) Net Financial Assets (Net Debt) **Non-Financial Assets** \$131,792,947 \$141,650,096 \$140,367,420 **Tangible Capital Assets** Inventory for Consumption 0 0 0 29,292 25,361 Prepaid Expenses 34,786 **Total Non-Financial Assets** \$131,822,239 \$141,675,457 \$140,402,206 Accumulated Surplus \$110,609,220 \$122,693,260 \$126,885,511

The Municipal Profiles are a compilation of statistical, financial, and other information about municipalities in the Province of Alberta. The information is based on reports submitted and data made available to Alberta Municipal Affairs as of today. The Ministry is not responsible for the accuracy of the information. Users are encouraged to verify the accuracy of the information contained in the Municipal Profiles before relving on it

Municipal Code: 0247



Created on 5/3/2024 12:52:29PM

Town of Peace River		Μ	unicipal Code: 0247
Accumulated Surplus	<u>2021</u>	<u>2020</u>	<u>2019</u>
Unrestricted Surplus	(6,775,243)	(5,234,803)	(2,650,747)
Restricted Surplus	10,917,310	9,531,392	9,387,780
Equity in Tangible Capital Assets	106,467,153	118,396,671	120,148,478

	<u>2021</u>	<u>2020</u>	<u>2019</u>
Debt Limit Information			
Debt limit	38,124,686	35,075,273	35,213,897
Actual debt	25,325,794	23,253,425	20,218,942
Debt servicing limit	6,354,114	5,845,879	5,868,983
Actual servicing	2,647,788	2,282,725	2,055,345
Education Taxes	2,768,275	2,862,895	2,841,872



# Property Tax Rates Profile

Created on 5/3/2024 12:53:42PM

# Town of Peace River

Municipal Code: 0247

### Property Tax Rates (expressed in mills)

2022	<u>Residential/</u> <u>Farmland</u>	<u>Non-Residential</u>
Municipal Tax Rate	10.1923	19.5693
Education - Alberta School Foundation Fund Tax Rate	2.7091	3.8617
Allowance For Non-Collection of Requisitioned Taxes	0	0
Seniors Lodge Accommodation Tax Rate	0.5102	0.5102

2021	<u>Residential/</u> <u>Farmland</u>	<u>Non-Residential</u>
Municipal Tax Rate	10.1047	18.8806
Education - Alberta School Foundation Fund Tax Rate	2.8450	4.2169
Allowance For Non-Collection of Requisitioned Taxes	0	0
Seniors Lodge Accommodation Tax Rate	0.5141	0.5141

2020	<u>Residential/</u> <u>Farmland</u>	Non-Residential
Municipal Tax Rate	9.3638	17.9544
Education - Alberta School Foundation Fund Tax Rate	2.6673	4.0164
Allowance For Non-Collection of Requisitioned Taxes	0	0
Seniors Lodge Accommodation Tax Rate	0.4820	0.4820

### **Assessment Profile**

1berta

Government

Created on 5/3/2024 12:55:10PM

Town of Peace River			Municipal Code: 0247
	<u>2024</u>	<u>2023</u>	<u>2022</u>
Equalized Assessment			
Residential	\$649,233,824	\$628,797,556	\$626,567,723
Farmland	63,830	63,830	63,830
Non-residential	251,320,411	249,058,449	250,801,071
Non-residential linear	16,234,550	15,577,950	15,285,740
Non-residential railway	0	0	0
Non-res. co-generating M&E	0	0	0
Machinery and equipment	357,100	335,180	327,110
Total =	\$917,209,715	\$893,832,965	\$893,045,474
Equalized municipal tax rates*	0	0	0.0127
* The formula is to divide prior year's Municipal	Property Taxes by current	year's Total Equalized Ass	sessment
Assessment Statistics			
Total assessment services cost	\$0	\$0	\$0
Number of Asst. Complaints Heard by Assessment Review Board	0	0	0

Gove	ence ernment		Created on 5/3/2024 12:47:28PM	
Town	of Penh	old		Municipal Code: 0
Location	Descriptio	n	View Location Map (url to the pdf location map)	
Twp	Rge	Mer	Longitude	Latitude
36	28	W4	113°52'	52°8'
ncorpora	ghbour: Re	ry		
Incorpora Municipal	ation Histo I Boundary	<b>ry</b> Documer	nt <u>Search</u> (url to search results page of Annexation PDF's)	
Incorpora <u>Municipal</u> <u>Status</u> :	ation Histo I Boundary Tow	<b>ry</b> Documer ⁄n	nt <u>Search</u> (url to search results page of Annexation PDF's) <u>Effective Date</u> :	•
Incorpora <u>Municipal</u> <u>Status</u> : Authority	ation Histo I Boundary Tow <u>/</u> : Ord	<b>ry</b> <u>Documer</u> ⁄n er in Cou	nt Search (url to search results page of Annexation PDF's) Effective Date: ncil 787/80	•
Incorpora <u>Municipal</u> <u>Status</u> : <u>Authority</u> <u>Gazette</u> :	ation Histo I Boundary Tow <u>/</u> : Ord Sep	<b>ry</b> Documer /n er in Cou 0 15, 1980	nt <u>Search</u> (url to search results page of Annexation PDF's) <u>Effective Date</u> : ncil 787/80 Authority Date: 0, p. 3247	•
Incorpora <u>Municipal</u> <u>Status</u> : <u>Authority</u> <u>Gazette</u> :	ation Histo I Boundary Tow <u>/</u> : Ord Sep	<b>ry</b> Documer /n er in Cou 0 15, 1980	nt Search (url to search results page of Annexation PDF's) Effective Date: ncil 787/80	•
Incorpora <u>Municipal</u> <u>Status</u> : <u>Authority</u> <u>Gazette</u> : <u>Commen</u>	ation Histo I Boundary Tow <u>/</u> : Ord Sep	<b>ry</b> Documer /n er in Cou 0 15, 1980 med as th	nt <u>Search</u> (url to search results page of Annexation PDF's) <u>Effective Date</u> : ncil 787/80 Authority Date: 0, p. 3247	•
Incorpora	ation Histo I Boundary Tow <u>(</u> : Ord Sep <u>tts</u> : Forn Villa	ry Documer n er in Cou 15, 1980 med as th	nt Search (url to search results page of Annexation PDF's) Effective Date: ncil 787/80 Authority Date: b, p. 3247 ne Town of Penhold.	August 20, 1980 May 04, 1904
Incorpora Municipal Status: Authority Gazette: Commen Status:	ation Histo I Boundary Tow <u>t</u> : Ord Sep <u>tts</u> : Ford Villa <u>t</u> : Ord May	ry <u>Documer</u> /n er in Cou b 15, 1980 med as th age er in Cou y 31, 1904	nt Search (url to search results page of Annexation PDF's) Effective Date: Authority Date: 0, p. 3247 De Town of Penhold. Effective Date: ncil 235/04 Effective Date:	August 20, 1980 May 04, 1904



### **Contacts Profile**

Created on 5/3/2024 12:49:25PM

# Town of Penhold

#### Web Site: <u>www.townofpenhold.ca</u> Email: info@townofpenhold.ca

#### Hours of Operation:

8:30am-4:30pm Mon-Fri

#### Mayor

Mike Yargeau Email: myargeau@townofpenhold.ca

#### Councillors

Teresa Cunningham Shawn Hamm Ken Denson Shaun Kranenborg Cameron Galisky Tyrone Muller

#### **Chief Administrative Officer**

Rick Binnendyk Email: rbinnendyk@townofpenhold.ca

#### MLA & Constituency

Honourable Devin Dreeshen, Innisfail-Sylvan Lake

The Municipal Profiles are a compilation of statistical, financial, and other information about municipalities in the Province of Alberta. The information is based on reports submitted and data made available to Alberta Municipal Affairs as of today. The Ministry is not responsible for the accuracy of the information. Users are encouraged to verify the accuracy of the information contained in the Municipal Profiles before relying on it

Municipal Code: 0248

PO Box 10 Penhold, AB T0M 1R0 **Phone:** 403-886-4567 **Fax:** 403-886-4039



### Statistics Profile Created on 5/3/2024 12:51:04PM

### Town of Penhold

Municipal Code:0248

#### Membership in regional services commissions

Central Alberta Regional Waste Management Commission

South Red Deer Regional Wastewater Commission

	<u>2021</u>	<u>2020</u>	<u>2019</u>	<u>2018</u>	<u>2017</u>
Population			3,563	3,277	3,277
Total Full-Time Municipal Positions	24	24	24	24	24
Total Area of Municipality (Hectares)	1,104.0	1,104.0	1,104.0	800.9	800.9
Number of Hamlets (Specialized Municipalities & Municipal Districts Only)					
Length of all Open Roads Maintained (Kilometers)	27.30	27.30	27.30	27.15	27.15
Water Mains Length (Kilometers)	23.81	23.81	23.81	23.29	23.29
Wastewater Mains Length (Kilometers)	23.41	23.41	23.41	23.26	23.26
Storm Drainage Mains Length (Kilometers)	11.51	11.51	11.51	11.36	11.36
Number of Residences (Summer Villages Only)					
Number of Dwelling Units	1,510	1,510	1,496	1,496	1,472

herta

Created on 5/3/2024 12:52:29PM

### Town of Penhold

<u>2021</u> 2020 <u>2019</u> Assets \$7,698,043 \$5,960,901 \$5,884,542 Cash and Temporary Investments Taxes & Grants in Place of Taxes Receivable Current 307,469 311,864 299.558 144,215 Arrears 123,282 49,812 0 0 0 Allowance 0 0 **Receivable From Other Governments** 662,061 0 0 Loans Receivable 0 Trade and Other Receivables 333,363 282,616 331,537 **Debt Charges Recoverable** 0 0 0 Inventories Held for Resale Land 0 0 0 Other 0 0 0 0 0 0 Long Term Investments 0 0 0 Other Current Assets 0 0 0 Other Long Term Assets **Total Financial Assets** \$7,361,657 \$8,462,157 \$6,565,449 Liabilities \$0 \$0 \$0 **Temporary Loans Payable** Payable to Other Governments 0 0 0 623,187 845,729 710,360 Accounts Payable & Accrued Liabilities **Deposit Liabilities** 0 0 0 **Deferred Revenue** 1,342,360 1,167,781 2,118,955 Long Term Debt 2,907,236 3,141,819 3,366,377 Other Current Liabilities 0 200,112 0 177,952 0 Other Long Term Liabilities 0 **Total Liabilities** \$5,355,441 \$6,195,692 \$5,050,735 \$3,411,422 \$2,006,216 \$369,757 Net Financial Assets (Net Debt) **Non-Financial Assets Tangible Capital Assets** \$48,895,889 \$49,475,957 \$48,893,566 Inventory for Consumption 0 0 0 7,703 4,459 Prepaid Expenses 9,877 **Total Non-Financial Assets** \$48,903,592 \$49,485,834 \$48,898,025 **Accumulated Surplus** \$51,492,050 \$49,267,782 \$52,315,014

The Municipal Profiles are a compilation of statistical, financial, and other information about municipalities in the Province of Alberta. The information is based on reports submitted and data made available to Alberta Municipal Affairs as of today. The Ministry is not responsible for the accuracy of the information. Users are encouraged to verify the accuracy of the information contained in the Municipal Profiles before relving on it

Municipal Code: 0248



Created on 5/3/2024 12:52:29PM

Town of Penhold		Μι	unicipal Code: 0248
Accumulated Surplus	<u>2021</u>	<u>2020</u>	<u>2019</u>
Unrestricted Surplus	1,853,575	1,135,215	1,685,236
Restricted Surplus	4,472,786	4,022,697	2,055,357
Equity in Tangible Capital Assets	45,988,653	46,334,138	45,527,189

	<u>2021</u>	<u>2020</u>	<u>2019</u>
Debt Limit Information			
Debt limit	12,097,968	11,988,974	12,307,644
Actual debt	2,907,236	3,141,819	3,366,377
Debt servicing limit	2,016,328	1,998,162	2,051,274
Actual servicing	343,770	343,770	453,632
Education Taxes	1,101,025	1,016,815	1,080,204



# Property Tax Rates Profile

Created on 5/3/2024 12:53:42PM

# Town of Penhold

Municipal Code: 0248

### Property Tax Rates (expressed in mills)

2022	<u>Residential/</u> <u>Farmland</u>	<u>Non-Residential</u>
Municipal Tax Rate	8.7762	12.3502
Education - Alberta School Foundation Fund Tax Rate	2.5600	3.6720
Allowance For Non-Collection of Requisitioned Taxes	0	0
Seniors Lodge Accommodation Tax Rate	0.0188	0.0188

2021	<u>Residential/</u> <u>Farmland</u>	<u>Non-Residential</u>
Municipal Tax Rate	9.0584	12.3584
Education - Alberta School Foundation Fund Tax Rate	2.7300	3.4730
Allowance For Non-Collection of Requisitioned Taxes	0	0
Seniors Lodge Accommodation Tax Rate	2.0202	0

2020	<u>Residential/</u> <u>Farmland</u>	Non-Residential
Municipal Tax Rate	9.1830	11.9670
Education - Alberta School Foundation Fund Tax Rate	2.4962	3.6961
Allowance For Non-Collection of Requisitioned Taxes	0	0
Seniors Lodge Accommodation Tax Rate	0.0186	0.0186

1berta Government

### Assessment Profile

Created on 5/3/2024 12:55:11PM

Town of Penhold			Municipal Code: 0248
	<u>2024</u>	<u>2023</u>	<u>2022</u>
Equalized Assessment			
Residential	\$398,709,520	\$370,780,080	\$355,600,011
Farmland	396,840	396,840	401,860
Non-residential	33,336,612	28,917,694	27,481,668
Non-residential linear	7,275,330	6,833,150	6,599,510
Non-residential railway	0	0	0
Non-res. co-generating M&E	0	0	0
Machinery and equipment	2,747,720	2,586,100	2,528,180
Total =	\$442,466,022	\$409,513,864	\$392,611,229
Equalized municipal tax rates*	0	0	0.0092
• * The formula is to divide prior year's Municipal	Property Taxes by current y	year's Total Equalized Ass	essment
Assessment Statistics			
Total assessment services cost	\$0	\$0	\$0
Number of Asst. Complaints Heard by Assessment Review Board	0	0	0

Gover	nment		Created on 5/3/2024 12:47:28PM	
Town c	of Pictu	re But	te	Municipal Code: 02
Location D	Descriptio	n	View Location Map (url to the pdf location map)	
Twp	Rge	Mer	Longitud	de Latitude
11	21	W4	112°4	47' 49°53'
ncorporat	tion Histor	ry		.)
Incorporat Municipal	tion Histor Boundary	r <b>y</b> Docume	nt <u>Search</u> (url to search results page of Annexation PDF's	
Incorporat Municipal <u>Status</u> :	tion Histor Boundary Tow	r <b>y</b> Docume n	nt Search (url to search results page of Annexation PDF's <u>Effective Dat</u>	t <u>e</u> : January 01, 1960
Incorporat <u>Municipal</u> <u>Status</u> : <u>Authority</u> :	tion Histor Boundary Tow : Ord	r <b>y</b> Docume n er in Cou	nt Search (url to search results page of Annexation PDF's <u>Effective Dat</u> uncil 1866/59 <u>Authority Da</u>	t <u>e</u> : January 01, 1960
<u>Status</u> : <u>Authority</u> : <u>Gazette</u> :	tion Histor Boundary Tow : Ord Dec	r <b>y</b> Docume n er in Cou : 31, 1955	nt Search (url to search results page of Annexation PDF's <u>Effective Dat</u>	t <u>e</u> : January 01, 1960
Incorporat Municipal Status: Authority: Gazette:	tion Histor Boundary Tow : Ord Dec	r <b>y</b> Docume n er in Cou : 31, 1955	nt Search (url to search results page of Annexation PDF's <u>Effective Dat</u> uncil 1866/59 <u>Authority Da</u> 9, p. 2225	t <u>e</u> : January 01, 1960
Incorporat <u>Municipal</u> <u>Status</u> : <u>Authority</u> :	tion Histor Boundary Tow : Ord Dec	ry Docume n er in Cou : 31, 1959 ned as th	nt Search (url to search results page of Annexation PDF's <u>Effective Dat</u> uncil 1866/59 <u>Authority Da</u> 9, p. 2225	te: January 01, 1960 te: December 15, 1959 te: February 04, 1943
Incorporat <u>Municipal</u> <u>Status</u> : <u>Authority</u> : <u>Gazette</u> : <u>Comment</u>	tion Histor Boundary Tow : Ord Dec <u>s</u> : Forr Villa	ry Docume n er in Cou : 31, 1959 ned as th	nt Search (url to search results page of Annexation PDF's uncil 1866/59 <u>Effective Dat</u> 9, p. 2225 he Town of Picture Butte. <u>Effective Dat</u>	t <u>e</u> : January 01, 1960 t <u>te</u> : December 15, 1959 t <u>e</u> : February 04, 1943
Incorporat Municipal Status: Authority: Gazette: Comment Status:	tion Histor Boundary Tow : Ord Dec <u>s</u> : Forr Villa : Mini Feb	ry Docume er in Cou 31, 1959 med as th nge isterial O 15, 1943	nt Search (url to search results page of Annexation PDF's uncil 1866/59 <u>Effective Dat</u> 9, p. 2225 he Town of Picture Butte. <u>Effective Dat</u>	t <u>e</u> : January 01, 1960 t <u>te</u> : December 15, 1959 t <u>e</u> : February 04, 1943



### **Contacts Profile**

Created on 5/3/2024 12:49:25PM

### Town of Picture Butte

Web Site: <u>www.picturebutte.ca</u> Email: info@picturebutte.ca

# Hours of Operation:

8:00am-4:00pm Mon-Fri

#### Mayor

Catherine Moore Email: cmoore@picturebutte.ca

#### Councillors

Teresa Feist Henry de Kok Crystal Mary Ann Neels

Cynthia Papworth

#### **Chief Administrative Officer**

Keith Davis Email: keith@picturebutte.ca

#### **MLA & Constituency**

Honourable Joseph Schow, Cardston-Siksika

The Municipal Profiles are a compilation of statistical, financial, and other information about municipalities in the Province of Alberta. The information is based on reports submitted and data made available to Alberta Municipal Affairs as of today. The Ministry is not responsible for the accuracy of the information. Users are encouraged to verify the accuracy of the information contained in the Municipal Profiles before relying on it

Municipal Code: 0249

PO Box 670 Picture Butte, AB T0K 1V0 Phone: 403-732-4555 Fax: 403-732-4334



### Statistics Profile Created on 5/3/2024 12:51:04PM

Town of Picture Butte

Municipal Code:0249

#### Membership in regional services commissions

Lethbridge Regional Waste Management Services Commission

Oldman River Regional Services Commission

	<u>2021</u>	<u>2020</u>	<u>2019</u>	<u>2018</u>	<u>2017</u>
Population			1,810	1,810	1,810
Total Full-Time Municipal Positions	15	14	14	13	13
Total Area of Municipality (Hectares)	293.0	293.0	273.0	270.7	270.7
Number of Hamlets (Specialized Municipalities & Municipal Districts Only)					
Length of all Open Roads Maintained (Kilometers)	20.84	20.84	20.84	20.84	20.84
Water Mains Length (Kilometers)	22.42	22.42	22.42	22.42	22.42
Wastewater Mains Length (Kilometers)	15.40	15.40	15.40	15.40	15.40
Storm Drainage Mains Length (Kilometers)	8.99	8.99	8.99	8.99	8.99
Number of Residences (Summer Villages Only)					
Number of Dwelling Units	712	710	708	708	684



Created on 5/3/2024 12:52:29PM

### Town of Picture Butte

Municipal Code: 0249

	<u>2021</u>	<u>2020</u>	<u>2019</u>
Assets	¢E 440 04E	¢4 447 740	¢4 CO2 O4O
Cash and Temporary Investments	\$5,116,315	\$4,417,740	\$4,683,249
Taxes & Grants in Place of Taxes Receivable	40.040	44.004	40.040
Current	43,313	44,694	42,916
Arrears	27,814	14,865	8,478
Allowance	0	0	0
Receivable From Other Governments	0	0	70,545
Loans Receivable	0	0	0
Trade and Other Receivables	264,482	207,481	195,567
Debt Charges Recoverable	0	0	0
Inventories Held for Resale			- 40 0-0
Land	682,069	0	743,053
Other	0	743,053	0
Long Term Investments	0	0	0
Other Current Assets	0	0	0
Other Long Term Assets	0	0	0
Total Financial Assets	\$6,133,993	\$5,427,833	\$5,743,808
Temporary Loans Payable	\$0	\$0	\$0
Payable to Other Governments	0	0	0
Accounts Payable & Accrued Liabilities	364,116	262,942	343,447
Deposit Liabilities	10,500	6,000	14,000
Deferred Revenue	407,548	196,600	139,765
Long Term Debt	885,048	1,072,236	1,280,602
Other Current Liabilities	0	0	0
Other Long Term Liabilities	0	0	0
Total Liabilities	\$1,667,212	\$1,537,778	\$1,777,814
Net Financial Assets (Net Debt)	\$4,466,781	\$3,890,055	\$3,965,994
Non-Financial Assets			
Tangible Capital Assets	\$25,879,063	\$25,602,930	\$25,856,875
Inventory for Consumption	16,657	26,954	21,302
Prepaid Expenses	10,084	13,961	15,392
Total Non-Financial Assets	\$25,905,804	\$25,643,845	\$25,893,569
Accumulated Surplus	\$30,372,585	\$29,533,900	\$29,859,563



Created on 5/3/2024 12:52:29PM

Town of Picture Butte		М	unicipal Code: 0249
Accumulated Surplus	<u>2021</u>	<u>2020</u>	<u>2019</u>
Unrestricted Surplus	2,060,042	2,190,941	2,310,335
Restricted Surplus	3,318,528	2,812,265	2,972,955
Equity in Tangible Capital Assets	24,994,015	24,530,694	24,576,273

	<u>2021</u>	<u>2020</u>	<u>2019</u>
Debt Limit Information			
Debt limit	6,901,737	5,856,530	8,044,451
Actual debt	885,048	1,072,236	1,280,602
Debt servicing limit	1,150,290	976,089	1,340,742
Actual servicing	223,781	225,251	226,721
Education Taxes	521,125	498,197	492,942



# Property Tax Rates Profile

Created on 5/3/2024 12:53:42PM

# Town of Picture Butte

Municipal Code: 0249

### Property Tax Rates (expressed in mills)

2022	<u>Residential/</u> <u>Farmland</u>	<u>Non-Residential</u>
Municipal Tax Rate	7.4531	9.1200
Education - Alberta School Foundation Fund Tax Rate	2.5529	3.7029
Allowance For Non-Collection of Requisitioned Taxes	0	0
Seniors Lodge Accommodation Tax Rate	0.1483	0.1483

2021	<u>Residential/</u> <u>Farmland</u>	Non-Residential
Municipal Tax Rate	7.4462	9.1256
Education - Alberta School Foundation Fund Tax Rate	2.6372	3.6840
Allowance For Non-Collection of Requisitioned Taxes	0	0
Seniors Lodge Accommodation Tax Rate	0.1511	0.1511

2020	<u>Residential/</u> <u>Farmland</u>	Non-Residential
Municipal Tax Rate	7.0401	8.6300
Education - Alberta School Foundation Fund Tax Rate	2.5993	3.8059
Allowance For Non-Collection of Requisitioned Taxes	0	0
Seniors Lodge Accommodation Tax Rate	0.1424	0.1424

### **Assessment Profile**

1berta

Government

Created on 5/3/2024 12:55:11PM

Town of Picture Butte			Municipal Code: 0249
	<u>2024</u>	<u>2023</u>	<u>2022</u>
Equalized Assessment			
Residential	\$184,361,454	\$163,957,432	\$154,538,446
Farmland	69,290	69,290	69,290
Non-residential	37,879,748	34,258,950	31,761,544
Non-residential linear	2,345,710	2,212,980	2,172,990
Non-residential railway	0	0	0
Non-res. co-generating M&E	0	0	0
Machinery and equipment	1,816,610	1,761,350	1,792,060
Total =	\$226,472,812	\$202,260,002	\$190,334,330
Equalized municipal tax rates*	0	0	0.0075
* The formula is to divide prior year's Municipal Property Taxes by current year's Total Equalized Assessment			
Assessment Statistics			
Total assessment services cost	\$0	\$0	\$0
Number of Asst. Complaints Heard by Assessment Review Board	0	0	0

Albe Govern	ites ment		Location and History Profile Created on 5/3/2024 12:47:28PM		
Town of	Pinch	er Cre	eek		Municipal Code: 02
Location D	escriptio	า	View Location Map (url to the pdf location map)		
<b>Twp</b> 6	<b>Rge</b> 30	Mer W4	Longit 11:	<b>tude</b> 3°57'	Latitude 49°29'
ncorporati	on Histor	У	District of Pincher Creek No. 9		
Incorporati Municipal E	on Histor Soundary	<b>y</b> Docume	nt Search (url to search results page of Annexation PDI	-	May 12, 1006
Incorporati <u>Municipal E</u> <u>Status</u> :	on Histor Soundary Tow	r <b>y</b> Docume	<u>nt Search</u> (url to search results page of Annexation PDI <u>Effective E</u>	Date:	May 12, 1906 May 09, 1906
Incorporati <u>Municipal E</u> <u>Status</u> : <u>Authority</u> :	on Histor Boundary Tow Orde	<b>y</b> Docume n er in Cou	nt Search (url to search results page of Annexation PDI <u>Effective D</u> uncil 304/06 <u>Authority I</u>	Date:	May 12, 1906 May 09, 1906
Incorporati <u>Municipal E</u> <u>Status</u> : <u>Authority</u> : <u>Gazette</u> :	on Histor Coundary Tow Orde May	<b>y</b> Docume n er in Cou 31, 190	nt Search (url to search results page of Annexation PDI <u>Effective D</u> uncil 304/06 <u>Authority I</u>	Date:	•
Incorporati <u>Municipal E</u> <u>Status</u> :	on Histor Coundary Tow Orde May	<b>y</b> Docume n er in Cou 31, 190 cted as th	nt Search (url to search results page of Annexation PDI Effective E uncil 304/06 <u>Authority I</u> 6, p. 11	Date: Date:	•
Incorporati <u>Municipal E</u> <u>Status</u> : <u>Authority</u> : <u>Gazette</u> : <u>Comments</u>	on Histor Coundary Tow Orde May : Erec Villa	<b>y</b> Docume n er in Cou 31, 190 cted as th ge	nt Search (url to search results page of Annexation PDI Effective E uncil 304/06 <u>Authority I</u> 6, p. 11 he Town of Pincher Creek.	Date: Date: Date:	May 09, 1906
Incorporati <u>Municipal E</u> <u>Status</u> : <u>Authority</u> : <u>Gazette</u> : <u>Comments</u> <u>Status</u> :	on Histor Coundary Tow Orde May : Erec : Erec Villa Proc	<b>y</b> Docume n er in Cou 31, 190 cted as th ge	nt Search (url to search results page of Annexation PDI uncil 304/06 <u>Authority I</u> 6, p. 11 he Town of Pincher Creek. <u>Effective E</u> Authority I	Date: Date: Date:	May 09, 1906 August 18, 1898



### **Contacts Profile**

Created on 5/3/2024 12:49:26PM

Town of Pincher Creek

Web Site: www.pinchercreek.ca Email: reception@pinchercreek.ca

### Hours of Operation:

8:00am-4:00pm Mon-Fri

#### Mavor

Don Anderberg Email: reception@pinchercreek.ca

#### Councillors

Mark Barber Sahra Nodge Garry R. Cleland Wayne Oliver

**David Arthur Green** Brian Wright

#### **Chief Administrative Officer**

Konrad Dunbar Email: cao@pinchercreek.ca

#### **MLA & Constituency**

Chelsae Petrovic, Livingstone-Macleod

The Municipal Profiles are a compilation of statistical, financial, and other information about municipalities in the Province of Alberta . The information is based on reports submitted and data made available to Alberta Municipal Affairs as of today. The Ministry is not responsible for the accuracy of the information. Users are encouraged to verify the accuracy of the information contained in the Municipal Profiles before relvina on it

Municipal Code: 0250

PO Box 159 Pincher Creek, AB T0K 1W0 Phone: 403-627-3156 Fax: 403-627-4784



### Statistics Profile Created on 5/3/2024 12:51:05PM

### Town of Pincher Creek

Municipal Code:0250

### Membership in regional services commissions

Oldman River Regional Services Commission

Pincher Creek Emergency Services Commission

	<u>2021</u>	<u>2020</u>	<u>2019</u>	<u>2018</u>	<u>2017</u>
Population			3,642	3,642	3,642
Total Full-Time Municipal Positions	38	38	35	35	33
Total Area of Municipality (Hectares)	1,006.0	1,006.0	1,006.0	1,008.7	1,008.7
Number of Hamlets (Specialized Municipalities & Municipal Districts Only)					
Length of all Open Roads Maintained (Kilometers)	48.41	48.41	48.41	48.41	48.41
Water Mains Length (Kilometers)	44.86	42.16	42.16	45.18	44.26
Wastewater Mains Length (Kilometers)	37.80	37.80	37.80	37.31	37.31
Storm Drainage Mains Length (Kilometers)	14.15	14.15	14.15	15.22	14.39
Number of Residences (Summer Villages Only)					
Number of Dwelling Units	1,803	1,801	1,797	1,795	1,745



Municipal Code: 0250

Created on 5/3/2024 12:52:29PM

### Town of Pincher Creek

	<u>2021</u>	<u>2020</u>	<u>2019</u>
Assets			
Cash and Temporary Investments	\$6,171,502	\$2,120,958	\$1,316,697
Taxes & Grants in Place of Taxes Receivable			
Current	184,367	330,227	183,506
Arrears	49,775	0	68,947
Allowance	0	0	0
Receivable From Other Governments	0	0	610,438
Loans Receivable	0	0	0
Trade and Other Receivables	1,672,239	2,561,032	1,663,396
Debt Charges Recoverable	0	0	0
Inventories Held for Resale			
Land	401,816	401,816	407,853
Other	0	0	0
Long Term Investments	6,753,774	7,371,902	7,476,688
Other Current Assets	0	0	0
Other Long Term Assets	0	0	0
Total Financial Assets	\$15,233,473	\$12,785,935	\$11,727,525
Liabilities			
Temporary Loans Payable	\$0	\$0	\$0
Payable to Other Governments	0	0	0
Accounts Payable & Accrued Liabilities	2,238,197	1,078,764	1,320,990
Deposit Liabilities	115,631	88,984	80,586
Deferred Revenue	2,319,722	1,314,499	952,789
Long Term Debt	3,695,483	3,890,035	2,022,086
Other Current Liabilities	0	0	0
Other Long Term Liabilities	0	0	0
Total Liabilities	\$8,369,033	\$6,372,282	\$4,376,451
Net Financial Assets (Net Debt)	\$6,864,440	\$6,413,653	\$7,351,074
Non-Financial Assets			
Tangible Capital Assets	\$49,099,191	\$47,565,597	\$45,315,881
Inventory for Consumption	279,690	290,260	328,674
Prepaid Expenses	117,869	115,552	135,540
Total Non-Financial Assets	\$49,496,750	\$47,971,409	\$45,780,095
Accumulated Surplus	\$56,361,190	\$54,385,062	\$53,131,169



Created on 5/3/2024 12:52:29PM

Town of Pincher Creek		М	unicipal Code: 0250
Accumulated Surplus	<u>2021</u>	<u>2020</u>	<u>2019</u>
Unrestricted Surplus	839,745	856,275	757,221
Restricted Surplus	10,117,737	9,853,225	9,080,153
Equity in Tangible Capital Assets	45,403,708	43,675,562	43,293,795

	<u>2021</u>	<u>2020</u>	<u>2019</u>
Debt Limit Information			
Debt limit	15,780,651	15,273,488	14,621,283
Actual debt	3,695,483	3,890,035	2,022,086
Debt servicing limit	2,630,109	2,545,581	2,436,881
Actual servicing	2,132,202	2,202,200	215,535
Education Taxes	1,301,493	1,299,162	1,222,894



# Property Tax Rates Profile

Created on 5/3/2024 12:53:42PM

# Town of Pincher Creek

Municipal Code: 0250

### Property Tax Rates (expressed in mills)

2022	<u>Residential/</u> <u>Farmland</u>	<u>Non-Residential</u>
Municipal Tax Rate	10.1382	12.7929
Education - Alberta School Foundation Fund Tax Rate	2.7195	3.7378
Allowance For Non-Collection of Requisitioned Taxes	0	0
Seniors Lodge Accommodation Tax Rate	0.2446	0.2446

2021	<u>Residential/</u> <u>Farmland</u>	<u>Non-Residential</u>
Municipal Tax Rate	9.8414	12.3883
Education - Alberta School Foundation Fund Tax Rate	2.6060	3.9447
Allowance For Non-Collection of Requisitioned Taxes	0	0
Seniors Lodge Accommodation Tax Rate	0.2182	0.2182

2020	<u>Residential/</u> <u>Farmland</u>	Non-Residential
Municipal Tax Rate	9.7203	12.2789
Education - Alberta School Foundation Fund Tax Rate	2.6040	3.8756
Allowance For Non-Collection of Requisitioned Taxes	0	0
Seniors Lodge Accommodation Tax Rate	0.2143	0.2143



1berta

Government

Created on 5/3/2024 12:55:11PM

Town of Pincher Creek			Municipal Code: 0250
	<u>2024</u>	<u>2023</u>	<u>2022</u>
Equalized Assessment			
Residential	\$379,981,902	\$346,196,075	\$346,508,202
Farmland	203,400	203,400	203,400
Non-residential	118,302,687	111,626,724	104,630,136
Non-residential linear	6,612,370	5,961,760	5,672,890
Non-residential railway	0	0	0
Non-res. co-generating M&E	0	0	0
Machinery and equipment	166,070	176,580	176,920
Total =	\$505,266,429	\$464,164,539	\$457,191,548
Equalized municipal tax rates*	0	0	0.0103
* The formula is to divide prior year's Municipal	Property Taxes by current	year's Total Equalized Ass	essment
Assessment Statistics			
Total assessment services cost	\$0	\$0	\$0
Number of Asst. Complaints Heard by Assessment Review Board	0	0	0

Gove	rnment	Crea	ated on 5/3/2024 12:47:29PM	
Town o	of Pono	ka		Municipal Code: 02
Location	Descriptio	n <u>Viev</u>	w Location Map (url to the pdf location map)	
Twp	Rge	Mer	Longitude	Latitude
43	25	W4	113°35	52°42'
ncorpora	tion Histo	-		
Incorpora Municipal	tion Histor	ry Document Se	earch (url to search results page of Annexation PDF's)	October 15, 100/
Incorpora <u>Municipal</u> <u>Status</u> :	tion Histor Boundary Tow	<b>ry</b> Document Se	earch (url to search results page of Annexation PDF's) Effective Date:	
Incorpora <u>Municipal</u> <u>Status</u> : Authority	tion Histor Boundary Tow <u>r</u> : Ord	ry Document Se m er in Council 4	earch (url to search results page of Annexation PDF's) <u>Effective Date</u> : 498/04 <u>Authority Date</u>	
Incorpora <u>Municipal</u> <u>Status</u> : <u>Authority</u> <u>Gazette</u> :	tion Histor Boundary Tow : Ord Oct	ry Document Se n er in Council 4 15, 1904, p. 7	earch (url to search results page of Annexation PDF's) <u>Effective Date</u> : 498/04 <u>Authority Date</u>	
Incorpora	tion Histor Boundary Tow : Ord Oct	<b>ry</b> Document Se n er in Council 4 15, 1904, p. 7 cted as the To	earch (url to search results page of Annexation PDF's) <u>Effective Date</u> : 498/04 <u>Authority Date</u> 7	: October 10, 1904
Incorpora <u>Municipal</u> <u>Status</u> : <u>Authority</u> <u>Gazette</u> : <u>Commen</u>	tion Histor Boundary Tow <u>r</u> : Ord Oct <u>ts</u> : Erea Villa	<b>ry</b> Document Se n er in Council 4 15, 1904, p. 7 cted as the To	earch (url to search results page of Annexation PDF's) <u>Effective Date</u> : 498/04 7 wwn of Ponoka. <u>Effective Date</u> : <u>Effective Date</u> :	: October 10, 1904 October 19, 1900
Incorpora <u>Municipal</u> <u>Status</u> : <u>Authority</u> <u>Gazette</u> : <u>Commen</u> <u>Status</u> :	tion Histor Boundary Tow Tow Cr Ord <u>ts</u> : Erect Villa c: Ord Oct	ry Document Se on er in Council 4 15, 1904, p. 7 cted as the To age er in Council 3 31, 1900, p. 4	earch (url to search results page of Annexation PDF's) Effective Date: 498/04 Authority Date own of Ponoka. Effective Date: 393/1900 Effective Date: Authority Date	: October 10, 1904 October 19, 1900

The Municipal Profiles are a compilation of statistical, financial, and other information about municipalities in the Province of Alberta. The information is based on reports submitted and data made available to Alberta Municipal Affairs as of today. The Ministry is not responsible for the accuracy of the information. Users are encouraged to verify the accuracy of the information contained in the Municipal Profiles before relving on it



# **Contacts Profile**

Created on 5/3/2024 12:49:26PM

# Town of Ponoka

### Web Site: www.ponoka.ca

#### Email: town@ponoka.ca

# Hours of Operation:

9:00am-4:30pm Mon-Fri

#### Mayor

Kevin Ferguson Email: kevin.ferguson@ponoka.ca

#### Councillors

Cal David Sandra Lyon

Ted Dillon Clayton B Nelson Carla L. Lloyd Teri Lynn Underhill

#### **Chief Administrative Officer**

Sandra Lund **Email:** sandra.lund@ponoka.ca

#### MLA & Constituency

Jennifer Johnson, Lacombe-Ponoka

The Municipal Profiles are a compilation of statistical, financial, and other information about municipalities in the Province of Alberta. The information is based on reports submitted and data made available to Alberta Municipal Affairs as of today. The Ministry is not responsible for the accuracy of the information. Users are encouraged to verify the accuracy of the information contained in the Municipal Profiles before relying on it

Municipal Code: 0254

#200, 5604 - 50th Street Ponoka, AB T4J 1G5 Phone: 403-783-4431 Fax: 403-783-4086



### **Statistics Profile** Created on 5/3/2024 12:51:05PM

# Town of Ponoka

Municipal Code:0254

### Membership in regional services commissions

North Red Deer River Water Services Commission

	<u>2021</u>	<u>2020</u>	<u>2019</u>	<u>2018</u>	<u>2017</u>
Population			7,229	7,229	7,229
Total Full-Time Municipal Positions	63	59	63	63	63
Total Area of Municipality (Hectares)	1,756.0	1,756.0	1,756.0	1,760.0	1,760.0
Number of Hamlets (Specialized Municipalities & Municipal Districts Only)					
Length of all Open Roads Maintained (Kilometers)	62.30	62.30	62.30	62.30	62.30
Water Mains Length (Kilometers)	74.10	74.10	74.10	74.10	74.10
Wastewater Mains Length (Kilometers)	65.00	65.00	65.00	65.00	65.00
Storm Drainage Mains Length (Kilometers)	31.60	31.60	31.60	31.60	31.60
Number of Residences (Summer Villages Only)					
Number of Dwelling Units	3,497	3,497	3,497	3,497	3,497

berta Government

Created on 5/3/2024 12:52:30PM

### Town of Ponoka

	<u>2021</u>	<u>2020</u>	<u>2019</u>
Assets			
Cash and Temporary Investments	\$11,734,481	\$14,417,968	\$11,907,033
Taxes & Grants in Place of Taxes Receivable			
Current	498,895	694,798	1,069,584
Arrears	46,806	50,789	105,275
Allowance	(7,242)	(7,242)	(7,242)
Receivable From Other Governments	0	0	0
Loans Receivable	0	0	0
Trade and Other Receivables	3,296,692	1,422,122	1,421,969
Debt Charges Recoverable	0	0	0
Inventories Held for Resale			
Land	885,652	885,652	816,276
Other	0	0	0
Long Term Investments	0	0	40
Other Current Assets	175,000	175,000	175,000
Other Long Term Assets	0	0	0
Total Financial Assets	\$16,630,284	\$17,639,087	\$15,487,935
Liabilities			
Temporary Loans Payable	\$0	\$0	\$0
Payable to Other Governments	0	0	0
Accounts Payable & Accrued Liabilities	2,763,306	2,278,033	2,060,527
Deposit Liabilities	279,302	141,477	342,059
Deferred Revenue	2,741,972	3,564,139	2,999,597
Long Term Debt	14,080,177	14,612,386	15,118,732
Other Current Liabilities	0	0	0
Other Long Term Liabilities	0	0	0
Total Liabilities	\$19,864,757	\$20,596,035	\$20,520,915
Net Financial Assets (Net Debt)	\$(3,234,473)	\$(2,956,948)	\$(5,032,980)
Non-Financial Assets			
Tangible Capital Assets	\$67,791,108	\$66,353,332	\$67,255,028
Inventory for Consumption	481,758	390,759	488,209
Prepaid Expenses	126,045	211,836	110,194
Total Non-Financial Assets	\$68,398,911	\$66,955,927	\$67,853,431
Accumulated Surplus	\$65,164,438	\$63,998,979	\$62,820,451

The Municipal Profiles are a compilation of statistical, financial, and other information about municipalities in the Province of Alberta. The information is based on reports submitted and data made available to Alberta Municipal Affairs as of today. The Ministry is not responsible for the accuracy of the information. Users are encouraged to verify the accuracy of the information contained in the Municipal Profiles before reliving on it

Municipal Code: 0254



Created on 5/3/2024 12:52:30PM

Town of Ponoka		М	unicipal Code: 0254
	<u>2021</u>	<u>2020</u>	<u>2019</u>
Accumulated Surplus			
Unrestricted Surplus	4,177,201	4,907,865	3,913,808
Restricted Surplus	7,276,306	7,350,168	6,770,347
Equity in Tangible Capital Assets	53,710,931	51,740,946	52,136,296

	<u>2021</u>	<u>2020</u>	<u>2019</u>
Debt Limit Information			
Debt limit	28,888,625	27,576,930	27,128,460
Actual debt	14,080,177	14,612,386	15,118,732
Debt servicing limit	4,814,771	4,596,155	4,521,410
Actual servicing	1,142,762	1,264,150	1,264,180
Education Taxes	2,373,504	2,353,306	2,400,806



# Property Tax Rates Profile

Created on 5/3/2024 12:53:42PM

# Town of Ponoka

Municipal Code: 0254

### Property Tax Rates (expressed in mills)

2022	<u>Residential/</u> <u>Farmland</u>	<u>Non-Residential</u>
Municipal Tax Rate	8.0271	10.4762
Education - Alberta School Foundation Fund Tax Rate	2.6548	3.9186
Allowance For Non-Collection of Requisitioned Taxes	0	0
Seniors Lodge Accommodation Tax Rate	0.1028	0.1028

2021	<u>Residential/</u> <u>Farmland</u>	Non-Residential
Municipal Tax Rate	7.7933	10.1711
Education - Alberta School Foundation Fund Tax Rate	2.6163	3.9408
Allowance For Non-Collection of Requisitioned Taxes	0	0
Seniors Lodge Accommodation Tax Rate	0.1039	0.1039

2020	<u>Residential/</u> <u>Farmland</u>	Non-Residential
Municipal Tax Rate	7.6809	10.0240
Education - Alberta School Foundation Fund Tax Rate	2.7331	3.9106
Allowance For Non-Collection of Requisitioned Taxes	0	0
Seniors Lodge Accommodation Tax Rate	0.1019	0.1019

1berta Government

### Assessment Profile

Created on 5/3/2024 12:55:11PM

Town of Ponoka			Municipal Code: 0254
	<u>2024</u>	<u>2023</u>	<u>2022</u>
Equalized Assessment			
Residential	\$693,730,498	\$672,795,195	\$657,572,521
Farmland	332,500	339,550	343,440
Non-residential	181,661,725	174,902,328	172,557,701
Non-residential linear	11,288,300	10,859,240	10,631,480
Non-residential railway	0	0	0
Non-res. co-generating M&E	0	0	0
Machinery and equipment	3,097,630	1,479,180	1,436,500
Total =	\$890,110,653	\$860,375,493	\$842,541,642
Equalized municipal tax rates*	0	0	0.0081
* The formula is to divide prior year's Municipal	Property Taxes by current y	vear's Total Equalized Ass	essment
Assessment Statistics			
Total assessment services cost	\$0	\$0	\$0
Number of Asst. Complaints Heard by Assessment Review Board	0	0	0

Gove	rnment		Location and History Profile Created on 5/3/2024 12:47:29PM		
Town o	of Provo	ost			Municipal Code: 02
Location I	Descriptio	n	View Location Map (url to the pdf location map	p)	
Twp	Rge	Mer		Longitude	Latitude
39	2	W4		110°16'	52°21'
Incorpora	ation Histor	у. У	District of Provost No. 52		
Incorpora	ation Histor	у. У	District of Provost No. 52 nt Search (url to search results page of Annexa	ation PDF's)	
Incorpora Municipal	ation Histor	<b>'y</b> Docume	nt Search (url to search results page of Annexa	ation PDF's) ifective Date:	December 29, 1952
Incorpora <u>Municipal</u> <u>Status</u> :	ation Histor Boundary Tow	<b>'y</b> Docume n	<u>nt Search</u> (url to search results page of Annexa <u>Ef</u>		December 29, 1952 December 29, 1952
Incorpora <u>Municipal</u> <u>Status</u> : <u>Authority</u> <u>Gazette</u> :	ation Histor Boundary Tow <u>(</u> : Proc Jan	<b>y</b> Docume n clamatior 15, 1953	nt <u>Search</u> (url to search results page of Annexa n Order in Council 1888/52 <u>Au</u> 3, p. 1	fective Date:	
Incorpora <u>Municipal</u> <u>Status</u> : <u>Authority</u> <u>Gazette</u> :	ation Histor Boundary Tow <u>(</u> : Proc Jan	<b>y</b> Docume n clamatior 15, 1953	nt Search (url to search results page of Annexa <u>Ef</u> n Order in Council 1888/52 <u>Au</u>	fective Date:	
Incorpora	ation Histor Boundary Tow <u>(</u> : Proc Jan	<b>y</b> Docume n clamatior 15, 1953 ned as tl	nt Search (url to search results page of Annexa n Order in Council 1888/52 <u>Au</u> 3, p. 1 ne Town of Provost.	fective Date:	
Incorpora <u>Municipal</u> <u>Status</u> : <u>Authority</u> <u>Gazette</u> : <u>Comment</u>	ation Histor Boundary Tow <u>(</u> : Proc Jan <u>ts</u> : Forr Villa	<b>y</b> Docume n clamatior 15, 1953 ned as tl	nt Search (url to search results page of Annexa n Order in Council 1888/52 <u>Au</u> 3, p. 1 ne Town of Provost. <u>Ef</u>	ffective Date: uthority Date:	December 29, 1952
Incorpora <u>Municipal</u> <u>Status</u> : <u>Authority</u> <u>Gazette</u> : <u>Comment</u> <u>Status</u> :	tion Histor Boundary Tow <u>r</u> : Proo Jan <u>ts</u> : Forr Villa <u>r</u> : Ord	<b>y</b> Docume n clamatior 15, 1953 ned as tl	nt Search (url to search results page of Annexa n Order in Council 1888/52 <u>Au</u> 3, p. 1 ne Town of Provost. <u>Ef</u> uncil 24/10 <u>Au</u>	ffective Date: uthority Date: ffective Date:	December 29, 1952 January 20, 1910

The Municipal Profiles are a compilation of statistical, financial, and other information about municipalities in the Province of Alberta. The information is based on reports submitted and data made available to Alberta Municipal Affairs as of today. The Ministry is not responsible for the accuracy of the information. Users are encouraged to verify the accuracy of the information contained in the Municipal Profiles before relving on it



# **Contacts Profile**

Created on 5/3/2024 12:49:27PM

# Town of Provost

Web Site: www.townofprovost.ca Email: cao@townofprovost.ca

Hours of Operation: 8:30am-4:30pm Mon-Fri

Mayor Margaret (Peggy) McFadyen Email:

#### Councillors

Michael Angeltvedt Jeremy Rehman Dirk M.C. Brouwer Alvin Schultz Michael Hildebrandt Vacant

#### **Chief Administrative Officer**

David Connauton Email: cao@townofprovost.ca

#### MLA & Constituency

Honourable Nate Horner, Drumheller-Stettler

The Municipal Profiles are a compilation of statistical, financial, and other information about municipalities in the Province of Alberta. The information is based on reports submitted and data made available to Alberta Municipal Affairs as of today. The Ministry is not responsible for the accuracy of the information. Users are encouraged to verify the accuracy of the information contained in the Municipal Profiles before relying on it

Municipal Code: 0257

PO Box 449 Provost, AB T0B 3S0 Phone: 780-753-2261 Fax: 780-753-6889



### Statistics Profile Created on 5/3/2024 12:51:05PM

# Town of Provost

Municipal Code:0257

#### Membership in regional services commissions

(None)

	<u>2021</u>	<u>2020</u>	<u>2019</u>	<u>2018</u>	<u>2017</u>
Population			1,998	1,998	1,998
Total Full-Time Municipal Positions	18	18	18	18	17
Total Area of Municipality (Hectares)	504.0	504.0	504.0	447.8	447.8
Number of Hamlets (Specialized Municipalities & Municipal Districts Only)					
Length of all Open Roads Maintained (Kilometers)	38.80	38.80	38.80	38.80	38.80
Water Mains Length (Kilometers)	25.16	25.16	25.16	25.16	25.16
Wastewater Mains Length (Kilometers)	23.18	23.18	23.18	23.18	23.18
Storm Drainage Mains Length (Kilometers)	8.73	8.73	8.73	8.73	8.73
Number of Residences (Summer Villages Only)					
Number of Dwelling Units	962	962	964	966	966

berta Government

Created on 5/3/2024 12:52:30PM

### Town of Provost

Assets	<u>2021</u>	<u>2020</u>	<u>2019</u>
Cash and Temporary Investments	\$9,434,158	\$7,676,005	\$7,670,016
Taxes & Grants in Place of Taxes Receivable	ψ0,101,100	<i>\\\\\\\\\\\\\</i>	<i>\(\\\\\\\\\\\\\\\\\\\\\\\\\\\\\\\\\\\</i>
Current	146,064	160,293	220,697
Arrears	168,085	161,661	60,381
Allowance	0	0	(12,322)
Receivable From Other Governments	1,063,599	280,137	662,955
Loans Receivable	21,565	21,565	21,565
Trade and Other Receivables	411,748	207,352	189,713
Debt Charges Recoverable	0	0	0
Inventories Held for Resale			
Land	0	0	2,625,887
Other	0	0	0
Long Term Investments	0	0	0
Other Current Assets	0	0	0
Other Long Term Assets	20	20	20
Total Financial Assets	\$11,245,239	\$8,507,033	\$11,438,912
Liabilities –	<b>*</b> 0	<b>\$</b> 0	<b>*</b> 0
Temporary Loans Payable	\$0	\$0	\$0
Payable to Other Governments	48,676	47,226	38,278
Accounts Payable & Accrued Liabilities	603,191	347,369	871,792
Deposit Liabilities	104,458	106,064	104,048
Deferred Revenue	2,000,705	119,503	103,316
Long Term Debt	757,652	919,462	1,070,522
Other Current Liabilities	224,465	0	0
Other Long Term Liabilities	0	222,825	218,518
Total Liabilities	\$3,739,147	\$1,762,449	\$2,406,474
Net Financial Assets (Net Debt)	\$7,506,092	\$6,744,584	\$9,032,438
Non-Financial Assets			
Tangible Capital Assets	\$33,993,949	\$33,417,058	\$32,934,001
Inventory for Consumption	18,971	10,028	14,017
Prepaid Expenses	16,800	17,640	6,880
Total Non-Financial Assets	\$36,655,607	\$36,070,613	\$32,954,898
Accumulated Surplus	\$44,161,699	\$42,815,197	\$41,987,336

The Municipal Profiles are a compilation of statistical, financial, and other information about municipalities in the Province of Alberta. The information is based on reports submitted and data made available to Alberta Municipal Affairs as of today. The Ministry is not responsible for the accuracy of the information. Users are encouraged to verify the accuracy of the information contained in the Municipal Profiles before reliving on it

Municipal Code: 0257



Created on 5/3/2024 12:52:30PM

Town of Provost		Μι	unicipal Code: 0257
Accumulated Surplus	<u>2021</u>	<u>2020</u>	<u>2019</u>
Unrestricted Surplus	2,987,231	3,830,344	3,581,250
Restricted Surplus	7,650,263	6,137,861	6,135,809
Equity in Tangible Capital Assets	33,524,205	32,846,992	32,270,277

	<u>2021</u>	<u>2020</u>	<u>2019</u>
Debt Limit Information			
Debt limit	8,419,352	8,119,743	8,555,630
Actual debt	757,652	919,462	1,070,522
Debt servicing limit	1,403,225	1,353,291	1,425,938
Actual servicing	184,809	184,809	184,809
Education Taxes	668,547	671,450	686,301



# Property Tax Rates Profile

Created on 5/3/2024 12:53:43PM

# Town of Provost

Municipal Code: 0257

### Property Tax Rates (expressed in mills)

2022	<u>Residential/</u> <u>Farmland</u>	<u>Non-Residential</u>
Municipal Tax Rate	9.9526	16.9526
Education - Alberta School Foundation Fund Tax Rate	2.6523	3.9501
Allowance For Non-Collection of Requisitioned Taxes	0	0
Seniors Lodge Accommodation Tax Rate	0.2071	0.2071

2021	<u>Residential/</u> <u>Farmland</u>	<u>Non-Residential</u>
Municipal Tax Rate	9.3963	16.3963
Education - Alberta School Foundation Fund Tax Rate	2.6258	4.6982
Allowance For Non-Collection of Requisitioned Taxes	0	0
Seniors Lodge Accommodation Tax Rate	0.2329	0.2329

2020	<u>Residential/</u> <u>Farmland</u>	<u>Non-Residential</u>
Municipal Tax Rate	8.6678	15.6678
Education - Alberta School Foundation Fund Tax Rate	2.6952	3.9241
Allowance For Non-Collection of Requisitioned Taxes	0	0
Seniors Lodge Accommodation Tax Rate	0.2206	0.2206

1berta Government

### Assessment Profile

Created on 5/3/2024 12:55:12PM

Town of Provost			Municipal Code: 0257
	<u>2024</u>	<u>2023</u>	<u>2022</u>
Equalized Assessment			
Residential	\$142,188,946	\$143,067,132	\$142,868,621
Farmland	57,410	57,410	58,200
Non-residential	61,433,416	63,824,880	64,013,427
Non-residential linear	4,100,450	3,829,440	4,042,540
Non-residential railway	0	0	0
Non-res. co-generating M&E	0	0	0
Machinery and equipment	40,250	39,090	39,350
Total =	\$207,820,472	\$210,817,952	\$211,022,138
Equalized municipal tax rates*	0	0	0.0119
* The formula is to divide prior year's Municipal		vear's Total Equalized Ass	essment
Assessment Statistics			
Total assessment services cost	\$0	\$0	\$0
Number of Asst. Complaints Heard by Assessment Review Board	0	0	0

Alb	erta ernment		Location and History Profile Created on 5/3/2024 12:47:29PM	9	
Town	of Raint	bow La	ake		Municipal Code: 026
Location	Descriptio	'n	View Location Map (url to the pdf locat	tion map)	
<b>Twp</b> 109	<b>Rge</b> 9	<b>Mer</b> W6		Longitude 119°23'	Latitude 58°30'
Incorpor	ighbour: M ation Histo I Boundary	ry	e County	Annexation PDF's)	
Status:	Tow		<u></u>	Effective Date:	September 01, 1966
Authorit			uncil 1606/66	Authority Date:	August 30, 1966
Gazette: Commer	_ :		6, p. 1649 as the New Town of Rainbow Lake.		



### **Contacts Profile**

Created on 5/3/2024 12:49:27PM

### Town of Rainbow Lake

#### Web Site: <u>www.rainbowlake.ca</u> Email: admin@rainbowlake.ca

### Hours of Operation:

7:40am-4:30pm Mon-Fri

#### Mayor

Michelle Farris Email: mfarris@rainbowlake.ca

#### Councillors

Koral D'Aoust Don Werner Julie Melville

Chris Mitchell

#### Interim Chief Administrative Officer

Mark Kastiro Email: mkastiro@rainbowlake.ca

#### **MLA & Constituency**

Honourable Dan Williams, Peace River

The Municipal Profiles are a compilation of statistical, financial, and other information about municipalities in the Province of Alberta. The information is based on reports submitted and data made available to Alberta Municipal Affairs as of today. The Ministry is not responsible for the accuracy of the information. Users are encouraged to verify the accuracy of the information contained in the Municipal Profiles before relying on it

Municipal Code: 0260

PO Box 149 Rainbow Lake, AB T0H 2Y0 **Phone:** 780-956-3934 **Fax:** 780-956-5613



### Statistics Profile Created on 5/3/2024 12:51:05PM

Town of Rainbow Lake

Municipal Code:0260

### Membership in regional services commissions

Mackenzie Regional Waste Management Commission

	<u>2021</u>	<u>2020</u>	<u>2019</u>	<u>2018</u>	<u>2017</u>
Population			795	795	795
Total Full-Time Municipal Positions	10	10	12	13	13
Total Area of Municipality (Hectares)	1,116.0	1,116.0	1,116.0	1,100.0	1,100.0
Number of Hamlets (Specialized Municipalities & Municipal Districts Only)					
Length of all Open Roads Maintained (Kilometers)	19.90	19.90	19.90	19.90	19.90
Water Mains Length (Kilometers)	15.71	15.71	15.71	15.71	15.71
Wastewater Mains Length (Kilometers)	17.63	17.63	17.63	17.63	17.63
Storm Drainage Mains Length (Kilometers)					
Number of Residences (Summer Villages Only)					
Number of Dwelling Units	405	405	419	466	466



Created on 5/3/2024 12:52:30PM

### Town of Rainbow Lake

<u>2021</u> 2020 <u>2019</u> Assets \$353,491 \$797,177 \$1,067,608 Cash and Temporary Investments Taxes & Grants in Place of Taxes Receivable 0 Current 0 187,226 238,095 280,418 Arrears 224,788 (226.018)(222, 360)(354.063)Allowance **Receivable From Other Governments** 0 0 0 0 0 0 Loans Receivable Trade and Other Receivables 696,142 304,983 433,130 **Debt Charges Recoverable** 0 0 0 Inventories Held for Resale Land 223,586 313,186 298,186 Other 0 0 0 3,031,311 3,790,692 4,211,762 Long Term Investments 0 0 0 Other Current Assets 0 0 0 Other Long Term Assets **Total Financial Assets** \$4,316,607 \$5,264,096 \$6,068,637 Liabilities \$0 \$0 \$0 **Temporary Loans Payable** Payable to Other Governments 0 0 0 364,073 358,062 321,611 Accounts Payable & Accrued Liabilities **Deposit Liabilities** 82,893 85,584 93,707 **Deferred Revenue** 0 123,655 705,412 Long Term Debt 825.957 983.083 1,133,153 Other Current Liabilities 0 0 0 0 0 0 Other Long Term Liabilities **Total Liabilities** \$1,550,384 \$2,253,883 \$1,272,923 \$3,043,684 \$3,713,712 \$3,814,754 Net Financial Assets (Net Debt) **Non-Financial Assets Tangible Capital Assets** \$33,627,176 \$33,474,502 \$32,766,667 Inventory for Consumption 12,796 12,796 12,796 Prepaid Expenses 141,012 148,602 129,279 **Total Non-Financial Assets** \$33,780,984 \$33,635,900 \$32,908,742 **Accumulated Surplus** \$36,824,668 \$37,349,612 \$36,723,496

The Municipal Profiles are a compilation of statistical, financial, and other information about municipalities in the Province of Alberta. The information is based on reports submitted and data made available to Alberta Municipal Affairs as of today. The Ministry is not responsible for the accuracy of the information. Users are encouraged to verify the accuracy of the information contained in the Municipal Profiles before relving on it

Municipal Code: 0260



Created on 5/3/2024 12:52:30PM

Town of Rainbow Lake		М	unicipal Code: 0260
Accumulated Surplus	<u>2021</u>	<u>2020</u>	<u>2019</u>
Unrestricted Surplus	167,959	752,703	943,959
Restricted Surplus	3,855,490	4,105,490	4,146,023
Equity in Tangible Capital Assets	32,801,219	32,491,419	31,633,514

	<u>2021</u>	<u>2020</u>	<u>2019</u>
Debt Limit Information			
Debt limit	5,350,838	6,213,725	5,851,094
Actual debt	825,957	983,083	1,133,153
Debt servicing limit	891,806	1,035,620	975,182
Actual servicing	201,074	201,074	294,439
Education Taxes	160,612	208,082	248,025



# Property Tax Rates Profile

Created on 5/3/2024 12:53:43PM

# Town of Rainbow Lake

Municipal Code: 0260

### Property Tax Rates (expressed in mills)

2022	<u>Residential/</u> <u>Farmland</u>	<u>Non-Residential</u>
Municipal Tax Rate	14.7000	14.7000
Education - Alberta School Foundation Fund Tax Rate	2.9785	4.2549
Allowance For Non-Collection of Requisitioned Taxes	0	0
Seniors Lodge Accommodation Tax Rate	0.3124	0.3124

2021	<u>Residential/</u> <u>Farmland</u>	Non-Residential
Municipal Tax Rate	14.7000	14.7000
Education - Alberta School Foundation Fund Tax Rate	3.8316	6.1105
Allowance For Non-Collection of Requisitioned Taxes	0	0
Seniors Lodge Accommodation Tax Rate	0.6400	0.6400

2020	<u>Residential/</u> <u>Farmland</u>	Non-Residential
Municipal Tax Rate	14.7000	14.7000
Education - Alberta School Foundation Fund Tax Rate	3.6291	4.4113
Allowance For Non-Collection of Requisitioned Taxes	0	0
Seniors Lodge Accommodation Tax Rate	0.3003	0.3003

### **Assessment Profile**

lberta

Government

Created on 5/3/2024 12:55:12PM

Town of Rainbow Lake		Ν	/unicipal Code: 0260
	<u>2024</u>	<u>2023</u>	<u>2022</u>
Equalized Assessment			
Residential	\$16,008,470	\$18,121,174	\$20,312,868
Farmland	0	0	0
Non-residential	11,009,103	11,754,837	12,339,645
Non-residential linear	2,117,040	1,986,460	1,959,230
Non-residential railway	0	0	0
Non-res. co-generating M&E	0	0	0
Machinery and equipment	0	0	0
Total	\$29,134,613	\$31,862,471	\$34,611,743
Equalized municipal tax rates*	0	0	0.0133
* The formula is to divide prior year's Municipal I	Property Taxes by current y	ear's Total Equalized Asse	essment
Assessment Statistics			
Total assessment services cost	\$0	\$0	\$0
Number of Asst. Complaints Heard by Assessment Review Board	0	0	0

Governm	nent	Created on	5/3/2024 12:47:30PM		
Town of	Raymc	ond			Municipal Code: 02
Location De	scription	View Location	<u>Map</u> (url to the pdf locat	ion map)	
Twp I	Rge	Mer		Longitude	Latitude
6	20	W4		112°39'	49°27'
Incorporatio	n History	nty of Warner No. 5	to search results page of	Annexation PDF's)	
Incorporatio	on History	-	to search results page of		luly 01_1003
Incorporatio <u>Municipal Bo</u> <u>Status</u> :	on History oundary Do Town	ocument Search (url		Effective Date:	•
Incorporatio <u>Municipal Bo</u> <u>Status</u> : <u>Authority</u> :	on History Dundary Do Town Procla	Document Search (url Amation Order in Cou			•
Incorporatio <u>Municipal Bo</u> <u>Status</u> : <u>Authority</u> : <u>Gazette</u> :	on History Dundary Do Town Procla Jul 15	ocument Search (url	ncil 234/03	Effective Date:	•
Incorporatio <u>Municipal Bo</u> <u>Status</u> :	on History Dundary Do Town Procla Jul 15	net the Town of Rag	ncil 234/03	Effective Date:	July 01, 1903 June 20, 1903 May 30, 1902
Incorporatio <u>Municipal Bo</u> <u>Status</u> : <u>Authority</u> : <u>Gazette</u> : <u>Comments</u> :	on History Dundary Do Town Procla Jul 15 Erecte Village	net the Town of Rag	ncil 234/03	Effective Date: Authority Date:	June 20, 1903

The Municipal Profiles are a compilation of statistical, financial, and other information about municipalities in the Province of Alberta. The information is based on reports submitted and data made available to Alberta Municipal Affairs as of today. The Ministry is not responsible for the accuracy of the information. Users are encouraged to verify the accuracy of the information contained in the Municipal Profiles before relving on it



# **Contacts Profile**

Created on 5/3/2024 12:49:27PM

# Town of Raymond

#### Web Site: www.raymond.ca Email: contact@raymond.ca

Hours of Operation: 8:30am-12:00pm, 1:00pm-4:30pm Mon-Fri

#### Mayor

Jim Depew Email: depew@raymond.ca

#### Councillors

**Bryce Coppieters** Kathleen Kindt

Matthew Evans Neil Sieben

Kelly Jensen Allen Tollestrup

#### **Chief Administrative Officer**

Kurtis Pratt Email: kurtispratt@raymond.ca

#### **MLA & Constituency**

Honourable Grant Hunter, Taber-Warner

The Municipal Profiles are a compilation of statistical, financial, and other information about municipalities in the Province of Alberta . The information is based on reports submitted and data made available to Alberta Municipal Affairs as of today. The Ministry is not responsible for the accuracy of the information. Users are encouraged to verify the accuracy of the information contained in the Municipal Profiles before relvina on it 1

Municipal Code: 0261

PO Box 629 Raymond, AB T0K 2S0 Phone: 403-752-3322 Fax: 403-752-4379



### Statistics Profile Created on 5/3/2024 12:51:06PM

Town of Raymond

Municipal Code:0261

#### Membership in regional services commissions

Chief Mountain Regional Solid Waste Services Commission

Oldman River Regional Services Commission

#### Ridge Regional Public Safety Services Commission

Ridge Water Services Commission

	<u>2021</u>	<u>2020</u>	<u>2019</u>	<u>2018</u>	<u>2017</u>
Population			4,241	4,252	4,037
Total Full-Time Municipal Positions	25	27	28	32	32
Total Area of Municipality (Hectares)	751.0	751.0	751.0	653.7	653.7
Number of Hamlets (Specialized Municipalities & Municipal Districts Only)					
Length of all Open Roads Maintained (Kilometers)	54.70	54.70	54.70	54.70	54.70
Water Mains Length (Kilometers)	142.50	142.50	142.50	142.50	142.50
Wastewater Mains Length (Kilometers)	35.50	35.50	35.50	35.50	35.50
Storm Drainage Mains Length (Kilometers)	13.60	13.60	13.60	13.60	13.60
Number of Residences (Summer Villages Only)					
Number of Dwelling Units	1,440	1,425	1,410	1,409	1,409



Created on 5/3/2024 12:52:30PM

# Town of Raymond

A	<u>2021</u>	<u>2020</u>	<u>2019</u>
Assets	<b>*</b> 4 004 <b>7</b> 00	<b>#4 000 050</b>	<b>4047</b> 705
Cash and Temporary Investments	\$1,664,703	\$1,262,852	\$347,795
Taxes & Grants in Place of Taxes Receivable	070 400	005 005	077.007
Current	279,108	235,965	277,907
Arrears	90,587	159,148	143,005
Allowance	0	0	0
Receivable From Other Governments	0	148,896	683,252
Loans Receivable	0	0	0
Trade and Other Receivables	839,837	324,760	998,913
Debt Charges Recoverable	0	0	0
Inventories Held for Resale			(00.000
Land	106,385	106,385	109,226
Other	0	0	0
Long Term Investments	0	0	0
Other Current Assets	522,585	0	0
Other Long Term Assets	0	0	0
Total Financial Assets	\$3,503,205	\$2,238,006	\$2,560,098
Temporary Loans Payable	\$0	\$0	\$0
Payable to Other Governments	0	0	0
Accounts Payable & Accrued Liabilities	843,615	672,596	1,033,103
Deposit Liabilities	0	0	0
Deferred Revenue	2,108,274	642,676	0
Long Term Debt	8,396,861	9,013,565	10,040,810
Other Current Liabilities	0	0	0
Other Long Term Liabilities	0	0	0
Total Liabilities	\$11,348,750	\$10,328,837	\$11,073,913
Net Financial Assets (Net Debt)	\$(7,845,545)	\$(8,090,831)	\$(8,513,815)
Non-Financial Assets			
Tangible Capital Assets	\$33,445,383	\$33,480,206	\$33,135,720
Inventory for Consumption	90,112	38,182	28,380
Prepaid Expenses	0	0	0
Total Non-Financial Assets	\$33,535,495	\$33,518,388	\$33,164,100
Accumulated Surplus	\$25,689,950	\$25,427,557	\$24,650,285

The Municipal Profiles are a compilation of statistical, financial, and other information about municipalities in the Province of Alberta. The information is based on reports submitted and data made available to Alberta Municipal Affairs as of today. The Ministry is not responsible for the accuracy of the information. Users are encouraged to verify the accuracy of the information contained in the Municipal Profiles before reliving on it

Municipal Code: 0261



Created on 5/3/2024 12:52:30PM

Town of Raymond		Municipal Code: 0261		
	<u>2021</u>	<u>2020</u>	<u>2019</u>	
Accumulated Surplus				
Unrestricted Surplus	256,506	506,572	1,103,577	
Restricted Surplus	384,916	454,344	451,798	
Equity in Tangible Capital Assets	25,048,528	24,466,641	23,094,910	

	<u>2021</u>	<u>2020</u>	<u>2019</u>
Debt Limit Information			
Debt limit	12,538,170	11,887,140	11,603,745
Actual debt	8,396,861	9,013,565	10,040,810
Debt servicing limit	2,089,695	1,981,190	1,933,958
Actual servicing	914,177	906,535	1,210,321
Education Taxes	920,024	891,529	830,967



# Property Tax Rates Profile

Created on 5/3/2024 12:53:43PM

# Town of Raymond

Municipal Code: 0261

### Property Tax Rates (expressed in mills)

2022	<u>Residential/</u> <u>Farmland</u>	<u>Non-Residential</u>
Municipal Tax Rate	8.4170	13.1713
Education - Alberta School Foundation Fund Tax Rate	2.4808	3.6574
Allowance For Non-Collection of Requisitioned Taxes	0	0
Seniors Lodge Accommodation Tax Rate	0.2921	0.2921

2021	<u>Residential/</u> <u>Farmland</u>	<u>Non-Residential</u>
Municipal Tax Rate	8.2117	12.8500
Education - Alberta School Foundation Fund Tax Rate	2.5652	3.5007
Allowance For Non-Collection of Requisitioned Taxes	0	0
Seniors Lodge Accommodation Tax Rate	0.3539	0.3539

2020	<u>Residential/</u> <u>Farmland</u>	Non-Residential
Municipal Tax Rate	8.2072	12.5000
Education - Alberta School Foundation Fund Tax Rate	2.4311	3.7964
Allowance For Non-Collection of Requisitioned Taxes	0	0
Seniors Lodge Accommodation Tax Rate	0.3517	0.3517

# Assessment Profile

Alberta

Government

Created on 5/3/2024 12:55:12PM

Town of Raymond			Municipal Code: 0261
	<u>2024</u>	<u>2023</u>	<u>2022</u>
Equalized Assessment			
Residential	\$387,727,779	\$351,532,953	\$323,919,940
Farmland	122,110	125,430	125,430
Non-residential	23,812,617	21,736,756	19,968,729
Non-residential linear	4,909,420	3,868,410	3,763,750
Non-residential railway	0	0	0
Non-res. co-generating M&E	0	0	0
Machinery and equipment	70,660	365,050	367,170
Total =	\$416,642,586	\$377,628,599	\$348,145,019
Equalized municipal tax rates*	0	0	0.0090
* The formula is to divide prior year's Municipal	Property Taxes by current	year's Total Equalized Ass	essment
Assessment Statistics			
Total assessment services cost	\$0	\$0	\$0
Number of Asst. Complaints Heard by Assessment Review Board	0	0	0

Gove	erta ernment		ation and History Profile ted on 5/3/2024 12:47:30PM	
Town	of Redc	iff		Municipal Code: 02
Location	Descriptio	n <u>View</u>	<u>v Location Map</u> (url to the pdf location map)	
Twp	Rge	Mer	Longitude	Latitude
13	6	W4	110°47'	50°5'
ncorpor	ation Histor	-		
Incorpor Municipa	ation Histor	<b>Y</b> Document Sea	arch (url to search results page of Annexation PDF's)	August 05, 1015
Incorpor <u>Municipa</u> <u>Status</u> :	ation Histor al Boundary Tow	<b>y</b> Document Sea	arch (url to search results page of Annexation PDF's) <u>Effective Date</u> :	August 05, 1912
Incorpor <u>Municipa</u> <u>Status</u> : Authorit	ation Histor al Boundary Tow <b>Y</b> : Orde	ry Document Sea n er in Council 7	arch (url to search results page of Annexation PDF's) <u>Effective Date</u> : /81/12 <u>Authority Date</u> :	August 05, 1912 August 19, 1912
Incorpor <u>Municipa</u> <u>Status</u> : <u>Authorit</u> <u>Gazette</u> :	ation Histor al Boundary Tow Y: Orde Aug	<b>y</b> Document Sea n er in Council 7 31, 1912, p. 5	arch (url to search results page of Annexation PDF's) <u>Effective Date</u> : /81/12 <u>Authority Date</u> :	•
Incorpor <u>Municipa</u> <u>Status</u> : <u>Authorit</u> <u>Gazette</u> :	ation Histor al Boundary Tow Y: Orde Aug	<b>y</b> Document Sea n er in Council 7 31, 1912, p. 5	arch (url to search results page of Annexation PDF's) <u>Effective Date</u> : 281/12 <u>Authority Date</u> : 515	•
Incorpor <u>Municipa</u> <u>Status</u> : <u>Authorit</u> <u>Gazette</u> : <u>Commer</u>	ation Histor al Boundary Tow Y: Orde Aug	<b>y</b> Document Sea n er in Council 7 31, 1912, p. 5 cted as the Tov	arch (url to search results page of Annexation PDF's) <u>Effective Date</u> : 281/12 <u>Authority Date</u> : 515	August 19, 1912 October 29, 1910
Incorpor	tation Histor al Boundary Tow χ: Orde Aug nts: Erec Villa	<b>y</b> Document Sea n er in Council 7 31, 1912, p. 5 cted as the Tov	arch (url to search results page of Annexation PDF's) Effective Date: 81/12 Authority Date: 515 wn of Redcliff. Effective Date:	August 19, 1912
Incorpor Municipa Status: Authorit Gazette: Commer Status:	tation Histor Al Boundary Tow Y: Ordu Aug hts: Erec Villa Y: Ordu Nov	y Document Sea n er in Council 7 31, 1912, p. 5 cted as the Tov ge er in Council 6 15, 1910, p. 5	arch (url to search results page of Annexation PDF's) Effective Date: Authority Date: Mun of Redcliff. Effective Date: Authority Date: Mun of Redcliff.	August 19, 1912 October 29, 1910

The Municipal Profiles are a compilation of statistical, financial, and other information about municipalities in the Province of Alberta. The information is based on reports submitted and data made available to Alberta Municipal Affairs as of today. The Ministry is not responsible for the accuracy of the information. Users are encouraged to verify the accuracy of the information contained in the Municipal Profiles before relving on it



## **Contacts Profile**

Created on 5/3/2024 12:49:28PM

# Town of Redcliff

Web Site: www.redcliff.ca

Email: redcliff@redcliff.ca

Hours of Operation:

Municipal Code: 0264

PO Box 40 Redcliff, AB T0J 2P0 Phone: 403-548-3618 Fax: 403-548-6623

Mayor Dwight Kilpatrick Email: mayor@redcliff.ca

8:00am-4:30pm Mon-Fri

#### Councillors

James Allen Larry Leipert Catherine Anne Crozier Matthew David St.Pierre Christopher Czember James Steinke

#### **Municipal Manager**

Shanon Simon

Email: shanons@redcliff.ca

#### MLA & Constituency

Premier Danielle Smith, Brooks-Medicine Hat



## Statistics Profile Created on 5/3/2024 12:51:06PM

## Town of Redcliff

Municipal Code:0264

### Membership in regional services commissions

(None)

	<u>2021</u>	<u>2020</u>	<u>2019</u>	<u>2018</u>	<u>2017</u>
Population			5,600	5,600	5,600
Total Full-Time Municipal Positions	47	43	44	42	42
Total Area of Municipality (Hectares)	1,668.0	1,668.0	1,668.0	1,666.7	1,666.7
Number of Hamlets (Specialized Municipalities & Municipal Districts Only)					
Length of all Open Roads Maintained (Kilometers)	63.55	63.55	63.55	65.07	90.05
Water Mains Length (Kilometers)	66.33	66.33	65.96	67.27	87.26
Wastewater Mains Length (Kilometers)	50.94	50.94	50.82	51.11	74.87
Storm Drainage Mains Length (Kilometers)	25.35	25.35	25.35	25.18	30.01
Number of Residences (Summer Villages Only)					
Number of Dwelling Units	2,099	2,097	2,093	2,095	2,082

berta Government

Municipal Code: 0264

Created on 5/3/2024 12:52:31PM

## Town of Redcliff

• •	<u>2021</u>	<u>2020</u>	<u>2019</u>
Assets	<b>\$00.044.400</b>	A07 400 007	<b>*</b> 000 <b>7</b> 40
Cash and Temporary Investments	\$28,844,430	\$27,429,697	\$363,719
Taxes & Grants in Place of Taxes Receivable	0.40,400	005 500	100 107
Current	248,199	225,586	420,467
Arrears	166,183	223,315	124,738
Allowance	0	0	0
Receivable From Other Governments	3,357,127	0	0
Loans Receivable	893,305	1,143,643	1,255,714
Trade and Other Receivables	0	6,185,595	6,431,510
Debt Charges Recoverable	0	0	0
Inventories Held for Resale			
Land	861,533	873,550	923,473
Other	23,396	23,396	23,396
Long Term Investments	0	0	22,421,236
Other Current Assets	0	0	0
Other Long Term Assets	0	0	0
Total Financial Assets	\$34,394,173	\$36,104,782	\$31,964,253
	\$0	\$0	\$0
Temporary Loans Payable			
Payable to Other Governments	0	0	0
Accounts Payable & Accrued Liabilities	1,195,022	1,617,750	1,076,110
Deposit Liabilities	0	0	0
Deferred Revenue	2,650,881	5,137,136	3,363,180
Long Term Debt	5,008,346	5,442,642	5,870,082
Other Current Liabilities	172,778	0	0
Other Long Term Liabilities	0	0	0
Total Liabilities	\$9,027,027	\$12,197,528	\$10,309,372
Net Financial Assets (Net Debt)	\$25,367,146	\$23,907,254	\$21,654,881
Non-Financial Assets			
Tangible Capital Assets	\$82,753,310	\$82,423,464	\$82,472,250
Inventory for Consumption	56,603	68,889	62,661
Prepaid Expenses	377,702	265,606	323,786
Total Non-Financial Assets	\$83,187,615	\$82,757,959	\$82,858,697
Accumulated Surplus	\$108,554,761	\$106,665,213	<u>\$104,513,578</u>



Created on 5/3/2024 12:52:31PM

Town of Redcliff		Μι	inicipal Code: 0264
	<u>2021</u>	<u>2020</u>	<u>2019</u>
Accumulated Surplus			
Unrestricted Surplus	11,781,464	10,667,107	10,066,142
Restricted Surplus	19,028,333	19,017,284	17,845,268
Equity in Tangible Capital Assets	77,744,964	76,980,822	76,602,168

	<u>2021</u>	<u>2020</u>	<u>2019</u>
Debt Limit Information			
Debt limit	19,070,600	18,982,518	19,141,494
Actual debt	5,008,346	5,442,642	5,870,082
Debt servicing limit	3,178,433	3,163,753	3,190,249
Actual servicing	551,422	616,193	627,357
Education Taxes	2,173,675	2,082,486	2,073,438



# Property Tax Rates Profile

Created on 5/3/2024 12:53:43PM

# Town of Redcliff

Municipal Code: 0264

### Property Tax Rates (expressed in mills)

2022	<u>Residential/</u> <u>Farmland</u>	<u>Non-Residential</u>
Municipal Tax Rate	5.5123	14.5027
Education - Alberta School Foundation Fund Tax Rate	2.6776	3.9416
Allowance For Non-Collection of Requisitioned Taxes	0	0
Seniors Lodge Accommodation Tax Rate	0.1027	0.1027

2021	<u>Residential/</u> Farmland	<u>Non-Residential</u>
Municipal Tax Rate	5.2549	13.8958
Education - Alberta School Foundation Fund Tax Rate	2.6220	4.1267
Allowance For Non-Collection of Requisitioned Taxes	0	0
Seniors Lodge Accommodation Tax Rate	0.1047	0.1047

2020	<u>Residential/</u> <u>Farmland</u>	<u>Non-Residential</u>
Municipal Tax Rate	5.2150	13.0211
Education - Alberta School Foundation Fund Tax Rate	2.3714	3.6711
Allowance For Non-Collection of Requisitioned Taxes	0	0
Seniors Lodge Accommodation Tax Rate	0.1013	0.1013

1berta Government

### Assessment Profile

Created on 5/3/2024 12:55:13PM

Town of Redcliff			Municipal Code: 0264
	<u>2024</u>	<u>2023</u>	<u>2022</u>
Equalized Assessment			
Residential	\$601,302,124	\$550,407,371	\$544,576,004
Farmland	5,735,810	5,441,440	5,497,550
Non-residential	197,653,458	175,909,703	176,316,692
Non-residential linear	11,764,330	11,313,250	10,969,810
Non-residential railway	0	0	0
Non-res. co-generating M&E	0	0	0
Machinery and equipment	8,874,490	8,486,200	8,582,480
Total =	\$825,330,212	\$751,557,964	\$745,942,536
Equalized municipal tax rates*	0	0	0.0075
* The formula is to divide prior year's Municipal	Property Taxes by current	year's Total Equalized As	sessment
Assessment Statistics			
Total assessment services cost	\$0	\$0	\$0
Number of Asst. Complaints Heard by Assessment Review Board	0	0	0

Govern	nment		ocation and History Profile reated on 5/3/2024 12:47:30PM	
Town o	f Redw	/ater		Municipal Code: 02
_ocation D	escriptio	n <u>V</u> i	liew Location Map (url to the pdf location map)	
Twp	Rge	Mer	Longitude	Latitude
57	21	W4	113°6'	53°57'
ncorporat	ion Histo	-	·	
Incorporat	ion Histo	ry	unty <u>Search</u> (url to search results page of Annexation PDF's)	
Incorporat	ion Histo	ry Document (	<u>Search</u> (url to search results page of Annexation PDF's) <u>Effective Date</u> :	,
Incorporat <u>Municipal I</u> <u>Status</u> : <u>Authority</u> :	<b>ion Histo</b> Boundary Tow Pro	ry Document ( m clamation O	<u>Search</u> ( <i>url to search results page of Annexation PDF's</i> ) <u>Effective Date</u> : Drder in Council 1483/50 <u>Authority Date</u> :	December 31, 1950 November 25, 1950
Incorporat <u>Municipal I</u> <u>Status</u> : <u>Authority</u> : <u>Gazette</u> :	ion Histo Boundary Tow Pro Dec	ry Document S n clamation O ; 15, 1950, p	Search (url to search results page of Annexation PDF's)         Effective Date:         Order in Council 1483/50         p. 1692	,
Incorporat <u>Municipal I</u> <u>Status</u> : <u>Authority</u> : <u>Gazette</u> :	ion Histo Boundary Tow Pro Dec	ry Document S n clamation O ; 15, 1950, p	<u>Search</u> ( <i>url to search results page of Annexation PDF's</i> ) <u>Effective Date</u> : Drder in Council 1483/50 <u>Authority Date</u> :	,
Incorporat <u>Municipal I</u> <u>Status</u> :	ion Histo Boundary Tow Pro Dec	ry Document S n clamation O : 15, 1950, p med as the	Search (url to search results page of Annexation PDF's)         Effective Date:         Order in Council 1483/50         p. 1692	November 25, 1950
Incorporat <u>Municipal I</u> <u>Status</u> : <u>Authority</u> : <u>Gazette</u> : <u>Comments</u>	ion Histo Boundary Tow Pro Dec <u>s</u> : Forn Villa	ry Document S n clamation O : 15, 1950, p med as the	Search (url to search results page of Annexation PDF's)           Search (url to search results page of Annexation PDF's)           Effective Date:           Order in Council 1483/50           Authority Date:           p. 1692           Town of Redwater.	,
Incorporat <u>Municipal I</u> <u>Status</u> : <u>Authority</u> : <u>Gazette</u> : <u>Comments</u> <u>Status</u> :	ion Histo Boundary Tow Pro Dec <u>s</u> : Fori Villa Min	ry Document S n clamation O : 15, 1950, p med as the age	Search (url to search results page of Annexation PDF's)         Effective Date:         Order in Council 1483/50         p. 1692         Town of Redwater.         er         Effective Date:         Authority Date:	November 25, 1950 December 31, 1949

The Municipal Profiles are a compilation of statistical, financial, and other information about municipalities in the Province of Alberta. The information is based on reports submitted and data made available to Alberta Municipal Affairs as of today. The Ministry is not responsible for the accuracy of the information. Users are encouraged to verify the accuracy of the information contained in the Municipal Profiles before relving on it



## **Contacts Profile**

Created on 5/3/2024 12:49:28PM

## Town of Redwater

# Web Site: www.redwater.ca

Email: redwater@redwater.ca

#### Hours of Operation:

8:30am-4:30pm Mon-Thur; 8:30am-4:00pm Fri

#### Mayor

David McRae Email: dmcrae@redwater.ca

#### Councillors

Constance Butcher Robert Olsen Tina Cosby Dwayne Spicer Joseph Melnick Joanne Williams

#### **Chief Administrative Officer**

Ken Van Buul Email: kvanbuul@redwater.ca

#### MLA & Constituency

Honourable Dale Nally, Morinville-St. Albert

The Municipal Profiles are a compilation of statistical, financial, and other information about municipalities in the Province of Alberta. The information is based on reports submitted and data made available to Alberta Municipal Affairs as of today. The Ministry is not responsible for the accuracy of the information. Users are encouraged to verify the accuracy of the information contained in the Municipal Profiles before relying on it

Municipal Code: 0265

PO Box 397 Redwater, AB T0A 2W0 Phone: 780-942-3519 Fax: 780-942-4321



## Statistics Profile Created on 5/3/2024 12:51:06PM

Town of Redwater

Municipal Code:0265

### Membership in regional services commissions

Capital Region Assessment Services Commission

Capital Region Northeast Water Services Commission

Roseridge Waste Management Services Commission

	<u>2021</u>	<u>2020</u>	<u>2019</u>	<u>2018</u>	<u>2017</u>
Population			2,053	2,053	2,053
Total Full-Time Municipal Positions	24	23	24	24	24
Total Area of Municipality (Hectares)	2,053.0	2,053.0	2,053.0	2,027.0	2,027.0
Number of Hamlets (Specialized Municipalities & Municipal Districts Only)					
Length of all Open Roads Maintained (Kilometers)	61.00	61.00	61.00	61.00	61.00
Water Mains Length (Kilometers)	35.00	35.00	35.00	35.00	35.00
Wastewater Mains Length (Kilometers)	25.00	25.00	25.00	25.00	25.00
Storm Drainage Mains Length (Kilometers)	1.40	1.00	1.00	1.00	1.00
Number of Residences (Summer Villages Only)					
Number of Dwelling Units	926	926	925	922	918



Created on 5/3/2024 12:52:31PM

## Town of Redwater

Municipal Code: 0265

Assets	<u>2021</u>	<u>2020</u>	<u>2019</u>
Cash and Temporary Investments	\$3,661,634	\$4,990,427	\$3,065,022
Taxes & Grants in Place of Taxes Receivable	ψ0,001,00 <del>4</del>	φ <del>+</del> ,990, <del>4</del> 27	ψ <b>3</b> ,00 <b>3</b> ,022
Current	541,025	647,091	617,222
Arrears	444,716	391,574	247,040
Allowance	(43,738)	(82,343)	(58,043)
Receivable From Other Governments	543,347	326,655	133,288
Loans Receivable	0	0_0,000	0
Trade and Other Receivables	697,526	424,637	380,675
Debt Charges Recoverable	0	0	0
Inventories Held for Resale	-	-	-
Land	0	0	0
Other	0	0	0
Long Term Investments	39,608	39,608	39,628
Other Current Assets	0	0	0
Other Long Term Assets	4,725	4,725	4,725
Total Financial Assets	\$5,888,843	\$6,742,374	\$4,429,557
Liabilities			
Temporary Loans Payable	\$0	\$0	\$0
Payable to Other Governments	192,130	216,580	58,131
Accounts Payable & Accrued Liabilities	659,759	330,909	353,523
Deposit Liabilities	114,695	163,431	491,466
Deferred Revenue	43,086	102,386	142,806
Long Term Debt	4,316,823	4,671,662	2,334,666
Other Current Liabilities	0	0	0
Other Long Term Liabilities	4,725	4,725	4,725
Total Liabilities	\$5,331,218	\$5,489,693	\$3,385,317
Net Financial Assets (Net Debt)	\$557,625	\$1,252,681	\$1,044,240
Non-Financial Assets			
Tangible Capital Assets	\$29,345,257	\$22,925,133	\$22,744,959
Inventory for Consumption	84,960	84,226	99,010
Prepaid Expenses	31,951	26,973	25,822
Total Non-Financial Assets	\$29,462,168	\$23,036,332	\$22,869,791
Accumulated Surplus	\$30,019,793	\$24,289,013	\$23,914,031



Created on 5/3/2024 12:52:31PM

Town of Redwater		М	unicipal Code: 0265
	<u>2021</u>	<u>2020</u>	<u>2019</u>
Accumulated Surplus			
Unrestricted Surplus	1,865,019	4,076,794	1,201,959
Restricted Surplus	3,126,340	1,958,748	2,301,779
Equity in Tangible Capital Assets	25,028,434	18,253,471	20,410,293

	<u>2021</u>	<u>2020</u>	<u>2019</u>
Debt Limit Information			
Debt limit	11,004,276	10,092,810	10,831,755
Actual debt	4,316,823	4,671,662	2,334,666
Debt servicing limit	1,834,046	1,682,135	1,805,293
Actual servicing	494,430	494,430	360,808
Education Taxes	903,715	905,488	893,669



# Property Tax Rates Profile

Created on 5/3/2024 12:53:43PM

# Town of Redwater

Municipal Code: 0265

### Property Tax Rates (expressed in mills)

2022	<u>Residential/</u> <u>Farmland</u>	<u>Non-Residential</u>
Municipal Tax Rate	9.9361	10.6765
Education - Alberta School Foundation Fund Tax Rate	2.6952	4.0455
Allowance For Non-Collection of Requisitioned Taxes	0	0
Seniors Lodge Accommodation Tax Rate	0.0893	0.0893

2021	<u>Residential/</u> <u>Farmland</u>	<u>Non-Residential</u>
Municipal Tax Rate	9.7278	10.2143
Education - Alberta School Foundation Fund Tax Rate	2.7998	4.1569
Allowance For Non-Collection of Requisitioned Taxes	0	0
Seniors Lodge Accommodation Tax Rate	0.1071	0.1071

2020	<u>Residential/</u> <u>Farmland</u>	Non-Residential
Municipal Tax Rate	9.1848	9.6041
Education - Alberta School Foundation Fund Tax Rate	2.4988	3.6882
Allowance For Non-Collection of Requisitioned Taxes	0	0
Seniors Lodge Accommodation Tax Rate	0.0986	0.0986

1berta Government

## Assessment Profile

Created on 5/3/2024 12:55:13PM

Town of Redwater			Municipal Code: 0265
	<u>2024</u>	<u>2023</u>	<u>2022</u>
Equalized Assessment			
Residential	\$207,783,626	\$195,994,785	\$195,412,992
Farmland	1,113,560	1,123,760	572,460
Non-residential	77,424,469	78,793,325	81,263,194
Non-residential linear	12,644,070	11,583,530	10,993,330
Non-residential railway	0	0	0
Non-res. co-generating M&E	0	0	0
Machinery and equipment	19,552,910	18,630,200	18,385,270
Total =	\$318,518,635	\$306,125,600	\$306,627,246
Equalized municipal tax rates*	0	0	0.0099
* The formula is to divide prior year's Municipal	Property Taxes by current	vear's Total Equalized Ass	sessment
Assessment Statistics			
Total assessment services cost	\$0	\$0	\$0
Number of Asst. Complaints Heard by Assessment Review Board	0	0	0

Gover	enter Inment		Location and History Profil Created on 5/3/2024 12:47:30PM	e	
Town o	of Rimbe	әу			Municipal Code: 0:
Location I	Description	ı	View Location Map (url to the pdf loca	ation map)	
Twp	Rge	Mer		Longitude	Latitude
42	2	W5		114°14'	52°38'
Incorpora	tion Histor	у			
Incorpora	tion Histor	у	unty <u>ht Search</u> (url to search results page of	f Annexation PDF's)	
Incorpora <u>Municipal</u> <u>Status</u> :	tion Histor Boundary	<b>y</b> Documer	n <u>t Search</u> (url to search results page of	Effective Date:	December 13, 1948
Incorpora <u>Municipal</u> <u>Status</u> : <u>Authority</u>	tion Histor Boundary I Tow : Proc	<b>y</b> Documer n	n <u>t Search</u> ( <i>url to search results page of</i> Order in Council 1450/48		December 13, 1948 December 13, 1948
Incorpora <u>Municipal</u> <u>Status</u> : <u>Authority</u> <u>Gazette</u> :	tion Histor Boundary I Town : Proc Dec	<b>y</b> Documer n lamation 31, 1948	n <u>t Search</u> ( <i>url to search results page of</i> Order in Council 1450/48 8, p. 1265	Effective Date:	
Incorpora <u>Municipal</u> <u>Status</u> : <u>Authority</u> <u>Gazette</u> :	tion Histor Boundary I Town : Proc Dec	<b>y</b> Documer n lamation 31, 1948	n <u>t Search</u> ( <i>url to search results page of</i> Order in Council 1450/48	Effective Date:	
Incorpora	tion Histor Boundary I Town : Proc Dec	<b>y</b> Documer I Iamation 31, 1948 ned as th	n <u>t Search</u> ( <i>url to search results page of</i> Order in Council 1450/48 8, p. 1265	Effective Date:	
Incorpora <u>Municipal</u> <u>Status</u> : <u>Authority</u> <u>Gazette</u> : <u>Comment</u>	tion Histor Boundary I Tow : Proc Dec <u>:s</u> : Forr Villa	<b>y</b> Documer I Iamation 31, 1948 ned as th	n <u>t Search</u> (url to search results page of Order in Council 1450/48 3, p. 1265 ne Town of Rimbey.	Effective Date: Authority Date:	December 13, 1948
Incorpora <u>Municipal</u> <u>Status</u> : <u>Authority</u> <u>Gazette</u> : <u>Comment</u> <u>Status</u> :	tion Histor Boundary Tow : Proc Dec ts: Forr Villa : Mini Jun	y Documer Iamation 31, 1948 ned as th ge sterial Or 30, 1919	nt <u>Search</u> (url to search results page of Order in Council 1450/48 3, p. 1265 ne Town of Rimbey.	Effective Date: Authority Date: Effective Date:	December 13, 1948 June 13, 1919

The Municipal Profiles are a compilation of statistical, financial, and other information about municipalities in the Province of Alberta. The information is based on reports submitted and data made available to Alberta Municipal Affairs as of today. The Ministry is not responsible for the accuracy of the information. Users are encouraged to verify the accuracy of the information contained in the Municipal Profiles before relving on it



## **Contacts Profile**

Created on 5/3/2024 12:49:28PM

# Town of Rimbey

#### Web Site: <u>www.rimbey.com</u> Email: generalinfo@rimbey.com

## Hours of Operation:

8:30am-4:30 pm Mon-Fri

#### Mayor

Rick Pankiw Email: rick.pankiw@rimbey.com

#### Councillors

Wayne Clark Gayle Rondeel

Jamie Coston

Lana Curle

#### **Chief Administrative Officer**

Craig Douglas Email: craig@rimbey.com

#### MLA & Constituency

Honourable Jason Nixon, Rimbey-Rocky Mountain House-Sundre

The Municipal Profiles are a compilation of statistical, financial, and other information about municipalities in the Province of Alberta. The information is based on reports submitted and data made available to Alberta Municipal Affairs as of today. The Ministry is not responsible for the accuracy of the information. Users are encouraged to verify the accuracy of the information contained in the Municipal Profiles before relying on it

Municipal Code: 0266

PO Box 350 Rimbey, AB T0C 2J0 Phone: 403-843-2113 Fax: 403-843-6599



Statistics Profile Created on 5/3/2024 12:51:06PM

## Town of Rimbey

Municipal Code:0266

### Membership in regional services commissions

(None)

	<u>2021</u>	<u>2020</u>	<u>2019</u>	<u>2018</u>	<u>2017</u>
Population			2,567	2,567	2,567
Total Full-Time Municipal Positions	20	20	20	18	21
Total Area of Municipality (Hectares)	1,123.0	1,123.0	1,123.0	1,102.0	1,102.0
Number of Hamlets (Specialized Municipalities & Municipal Districts Only)					
Length of all Open Roads Maintained (Kilometers)	40.00	40.00	40.00	40.00	40.00
Water Mains Length (Kilometers)	37.00	35.00	35.00	35.00	35.00
Wastewater Mains Length (Kilometers)	31.50	31.50	31.50	31.50	31.50
Storm Drainage Mains Length (Kilometers)	6.00	6.00	6.00	6.00	6.00
Number of Residences (Summer Villages Only)					
Number of Dwelling Units	1,226	1,222	1,221	1,222	1,224

lberta Government

Created on 5/3/2024 12:52:31PM

# Town of Rimbey

Assets	<u>2021</u>	<u>2020</u>	<u>2019</u>
Cash and Temporary Investments	\$5,413,482	\$5,827,604	\$4,852,306
Taxes & Grants in Place of Taxes Receivable	ψ0,+10,+0 <b>2</b>	\$0,027,004	φ <del>1</del> ,002,000
Current	71,886	84,052	88,298
Arrears	7,488	10,366	18,400
Allowance	0	0	0
Receivable From Other Governments	742,195	208,455	57,555
Loans Receivable	50,000	0	0
Trade and Other Receivables	264,359	166,734	297,716
Debt Charges Recoverable	0	0	0
Inventories Held for Resale			
Land	0	0	0
Other	0	0	0
Long Term Investments	2,527	2,488	2,377
Other Current Assets	0	0	0
Other Long Term Assets	0	0	0
Total Financial Assets	\$6,551,937	\$6,299,699	\$5,316,652
Liabilities			
Temporary Loans Payable	\$0	\$0	\$0
Payable to Other Governments	0	0	0
Accounts Payable & Accrued Liabilities	1,507,904	759,479	323,111
Deposit Liabilities	112,381	0	72,175
Deferred Revenue	1,219,402	1,568,905	1,536,679
Long Term Debt	1,843,096	1,410,221	1,719,578
Other Current Liabilities	0	0	24,310
Other Long Term Liabilities	25,100	23,688	0
Total Liabilities	\$4,707,883	\$3,762,293	\$3,675,853
Net Financial Assets (Net Debt)	\$1,844,054	\$2,537,406	\$1,640,799
Non-Financial Assets			
Tangible Capital Assets	\$32,007,876	\$29,361,518	\$29,400,034
Inventory for Consumption	0	0	0
Prepaid Expenses	109,152	101,267	106,380
Total Non-Financial Assets	\$32,333,457	\$29,705,185	\$29,774,786
Accumulated Surplus	\$34,177,511	\$32,242,591	\$31,415,585

The Municipal Profiles are a compilation of statistical, financial, and other information about municipalities in the Province of Alberta. The information is based on reports submitted and data made available to Alberta Municipal Affairs as of today. The Ministry is not responsible for the accuracy of the information. Users are encouraged to verify the accuracy of the information contained in the Municipal Profiles before reliving on it

Municipal Code: 0266



Created on 5/3/2024 12:52:31PM

Town of Rimbey		Μι	unicipal Code: 0266
	<u>2021</u>	<u>2020</u>	<u>2019</u>
Accumulated Surplus			
Unrestricted Surplus	2,246,650	2,422,924	897,314
Restricted Surplus	1,766,081	1,868,371	2,837,814
Equity in Tangible Capital Assets	30,164,780	27,951,296	27,680,457

	<u>2021</u>	<u>2020</u>	<u>2019</u>
Debt Limit Information			
Debt limit	7,993,125	8,015,321	7,718,235
Actual debt	1,843,096	1,410,221	1,719,577
Debt servicing limit	1,332,188	1,335,887	1,286,373
Actual servicing	424,260	376,965	376,964
Education Taxes	904,995	894,396	902,389



# Property Tax Rates Profile

Created on 5/3/2024 12:53:44PM

## Town of Rimbey

Municipal Code: 0266

### Property Tax Rates (expressed in mills)

2022	<u>Residential/</u> <u>Farmland</u>	<u>Non-Residential</u>
Municipal Tax Rate	7.7816	9.8768
Education - Alberta School Foundation Fund Tax Rate	2.7269	3.6458
Allowance For Non-Collection of Requisitioned Taxes	0	0
Seniors Lodge Accommodation Tax Rate	0.1031	0.1031

2021	<u>Residential/</u> <u>Farmland</u>	<u>Non-Residential</u>
Municipal Tax Rate	7.6666	9.7308
Education - Alberta School Foundation Fund Tax Rate	2.6211	3.8618
Allowance For Non-Collection of Requisitioned Taxes	0	0
Seniors Lodge Accommodation Tax Rate	0.1033	0.1033

2020	<u>Residential/</u> <u>Farmland</u>	Non-Residential
Municipal Tax Rate	7.6666	9.7308
Education - Alberta School Foundation Fund Tax Rate	2.5798	3.8331
Allowance For Non-Collection of Requisitioned Taxes	0	0
Seniors Lodge Accommodation Tax Rate	0.1014	0.1014

1berta Government

### Assessment Profile

Created on 5/3/2024 12:55:13PM

Town of Rimbey			Municipal Code: 0266
	<u>2024</u>	<u>2023</u>	<u>2022</u>
Equalized Assessment			
Residential	\$239,487,392	\$231,943,258	\$233,667,366
Farmland	347,500	347,500	347,500
Non-residential	77,264,125	78,682,478	72,966,230
Non-residential linear	5,028,440	4,488,600	4,396,870
Non-residential railway	0	0	0
Non-res. co-generating M&E	0	0	0
Machinery and equipment	1,552,360	1,296,100	1,312,030
Total =	\$323,679,817	\$316,757,936	\$312,689,996
Equalized municipal tax rates*	0	0	0.0081
• * The formula is to divide prior year's Municipal	Property Taxes by current y	year's Total Equalized Ass	essment
Assessment Statistics			
Total assessment services cost	\$0	\$0	\$0
Number of Asst. Complaints Heard by Assessment Review Board	0	0	0



# Location and History Profile

Created on 5/3/2024 12:47:31PM

Location Des	scription	View Location Map (url	to the pdf location map)	
Twp F	Rge	Mer	Longitude	Latitude
39	7	W5	114°55'	52°22'
Rural neight	oour: Clear	water County		
Incorporatio	n History			
Municipal Bo	undary Do	<u>cument Search</u> (url to search	results page of Annexation PDF's)	
Status:	Town		Effective Date:	August 31, 1939
<u>Status</u> .	100011		Litective Date.	/ lagaet e 1, 1000
<u>Authority</u> :		n Council 1063/39	<u>Authority Date</u> :	August 16, 1939
	Order i	n Council 1063/39 , 1939, p. 709		•
Authority:	Order i Aug 31		Authority Date:	•
<u>Authority</u> : <u>Gazette</u> : <u>Comments</u> :	Order i Aug 31 Erecte	, 1939, p. 709 d as the Town of Rocky Mount	Authority Date:	August 16, 1939
<u>Authority</u> : <u>Gazette</u> :	Order i Aug 31 Erecter Village	, 1939, p. 709 d as the Town of Rocky Mount	Authority Date:	•
Authority: Gazette: Comments: Status:	Order i Aug 31 Erecter Village Minister	, 1939, p. 709 d as the Town of Rocky Mount	Authority Date: tain House. <u>Effective Date</u> :	August 16, 1939 May 15, 1913



## **Contacts Profile**

Created on 5/3/2024 12:49:29PM

# Town of Rocky Mountain House

Web Site: www.rockymtnhouse.com

## Email: town@trmh.ca

Hours of Operation: 8:30am-4:30pm Mon-Fri

#### Mayor

Debbie Baich Email: dbaich@trmh.ca

#### Councillors

David Auld Ken Moesker Marley Nicole Capraro Leonard (Len) Phillips Tina Hutchinson Dale N. Shippelt

#### **Chief Administrative Officer**

Dean Krause Email: dkrause@trmh.ca

#### MLA & Constituency

Honourable Jason Nixon, Rimbey-Rocky Mountain House-Sundre

The Municipal Profiles are a compilation of statistical, financial, and other information about municipalities in the Province of Alberta. The information is based on reports submitted and data made available to Alberta Municipal Affairs as of today. The Ministry is not responsible for the accuracy of the information. Users are encouraged to verify the accuracy of the information contained in the Municipal Profiles before relying on it

Municipal Code: 0268

PO Box 1509 Rocky Mountain House, AB T4T 1B2 Phone: 403-845-2866 Fax: 403-845-3230



Statistics Profile Created on 5/3/2024 12:51:06PM

# Town of Rocky Mountain House

Municipal Code:0268

#### Membership in regional services commissions

(None)

	<u>2021</u>	<u>2020</u>	<u>2019</u>	<u>2018</u>	<u>2017</u>
Population			6,635	6,635	6,635
Total Full-Time Municipal Positions	65	62	62	62	61
Total Area of Municipality (Hectares)	1,294.0	1,294.0	1,294.0	1,294.0	1,294.0
Number of Hamlets (Specialized Municipalities & Municipal Districts Only)					
Length of all Open Roads Maintained (Kilometers)	56.95	54.54	54.54	54.54	52.08
Water Mains Length (Kilometers)	52.05	55.14	51.92	51.92	51.67
Wastewater Mains Length (Kilometers)	52.12	56.33	52.93	52.93	48.41
Storm Drainage Mains Length (Kilometers)	20.38	20.38	20.08	20.08	18.20
Number of Residences (Summer Villages Only)					
Number of Dwelling Units	3,093	3,002	2,984	2,980	3,016



Created on 5/3/2024 12:52:32PM

# Town of Rocky Mountain House

Municipal Code: 0268

Accesto	<u>2021</u>	<u>2020</u>	<u>2019</u>
Assets	¢26 106 426	¢10.264.022	¢17 641 570
Cash and Temporary Investments	\$26,106,426	\$18,364,023	\$17,641,579
Taxes & Grants in Place of Taxes Receivable	000 040	200,000	100 700
Current	296,616	290,090	128,720
Arrears	42,461	99,055	356,129
Allowance	0	0	0
Receivable From Other Governments	6,332,970	3,005,769	1,933,718
Loans Receivable	551,602	592,100	592,100
Trade and Other Receivables	1,032,842	831,500	905,911
Debt Charges Recoverable	0	0	0
Inventories Held for Resale	4 000 404	4 000 404	4 000 404
Land	1,623,434	1,623,434	1,623,434
Other	0	0	0
Long Term Investments	1,170	0	0
Other Current Assets	0	3,113	114,940
Other Long Term Assets	1,727,967	1,243,968	0
Total Financial Assets	\$37,715,488	\$26,053,052	\$23,296,531
Temporary Loans Payable	\$1,596,511	\$0	\$0
Payable to Other Governments	3,192,496	1,120,065	1,230,194
Accounts Payable & Accrued Liabilities	1,594,294	2,559,381	2,434,297
Deposit Liabilities	160,389	188,293	165,286
Deferred Revenue	8,647,877	3,923,821	4,249,943
Long Term Debt	5,388,995	6,219,163	5,147,658
Other Current Liabilities	0	0	0
Other Long Term Liabilities	0	0	0
Total Liabilities	\$20,580,562	\$14,010,723	\$13,227,378
Net Financial Assets (Net Debt)	\$17,134,926	\$12,042,329	\$10,069,153
Non-Financial Assets			
Tangible Capital Assets	\$95,210,328	\$93,707,586	\$90,229,282
Inventory for Consumption	61,428	53,203	185,536
Prepaid Expenses	73,375	72,344	305,243
Total Non-Financial Assets	\$95,345,131	\$93,833,133	\$90,720,061
Accumulated Surplus	\$112,480,057	\$105,875,462	\$100,789,214



Created on 5/3/2024 12:52:32PM

Town of Rocky Mountain House		М	unicipal Code: 0268
Accumulated Surplus	<u>2021</u>	<u>2020</u>	<u>2019</u>
Unrestricted Surplus	2,386,498	2,750,315	7,815,610
Restricted Surplus	19,796,077	15,114,998	7,326,567
Equity in Tangible Capital Assets	90,297,482	88,010,149	85,647,037

	<u>2021</u>	<u>2020</u>	<u>2019</u>
Debt Limit Information			
Debt limit	30,910,917	30,850,257	32,190,482
Actual debt	5,388,995	6,219,163	5,147,659
Debt servicing limit	5,151,820	5,141,710	5,365,080
Actual servicing	2,624,744	1,028,233	1,030,245
Education Taxes	2,699,508	2,665,245	2,734,174



# Property Tax Rates Profile

Created on 5/3/2024 12:53:44PM

# Town of Rocky Mountain House

Municipal Code: 0268

### Property Tax Rates (expressed in mills)

2022	<u>Residential/</u> <u>Farmland</u>	<u>Non-Residential</u>
Municipal Tax Rate	8.8749	13.8589
Education - Alberta School Foundation Fund Tax Rate	2.5423	3.6192
Allowance For Non-Collection of Requisitioned Taxes	0	0
Seniors Lodge Accommodation Tax Rate	0.1550	0.1550

2021	<u>Residential/</u> <u>Farmland</u>	<u>Non-Residential</u>
Municipal Tax Rate	9.7618	11.7388
Education - Alberta School Foundation Fund Tax Rate	2.8005	4.1018
Allowance For Non-Collection of Requisitioned Taxes	0	0
Seniors Lodge Accommodation Tax Rate	0.1000	0.1000

2020	<u>Residential/</u> <u>Farmland</u>	Non-Residential
Municipal Tax Rate	9.2718	11.2488
Education - Alberta School Foundation Fund Tax Rate	2.7820	3.9760
Allowance For Non-Collection of Requisitioned Taxes	0	0
Seniors Lodge Accommodation Tax Rate	0.0910	0.0910

## **Assessment Profile**

1berta

Government

Created on 5/3/2024 12:55:13PM

Town of Rocky Mountain House			Municipal Code: 0268
	<u>2024</u>	<u>2023</u>	<u>2022</u>
Equalized Assessment			
Residential	\$706,083,165	\$700,476,601	\$654,784,448
Farmland	463,280	472,090	70,410
Non-residential	270,594,402	252,125,444	224,680,592
Non-residential linear	12,414,470	11,428,080	11,177,460
Non-residential railway	0	0	0
Non-res. co-generating M&E	0	0	0
Machinery and equipment	234,530	227,030	191,500
Total	\$989,789,847	\$964,729,245	\$890,904,410
Equalized municipal tax rates*	0	0	0.0102
* The formula is to divide prior year's Municipal I		-	
Assessment Statistics			
Total assessment services cost	\$0	\$0	\$0
Number of Asst. Complaints Heard by Assessment Review Board	0	0	0

Govern	<b>Man</b> t		Location and History Profile Created on 5/3/2024 12:47:31PM		
Town o	f Sedge	ewick			Municipal Code: 02
Location D	escriptior	า	View Location Map (url to the pdf location i	map)	
<b>Twp</b> 44	<b>Rge</b> 12	<b>Mer</b> W4		Longitude 111°41'	Latitude 52°46'
Incorporati	on Histor	У			
Incorporati Municipal E	on Histor Boundary	<b>'y</b> Documen	ounty <u>t Search</u> (url to search results page of Ann		M 04 - 4000
<u>Status</u> :	on Histor Boundary Tow	<b>'y</b> Documen n	<u>t Search</u> (url to search results page of Ann	Effective Date:	May 01, 1966
Incorporati <u>Municipal E</u> <u>Status</u> : <u>Authority</u> :	on Histor Boundary I Tow Orde	<b>'y</b> Documen n er in Cour	<u>t Search</u> (url to search results page of Ann ncil 778/06		•
Incorporati <u>Municipal E</u> <u>Status</u> : <u>Authority</u> : <u>Gazette</u> :	on Histor Boundary Town Orde May	<b>y</b> Documen n er in Cour 14, 1966	<u>t Search</u> (url to search results page of Ann ncil 778/06	Effective Date:	-
Incorporati <u>Municipal E</u> <u>Status</u> :	on Histor Boundary Town Orde May	<b>y</b> Documen n er in Cour 14, 1966 ned as the	<u>t Search</u> (url to search results page of Ann ncil 778/06 5, p. 888	Effective Date:	-
Incorporati <u>Municipal E</u> <u>Status</u> : <u>Authority</u> : <u>Gazette</u> : <u>Comments</u>	on Histor Boundary Town Orde May :: Forr Villa	<b>y</b> Documen n er in Cour 14, 1966 ned as the ge	<u>t Search</u> (url to search results page of Ann ncil 778/06 5, p. 888	Effective Date: Authority Date:	May 03, 1966
Incorporati Municipal E <u>Status</u> : <u>Authority</u> : <u>Gazette</u> : <u>Comments</u> <u>Status</u> :	on Histor Boundary Tow Orde May :: Forr Villa Orde	<b>y</b> Documen n er in Cour 14, 1966 ned as the ge	<u>t Search</u> (url to search results page of Ann ncil 778/06 5, p. 888 e Town of Sedgewick. ncil 120/07	Effective Date: Authority Date: Effective Date:	May 03, 1966 March 06, 1907

The Municipal Profiles are a compilation of statistical, financial, and other information about municipalities in the Province of Alberta. The information is based on reports submitted and data made available to Alberta Municipal Affairs as of today. The Ministry is not responsible for the accuracy of the information. Users are encouraged to verify the accuracy of the information contained in the Municipal Profiles before relving on it



## **Contacts Profile**

Created on 5/3/2024 12:49:29PM

# Town of Sedgewick

Web Site: www.sedgewick.ca

## Email: cao@sedgewick.ca

Hours of Operation: 8:30am-4:30pm Mon-Thurs

#### Mayor

Stephen Levy Email: slevy@sedgewick.ca

#### Councillors

Tom Bahm Ian MacEachern **Clayton Travis Hinkey** 

Nolan Lewis

#### **Chief Administrative Officer**

Sean Mascaluk Email: cao@sedgewick.ca

#### MLA & Constituency

Jackie Lovely, Camrose

The Municipal Profiles are a compilation of statistical, financial, and other information about municipalities in the Province of Alberta. The information is based on reports submitted and data made available to Alberta Municipal Affairs as of today. The Ministry is not responsible for the accuracy of the information. Users are encouraged to verify the accuracy of the information contained in the Municipal Profiles before relying on it

Municipal Code: 0280

PO Box 129 Sedgewick, AB T0B 4C0 **Phone:** 780-384-3504 **Fax:** 780-384-3545



## Statistics Profile Created on 5/3/2024 12:51:07PM

# Town of Sedgewick

Municipal Code:0280

#### Membership in regional services commissions

(None)

	<u>2021</u>	<u>2020</u>	<u>2019</u>	<u>2018</u>	<u>2017</u>
Population			811	811	811
Total Full-Time Municipal Positions	4	4	4	4	4
Total Area of Municipality (Hectares)	268.0	268.0	268.0	278.0	278.0
Number of Hamlets (Specialized Municipalities & Municipal Districts Only)					
Length of all Open Roads Maintained (Kilometers)	14.00	14.00	13.00	13.00	13.00
Water Mains Length (Kilometers)	13.00	13.00	11.00	11.00	11.00
Wastewater Mains Length (Kilometers)	15.00	15.00	10.00	10.00	10.00
Storm Drainage Mains Length (Kilometers)	4.00	4.00	11.00	11.00	11.00
Number of Residences (Summer Villages Only)					
Number of Dwelling Units	397	397	397	397	397



Created on 5/3/2024 12:52:32PM

## Town of Sedgewick

<u>2021</u> 2020 <u>2019</u> Assets \$2,385,169 \$2,662,558 \$2,105,279 Cash and Temporary Investments Taxes & Grants in Place of Taxes Receivable Current 28,889 26,196 21,423 Arrears 35,223 44,250 84,321 (2.153)(2.153)(2, 153)Allowance 577,682 **Receivable From Other Governments** 423,631 400,213 Loans Receivable 0 0 Trade and Other Receivables 239,104 156,890 133,716 **Debt Charges Recoverable** 0 0 Inventories Held for Resale Land 438,072 432,472 394,472 Other 8,068 0 0 0 Long Term Investments 0 0 Other Current Assets Other Long Term Assets 102,739 94,508 97,970 **Total Financial Assets** \$4,090,182 \$3,281,073 \$3,515,131 Liabilities \$0 \$0 \$0 **Temporary Loans Payable** Payable to Other Governments 0 0 382,718 212,991 393,471 Accounts Payable & Accrued Liabilities **Deposit Liabilities** 0 0 721,805 **Deferred Revenue** 758,502 778,919 Long Term Debt 1,286,345 1,373,366 1,458,300 Other Current Liabilities 0 0 0 0 Other Long Term Liabilities **Total Liabilities** \$2,427,565 \$2,573,576 \$2,365,276 \$1,662,617 \$915,797 \$941,555 Net Financial Assets (Net Debt) **Non-Financial Assets Tangible Capital Assets** \$12,450,018 \$11,513,172 \$11,307,113 Inventory for Consumption 0 0

#### 103,048 Prepaid Expenses 106,742 119,679 **Total Non-Financial Assets** \$12,553,066 \$11,619,914 \$11,426,792 Accumulated Surplus \$14,215,683 \$12,535,711 \$12,368,347

The Municipal Profiles are a compilation of statistical, financial, and other information about municipalities in the Province of Alberta . The information is based on reports submitted and data made available to Alberta Municipal Affairs as of today. The Ministry is not responsible for the accuracy of the information. Users are encouraged to verify the accuracy of the information contained in the Municipal Profiles before relvina on it

Municipal Code: 0280

0

0

0

0

0

0

0

0

0

0



Created on 5/3/2024 12:52:32PM

Town of Sedgewick		Mu	nicipal Code: 0280
Accumulated Surplus	<u>2021</u>	<u>2020</u>	<u>2019</u>
Unrestricted Surplus	1,769,070	1,638,615	1,512,333
Restricted Surplus	1,282,940	757,290	1,007,201
Equity in Tangible Capital Assets	11,163,673	10,139,806	9,848,813

	<u>2021</u>	<u>2020</u>	<u>2019</u>
Debt Limit Information			
Debt limit	4,686,654	3,370,412	3,524,343
Actual debt	1,286,345	1,373,366	1,458,300
Debt servicing limit	781,109	561,735	587,391
Actual servicing	120,038	120,038	120,038
Education Taxes	253,052	251,661	249,875



# Property Tax Rates Profile

Created on 5/3/2024 12:53:44PM

# Town of Sedgewick

Municipal Code: 0280

### Property Tax Rates (expressed in mills)

2022	<u>Residential/</u> <u>Farmland</u>	<u>Non-Residential</u>
Municipal Tax Rate	8.6125	11.0253
Education - Alberta School Foundation Fund Tax Rate	2.5713	3.8534
Allowance For Non-Collection of Requisitioned Taxes	0	0
Seniors Lodge Accommodation Tax Rate	0.1283	0.1283

2021	<u>Residential/</u> <u>Farmland</u>	<u>Non-Residential</u>
Municipal Tax Rate	9.1081	10.0622
Education - Alberta School Foundation Fund Tax Rate	2.6780	3.7870
Allowance For Non-Collection of Requisitioned Taxes	0.0184	-0.4156
Seniors Lodge Accommodation Tax Rate	0.1069	0.1069

2020	<u>Residential/</u> <u>Farmland</u>	Non-Residential
Municipal Tax Rate	8.5857	9.5036
Education - Alberta School Foundation Fund Tax Rate	2.5695	3.7324
Allowance For Non-Collection of Requisitioned Taxes	0	0
Seniors Lodge Accommodation Tax Rate	0.1298	0.1298

## **Assessment Profile**

Alberta

Government

Created on 5/3/2024 12:55:14PM

Town of Sedgewick			Municipal Code: 0280
	<u>2024</u>	<u>2023</u>	<u>2022</u>
Equalized Assessment			
Residential	\$71,553,426	\$68,189,630	\$66,380,251
Farmland	10,590	10,590	10,590
Non-residential	16,854,244	16,892,970	16,696,348
Non-residential linear	1,679,610	1,558,990	1,489,210
Non-residential railway	0	0	0
Non-res. co-generating M&E	0	0	0
Machinery and equipment	0	0	0
Total =	\$90,097,870	\$86,652,180	\$84,576,399
Equalized municipal tax rates*	0	0	0.0102
* The formula is to divide prior year's Municipal I	Property Taxes by current y	ear's Total Equalized Ass	essment
Assessment Statistics			
Total assessment services cost	\$0	\$0	\$0
Number of Asst. Complaints Heard by Assessment Review Board	0	0	0

Gover	erta rnment		Location and History Profile Created on 5/3/2024 12:47:31PM		
Town o	of Sexsi	nith			Municipal Code: 02
Location I	Descriptio	n <u>'</u>	View Location Map (url to the pdf location map)		
Twp	Rge	Mer	Long	aitude	Latitude
73	6	W6	1	18°47'	55°21'
ncorpora	tion Histo	ry	rande Prairie No. 1		
Incorpora Municipal	tion Histor	r <b>y</b> Document	t <u>Search</u> (url to search results page of Annexation PL		
Incorpora <u>Municipal</u> <u>Status</u> :	tion Histor Boundary Tow	r <b>y</b> Document	t <u>Search</u> (url to search results page of Annexation PL <u>Effective</u>	Date:	October 15, 1979
Incorpora <u>Municipal</u> <u>Status</u> : Authority	tion Histor Boundary Tow : Ord	r <b>y</b> Document n er in Cour	<u>t Search</u> (url to search results page of Annexation PL <u>Effective</u> ncil 973/79 <u>Authority</u>	Date:	October 15, 1979 October 10, 1979
Incorpora <u>Municipal</u> <u>Status</u> : <u>Authority</u> <u>Gazette</u> :	tion Histor Boundary Tow : Ord Nov	r <b>y</b> Document n er in Coun 15, 1979,	t <u>Search</u> (url to search results page of Annexation PL <u>Effective</u> ncil 973/79 <u>Authority</u> p. 3695	Date:	
Incorpora <u>Municipal</u> <u>Status</u> : <u>Authority</u> <u>Gazette</u> :	tion Histor Boundary Tow : Ord Nov	r <b>y</b> Document n er in Coun 15, 1979,	<u>t Search</u> (url to search results page of Annexation PL <u>Effective</u> ncil 973/79 <u>Authority</u>	Date:	
Incorpora	tion Histor Boundary Tow : Ord Nov	r <b>y</b> Document n er in Coun 15, 1979, med as the	t <u>Search</u> (url to search results page of Annexation PL <u>Effective</u> ncil 973/79 <u>Authority</u> p. 3695	<u>Date</u> : / Date:	
Incorpora <u>Municipal</u> <u>Status</u> : <u>Authority</u> <u>Gazette</u> : <u>Comment</u>	tion Histor Boundary Tow r: Ord Nov ts: Forn Villa	r <b>y</b> Document n er in Coun 15, 1979, med as the	t <u>Search</u> (url to search results page of Annexation PL <u>Effective</u> ncil 973/79 p. 3695 e Town of Sexsmith. <u>Effective</u>	<u>Date</u> : <u>/ Date</u> : <u>Date</u> :	October 10, 1979
Incorpora <u>Municipal</u> <u>Status</u> : <u>Authority</u> <u>Gazette</u> : <u>Comment</u> <u>Status</u> :	tion Histor Boundary Tow : Ord Nov ts: Forn ts: Forn Villa : Mini Apr	ry Document er in Court 15, 1979, med as the isterial Orc 30, 1929,	t <u>Search</u> (url to search results page of Annexation PL <u>Effective</u> Authority p. 3695 Town of Sexsmith. der <u>Effective</u> <u>Authority</u>	<u>Date</u> : <u>/ Date</u> : <u>Date</u> :	October 10, 1979 April 12, 1929

The Municipal Profiles are a compilation of statistical, financial, and other information about municipalities in the Province of Alberta. The information is based on reports submitted and data made available to Alberta Municipal Affairs as of today. The Ministry is not responsible for the accuracy of the information. Users are encouraged to verify the accuracy of the information contained in the Municipal Profiles before relving on it



## **Contacts Profile**

Created on 5/3/2024 12:49:29PM

## Town of Sexsmith

#### Web Site: www.sexsmith.ca Email: reception@sexsmith.ca

### Hours of Operation:

8:30am-4:30pm Mon-Fri

#### Mavor

Kate Potter Email: mayorpotter@sexsmith.ca

#### Councillors

**Bruce Black** Kenneth Hildebrand **Daycie Bohning** Jonathan Siggelkow **Clinton Froehlick Dennis Stredulinsky** 

#### **Chief Administrative Officer**

**Rachel Wueschner** Email: admin@sexsmith.ca

### **MLA & Constituency**

Ron Wiebe, Grande Prairie-Wapiti

The Municipal Profiles are a compilation of statistical, financial, and other information about municipalities in the Province of Alberta . The information is based on reports submitted and data made available to Alberta Municipal Affairs as of today. The Ministry is not responsible for the accuracy of the information. Users are encouraged to verify the accuracy of the information contained in the Municipal Profiles before relvina on it 1

Municipal Code: 0281

PO Box 420 Sexsmith, AB T0H 3C0 Phone: 780-568-3681 Fax: 780-568-2200



# Statistics Profile Created on 5/3/2024 12:51:07PM

# Town of Sexsmith

Municipal Code:0281

#### Membership in regional services commissions

(None)

	<u>2021</u>	<u>2020</u>	<u>2019</u>	<u>2018</u>	<u>2017</u>
Population			2,620	2,620	2,620
Total Full-Time Municipal Positions	11	11	11	13	14
Total Area of Municipality (Hectares)	1,315.0	1,315.0	1,315.0	1,295.0	1,295.0
Number of Hamlets (Specialized Municipalities & Municipal Districts Only)					
Length of all Open Roads Maintained (Kilometers)	29.38	29.38	29.38	29.38	29.38
Water Mains Length (Kilometers)	25.23	25.04	25.04	25.04	24.90
Wastewater Mains Length (Kilometers)	19.96	19.76	19.76	19.76	19.31
Storm Drainage Mains Length (Kilometers)	1.41	1.41	1.41	1.41	1.41
Number of Residences (Summer Villages Only)					
Number of Dwelling Units	995	992	991	984	980

herta

Created on 5/3/2024 12:52:32PM

### Town of Sexsmith

2021 2020 <u>2019</u> Assets \$5,707,232 \$5,477,090 \$6,489,485 Cash and Temporary Investments Taxes & Grants in Place of Taxes Receivable Current 129,585 154,922 213,230 Arrears 61,931 294,251 54,412 0 0 0 Allowance 306,773 **Receivable From Other Governments** 149,869 950,847 0 Loans Receivable 0 0 Trade and Other Receivables 852,537 683,283 556,292 **Debt Charges Recoverable** 0 0 0 Inventories Held for Resale Land 76,223 76,223 0 Other 0 0 0 0 0 12,561,719 Long Term Investments 2,675 2.675 0 Other Current Assets Other Long Term Assets 14,826,691 13,570,898 114,260 **Total Financial Assets** \$21,963,647 \$21,421,606 \$19,927,850 Liabilities \$0 \$0 \$0 **Temporary Loans Payable** Payable to Other Governments 0 0 0 240,614 530,505 232,239 Accounts Payable & Accrued Liabilities **Deposit Liabilities** 0 0 0 **Deferred Revenue** 828,352 1,706,337 1,773,298 Long Term Debt 1,258,053 1,474,412 1,965,509 Other Current Liabilities 22,410 58,368 0 157,471 Other Long Term Liabilities 0 0 **Total Liabilities** \$2,349,429 \$3,769,622 \$4,128,517 \$19,614,218 \$17,651,984 \$15,799,333 Net Financial Assets (Net Debt) **Non-Financial Assets** \$23,905,737 \$23,626,644 \$23,196,411 **Tangible Capital Assets** Inventory for Consumption 0 0 0 16,229 6.988 Prepaid Expenses 8,279 **Total Non-Financial Assets** \$23,921,966 \$23,633,632 \$23,280,913 **Accumulated Surplus** \$43,536,184 \$41,285,616 \$39,080,246

The Municipal Profiles are a compilation of statistical, financial, and other information about municipalities in the Province of Alberta. The information is based on reports submitted and data made available to Alberta Municipal Affairs as of today. The Ministry is not responsible for the accuracy of the information. Users are encouraged to verify the accuracy of the information contained in the Municipal Profiles before relving on it

Municipal Code: 0281



Created on 5/3/2024 12:52:32PM

Town of Sexsmith		М	unicipal Code: 0281
Accumulated Surplus	<u>2021</u>	<u>2020</u>	<u>2019</u>
Unrestricted Surplus	2,667,641	3,084,606	3,822,195
Restricted Surplus	18,220,859	16,048,778	14,026,946
Equity in Tangible Capital Assets	22,647,684	22,152,232	21,231,105

	<u>2021</u>	<u>2020</u>	<u>2019</u>
Debt Limit Information			
Debt limit	7,156,951	7,201,188	7,100,213
Actual debt	1,258,053	1,474,412	1,965,509
Debt servicing limit	1,192,825	1,200,198	1,183,369
Actual servicing	269,722	269,722	406,876
Education Taxes	920,183	880,692	856,198



# Property Tax Rates Profile

Created on 5/3/2024 12:53:44PM

# Town of Sexsmith

Municipal Code: 0281

### Property Tax Rates (expressed in mills)

2022	<u>Residential/</u> <u>Farmland</u>	<u>Non-Residential</u>
Municipal Tax Rate	7.8051	17.1290
Education - Alberta School Foundation Fund Tax Rate	2.7020	3.9875
Allowance For Non-Collection of Requisitioned Taxes	0	0
Seniors Lodge Accommodation Tax Rate	0.0491	0.0491

2021	<u>Residential/</u> <u>Farmland</u>	<u>Non-Residential</u>
Municipal Tax Rate	7.5777	16.7931
Education - Alberta School Foundation Fund Tax Rate	2.6825	4.0536
Allowance For Non-Collection of Requisitioned Taxes	0	0
Seniors Lodge Accommodation Tax Rate	0.0479	0.0479

2020	<u>Residential/</u> <u>Farmland</u>	Non-Residential
Municipal Tax Rate	7.5777	16.3040
Education - Alberta School Foundation Fund Tax Rate	2.5207	4.0965
Allowance For Non-Collection of Requisitioned Taxes	0	0
Seniors Lodge Accommodation Tax Rate	0.0475	0.0475

1berta Government

### Assessment Profile

Created on 5/3/2024 12:55:14PM

Town of Sexsmith			Municipal Code: 0281
	<u>2024</u>	<u>2023</u>	<u>2022</u>
Equalized Assessment			
Residential	\$265,654,551	\$264,925,634	\$259,637,067
Farmland	424,400	426,390	426,550
Non-residential	43,148,663	49,600,421	48,654,014
Non-residential linear	8,024,250	6,844,080	6,714,020
Non-residential railway	0	0	0
Non-res. co-generating M&E	0	0	0
Machinery and equipment	545,600	965,690	979,840
Total =	\$317,797,464	\$322,762,215	\$316,411,491
Equalized municipal tax rates*	0	0	0.0089
* The formula is to divide prior year's Municipal	Property Taxes by current	year's Total Equalized Ass	sessment
Assessment Statistics			
Total assessment services cost	\$0	\$0	\$0
Number of Asst. Complaints Heard by Assessment Review Board	0	0	0

Abe	<b>Ha</b> ment		Location and History Profile Created on 5/3/2024 12:47:32PM		
Town o	f Slave	Lake			Municipal Code: 02
Location D	escription	ו	View Location Map (url to the pdf location	on map)	
<b>Fwp</b> 72	Rge 5	Mer W5		Longitude 114°46'	Latitude 55°17'
Rural neig	nbour: Mu	y y	District of Lesser Slave River No. 124		
Rural neig Incorporati Municipal E	nbour: Mu	y Docume	District of Lesser Slave River No. 124 nt Search (url to search results page of A		August 02, 1965
Rural neig Incorporati <u>Municipal E</u> <u>Status</u> :	nbour: Ma on Histor Boundary Tow	y Docume		Effective Date:	August 02, 1965 July 27, 1965
Rural neigi Incorporati <u>Municipal E</u> <u>Status</u> : <u>Authority</u> :	nbour: Ma on Histor Boundary Tow Orde	y Docume n er in Cou	<u>nt Search</u> (url to search results page of A		•
Rural neig Incorporati <u>Municipal E</u> <u>Status</u> : <u>Authority</u> : <u>Gazette</u> :	nbour: Mu on Histor Boundary Tow Orde Aug	<b>y</b> Docume n er in Cou 14, 196	<u>nt Search</u> ( <i>url to search results page of A</i> uncil 1315/65	Effective Date:	•
Rural neig	nbour: Mu on Histor Boundary Tow Orde Aug	<b>y</b> Docume n er in Cou 14, 196 ned as t	<u>nt Search</u> (url to search results page of A uncil 1315/65 5, p. 1573	Effective Date:	•
Rural neigi Incorporati <u>Municipal E</u> <u>Status</u> : <u>Authority</u> : <u>Gazette</u> : <u>Comments</u>	nbour: Mu on Histor Boundary Tow Orde Aug : Forr Villa	<b>y</b> Docume n er in Cou 14, 196 ned as t	<u>nt Search</u> (url to search results page of A uncil 1315/65 5, p. 1573 he Town of Slave Lake.	Effective Date: Authority Date:	July 27, 1965
Rural neig Incorporati <u>Municipal E</u> <u>Status</u> : <u>Authority</u> : <u>Gazette</u> : <u>Comments</u> <u>Status</u> :	nbour: Mu on Histor Boundary Tow Orde Aug : Forr Villa Mini	y Docume n er in Cou 14, 196 ned as t ge sterial C	<u>nt Search</u> (url to search results page of A uncil 1315/65 5, p. 1573 he Town of Slave Lake.	Effective Date: Authority Date: Effective Date:	July 27, 1965 January 01, 1961



# **Contacts Profile**

Created on 5/3/2024 12:49:30PM

# Town of Slave Lake

Web Site: www.slavelake.ca

# Email: town@slavelake.ca

Hours of Operation: 8:15am-noon, 1:00pm-4:15pm

#### Mayor

Francesca Alexandra Ward **Email:** mayor@slavelake.ca

#### Councillors

Andrew Achoba Kimberly Hughes Steven Adams Ali Abdul Mouallem Brice Ferguson

#### **Chief Administrative Officer**

Jeff Simpson Email: jeff.simpson@slavelake.ca

#### MLA & Constituency

Scott Sinclair, Lesser Slave Lake

The Municipal Profiles are a compilation of statistical, financial, and other information about municipalities in the Province of Alberta. The information is based on reports submitted and data made available to Alberta Municipal Affairs as of today. The Ministry is not responsible for the accuracy of the information. Users are encouraged to verify the accuracy of the information contained in the Municipal Profiles before relying on it

Municipal Code: 0284

PO Box 1030 Slave Lake, AB T0G 2A0 **Phone:** 780-849-8000 **Fax:** 780-849-2633



# Statistics Profile Created on 5/3/2024 12:51:07PM

Town of Slave Lake

Municipal Code:0284

#### Membership in regional services commissions

Lesser Slave Lake Regional Waste Management Services Commission

Slave Lake Airport Services Commission

	<u>2021</u>	<u>2020</u>	<u>2019</u>	<u>2018</u>	<u>2017</u>
Population			6,651	6,651	6,651
Total Full-Time Municipal Positions	73	67	67	66	66
Total Area of Municipality (Hectares)	1,511.0	1,511.0	1,511.0	1,515.0	1,515.0
Number of Hamlets (Specialized Municipalities & Municipal Districts Only)					
Length of all Open Roads Maintained (Kilometers)	50.60	50.60	50.60	50.60	50.60
Water Mains Length (Kilometers)	51.20	51.20	51.20	51.20	51.20
Wastewater Mains Length (Kilometers)	45.70	45.70	45.70	45.70	45.70
Storm Drainage Mains Length (Kilometers)	9.80	9.80	9.80	9.80	9.80
Number of Residences (Summer Villages Only)					
Number of Dwelling Units	2,683	2,274	2,274	2,574	2,574



Created on 5/3/2024 12:52:32PM

### Town of Slave Lake

2021 2020 <u>2019</u> Assets \$10,253,179 \$7,631,053 \$9,270,873 Cash and Temporary Investments Taxes & Grants in Place of Taxes Receivable Current 550,226 594,313 460,745 Arrears 746,762 217,576 155,158 (637, 414)(54.089)(10,000)Allowance **Receivable From Other Governments** 0 0 0 0 0 0 Loans Receivable Trade and Other Receivables 4,839,842 4,931,732 4,731,936 **Debt Charges Recoverable** 0 0 0 Inventories Held for Resale Land 0 0 0 Other 202,426 0 0 10,622,772 10,505,048 10,296,322 Long Term Investments 0 0 0 Other Current Assets 115,263 Other Long Term Assets 115,263 115,263 **Total Financial Assets** \$26,490,630 \$24,143,322 \$25,020,297 Liabilities \$523,985 \$0 **Temporary Loans Payable** \$523,985 Payable to Other Governments 0 0 0 2,122,824 3,531,845 5,390,138 Accounts Payable & Accrued Liabilities **Deposit Liabilities** 304,869 369,275 378,480 **Deferred Revenue** 6,578,467 5,308,869 7,248,513 Long Term Debt 25,920,793 28,542,105 29,997,406 Other Current Liabilities 0 0 0 377,681 421,202 Other Long Term Liabilities 350,898 **Total Liabilities** \$35,801,836 \$38,653,760 \$43,435,739 \$(9,311,206) \$(14,510,438) \$(18,415,442) Net Financial Assets (Net Debt) **Non-Financial Assets** \$155,234,920 \$156,635,342 \$155,760,933 **Tangible Capital Assets** Inventory for Consumption 287,940 324,751 322,999 Prepaid Expenses 0 0 0 **Total Non-Financial Assets** \$155,522,860 \$156,960,093 \$156,083,932 **Accumulated Surplus** \$146,211,654 \$142,449,655 \$137,668,490

The Municipal Profiles are a compilation of statistical, financial, and other information about municipalities in the Province of Alberta. The information is based on reports submitted and data made available to Alberta Municipal Affairs as of today. The Ministry is not responsible for the accuracy of the information. Users are encouraged to verify the accuracy of the information contained in the Municipal Profiles before relving on it

Municipal Code: 0284



Created on 5/3/2024 12:52:32PM

Town of Slave Lake		Μ	Iunicipal Code: 0284
	<u>2021</u>	<u>2020</u>	<u>2019</u>
Accumulated Surplus			
Unrestricted Surplus	2,485,594	1,984,189	1,587,980
Restricted Surplus	14,411,933	12,372,229	10,316,983
Equity in Tangible Capital Assets	129,314,127	128,093,237	125,763,527

	<u>2021</u>	<u>2020</u>	<u>2019</u>
Debt Limit Information			
Debt limit	34,455,113	32,925,050	35,546,250
Actual debt	13,258,579	15,823,596	14,017,390
Debt servicing limit	5,742,519	5,487,508	5,924,375
Actual servicing	1,254,174	7,874,326	7,910,691
Education Taxes	2,458,102	2,508,445	2,678,413



# Property Tax Rates Profile

Created on 5/3/2024 12:53:44PM

# Town of Slave Lake

Municipal Code: 0284

### Property Tax Rates (expressed in mills)

2022	<u>Residential/</u> <u>Farmland</u>	<u>Non-Residential</u>
Municipal Tax Rate	9.3689	13.8858
Education - Alberta School Foundation Fund Tax Rate	2.7004	3.8697
Allowance For Non-Collection of Requisitioned Taxes	0	0
Seniors Lodge Accommodation Tax Rate	0.3314	0.3314

2021	<u>Residential/</u> <u>Farmland</u>	Non-Residential
Municipal Tax Rate	9.0000	13.3390
Education - Alberta School Foundation Fund Tax Rate	2.6226	3.8392
Allowance For Non-Collection of Requisitioned Taxes	0	0
Seniors Lodge Accommodation Tax Rate	0.3245	0.3245

2020	<u>Residential/</u> <u>Farmland</u>	Non-Residential
Municipal Tax Rate	8.9731	13.0399
Education - Alberta School Foundation Fund Tax Rate	2.6506	3.5789
Allowance For Non-Collection of Requisitioned Taxes	0	0
Seniors Lodge Accommodation Tax Rate	0.3605	0.3605

### **Assessment Profile**

Alberta

Government

Created on 5/3/2024 12:55:14PM

Town of Slave Lake			Municipal Code: 0284
	<u>2024</u>	<u>2023</u>	<u>2022</u>
Equalized Assessment			
Residential	\$636,634,411	\$620,063,330	\$611,827,508
Farmland	2,710	2,710	2,710
Non-residential	239,391,125	232,826,085	225,719,382
Non-residential linear	13,197,970	12,599,560	12,321,730
Non-residential railway	0	0	0
Non-res. co-generating M&E	0	0	0
Machinery and equipment	0	0	0
Total =	\$889,226,216	\$865,491,685	\$849,871,330
Equalized municipal tax rates*	0	0	0.0106
* The formula is to divide prior year's Municipal	Property Taxes by current	year's Total Equalized Ass	sessment
Assessment Statistics			
Total assessment services cost	\$0	\$0	\$0
Number of Asst. Complaints Heard by Assessment Review Board	0	0	0

Abe			nd History Profile 3/2024 12:47:32PM	
Town of	f Smok	y Lake		Municipal Code: 02
Location D	escriptio	n <u>View Location M</u>	Map (url to the pdf location map)	
Twp	Rge	Mer	Longitude	Latitude
59	17	W4	112°28'	54°7'
Incorporati	nbour: Sr on Histo	noky Lake County <b>Y</b>		
Incorporati Municipal E	nbour: Sr on Histo Boundary	noky Lake County <b>y</b> Document Search (url to	search results page of Annexation PDF's)	
Incorporati <u>Municipal E</u> <u>Status</u> :	nbour: Sr on Histor Boundary Tow	noky Lake County <b>y</b> <u>Document Search</u> <i>(url to</i> n	Effective Date:	February 01, 1962
Incorporati <u>Municipal E</u> <u>Status</u> : <u>Authority</u> :	nbour: Sr on Histor Boundary Tow Ord	noky Lake County <b>y</b> <u>Document Search</u> <i>(url to</i> n er in Council 162/62		February 01, 1962 February 06, 1962
Incorporati <u>Municipal E</u> <u>Status</u> : <u>Authority</u> : <u>Gazette</u> :	nbour: Sr on Histor Boundary Tow Ord Feb	noky Lake County <b>y</b> <u>Document Search</u> (url to n er in Council 162/62 . 15, 1962, p. 294	<u>Effective Date</u> : <u>Authority Date</u> :	•
Incorporati <u>Municipal E</u> <u>Status</u> : <u>Authority</u> :	nbour: Sr on Histor Boundary Tow Ord Feb	noky Lake County <b>y</b> <u>Document Search</u> <i>(url to</i> n er in Council 162/62	<u>Effective Date</u> : <u>Authority Date</u> :	•
Incorporati <u>Municipal E</u> <u>Status</u> : <u>Authority</u> : <u>Gazette</u> :	nbour: Sr on Histor Boundary Tow Ord Feb	noky Lake County <b>y</b> <u>Document Search</u> <i>(url to</i> n er in Council 162/62 . 15, 1962, p. 294 ned as the Town of Smok	<u>Effective Date</u> : <u>Authority Date</u> :	•
Incorporati <u>Municipal E</u> <u>Status</u> : <u>Authority</u> : <u>Gazette</u> : <u>Comments</u>	nbour: Sr on Histo Boundary Tow Ord Feb :: Forr Villa	noky Lake County <b>y</b> <u>Document Search</u> <i>(url to</i> n er in Council 162/62 . 15, 1962, p. 294 ned as the Town of Smok	<u>Effective Date</u> : <u>Authority Date</u> : ky Lake.	February 06, 1962
Incorporati Municipal E Status: Authority: Gazette: Comments Status:	nbour: Sr on Histor Boundary Tow Ord Feb :: Forr Villa Min Apr	noky Lake County <b>y</b> <u>Document Search</u> (url to n er in Council 162/62 . 15, 1962, p. 294 ned as the Town of Smok ge	Effective Date: Authority Date: Authority Date: <u>Effective Date:</u> Authority Date:	February 06, 1962 March 26, 1923



# **Contacts Profile**

Created on 5/3/2024 12:49:30PM

# Town of Smoky Lake

Web Site: www.smokylake.ca Email: town@smokylake.ca

#### Hours of Operation:

8:30am to 4:00pm Mon-Fri

#### Mavor

Amy Cherniwchan Email: amy@smokylake.ca

#### Councillors

**Evelynne Kobes** Marianne Prockiw-Zarusky Terry Makowichuk

Mel Morton

#### **Chief Administrative Officer**

**Dawn Phillips** Email: cao@smokylake.ca

#### **MLA & Constituency**

Glenn van Dijken, Athabasca-Barrhead-Westlock

The Municipal Profiles are a compilation of statistical, financial, and other information about municipalities in the Province of Alberta . The information is based on reports submitted and data made available to Alberta Municipal Affairs as of today. The Ministry is not responsible for the accuracy of the information. Users are encouraged to verify the accuracy of the information contained in the Municipal Profiles before relvina on it 1

Municipal Code: 0285

PO Box 460 Smoky Lake, AB T0A 3C0 Phone: 780-656-3674 Fax: 780-656-3675



### Statistics Profile Created on 5/3/2024 12:51:07PM

Town of Smoky Lake

Municipal Code:0285

#### Membership in regional services commissions

Capital Region Assessment Services Commission

Evergreen Regional Waste Management Services Commission

Highway 28/63 Regional Water Services Commission

	<u>2021</u>	<u>2020</u>	<u>2019</u>	<u>2018</u>	<u>2017</u>
Population			964	964	964
Total Full-Time Municipal Positions	9	9	7	7	7
Total Area of Municipality (Hectares)	412.0	412.0	412.0	389.0	389.0
Number of Hamlets (Specialized Municipalities & Municipal Districts Only)					
Length of all Open Roads Maintained (Kilometers)	24.00	24.00	24.00	24.00	24.00
Water Mains Length (Kilometers)	20.00	20.00	20.00	20.00	20.00
Wastewater Mains Length (Kilometers)	13.00	13.00	13.00	13.00	13.00
Storm Drainage Mains Length (Kilometers)	5.00	5.00	5.00	5.00	5.00
Number of Residences (Summer Villages Only)					
Number of Dwelling Units	464	464	451	451	450



Created on 5/3/2024 12:52:32PM

### Town of Smoky Lake

2021 2020 <u>2019</u> Assets \$2,003,924 \$2,045,942 \$2,239,845 Cash and Temporary Investments Taxes & Grants in Place of Taxes Receivable Current 124,117 134,640 230,184 Arrears 93,871 71,006 179,368 0 0 0 Allowance 1,228,774 508,802 **Receivable From Other Governments** 189,245 256,286 Loans Receivable 0 0 Trade and Other Receivables 379,959 272,263 267,928 **Debt Charges Recoverable** 0 0 0 Inventories Held for Resale Land 0 0 81,814 Other 0 0 0 0 281,967 258,061 Long Term Investments 0 0 0 Other Current Assets 0 0 0 Other Long Term Assets **Total Financial Assets** \$4,086,931 \$3,314,620 \$3,446,445 Liabilities \$0 \$0 \$0 **Temporary Loans Payable** Payable to Other Governments 0 0 0 581,830 449,861 419,487 Accounts Payable & Accrued Liabilities **Deposit Liabilities** 50 10,060 10,050 **Deferred Revenue** 1,030,010 913,149 960,026 Long Term Debt 464.668 548.745 388.324 Other Current Liabilities 0 0 0 39,950 39,950 63,935 Other Long Term Liabilities **Total Liabilities** \$2,200,585 \$1,801,344 \$1,918,166 \$1,886,346 \$1,513,276 \$1,528,279 Net Financial Assets (Net Debt) **Non-Financial Assets Tangible Capital Assets** \$8,737,216 \$8,316,378 \$7,873,157 Inventory for Consumption 106,211 66,147 72,868 Prepaid Expenses 20,760 29,019 48,687 **Total Non-Financial Assets** \$8,864,187 \$8,411,544 \$7,994,712 **Accumulated Surplus** \$10,750,533 \$9,924,820 \$9,522,991

The Municipal Profiles are a compilation of statistical, financial, and other information about municipalities in the Province of Alberta. The information is based on reports submitted and data made available to Alberta Municipal Affairs as of today. The Ministry is not responsible for the accuracy of the information. Users are encouraged to verify the accuracy of the information contained in the Municipal Profiles before relving on it

Municipal Code: 0285



Created on 5/3/2024 12:52:32PM

Town of Smoky Lake		Mu	nicipal Code: 0285
Accumulated Surplus	<u>2021</u>	<u>2020</u>	<u>2019</u>
Unrestricted Surplus	573,474	496,821	614,557
Restricted Surplus	1,988,588	1,499,945	1,499,945
Equity in Tangible Capital Assets	8,188,471	7,928,054	7,408,489

	<u>2021</u>	<u>2020</u>	<u>2019</u>
Debt Limit Information			
Debt limit	5,956,772	5,037,749	5,284,956
Actual debt	548,745	388,324	464,668
Debt servicing limit	992,795	839,625	880,826
Actual servicing	68,018	75,808	88,835
Education Taxes	250,955	259,812	265,116



# Property Tax Rates Profile

Created on 5/3/2024 12:53:45PM

# Town of Smoky Lake

Municipal Code: 0285

### Property Tax Rates (expressed in mills)

2022	<u>Residential/</u> <u>Farmland</u>	<u>Non-Residential</u>
Municipal Tax Rate	9.3176	17.0379
Education - Alberta School Foundation Fund Tax Rate	2.5045	3.7928
Allowance For Non-Collection of Requisitioned Taxes	0	0
Seniors Lodge Accommodation Tax Rate	0.6936	0.6936

2021	<u>Residential/</u> <u>Farmland</u>	<u>Non-Residential</u>
Municipal Tax Rate	9.7719	17.4655
Education - Alberta School Foundation Fund Tax Rate	2.5802	3.8542
Allowance For Non-Collection of Requisitioned Taxes	0	0
Seniors Lodge Accommodation Tax Rate	0.6795	0.6795

2020	<u>Residential/</u> <u>Farmland</u>	Non-Residential
Municipal Tax Rate	9.7708	16.5773
Education - Alberta School Foundation Fund Tax Rate	2.9148	4.1362
Allowance For Non-Collection of Requisitioned Taxes	0	0
Seniors Lodge Accommodation Tax Rate	0.7358	0.7358

### **Assessment Profile**

Alberta

Government

Created on 5/3/2024 12:55:15PM

Town of Smoky Lake		Ν	/unicipal Code: 0285
	<u>2024</u>	<u>2023</u>	<u>2022</u>
Equalized Assessment			
Residential	\$76,894,471	\$75,787,651	\$68,898,288
Farmland	95,100	95,100	97,400
Non-residential	16,790,213	16,608,863	16,384,940
Non-residential linear	3,074,350	2,906,710	2,884,670
Non-residential railway	0	0	0
Non-res. co-generating M&E	0	0	0
Machinery and equipment	34,300	32,200	31,400
Total	\$96,888,434	\$95,430,524	\$88,296,698
Equalized municipal tax rates*	0	0	0.0114
* The formula is to divide prior year's Municipal F	Property Taxes by current y	ear's Total Equalized Asse	essment
Assessment Statistics			
Total assessment services cost	\$0	\$0	\$0
Number of Asst. Complaints Heard by Assessment Review Board	0	0	0

Governm	ta nent	Location and His Created on 5/3/2024	5	
Town of S	Spirit Ri	ver		Municipal Code: 02
Location Des	cription	View Location Map (url	to the pdf location map)	
-	<b>Rge</b> 6	<b>Mer</b> W6	Longitude 118°50'	Latitude 55°47'
-	n History	cipal District of Spirit River No.		
Municipal Bo	n History	· · · ·	results page of Annexation PDF's) <u>Effective Date</u> :	September 18, 1951
<u>Status</u> : <u>Authority</u> :	n <b>History</b> undary Doc Town Proclan	cument Search (url to search i nation Order in Council 1330/5	results page of Annexation PDF's) <u>Effective Date</u> :	September 18, 1951 September 18, 1951
<u>Municipal Bo</u> <u>Status</u> : <u>Authority</u> : <u>Gazette</u> :	n History undary Doo Town Proclan Sep 29,	cument Search (url to search i nation Order in Council 1330/5 , 1951, p. 1301	results page of Annexation PDF's) <u>Effective Date</u> :	•
<u>Municipal Bo</u> <u>Status</u> : <u>Authority</u> :	n History undary Doo Town Proclan Sep 29,	cument Search (url to search i nation Order in Council 1330/5	results page of Annexation PDF's) <u>Effective Date</u> :	•
<u>Municipal Bo</u> <u>Status</u> : <u>Authority</u> : <u>Gazette</u> :	n History undary Doo Town Proclan Sep 29,	cument Search (url to search i nation Order in Council 1330/5 , 1951, p. 1301	results page of Annexation PDF's) <u>Effective Date</u> :	•
<u>Municipal Bo</u> <u>Status</u> : <u>Authority</u> : <u>Gazette</u> : <u>Comments</u> :	n History undary Doc Town Proclan Sep 29, Formed Village	cument Search (url to search i nation Order in Council 1330/5 , 1951, p. 1301	results page of Annexation PDF's) <u>Effective Date</u> : 51 <u>Authority Date</u> :	September 18, 1951



# **Contacts Profile**

Created on 5/3/2024 12:49:31PM

# Town of Spirit River

### Web Site: www.townofspiritriver.ca

Email: clerk@townofspiritriver.ca

#### Hours of Operation:

9:00am-12:00pm, 1:00pm-5:00pm Mon-Fri

#### Mayor

Tammy Yaremko Email: tyaremko@townofspiritriver.ca

#### Councillors

Harry Ezio Denise Skoworodko

Wayne Meyer Brenda Stanich James Nicholson Robert James Thomas

#### **Chief Administrative Officer**

Steve Jack Email: cao@townofspiritriver.ca

#### MLA & Constituency

Honourable Todd Loewen, Central Peace-Notley

The Municipal Profiles are a compilation of statistical, financial, and other information about municipalities in the Province of Alberta. The information is based on reports submitted and data made available to Alberta Municipal Affairs as of today. The Ministry is not responsible for the accuracy of the information. Users are encouraged to verify the accuracy of the information contained in the Municipal Profiles before relying on it

Municipal Code: 0289

PO Box 130 Spirit River, AB T0H 3G0 **Phone:** 780-864-3998 **Fax:** 780-864-3433



# Statistics Profile

Created on 5/3/2024 12:51:08PM

# Town of Spirit River

Municipal Code:0289

#### Membership in regional services commissions

Central Peace Fire and Rescue Commission

Central Peace Regional Waste Management Commission

	<u>2021</u>	<u>2020</u>	<u>2019</u>	<u>2018</u>	<u>2017</u>
Population			995	995	995
Total Full-Time Municipal Positions	8	8	8	8	8
Total Area of Municipality (Hectares)	327.0	327.0	327.0	228.0	228.0
Number of Hamlets (Specialized Municipalities & Municipal Districts Only)					
Length of all Open Roads Maintained (Kilometers)	18.00	18.00	18.00	18.00	18.00
Water Mains Length (Kilometers)	12.00	12.00	12.00	12.00	12.00
Wastewater Mains Length (Kilometers)	12.00	12.00	12.00	12.00	12.00
Storm Drainage Mains Length (Kilometers)	1.00	1.00	1.00	1.00	1.00
Number of Residences (Summer Villages Only)					
Number of Dwelling Units	456	456	456	456	456



Created on 5/3/2024 12:52:33PM

### Town of Spirit River

2021 2020 <u>2019</u> Assets \$5,907,671 \$5,452,123 \$4,841,553 Cash and Temporary Investments Taxes & Grants in Place of Taxes Receivable Current 143,037 144,862 155,981 Arrears 162,857 170,773 161,590 (88.029)(67,741)(5,716)Allowance **Receivable From Other Governments** 1,581,020 794,632 16,309 Loans Receivable 0 0 0 Trade and Other Receivables 1,058,818 1,138,861 1,262,811 **Debt Charges Recoverable** 0 0 0 Inventories Held for Resale Land 395.839 446,961 446,961 Other 52,508 22,380 21,655 630,067 640,465 611,879 Long Term Investments 0 0 0 Other Current Assets 0 0 0 Other Long Term Assets **Total Financial Assets** \$8,743,316 \$7,513,023 \$9,843,788 Liabilities \$0 \$0 \$0 **Temporary Loans Payable** Payable to Other Governments 0 0 71,457 1,501,946 483,562 200,151 Accounts Payable & Accrued Liabilities **Deposit Liabilities** 45,310 44,830 42,690 **Deferred Revenue** 1,621,684 1,143,843 498,982 Long Term Debt 735.821 791.884 852,168 Other Current Liabilities 0 0 0 Other Long Term Liabilities 3,575 3,575 3,575 **Total Liabilities** \$3,908,336 \$2,467,694 \$1,669,023 \$5,935,452 \$6,275,622 \$5,844,000 Net Financial Assets (Net Debt) **Non-Financial Assets** \$20,348,149 \$16,151,570 \$15,183,405 **Tangible Capital Assets** Inventory for Consumption 0 0 0 105,426 112,332 Prepaid Expenses 124,778 **Total Non-Financial Assets** \$20,453,575 \$16,263,902 \$15,308,183 **Accumulated Surplus** \$26,389,027 \$22,539,524 \$21,152,183

The Municipal Profiles are a compilation of statistical, financial, and other information about municipalities in the Province of Alberta. The information is based on reports submitted and data made available to Alberta Municipal Affairs as of today. The Ministry is not responsible for the accuracy of the information. Users are encouraged to verify the accuracy of the information contained in the Municipal Profiles before relving on it

Municipal Code: 0289



Created on 5/3/2024 12:52:33PM

Town of Spirit River		Μι	inicipal Code: 0289
	<u>2021</u>	<u>2020</u>	<u>2019</u>
Accumulated Surplus			
Unrestricted Surplus	5,009,188	4,493,433	4,212,896
Restricted Surplus	1,207,592	2,083,782	1,961,254
Equity in Tangible Capital Assets	20,172,247	15,962,309	14,978,033

	<u>2021</u>	<u>2020</u>	<u>2019</u>
Debt Limit Information			
Debt limit	4,982,196	5,070,816	5,468,106
Actual debt	735,821	791,884	852,168
Debt servicing limit	830,366	845,136	911,351
Actual servicing	86,358	86,358	93,229
Education Taxes	248,500	249,754	247,645



# Property Tax Rates Profile

Created on 5/3/2024 12:53:45PM

# Town of Spirit River

Municipal Code: 0289

### Property Tax Rates (expressed in mills)

2022	<u>Residential/</u> <u>Farmland</u>	<u>Non-Residential</u>
Municipal Tax Rate	11.2500	14.7000
Education - Alberta School Foundation Fund Tax Rate	2.6500	3.9000
Allowance For Non-Collection of Requisitioned Taxes	0	0
Seniors Lodge Accommodation Tax Rate	0.0485	0.0485

2021	<u>Residential/</u> <u>Farmland</u>	<u>Non-Residential</u>
Municipal Tax Rate	13.7500	18.0000
Education - Alberta School Foundation Fund Tax Rate	2.6281	4.1879
Allowance For Non-Collection of Requisitioned Taxes	0	0
Seniors Lodge Accommodation Tax Rate	0.0460	0.0460

2020	<u>Residential/</u> <u>Farmland</u>	Non-Residential
Municipal Tax Rate	13.7500	18.0000
Education - Alberta School Foundation Fund Tax Rate	2.6585	3.3683
Allowance For Non-Collection of Requisitioned Taxes	0	0
Seniors Lodge Accommodation Tax Rate	0.0471	0.0471

### **Assessment Profile**

Alberta

Government

Created on 5/3/2024 12:55:15PM

Town of Spirit River		ľ	Municipal Code: 0289
	<u>2024</u>	<u>2023</u>	<u>2022</u>
Equalized Assessment			
Residential	\$64,990,512	\$68,132,943	\$68,288,099
Farmland	52,240	52,240	52,240
Non-residential	16,642,836	17,323,213	16,932,673
Non-residential linear	3,400,640	3,208,960	3,221,810
Non-residential railway	0	0	0
Non-res. co-generating M&E	0	0	0
Machinery and equipment	13,900	13,040	12,740
Total =	\$85,100,128	\$88,730,396	\$88,507,562
Equalized municipal tax rates*	0	0	0.0150
* The formula is to divide prior year's Municipal	Property Taxes by current y	ear's Total Equalized Ass	essment
Assessment Statistics			
Total assessment services cost	\$0	\$0	\$0
Number of Asst. Complaints Heard by Assessment Review Board	0	0	0

Albe Govern	iment		d History Profile /2024 12:47:33PM	
Town o	f St. Pa	iul		Municipal Code: 02
Location D	escriptio	View Location M	ap (url to the pdf location map)	
<b>Twp</b> 58	<b>Rge</b> 9	<b>Mer</b> W4	Longitude 111°17'	Latitude 53°59'
		unty of St. Paul No. 19 <b>y</b>		
Incorporati	on Histor	y	search results page of Annexation PDF's)	
Incorporati Municipal E <u>Status</u> :	on Histor Boundary Tow	<b>y</b> <u>Document Search</u> (url to s	Effective Date:	December 15, 1936
Incorporati <u>Municipal E</u> <u>Status</u> : <u>Authority</u> :	on Histor Boundary Tow Proc	<b>y</b> <u>Document Search</u> (url to s n lamation Order in Council	Effective Date:	,
Incorporati Municipal E <u>Status</u> :	on Histor Boundary Tow Proc Dec	<b>y</b> <u>Document Search</u> (url to s	Effective Date:1656/36Authority Date:	
Incorporati Municipal E <u>Status</u> : <u>Authority</u> : <u>Gazette</u> :	on Histor Boundary Tow Proc Dec	<b>y</b> <u>Document Search</u> (url to s lamation Order in Council 15, 1936, p. 1278 ted as the Town of St. Pau	Effective Date:1656/36Authority Date:	December 15, 1936 December 01, 1936 June 14, 1912
Incorporati <u>Municipal E</u> <u>Status</u> : <u>Authority</u> : <u>Gazette</u> : <u>Comments</u>	on Histor Boundary Tow Proc Dec g: Erec Villa	<b>y</b> <u>Document Search</u> (url to s lamation Order in Council 15, 1936, p. 1278 ted as the Town of St. Pau	1656/36 <u>Effective Date</u> : Authority Date:	December 01, 1936
Incorporati Municipal E Status: Authority: Gazette: Comments Status:	on Histor Boundary Tow Proc Dec :: Erec Villa Orde Jun	<b>y</b> <u>Document Search</u> (url to s lamation Order in Council 15, 1936, p. 1278 ted as the Town of St. Pau ge	1656/36 Line Line Line Line Line Line Line Line	December 01, 1936 June 14, 1912



# **Contacts Profile**

Created on 5/3/2024 12:49:31PM

# Town of St. Paul

#### Web Site: <u>www.town.stpaul.ab.ca</u> Email: townhall@town.stpaul.ab.ca

#### Hours of Operation:

8:30am-4:30pm Mon-Fri

#### Mayor

Maureen Miller Email: mmiller@town.stpaul.ab.ca

#### Councillors

Ron Boisvert	
Siddharth (Sid) Sood	

Brad Eamon Nathan Taylor Norm Noel Gary Ward

#### **Chief Administrative Officer**

Steven Jeffery Email: sjeffery@town.stpaul.ab.ca

#### **MLA & Constituency**

Scott Cyr, Bonnyville-Cold Lake-St. Paul

The Municipal Profiles are a compilation of statistical, financial, and other information about municipalities in the Province of Alberta. The information is based on reports submitted and data made available to Alberta Municipal Affairs as of today. The Ministry is not responsible for the accuracy of the information. Users are encouraged to verify the accuracy of the information contained in the Municipal Profiles before relying on it

Municipal Code: 0293

PO Box 1480 St. Paul, AB T0A 3A0 Phone: 780-645-4481 Fax: 780-645-5076



# Statistics Profile Created on 5/3/2024 12:51:08PM

# Town of St. Paul

Municipal Code:0293

#### Membership in regional services commissions

Evergreen Regional Waste Management Services Commission

	<u>2021</u>	<u>2020</u>	<u>2019</u>	<u>2018</u>	<u>2017</u>
Population			5,963	5,963	5,963
Total Full-Time Municipal Positions	67	67	66	67	64
Total Area of Municipality (Hectares)	1,026.0	1,026.0	1,026.0	1,024.0	1,024.0
Number of Hamlets (Specialized Municipalities & Municipal Districts Only)					
Length of all Open Roads Maintained (Kilometers)	74.06	74.06	74.06	74.06	74.06
Water Mains Length (Kilometers)	71.85	71.85	71.85	71.85	71.85
Wastewater Mains Length (Kilometers)	51.75	51.75	51.75	51.75	51.75
Storm Drainage Mains Length (Kilometers)	30.00	30.00	30.00	30.00	30.00
Number of Residences (Summer Villages Only)					
Number of Dwelling Units	2,071		2,348	2,348	2,346



Created on 5/3/2024 12:52:33PM

### Town of St. Paul

Municipal Code: 0293

Assets	<u>2021</u>	<u>2020</u>	<u>2019</u>
Cash and Temporary Investments	\$0	\$1,077,509	\$6,045,045
Taxes & Grants in Place of Taxes Receivable	ΨŬ	\$1,011,000	\$0,010,010
Current	190,535	161,533	260,151
Arrears	125,889	116,439	131,077
Allowance	(12,000)	(12,000)	(12,000)
Receivable From Other Governments	3,371,024	4,561,372	1,148,482
Loans Receivable	429,572	494,040	429,726
Trade and Other Receivables	1,180,663	1,249,214	972,023
Debt Charges Recoverable	0	0	0
Inventories Held for Resale			
Land	2,068,732	2,068,732	2,068,732
Other	28,511	7,588	20,793
Long Term Investments	20,847	20,320	19,722
Other Current Assets	0	0	23,590
Other Long Term Assets	0	0	0
Total Financial Assets	\$7,403,773	\$9,744,747	\$11,107,341
Liabilities			
Temporary Loans Payable	\$8,874	\$0	\$0
Payable to Other Governments	0	0	0
Accounts Payable & Accrued Liabilities	1,797,924	3,271,277	2,757,792
Deposit Liabilities	22,399	20,363	17,369
Deferred Revenue	2,801,135	2,302,600	1,128,126
Long Term Debt	9,496,219	10,379,894	9,474,119
Other Current Liabilities	9,948	70,468	0
Other Long Term Liabilities	0	0	0
Total Liabilities	\$14,136,499	\$16,044,602	\$13,377,406
Net Financial Assets (Net Debt)	\$(6,732,726)	\$(6,299,855)	\$(2,270,065)
Non-Financial Assets			
Tangible Capital Assets	\$78,482,803	\$77,416,316	\$66,361,605
Inventory for Consumption	147,296	171,309	164,816
Prepaid Expenses	104,173	114,420	111,713
Total Non-Financial Assets	\$78,734,272	\$77,702,045	\$66,638,134
Accumulated Surplus	\$72,001,546	\$71,402,190	\$64,368,069



Created on 5/3/2024 12:52:33PM

Town of St. Paul			Municipal Code: 0293	
	<u>2021</u>	<u>2020</u>	<u>2019</u>	
Accumulated Surplus				
Unrestricted Surplus	1,989,993	2,851,275	3,657,077	
Restricted Surplus	724,803	1,147,859	3,386,940	
Equity in Tangible Capital Assets	69,286,750	67,403,056	57,324,052	

	<u>2021</u>	<u>2020</u>	<u>2019</u>
Debt Limit Information			
Debt limit	22,514,248	23,354,292	22,652,636
Actual debt	9,196,053	10,013,260	9,044,393
Debt servicing limit	3,752,375	3,892,382	3,775,439
Actual servicing	1,095,709	1,095,709	1,000,168
Education Taxes	1,948,712	1,972,480	2,054,063



# Property Tax Rates Profile

Created on 5/3/2024 12:53:45PM

# Town of St. Paul

Municipal Code: 0293

### Property Tax Rates (expressed in mills)

2022	<u>Residential/</u> <u>Farmland</u>	<u>Non-Residential</u>
Municipal Tax Rate	9.2183	17.9800
Education - Alberta School Foundation Fund Tax Rate	2.6970	4.2590
Allowance For Non-Collection of Requisitioned Taxes	0	0
Seniors Lodge Accommodation Tax Rate	0.3242	0.3242

2021	<u>Residential/</u> <u>Farmland</u>	Non-Residential
Municipal Tax Rate	8.2673	17.1240
Education - Alberta School Foundation Fund Tax Rate	2.5461	4.0510
Allowance For Non-Collection of Requisitioned Taxes	0	0
Seniors Lodge Accommodation Tax Rate	0.3829	0.3829

2020	<u>Residential/</u> <u>Farmland</u>	Non-Residential
Municipal Tax Rate	7.5850	16.2010
Education - Alberta School Foundation Fund Tax Rate	2.6780	4.3010
Allowance For Non-Collection of Requisitioned Taxes	0	0
Seniors Lodge Accommodation Tax Rate	0.2264	0.2264

1berta

Government

# Assessment Profile

Created on 5/3/2024 12:55:15PM

Town of St. Paul			Municipal Code: 0293			
	<u>2024</u>	<u>2023</u>	<u>2022</u>			
Equalized Assessment						
Residential	\$492,266,203	\$486,461,518	\$490,322,921			
Farmland	89,320	89,890	89,890			
Non-residential	157,309,801	148,919,487	155,447,696			
Non-residential linear	9,631,320	9,282,130	9,208,560			
Non-residential railway	0	0	0			
Non-res. co-generating M&E	0	0	0			
Machinery and equipment	543,980	516,640	455,380			
Total =	\$659,840,624	\$645,269,665	\$655,524,447			
Equalized municipal tax rates*	0	0	0.0106			
* The formula is to divide prior year's Municipal Property Taxes by current year's Total Equalized Assessment						
Assessment Statistics						
Total assessment services cost	\$0	\$0	\$0			
Number of Asst. Complaints Heard by Assessment Review Board	0	0	0			

Govern	ment		d History Profile 2024 12:47:33PM		
Town of	Stave	ly			Municipal Code: 02
Location De	scriptio	View Location M	ap (url to the pdf locatio	n map)	
<b>Twp</b> 14	<b>Rge</b> 27	Mer W4		Longitude 113°38'	Latitude 50°10'
Rural neigh	bour: Mi	unicipal District of Willow C			
Rural neigh	bour: Mi	unicipal District of Willow C y Document Search (url to s			May 25, 1912
Rural neigh Incorporatio	bour: Ma on Histor oundary Tow	unicipal District of Willow C y Document Search (url to s	earch results page of A	nnexation PDF's)	May 25, 1912 May 30, 1912
Rural neigh Incorporatio <u>Municipal B</u> <u>Status</u> : <u>Authority</u> : <u>Gazette</u> :	bour: Mi on Histor oundary Tow Proc Jun	unicipal District of Willow C y <u>Document Search</u> ( <i>url to s</i> n lamation Order in Council 15, 1912, p. 354	earch results page of A 488/12	nnexation PDF's) <u>Effective Date</u> :	•
Rural neigh Incorporatio <u>Municipal Be</u> <u>Status</u> : <u>Authority</u> :	bour: Mi on Histor oundary Tow Proc Jun	unicipal District of Willow C y <u>Document Search</u> ( <i>url to s</i> n elamation Order in Council	earch results page of A 488/12	nnexation PDF's) <u>Effective Date</u> :	•
Rural neigh Incorporatio <u>Municipal B</u> <u>Status</u> : <u>Authority</u> : <u>Gazette</u> :	bour: Mi on Histor oundary Tow Proc Jun	unicipal District of Willow C y <u>Document Search</u> (url to s n clamation Order in Council 15, 1912, p. 354 cted as the Town of Stavely	earch results page of A 488/12	nnexation PDF's) <u>Effective Date</u> :	May 30, 1912
Rural neigh Incorporatio <u>Municipal Br</u> <u>Status</u> : <u>Authority</u> : <u>Gazette</u> : <u>Comments</u> :	bour: Mi on Histor Dundary Tow Proc Jun Erec Villa Orde	unicipal District of Willow C y <u>Document Search</u> (url to s n clamation Order in Council 15, 1912, p. 354 cted as the Town of Stavely	earch results page of A 488/12	nnexation PDF's) <u>Effective Date</u> : <u>Authority Date</u> :	•



# **Contacts Profile**

Created on 5/3/2024 12:49:31PM

# Town of Stavely

Web Site: <u>www.stavely.ca</u> Email: info@stavely.ca

# Hours of Operation:

8:00am-4:00pm Mon-Fri

Mayor Gentry Hall Email:

#### Councillors

Janice Binmore Don Norby Dale Gugala Michael Varey

Tim Martin Ramona Whittingham

#### **Chief Administrative Officer**

Dacia Sundquist Email: cao@stavely.ca

#### MLA & Constituency

Chelsae Petrovic, Livingstone-Macleod

The Municipal Profiles are a compilation of statistical, financial, and other information about municipalities in the Province of Alberta. The information is based on reports submitted and data made available to Alberta Municipal Affairs as of today. The Ministry is not responsible for the accuracy of the information. Users are encouraged to verify the accuracy of the information contained in the Municipal Profiles before relying on it

Municipal Code: 0297

PO Box 249 Stavely, AB T0L 1Z0 Phone: 403-549-3761 Fax: 403-549-3743



Town of Stavely

# **Statistics Profile**

Created on 5/3/2024 12:51:08PM

Municipal Code:0297

### Membership in regional services commissions

**Oldman River Regional Services Commission** 

Willow Creek Regional Waste Management Services Commission

	<u>2021</u>	<u>2020</u>	<u>2019</u>	<u>2018</u>	<u>2017</u>
Population			541	541	541
Total Full-Time Municipal Positions	4	4	4	4	4
Total Area of Municipality (Hectares)	177.0	177.0	177.0	177.4	177.4
Number of Hamlets (Specialized Municipalities & Municipal Districts Only)					
Length of all Open Roads Maintained (Kilometers)	41.62	41.62	41.62	41.62	41.62
Water Mains Length (Kilometers)	10.14	10.14	10.14	10.14	10.14
Wastewater Mains Length (Kilometers)	10.35	10.35	10.35	10.35	10.35
Storm Drainage Mains Length (Kilometers)					
Number of Residences (Summer Villages Only)					
Number of Dwelling Units	289	289	288	287	287



Municipal Code: 0297

Created on 5/3/2024 12:52:33PM

### Town of Stavely

	<u>2021</u>	<u>2020</u>	<u>2019</u>
Assets			
Cash and Temporary Investments	\$1,288,065	\$1,335,517	\$1,106,773
Taxes & Grants in Place of Taxes Receivable			
Current	27,353	56,996	54,780
Arrears	4,964	10,483	22,353
Allowance	0	0	0
Receivable From Other Governments	606,610	366,731	196,532
Loans Receivable	0	0	0
Trade and Other Receivables	49,304	41,508	47,463
Debt Charges Recoverable	0	0	0
Inventories Held for Resale			
Land	435,112	264,972	264,972
Other	0	0	0
Long Term Investments	0	0	0
Other Current Assets	0	0	0
Other Long Term Assets	0	0	0
Total Financial Assets —	\$2,411,408	\$2,076,207	\$1,692,873
Temporary Loans Payable	\$0	\$0	\$0
Payable to Other Governments	0	0	0
Accounts Payable & Accrued Liabilities	26,410	55,487	101,935
Deposit Liabilities	23,693	22,020	28,350
Deferred Revenue	983,548	895,576	594,930
Long Term Debt	279,415	153,116	180,816
Other Current Liabilities	0	0	0
Other Long Term Liabilities	0	0	0
Total Liabilities	\$1,313,066	\$1,126,199	\$906,031
Net Financial Assets (Net Debt)	\$1,098,342	\$950,008	\$786,842
Non-Financial Assets			
Tangible Capital Assets	\$5,650,948	\$5,793,003	\$5,992,371
Inventory for Consumption	0	0	0
Prepaid Expenses	0	0	0
Total Non-Financial Assets	\$5,650,948	\$5,793,003	\$5,992,371
Accumulated Surplus	\$6,749,290	\$6,743,011	\$6,779,213



Created on 5/3/2024 12:52:33PM

Town of Stavely		Mu	nicipal Code: 0297
	<u>2021</u>	<u>2020</u>	<u>2019</u>
Accumulated Surplus			
Unrestricted Surplus	770,563	704,873	569,407
Restricted Surplus	453,194	398,251	398,251
Equity in Tangible Capital Assets	5,525,533	5,639,887	5,811,555

	<u>2021</u>	<u>2020</u>	<u>2019</u>
Debt Limit Information			
Debt limit	1,543,042	1,404,479	1,235,043
Actual debt	279,415	153,116	180,816
Debt servicing limit	257,174	234,080	205,841
Actual servicing	46,384	31,911	33,618
Education Taxes	175,922	157,178	154,376



### Property Tax Rates Profile

Created on 5/3/2024 12:53:45PM

## Town of Stavely

Municipal Code: 0297

#### Property Tax Rates (expressed in mills)

2022	<u>Residential/</u> <u>Farmland</u>	<u>Non-Residential</u>
Municipal Tax Rate	7.2365	6.2625
Education - Alberta School Foundation Fund Tax Rate	2.6086	3.8316
Allowance For Non-Collection of Requisitioned Taxes	0	0
Seniors Lodge Accommodation Tax Rate	0.2594	0.2594

2021	<u>Residential/</u> <u>Farmland</u>	<u>Non-Residential</u>
Municipal Tax Rate	6.9821	6.0833
Education - Alberta School Foundation Fund Tax Rate	2.6214	3.7521
Allowance For Non-Collection of Requisitioned Taxes	0	0
Seniors Lodge Accommodation Tax Rate	0.2597	0.2597

2020	<u>Residential/</u> <u>Farmland</u>	Non-Residential
Municipal Tax Rate	6.5465	5.7338
Education - Alberta School Foundation Fund Tax Rate	2.5201	2.4978
Allowance For Non-Collection of Requisitioned Taxes	0	0
Seniors Lodge Accommodation Tax Rate	0.2492	0.2492

1berta Government

#### Assessment Profile

Created on 5/3/2024 12:55:16PM

Town of Stavely		Ν	lunicipal Code: 0297
	<u>2024</u>	<u>2023</u>	<u>2022</u>
Equalized Assessment			
Residential	\$55,138,384	\$52,012,692	\$50,551,011
Farmland	29,120	29,120	29,120
Non-residential	10,865,528	10,843,321	10,234,936
Non-residential linear	1,071,200	899,610	888,110
Non-residential railway	0	0	0
Non-res. co-generating M&E	0	0	0
Machinery and equipment	868,640	839,560	842,410
Total	\$67,972,872	\$64,624,303	\$62,545,587
Equalized municipal tax rates*	0	0	0.0069
* The formula is to divide prior year's Municipal F	Property Taxes by current y	ear's Total Equalized Asse	essment
Assessment Statistics			
Total assessment services cost	\$0	\$0	\$0
Number of Asst. Complaints Heard by Assessment Review Board	0	0	0

Gover	rnment		Created on 5/3/2024 12:47:33PM	
Town c	of Stettle	er		Municipal Code: 0.
Location I	Descriptio	n	View Location Map (url to the pdf location map)	
Twp	Rge	Mer	Longitude	Latitude
39	19	W4	112°43'	52°19'
ncorpora	tion Histor	у У	Stettler No. 6	
ncorpora	tion Histor	у У	Stettler No. 6 nt Search (url to search results page of Annexation PDF's)	
Incorpora <u>Municipal</u> <u>Status</u> :	tion Histor Boundary Tow	<b>y</b> Docume	nt Search (url to search results page of Annexation PDF's) <u>Effective Date</u> :	November 23, 1906
Incorpora <u>Municipal</u> <u>Status</u> : <u>Authority</u>	tion Histor Boundary Tow : Orde	<b>y</b> Docume n er in Cou	nt Search (url to search results page of Annexation PDF's) <u>Effective Date</u> : uncil 631/06 <u>Authority Date</u> :	,
Incorpora <u>Municipal</u> <u>Status</u> : <u>Authority</u> <u>Gazette</u> :	tion Histor Boundary Tow : Orde	<b>y</b> Docume n er in Cou 15, 1900	nt Search (url to search results page of Annexation PDF's) <u>Effective Date</u> : uncil 631/06 <u>Authority Date</u> : 6, p. 4	,
Incorpora <u>Municipal</u> <u>Status</u> : <u>Authority</u> <u>Gazette</u> :	tion Histor Boundary Tow : Orde	<b>y</b> Docume n er in Cou 15, 1900	nt Search (url to search results page of Annexation PDF's) <u>Effective Date</u> : uncil 631/06 <u>Authority Date</u> :	,
Incorpora <u>Municipal</u> <u>Status</u> : <u>Authority</u> <u>Gazette</u> : <u>Comment</u>	tion Histor Boundary Tow : Orde	<b>y</b> Docume n er in Cou 15, 1900 cted as th	nt Search (url to search results page of Annexation PDF's) <u>Effective Date</u> : uncil 631/06 <u>Authority Date</u> : 6, p. 4	,
Incorpora	tion Histor Boundary Tow : Orde Dec ts: Erec Villa	<b>y</b> Docume n er in Cou 15, 1900 cted as th ge	nt Search (url to search results page of Annexation PDF's) <u>Effective Date</u> : uncil 631/06 6, p. 4 he Town of Stettler.	November 23, 1906 June 30, 1906
Incorpora <u>Municipal</u> <u>Status</u> : <u>Authority</u> <u>Gazette</u> : <u>Comment</u> <u>Status</u> :	tion Histor Boundary Tow : Orde Dec ts: Erec Villa : Orde	<b>y</b> Docume n er in Cou 15, 1900 cted as th ge	nt Search (url to search results page of Annexation PDF's) Effective Date: uncil 631/06 6, p. 4 he Town of Stettler. Effective Date:	November 23, 1906 June 30, 1906



### **Contacts Profile**

Created on 5/3/2024 12:49:32PM

### Town of Stettler

#### Web Site: <u>www.stettler.net</u> Email: townoffice@stettler.net

Hours of Operation: 8:30am-4:30pm Mon-Fri

Mayor Sean Nolls Email: snolls@stettler.net

#### Councillors

Kurt Baker Scott Pfeiffer Cheryl Barros Travis Randell Gord Lawlor Wayne Smith

#### **Chief Administrative Officer**

Leann Graham Email: lgraham@stettler.net

#### **MLA & Constituency**

Honourable Nate Horner, Drumheller-Stettler

The Municipal Profiles are a compilation of statistical, financial, and other information about municipalities in the Province of Alberta. The information is based on reports submitted and data made available to Alberta Municipal Affairs as of today. The Ministry is not responsible for the accuracy of the information. Users are encouraged to verify the accuracy of the information contained in the Municipal Profiles before relying on it

Municipal Code: 0298

PO Box 280 Stettler, AB T0C 2L0 Phone: 403-742-8305 Fax: 403-742-1404



Statistics Profile Created on 5/3/2024 12:51:08PM

### Town of Stettler

Municipal Code:0298

#### Membership in regional services commissions

(None)

	<u>2021</u>	<u>2020</u>	<u>2019</u>	<u>2018</u>	<u>2017</u>
Population			5,952	5,952	5,952
Total Full-Time Municipal Positions	53	53	53	51	49
Total Area of Municipality (Hectares)	1,379.0	1,379.0	1,379.0	1,369.0	1,369.0
Number of Hamlets (Specialized Municipalities & Municipal Districts Only)					
Length of all Open Roads Maintained (Kilometers)	93.73	90.68	90.68	90.68	91.03
Water Mains Length (Kilometers)	66.31	67.87	67.28	67.28	62.19
Wastewater Mains Length (Kilometers)	59.79	58.90	58.73	58.73	58.40
Storm Drainage Mains Length (Kilometers)	26.13	25.90	25.90	25.90	24.65
Number of Residences (Summer Villages Only)					
Number of Dwelling Units	2,384	2,440	2,436	2,433	2,423

nonta 1

Created on 5/3/2024 12:52:33PM

#### Town of Stettler

<u>2021</u> 2020 <u>2019</u> Assets \$10,840,417 \$10,379,895 \$12,165,640 Cash and Temporary Investments Taxes & Grants in Place of Taxes Receivable Current 186,599 227,513 155,837 Arrears 68,378 70,808 119,824 (12,511)(12,511)(12,511)Allowance **Receivable From Other Governments** 1,742,108 780,703 473,480 Loans Receivable 0 0 Trade and Other Receivables 1,383,512 1,939,990 1.872.379 **Debt Charges Recoverable** 0 0 Inventories Held for Resale Land 0 0 393,882 Other 0 0 40 40 Long Term Investments 11,899 4,529 Other Current Assets Other Long Term Assets 1,084,291 1,210,611 1,337,046 **Total Financial Assets** \$16,629,956 \$15,062,100 \$14,719,872 Liabilities \$0 \$0 **Temporary Loans Payable** Payable to Other Governments 477.647 106.042 172.784 2,382,446 1,700,508 Accounts Payable & Accrued Liabilities 1,424,058 **Deposit Liabilities** 27,200 22,500 22,275 **Deferred Revenue** 2,947,820 2,072,868 1,894,505 Long Term Debt 4.504.845 5,004,359 5,482,521 Other Current Liabilities 0 0 100,147 105,359 Other Long Term Liabilities 105,359 105,359 **Total Liabilities** \$9,486,929 \$9,693,574 \$9,478,099 \$7,143,027 \$5,368,526 \$5,241,773 Net Financial Assets (Net Debt) **Non-Financial Assets** \$89,622,586 \$91,955,272 \$95,362,814 **Tangible Capital Assets** Inventory for Consumption 0 0

#### 8.888 Prepaid Expenses 15.311 15,459 **Total Non-Financial Assets** \$90,365,356 \$92,659,465 \$95,378,273 **Accumulated Surplus** <u>\$97,508,383</u> \$98,027,991 \$100,620,046

The Municipal Profiles are a compilation of statistical, financial, and other information about municipalities in the Province of Alberta . The information is based on reports submitted and data made available to Alberta Municipal Affairs as of today. The Ministry is not responsible for the accuracy of the information. Users are encouraged to verify the accuracy of the information contained in the Municipal Profiles before relvina on it

Municipal Code: 0298

0

0

0

40

0

\$0

0



Created on 5/3/2024 12:52:33PM

Town of Stettler		М	unicipal Code: 0298
Accumulated Surplus	<u>2021</u>	<u>2020</u>	<u>2019</u>
Unrestricted Surplus	2,636,118	2,529,995	2,524,885
Restricted Surplus	9,754,524	8,547,083	8,214,868
Equity in Tangible Capital Assets	85,117,741	86,950,913	89,880,293

	<u>2021</u>	<u>2020</u>	<u>2019</u>
Debt Limit Information			
Debt limit	23,841,722	24,077,771	24,368,126
Actual debt	4,504,845	5,004,359	5,482,521
Debt servicing limit	3,973,620	4,012,962	4,061,354
Actual servicing	666,211	699,518	699,519
Education Taxes	2,315,601	2,326,436	2,314,983



### Property Tax Rates Profile

Created on 5/3/2024 12:53:45PM

### Town of Stettler

Municipal Code: 0298

#### Property Tax Rates (expressed in mills)

2022	<u>Residential/</u> <u>Farmland</u>	<u>Non-Residential</u>
Municipal Tax Rate	6.8362	9.1351
Education - Alberta School Foundation Fund Tax Rate	2.6233	3.9523
Allowance For Non-Collection of Requisitioned Taxes	0	0
Seniors Lodge Accommodation Tax Rate	0.4714	0.4714

2021	<u>Residential/</u> <u>Farmland</u>	Non-Residential
Municipal Tax Rate	6.8886	9.0052
Education - Alberta School Foundation Fund Tax Rate	2.5972	3.6812
Allowance For Non-Collection of Requisitioned Taxes	0	0
Seniors Lodge Accommodation Tax Rate	0.4668	0.4668

2020	<u>Residential/</u> <u>Farmland</u>	Non-Residential
Municipal Tax Rate	6.8380	8.9968
Education - Alberta School Foundation Fund Tax Rate	2.4828	3.5816
Allowance For Non-Collection of Requisitioned Taxes	0	0
Seniors Lodge Accommodation Tax Rate	0.4441	0.4441

1berta Government

#### Assessment Profile

Created on 5/3/2024 12:55:16PM

Town of Stettler			Municipal Code: 0298
	<u>2024</u>	<u>2023</u>	<u>2022</u>
Equalized Assessment			
Residential	\$568,365,870	\$560,162,591	\$539,706,203
Farmland	392,280	392,870	395,220
Non-residential	227,948,276	225,729,206	234,955,307
Non-residential linear	12,358,840	12,042,800	11,847,960
Non-residential railway	0	0	0
Non-res. co-generating M&E	0	0	0
Machinery and equipment	107,500	105,060	93,230
Total =	\$809,172,766	\$798,432,527	\$786,997,920
Equalized municipal tax rates*	0	0	0.0076
* The formula is to divide prior year's Municipal	Property Taxes by current y	vear's Total Equalized Ass	essment
Assessment Statistics			
Total assessment services cost	\$0	\$0	\$0
Number of Asst. Complaints Heard by Assessment Review Board	0	0	0

Govern	nment		cation and History Profile reated on 5/3/2024 12:47:34PM		
Town of	f Stony	Plain			Municipal Code: 03
Location D	escriptio	n <u>V</u>	iew Location Map (url to the pdf location m	ap)	
<b>Twp</b> 52	Rge 1	Mer W5		Longitude 114°0'	Latitude 53°32'
ncorporati	ion Histor	ry			
Incorporati <u>Municipal E</u> <u>Status</u> : <u>Authority</u> : <u>Gazette</u> : <u>Comments</u>	Boundary Tow Proo Dec	n Clamation C 31, 1908, j	order in Council 588/08	xation PDF's) <u>Effective Date</u> : Authority Date:	December 10, 1908 December 10, 1908



### **Contacts Profile**

Created on 5/3/2024 12:49:32PM

### Town of Stony Plain

#### Web Site: <u>www.stonyplain.com</u> Email: info@stonyplain.com

#### Hours of Operation:

8:30am-4:30pm Mon-Fri

#### Mayor

William Choy Email: wchoy@stonyplain.com

#### Councillors

Justin Anderson Melanie Loyns Pat Hansard Eric Meyer Justin Laurie Harold Pawlechko

#### **Town Manager**

Tom Goulden Email: tgoulden@stonyplain.com

#### **MLA & Constituency**

Honourable Searle Turton, Spruce Grove-Stony Plain

The Municipal Profiles are a compilation of statistical, financial, and other information about municipalities in the Province of Alberta. The information is based on reports submitted and data made available to Alberta Municipal Affairs as of today. The Ministry is not responsible for the accuracy of the information. Users are encouraged to verify the accuracy of the information contained in the Municipal Profiles before relying on it

Municipal Code: 0301

4905 - 51 Avenue Stony Plain, AB T7Z 1Y1 **Phone:** 780-963-2151 **Fax:** 780-963-2197



#### Statistics Profile Created on 5/3/2024 12:51:09PM

Town of Stony Plain

Municipal Code:0301

#### Membership in regional services commissions

Alberta Capital Region Wastewater Commission

Capital Region Assessment Services Commission

Capital Region Parkland Water Services Commission

	<u>2021</u>	<u>2020</u>	<u>2019</u>	<u>2018</u>	<u>2017</u>
Population			17,842	17,189	17,189
Total Full-Time Municipal Positions	136	129	127	126	110
Total Area of Municipality (Hectares)	3,686.0	3,686.0	3,686.0	3,688.0	3,688.0
Number of Hamlets (Specialized Municipalities & Municipal Districts Only)					
Length of all Open Roads Maintained (Kilometers)	119.17	170.70	164.67	164.10	161.90
Water Mains Length (Kilometers)	106.20	105.60	105.30	102.90	98.40
Wastewater Mains Length (Kilometers)	105.90	105.90	105.60	102.60	100.40
Storm Drainage Mains Length (Kilometers)	72.70	68.70	67.90	67.90	61.00
Number of Residences (Summer Villages Only)					
Number of Dwelling Units	7,778	7,697	7,632	7,171	7,149



Created on 5/3/2024 12:52:34PM

### Town of Stony Plain

Municipal Code: 0301

Accesta	<u>2021</u>	<u>2020</u>	<u>2019</u>
Assets	\$9,940,543	\$12,979,789	\$16,351,615
Cash and Temporary Investments Taxes & Grants in Place of Taxes Receivable	\$9,940,043	\$12,979,709	\$10,551,015
	715,056	1,455,812	703,726
Current Arrears	233,623	268,584	298,479
Allowance	233,023	200,504	290,479
Receivable From Other Governments	737,751	1,046,002	755,216
Loans Receivable	0	0	00,210
Trade and Other Receivables	6,676,676	7,727,450	5,518,464
Debt Charges Recoverable	0,070,070	0	0,010,404
Inventories Held for Resale	Ū	Ŭ	0
Land	117,990	117,990	117,990
Other	0	0	0
Long Term Investments	29,003,153	15,693,754	16,163,664
Other Current Assets	0	0	0
Other Long Term Assets	0	0	0
	\$47,424,792	\$39,289,381	\$39,909,154
Liabilities <sup>–</sup>		+;=-;	+;;;
Temporary Loans Payable	\$0	\$0	\$0
Payable to Other Governments	0	0	0
Accounts Payable & Accrued Liabilities	9,310,684	7,645,572	9,502,929
Deposit Liabilities	2,216,260	2,709,453	2,685,991
Deferred Revenue	7,782,291	13,533,464	15,294,125
Long Term Debt	31,449,538	21,321,648	22,755,003
Other Current Liabilities	0	0	0
Other Long Term Liabilities	0	0	0
Total Liabilities	\$50,758,773	\$45,210,137	\$50,238,048
Net Financial Assets (Net Debt)	\$(3,333,981)	\$(5,920,756)	\$(10,328,894)
Non-Financial Assets			
Tangible Capital Assets	\$244,676,873	\$238,448,000	\$232,194,703
Inventory for Consumption	103,813	101,757	118,563
Prepaid Expenses	173,349	150,010	120,087
Total Non-Financial Assets	\$244,954,035	\$238,699,767	\$232,433,353
Accumulated Surplus	\$241,620,054	\$232,779,011	\$222,104,459



Created on 5/3/2024 12:52:34PM

Town of Stony Plain		M	unicipal Code: 0301
	<u>2021</u>	<u>2020</u>	<u>2019</u>
Accumulated Surplus			
Unrestricted Surplus	1,343,228	387,036	827,867
Restricted Surplus	13,956,077	13,692,267	11,606,135
Equity in Tangible Capital Assets	226,320,749	218,699,708	209,670,457

	<u>2021</u>	<u>2020</u>	<u>2019</u>
Debt Limit Information			
Debt limit	64,410,897	64,065,363	59,377,073
Actual debt	31,449,538	21,321,648	22,755,003
Debt servicing limit	10,735,150	10,677,561	9,896,179
Actual servicing	2,508,311	2,159,322	2,159,322
Education Taxes	7,548,532	7,494,367	7,444,313



### Property Tax Rates Profile

Created on 5/3/2024 12:53:45PM

### Town of Stony Plain

Municipal Code: 0301

#### Property Tax Rates (expressed in mills)

2022	<u>Residential/</u> <u>Farmland</u>	<u>Non-Residential</u>
Municipal Tax Rate	6.4768	8.1564
Education - Alberta School Foundation Fund Tax Rate	2.6398	3.9265
Allowance For Non-Collection of Requisitioned Taxes	0	0
Seniors Lodge Accommodation Tax Rate	0.0715	0.0715

2021	<u>Residential/</u> <u>Farmland</u>	<u>Non-Residential</u>
Municipal Tax Rate	6.4120	7.8020
Education - Alberta School Foundation Fund Tax Rate	2.6470	2.6470
Allowance For Non-Collection of Requisitioned Taxes	0	0
Seniors Lodge Accommodation Tax Rate	0.0520	0.0520

2020	<u>Residential/</u> <u>Farmland</u>	Non-Residential
Municipal Tax Rate	6.2880	7.4430
Education - Alberta School Foundation Fund Tax Rate	2.5320	3.5550
Allowance For Non-Collection of Requisitioned Taxes	0	0
Seniors Lodge Accommodation Tax Rate	0.0530	0.0530

#### **Assessment Profile**

1berta

Government

Created on 5/3/2024 12:55:16PM

Town of Stony Plain			Municipal Code: 0301
	<u>2024</u>	<u>2023</u>	<u>2022</u>
Equalized Assessment			
Residential	\$2,489,412,751	\$2,309,290,485	\$2,231,649,183
Farmland	980,320	982,360	962,610
Non-residential	485,288,029	440,230,098	441,852,373
Non-residential linear	30,810,890	29,160,610	28,232,300
Non-residential railway	0	0	0
Non-res. co-generating M&E	0	0	0
Machinery and equipment	725,520	639,360	532,930
Total =	\$3,007,217,510	\$2,780,302,913	\$2,703,229,396
Equalized municipal tax rates*	0	0	0.0066
* The formula is to divide prior year's Municipal	Property Taxes by current	year's Total Equalized As	sessment
Assessment Statistics			
Total assessment services cost	\$0	\$0	\$0
Number of Asst. Complaints Heard by Assessment Review Board	0	0	0

Gove	erta) ernment	Location and Hi Created on 5/3/2024	•	
Town	of Strath	nmore		Municipal Code: 03
Location	Descriptio	n <u>View Location Map</u> (u	rl to the pdf location map)	
Twp	Rge	Mer	Longitude	Latitude
24	25	W4	113°23'	51°3'
Incorpora	ation Histo	-		
Incorpora Municipa	ation Histor	<b>ry</b> <u>Document Search</u> (url to search	h results page of Annexation PDF's)	hiti 00 4044
Incorpora Municipa <u>Status</u> :	ation Histor I Boundary Tow	<b>ry</b> <u>Document Search</u> (url to search	Effective Date:	July 06, 1911
Incorpora <u>Municipa</u> <u>Status</u> : Authority	ation Histor I Boundary Tow <u>y</u> : Ord	ry Document Search (url to search m er in Council 543/11		•
Incorpora <u>Municipa</u> <u>Status</u> : <u>Authority</u> <u>Gazette</u> :	ation Histor I Boundary Tow <u>y</u> : Ord Jul :	<b>ry</b> <u>Document Search</u> (url to search m er in Council 543/11 31, 1911, p. 452	<u>Effective Date</u> : <u>Authority Date</u> :	•
Incorpora <u>Municipa</u> <u>Status</u> : <u>Authority</u> <u>Gazette</u> :	ation Histor I Boundary Tow <u>y</u> : Ord Jul :	ry Document Search (url to search m er in Council 543/11	<u>Effective Date</u> : <u>Authority Date</u> :	•
Incorpora <u>Municipa</u> <u>Status</u> : Authority	ation Histor I Boundary Tow <u>y</u> : Ord Jul :	<b>ry</b> <u>Document Search</u> (url to search on er in Council 543/11 31, 1911, p. 452 cted as the Town of Strathmore.	<u>Effective Date</u> : <u>Authority Date</u> :	July 06, 1911 July 21, 1911 March 20, 1908
Incorpora <u>Municipa</u> <u>Status</u> : <u>Authority</u> <u>Gazette</u> : <u>Commen</u>	ation Histor I Boundary Tow y: Ord Jul : nts: Erec Villa	<b>ry</b> <u>Document Search</u> (url to search on er in Council 543/11 31, 1911, p. 452 cted as the Town of Strathmore.	<u>Effective Date</u> : <u>Authority Date</u> :	July 21, 1911
Incorpora Municipa Status: Authority Gazette: Commen Status:	ation Histor I Boundary Tow y: Ord Jul 3 Jul 3 J	<b>ry</b> <u>Document Search</u> (url to search on er in Council 543/11 31, 1911, p. 452 cted as the Town of Strathmore.	Effective Date: Authority Date: Effective Date:	July 21, 1911 March 20, 1908



### **Contacts Profile**

Created on 5/3/2024 12:49:33PM

### Town of Strathmore

Web Site: <u>www.strathmore.ca</u> Email: webadmin@strathmore.ca

#### Hours of Operation:

8:30am-4:30pm Mon-Fri

#### Mayor

Patrick Fule Email: pat.fule@strathmore.ca

#### Councillors

Melissa Langmaid Denise Peterson Debbie Mitzner Richard Wegener Jason Montgomery Brent Wiley

#### **Chief Administrative Officer**

Kevin Scoble Email: kevin.scoble@strathmore.ca

#### MLA & Constituency

Chantelle de Jonge, Chestermere-Strathmore

The Municipal Profiles are a compilation of statistical, financial, and other information about municipalities in the Province of Alberta. The information is based on reports submitted and data made available to Alberta Municipal Affairs as of today. The Ministry is not responsible for the accuracy of the information. Users are encouraged to verify the accuracy of the information contained in the Municipal Profiles before relying on it

Municipal Code: 0303

Fax: 403-934-4713

Strathmore, AB T1P 1K2 Phone: 403-934-3133

1 Parklane Drive, P.O. Box 2280



### Statistics Profile Created on 5/3/2024 12:51:09PM

### Town of Strathmore

Municipal Code:0303

#### Membership in regional services commissions

(None)

	<u>2021</u>	<u>2020</u>	<u>2019</u>	<u>2018</u>	<u>2017</u>
Population			13,528	13,528	13,756
Total Full-Time Municipal Positions	94	94	109	109	84
Total Area of Municipality (Hectares)	2,800.0	2,800.0	2,800.0	2,567.3	2,567.3
Number of Hamlets (Specialized Municipalities & Municipal Districts Only)					
Length of all Open Roads Maintained (Kilometers)	118.89	115.60	115.60	110.60	110.60
Water Mains Length (Kilometers)	135.40	135.40	135.40	135.40	135.40
Wastewater Mains Length (Kilometers)	99.89	108.60	108.60	108.60	108.60
Storm Drainage Mains Length (Kilometers)	56.40	56.40	56.40	56.40	56.40
Number of Residences (Summer Villages Only)					
Number of Dwelling Units	5,989	5,989	5,989	5,989	5,931



Created on 5/3/2024 12:52:34PM

### Town of Strathmore

Municipal Code: 0303

Accesto	<u>2021</u>	<u>2020</u>	<u>2019</u>
Assets	¢4 065 699	¢1 060 205	¢2 544 054
Cash and Temporary Investments Taxes & Grants in Place of Taxes Receivable	\$4,965,688	\$1,868,305	\$3,541,954
	201 156	202 769	457 470
Current	391,156	393,768	457,470
Arrears	153,799 0	206,878 0	133,204 0
Allowance Receivable From Other Governments	901,266	381,977	0
Loans Receivable	901,200	0	0
	1,194,587	1,703,082	2,081,763
Trade and Other Receivables	1,194,587	1,703,082	2,081,703
Debt Charges Recoverable Inventories Held for Resale	0	0	0
Land	0	0	0
Other	0	0	0
	13,747,585	15,272,441	16,090,781
Long Term Investments Other Current Assets	13,747,585	13,272,441	10,090,781
Other Long Term Assets	0	0	0
Total Financial Assets	\$21,354,081	\$19,826,451	\$22,305,172
Liabilities		\$15,020,451 	\$22,305,172
Temporary Loans Payable	\$0	\$0	\$0
Payable to Other Governments	0	0	0
Accounts Payable & Accrued Liabilities	3,851,821	4,569,072	5,000,383
Deposit Liabilities	823,659	785,031	706,412
Deferred Revenue	1,934,614	1,782,672	1,630,094
Long Term Debt	22,581,693	24,414,007	18,950,159
Other Current Liabilities	0	0	0
Other Long Term Liabilities	0	0	0
Total Liabilities	\$29,191,787	\$31,550,782	\$26,287,048
Net Financial Assets (Net Debt)	\$(7,837,706)	\$(11,724,331)	\$(3,981,876)
Non-Financial Assets			
Tangible Capital Assets	\$218,228,452	\$218,149,741	\$206,535,961
Inventory for Consumption	0	0	0
Prepaid Expenses	271,432	161,073	257,206
Total Non-Financial Assets	\$218,499,884	\$218,310,814	\$206,793,167
Accumulated Surplus	\$210,662,178	\$206,586,483	\$202,811,291



Created on 5/3/2024 12:52:34PM

Town of Strathmore		Μ	lunicipal Code: 0303
	<u>2021</u>	<u>2020</u>	<u>2019</u>
Accumulated Surplus			
Unrestricted Surplus	3,642,751	253,618	68,015
Restricted Surplus	8,960,081	9,394,961	9,291,019
Equity in Tangible Capital Assets	198,059,346	196,937,904	193,452,257

	<u>2021</u>	<u>2020</u>	<u>2019</u>
Debt Limit Information			
Debt limit	47,694,728	47,459,034	42,881,718
Actual debt	22,581,693	24,414,007	18,950,160
Debt servicing limit	7,949,121	7,909,839	7,146,953
Actual servicing	3,700,245	3,644,454	1,967,955
Education Taxes	5,436,377	5,552,663	5,511,584



### Property Tax Rates Profile

Created on 5/3/2024 12:53:46PM

### Town of Strathmore

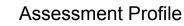
Municipal Code: 0303

#### Property Tax Rates (expressed in mills)

2022	<u>Residential/</u> <u>Farmland</u>	<u>Non-Residential</u>
Municipal Tax Rate	6.7750	8.3400
Education - Alberta School Foundation Fund Tax Rate	2.6220	3.8400
Allowance For Non-Collection of Requisitioned Taxes	0	0
Seniors Lodge Accommodation Tax Rate	0.0750	0.0750

2021	<u>Residential/</u> <u>Farmland</u>	Non-Residential
Municipal Tax Rate	6.5200	7.8750
Education - Alberta School Foundation Fund Tax Rate	2.5700	3.7050
Allowance For Non-Collection of Requisitioned Taxes	0	0
Seniors Lodge Accommodation Tax Rate	0.0750	0.0750

2020	<u>Residential/</u> <u>Farmland</u>	Non-Residential
Municipal Tax Rate	6.4520	7.7930
Education - Alberta School Foundation Fund Tax Rate	2.6160	3.7720
Allowance For Non-Collection of Requisitioned Taxes	0	0
Seniors Lodge Accommodation Tax Rate	0.0740	0.0740



1berta

Government

Created on 5/3/2024 12:55:17PM

Town of Strathmore			Municipal Code: 0303
	<u>2024</u>	<u>2023</u>	<u>2022</u>
Equalized Assessment			
Residential	\$1,858,132,356	\$1,713,450,454	\$1,614,920,482
Farmland	404,780	404,540	404,540
Non-residential	296,099,854	299,986,775	304,092,725
Non-residential linear	56,676,460	19,989,310	19,643,590
Non-residential railway	0	0	0
Non-res. co-generating M&E	0	0	0
Machinery and equipment	620,390	383,760	379,730
Total =	\$2,211,933,840	\$2,034,214,839	\$1,939,441,067
Equalized municipal tax rates*	0	0	0.0067
* The formula is to divide prior year's Municipal	I Property Taxes by current	year's Total Equalized As	sessment
Assessment Statistics			
Total assessment services cost	\$0	\$0	\$0
Number of Asst. Complaints Heard by Assessment Review Board	0	0	0

Gove	encolor ernment		Created on 5/3/2024 12:47:34PM	
Town	of Sund	re		Municipal Code: 03
Location	Descriptio	n	View Location Map (url to the pdf location map)	
Twp	Rge	Mer	Longitude	Latitude
33	5	W5	114°38'	51°48'
ncorpora	ation Histor	ry	/iew County	
Incorpora	ation Histor	ry	/iew County nt Search (url to search results page of Annexation PDF's)	
Incorpora Municipa	ation Histor	r <b>y</b> Docume		
Incorpora <u>Municipa</u> <u>Status</u> :	ation Histor I Boundary Tow	r <b>y</b> <u>Docume</u> n	nt Search (url to search results page of Annexation PDF's)	January 01, 1956 February 13, 1956
Incorpora <u>Municipa</u> <u>Status</u> : <u>Authority</u> <u>Gazette</u> :	ation Histor I Boundary Τοw <u>ζ</u> : Orda Mar	r <b>y</b> Docume n er in Cou 15, 1956	nt Search (url to search results page of Annexation PDF's) Effective Date: uncil 180/56 Authority Date: 6, p. 406	
Incorpora <u>Municipa</u> <u>Status</u> : <u>Authority</u> <u>Gazette</u> :	ation Histor I Boundary Τοw <u>ζ</u> : Orda Mar	r <b>y</b> Docume n er in Cou 15, 1956	nt Search (url to search results page of Annexation PDF's) <u>Effective Date</u> : uncil 180/56 <u>Authority Date</u> :	
Incorpora <u>Municipa</u> <u>Status</u> : <u>Authority</u> <u>Gazette</u> : <u>Commen</u>	ation Histor I Boundary Τοw <u>ζ</u> : Orda Mar	r <b>y</b> Docume n er in Cou 15, 1956 ned as th	nt Search (url to search results page of Annexation PDF's) Effective Date: uncil 180/56 Authority Date: 6, p. 406	February 13, 1956
Incorpora	ation Histor I Boundary Τοw ζ: Ord Mar <u>tts</u> : Forr Villa	r <b>y</b> Docume n er in Cou 15, 1956 ned as th	nt Search (url to search results page of Annexation PDF's) uncil 180/56 6, p. 406 he Town of Sundre. <u>Effective Date</u> : <u>Effective Date</u> : <u>Effective Date</u> :	
Incorpora <u>Municipa</u> <u>Status</u> : <u>Authority</u> <u>Gazette</u> : <u>Commen</u> <u>Status</u> :	ation Histor I Boundary Tow <u>μ</u> : Ord Mar <u>μts</u> : Forr Villa <u>μ</u> : Mini	r <b>y</b> Docume n er in Cou 15, 1956 ned as th	nt Search (url to search results page of Annexation PDF's) Effective Date: Authority Date: 6, p. 406 he Town of Sundre. Effective Date: Authority Date: Order	February 13, 1956 December 31, 1949

The Municipal Profiles are a compilation of statistical, financial, and other information about municipalities in the Province of Alberta. The information is based on reports submitted and data made available to Alberta Municipal Affairs as of today. The Ministry is not responsible for the accuracy of the information. Users are encouraged to verify the accuracy of the information contained in the Municipal Profiles before relving on it



### **Contacts Profile**

Created on 5/3/2024 12:49:33PM

### Town of Sundre

#### Web Site: <u>www.sundre.com</u> Email: townmail@sundre.com

#### Hours of Operation:

8:00am-4:00pm Mon-Fri

#### Mayor

Richard Warnock Email: richard.w@sundre.com

#### Councillors

Connie Anderson Jaime Marr Todd Dalke Owen Petersen Paul Isaac Chris Vardas

#### **Chief Administrative Officer**

Linda Nelson
Email: linda.n@sundre.com

#### **MLA & Constituency**

Honourable Jason Nixon, Rimbey-Rocky Mountain House-Sundre

The Municipal Profiles are a compilation of statistical, financial, and other information about municipalities in the Province of Alberta. The information is based on reports submitted and data made available to Alberta Municipal Affairs as of today. The Ministry is not responsible for the accuracy of the information. Users are encouraged to verify the accuracy of the information contained in the Municipal Profiles before relying on it

Municipal Code: 0307

PO Box 420 Sundre, AB TOM 1X0 Phone: 403-638-3551 Fax: 403-638-2100



#### Statistics Profile Created on 5/3/2024 12:51:09PM

### Town of Sundre

Municipal Code:0307

#### Membership in regional services commissions

Mountain View Regional Waste Management Commission

	<u>2021</u>	<u>2020</u>	<u>2019</u>	<u>2018</u>	<u>2017</u>
Population			2,729	2,729	2,729
Total Full-Time Municipal Positions	31	31	31	28	28
Total Area of Municipality (Hectares)	1,273.0	1,273.0	1,273.0	1,278.7	1,278.7
Number of Hamlets (Specialized Municipalities & Municipal Districts Only)					
Length of all Open Roads Maintained (Kilometers)	24.43	24.43	24.43	24.43	24.43
Water Mains Length (Kilometers)	23.73	23.73	23.73	23.73	23.73
Wastewater Mains Length (Kilometers)	23.73	23.73	23.73	23.73	23.73
Storm Drainage Mains Length (Kilometers)	4.70	4.70	4.70	4.70	4.70
Number of Residences (Summer Villages Only)					
Number of Dwelling Units	1,402	1,397	1,392	1,392	1,381

lberta Government

Created on 5/3/2024 12:52:34PM

### Town of Sundre

Municipal Code: 0307

Assets	<u>2021</u>	<u>2020</u>	<u>2019</u>
Cash and Temporary Investments	\$9,501,738	\$8,896,006	\$9,750,272
Taxes & Grants in Place of Taxes Receivable	ψ0,001,700	ψ0,000,000	<i>\\</i> 0,700,272
Current	450,106	379,855	269,577
Arrears	250,494	142,240	70,716
Allowance	200,101	0	0
Receivable From Other Governments	0	0	0
Loans Receivable	0	0	0
Trade and Other Receivables	1,108,343	1,033,898	793,905
Debt Charges Recoverable	0	0	0
Inventories Held for Resale	-		-
Land	0	0	0
Other	0	0	0
Long Term Investments	27,754	27,754	27,700
Other Current Assets	0	0	0
Other Long Term Assets	0	0	0
Total Financial Assets	\$11,338,435	\$10,479,753	\$10,912,170
Liabilities	· · · · · · · · · · · · · · · · · · ·		
Temporary Loans Payable	\$0	\$0	\$0
Payable to Other Governments	0	0	0
Accounts Payable & Accrued Liabilities	960,884	662,894	995,310
Deposit Liabilities	261,610	113,982	61,703
Deferred Revenue	821,287	1,408,678	1,194,524
Long Term Debt	5,371,629	5,836,620	6,310,401
Other Current Liabilities	0	0	0
Other Long Term Liabilities	0	0	0
Total Liabilities	\$7,415,410	\$8,022,174	\$8,561,938
Net Financial Assets (Net Debt)	\$3,923,025	\$2,457,579	\$2,350,232
Non-Financial Assets			
Tangible Capital Assets	\$42,830,159	\$43,933,185	\$42,872,155
Inventory for Consumption	47,821	80,842	80,842
Prepaid Expenses	45,508	40,914	25,807
Total Non-Financial Assets	\$42,923,488	\$44,054,941	\$42,978,804
Accumulated Surplus	\$46,846,513	\$46,512,520	\$45,329,036



Created on 5/3/2024 12:52:34PM

Town of Sundre		M	unicipal Code: 0307
Accumulated Surplus	<u>2021</u>	<u>2020</u>	<u>2019</u>
Unrestricted Surplus	4,210,531	5,338,004	2,465,895
Restricted Surplus	5,177,452	3,077,951	6,301,387
Equity in Tangible Capital Assets	37,458,530	38,096,565	36,561,754

	<u>2021</u>	<u>2020</u>	<u>2019</u>
Debt Limit Information			
Debt limit	14,824,041	14,044,352	13,855,371
Actual debt	5,371,629	5,836,620	6,310,401
Debt servicing limit	2,470,674	2,340,725	2,309,229
Actual servicing	667,572	694,429	694,429
Education Taxes	1,098,362	1,073,455	1,031,576



### Property Tax Rates Profile

Created on 5/3/2024 12:53:46PM

### Town of Sundre

Municipal Code: 0307

#### Property Tax Rates (expressed in mills)

2022	<u>Residential/</u> <u>Farmland</u>	<u>Non-Residential</u>
Municipal Tax Rate	7.9918	11.7933
Education - Alberta School Foundation Fund Tax Rate	2.6358	3.7278
Allowance For Non-Collection of Requisitioned Taxes	0	0
Seniors Lodge Accommodation Tax Rate	0.3621	0.3621

2021	<u>Residential/</u> <u>Farmland</u>	<u>Non-Residential</u>
Municipal Tax Rate	8.3880	12.3780
Education - Alberta School Foundation Fund Tax Rate	2.6480	3.7670
Allowance For Non-Collection of Requisitioned Taxes	0	0
Seniors Lodge Accommodation Tax Rate	0.3850	0.3850

2020	<u>Residential/</u> <u>Farmland</u>	Non-Residential
Municipal Tax Rate	8.3880	12.3780
Education - Alberta School Foundation Fund Tax Rate	2.4990	3.3580
Allowance For Non-Collection of Requisitioned Taxes	0	0
Seniors Lodge Accommodation Tax Rate	0.3810	0.3810

1berta Government

#### Assessment Profile

Created on 5/3/2024 12:55:17PM

Town of Sundre			Municipal Code: 0307
	<u>2024</u>	<u>2023</u>	<u>2022</u>
Equalized Assessment			
Residential	\$327,124,939	\$300,701,746	\$294,611,070
Farmland	154,000	154,700	154,300
Non-residential	85,272,459	80,712,321	75,065,052
Non-residential linear	13,238,790	12,844,210	12,813,450
Non-residential railway	0	0	0
Non-res. co-generating M&E	0	0	0
Machinery and equipment	76,870	72,160	73,940
Total =	\$425,867,058	\$394,485,137	\$382,717,812
Equalized municipal tax rates*	0	0	0.0127
* The formula is to divide prior year's Municipal I	Property Taxes by current y	vear's Total Equalized Ass	essment
Assessment Statistics			
Total assessment services cost	\$0	\$0	\$0
Number of Asst. Complaints Heard by Assessment Review Board	0	0	0

Gove			Location and History Profi Created on 5/3/2024 12:47:35PM	Ie	
Town	of Swar	n Hills			Municipal Code: 03
Location	Descriptio	'n	View Location Map (url to the pdf loc	ation map)	
Twp	Rge	Mer		Longitude	Latitude
66	10	W5		115°24'	54°43'
Incorpora	ghbour: Bi	ry			
Incorpora Municipal	ation Histo	ry Docume	County nt Search (url to search results page of	of Annexation PDF's)	
Incorpora <u>Municipal</u> <u>Status</u> :	ation Histo Boundary Tow	ry Docume /n	nt Search (url to search results page o	Effective Date:	•
Incorpora <u>Municipal</u> <u>Status</u> : Authority	ation Histo Boundary Tow <u>r</u> : Ord	ry Docume /n ler in Cou	nt Search (url to search results page of uncil 2145/66		•
Incorpora Municipal Status: Authority Gazette:	ation Histo Boundary Tow <u>/</u> : Ord Nov	ry Docume /n ler in Cou / 30, 196	nt <u>Search</u> (url to search results page o uncil 2145/66 6, p. 2150	Effective Date:	•
Incorpora Municipal Status: Authority Gazette:	ation Histo Boundary Tow <u>/</u> : Ord Nov	ry Docume /n ler in Cou / 30, 196	nt Search (url to search results page of uncil 2145/66	Effective Date:	•
Incorpora <u>Municipal</u> <u>Status</u> :	ation Histo Boundary Tow <u>/</u> : Ord Nov	ry Docume /n ler in Cou / 30, 196 ablished	nt <u>Search</u> (url to search results page o uncil 2145/66 6, p. 2150	Effective Date:	November 15, 1966
Incorpora <u>Municipal</u> <u>Status</u> : <u>Authority</u> <u>Gazette</u> : <u>Commen</u>	ation Histo Boundary Tow <u>(</u> : Ord Nov <u>ts</u> : Esta	ry Docume /n ler in Cou / 30, 196 ablished	nt <u>Search</u> (url to search results page o uncil 2145/66 6, p. 2150	Effective Date: Authority Date:	January 01, 1967 November 15, 1966 September 01, 1959 August 18, 1959
Incorpora <u>Municipal</u> <u>Status</u> : <u>Authority</u> <u>Gazette</u> : <u>Commen</u> <u>Status</u> :	ation Histo Boundary Tow <u>(</u> : Ord Nov <u>ts</u> : Esta Tow <u>(</u> : Ord	ry Docume /n ler in Cou / 30, 196 ablished /n ler in Cou	nt Search (url to search results page o uncil 2145/66 6, p. 2150 as the Town of Swan Hills.	Effective Date: Authority Date: Effective Date:	November 15, 1966 September 01, 1959

The Municipal Profiles are a compilation of statistical, financial, and other information about municipalities in the Province of Alberta. The information is based on reports submitted and data made available to Alberta Municipal Affairs as of today. The Ministry is not responsible for the accuracy of the information. Users are encouraged to verify the accuracy of the information contained in the Municipal Profiles before relving on it



### **Contacts Profile**

Created on 5/3/2024 12:49:33PM

### Town of Swan Hills

#### Web Site: <u>www.townofswanhills.com</u> Email: info@townofswanhills.com

#### Hours of Operation:

8:00am-4:30pm Mon-Fri

#### Mayor

Craig Wilson Email: info@townofswanhills.com

#### Councillors

Bob Clermont Terry Kuyek Jeffery David Goebel Dean LaBerge Elizabeth Krawiec Daryn Wade Watson

#### **Chief Administrative Officer**

Bill Lewis
Email: cao@townofswanhills.com

#### **MLA & Constituency**

Glenn van Dijken, Athabasca-Barrhead-Westlock

The Municipal Profiles are a compilation of statistical, financial, and other information about municipalities in the Province of Alberta. The information is based on reports submitted and data made available to Alberta Municipal Affairs as of today. The Ministry is not responsible for the accuracy of the information. Users are encouraged to verify the accuracy of the information contained in the Municipal Profiles before relying on it

Municipal Code: 0309

PO Box 149 Swan Hills, AB TOG 2C0 **Phone:** 780-333-4477 **Fax:** 780-333-4547



# Statistics Profile

Created on 5/3/2024 12:51:09PM

### Town of Swan Hills

Municipal Code:0309

#### Membership in regional services commissions

Capital Region Assessment Services Commission

	<u>2021</u>	<u>2020</u>	<u>2019</u>	<u>2018</u>	<u>2017</u>
Population			1,301	1,301	1,301
Total Full-Time Municipal Positions	22	40	40	45	45
Total Area of Municipality (Hectares)	2,601.0	2,601.0	2,601.0	2,566.0	2,566.0
Number of Hamlets (Specialized Municipalities & Municipal Districts Only)					
Length of all Open Roads Maintained (Kilometers)	27.00	27.00	27.00	27.00	27.00
Water Mains Length (Kilometers)	29.00	29.00	29.00	29.00	29.00
Wastewater Mains Length (Kilometers)	21.50	21.50	21.50	21.50	21.50
Storm Drainage Mains Length (Kilometers)	3.00	3.00	3.00	3.00	3.00
Number of Residences (Summer Villages Only)					
Number of Dwelling Units	773	773	773	773	773



Created on 5/3/2024 12:52:34PM

#### Town of Swan Hills

2021 2020 <u>2019</u> Assets \$3,951,491 \$3,939,779 \$3,765,748 Cash and Temporary Investments Taxes & Grants in Place of Taxes Receivable Current 196,086 236,237 248,844 Arrears 172,906 222,888 163,546 (18, 397)(13, 308)(13, 308)Allowance **Receivable From Other Governments** 0 0 0 0 0 0 Loans Receivable Trade and Other Receivables 234,830 152,659 184,844 **Debt Charges Recoverable** 0 0 0 Inventories Held for Resale Land 0 0 0 Other 0 0 0 0 0 0 Long Term Investments 0 0 0 Other Current Assets 0 0 0 Other Long Term Assets **Total Financial Assets** \$4,525,204 \$4,364,224 \$4,535,417 Liabilities \$0 \$0 \$0 **Temporary Loans Payable** Payable to Other Governments 0 0 0 262,875 107,277 378,239 Accounts Payable & Accrued Liabilities **Deposit Liabilities** 501,024 476,024 451,024 **Deferred Revenue** 636,624 748,275 865,541 Long Term Debt 784.544 616,396 949.281 Other Current Liabilities 0 0 0 0 0 0 Other Long Term Liabilities **Total Liabilities** \$2,016,919 \$2,116,120 \$2,644,085 \$2,508,285 \$2,248,104 \$1,891,332 Net Financial Assets (Net Debt) **Non-Financial Assets Tangible Capital Assets** \$20,340,829 \$20,542,754 \$20,784,417 Inventory for Consumption 214,500 214,500 214,500 Prepaid Expenses 0 0 0 **Total Non-Financial Assets** \$20,757,254 \$20,998,917 \$20,555,329 **Accumulated Surplus** \$23,063,614 \$23,005,358 \$22,890,249

The Municipal Profiles are a compilation of statistical, financial, and other information about municipalities in the Province of Alberta. The information is based on reports submitted and data made available to Alberta Municipal Affairs as of today. The Ministry is not responsible for the accuracy of the information. Users are encouraged to verify the accuracy of the information contained in the Municipal Profiles before relving on it

Municipal Code: 0309



Created on 5/3/2024 12:52:34PM

Town of Swan Hills		Μι	unicipal Code: 0309
	<u>2021</u>	<u>2020</u>	<u>2019</u>
Accumulated Surplus			
Unrestricted Surplus	153,645	151,612	139,577
Restricted Surplus	3,185,536	3,095,536	2,915,536
Equity in Tangible Capital Assets	19,724,433	19,758,210	19,835,136

	<u>2021</u>	<u>2020</u>	<u>2019</u>
Debt Limit Information			
Debt limit	5,958,990	6,193,664	6,052,643
Actual debt	616,396	784,544	949,281
Debt servicing limit	993,165	1,032,277	1,008,774
Actual servicing	183,440	183,440	183,440
Education Taxes	285,433	321,506	356,103



# Property Tax Rates Profile

Created on 5/3/2024 12:53:46PM

# Town of Swan Hills

Municipal Code: 0309

### Property Tax Rates (expressed in mills)

2022	<u>Residential/</u> <u>Farmland</u>	<u>Non-Residential</u>
Municipal Tax Rate	16.9600	27.3600
Education - Alberta School Foundation Fund Tax Rate	2.6438	3.8314
Allowance For Non-Collection of Requisitioned Taxes	0	0
Seniors Lodge Accommodation Tax Rate	0.1228	0.1228

2021	<u>Residential/</u> <u>Farmland</u>	<u>Non-Residential</u>
Municipal Tax Rate	16.9600	27.3600
Education - Alberta School Foundation Fund Tax Rate	3.0447	4.1716
Allowance For Non-Collection of Requisitioned Taxes	0	0
Seniors Lodge Accommodation Tax Rate	0.0476	0.0476

2020	<u>Residential/</u> <u>Farmland</u>	Non-Residential
Municipal Tax Rate	14.5800	25.3900
Education - Alberta School Foundation Fund Tax Rate	2.8720	4.2589
Allowance For Non-Collection of Requisitioned Taxes	0	0
Seniors Lodge Accommodation Tax Rate	0.1355	0.1355

### **Assessment Profile**

Alberta

Government

Created on 5/3/2024 12:55:17PM

Town of Swan Hills		Ν	Iunicipal Code: 0309
	<u>2024</u>	<u>2023</u>	<u>2022</u>
Equalized Assessment			
Residential	\$47,865,758	\$54,814,037	\$52,930,370
Farmland	0	0	0
Non-residential	21,181,487	24,305,720	23,467,557
Non-residential linear	8,351,680	7,768,020	7,340,250
Non-residential railway	0	0	0
Non-res. co-generating M&E	0	0	0
Machinery and equipment	864,680	812,180	793,220
Total =	\$78,263,605	\$87,699,957	\$84,531,397
Equalized municipal tax rates*	0	0	0.0213
* The formula is to divide prior year's Municipal	l Property Taxes by current y	vear's Total Equalized Asse	essment
Assessment Statistics			
Total assessment services cost	\$0	\$0	\$0
Number of Asst. Complaints Heard by Assessment Review Board	0	0	0

Albe	nta		ocation and History Prof reated on 5/3/2024 12:47:35PM		
Govern					
Town of	r Sylva	п Lаке			Municipal Code: 03
Location D	escriptio	ו <u>\</u>	<u>/iew Location Map</u> (url to the pdf lo	cation map)	
Twp	Rge	Mer		Longitude	Latitude
38	1	W5		114°5'	52°19'
			bunty		
Incorporati	on Histor	у	Search (url to search results page	of Annexation PDF's)	
Rural neigl Incorporati <u>Municipal E</u> <u>Status</u> :	on Histor	<b>'y</b> Document		of Annexation PDF's) <u>Effective Date</u> :	May 20, 1946
Incorporati <u>Municipal E</u> <u>Status</u> : <u>Authority</u> :	on Histor Boundary Tow Proc	<b>'y</b> <u>Document</u> n clamation (	<u>Search</u> (url to search results page Order in Council 888/46		May 20, 1946 May 20, 1946
Incorporati <u>Municipal E</u> <u>Status</u> : <u>Authority</u> : <u>Gazette</u> :	on Histor Boundary Tow Proc May	<b>Ƴ</b> Document n clamation ( ∵31, 1946,	<u>Search</u> (url to search results page Order in Council 888/46 p. 516	Effective Date:	
Incorporati <u>Municipal E</u> <u>Status</u> : <u>Authority</u> :	on Histor Boundary Tow Proc May	<b>Ƴ</b> Document n clamation ( ∵31, 1946,	<u>Search</u> (url to search results page Order in Council 888/46	Effective Date:	
Incorporati <u>Municipal E</u> <u>Status</u> : <u>Authority</u> : <u>Gazette</u> :	on Histor Boundary Tow Proc May	<b>Document</b> n clamation ( 31, 1946, ned as the	<u>Search</u> (url to search results page Order in Council 888/46 p. 516	Effective Date:	
Incorporati <u>Municipal E</u> <u>Status</u> : <u>Authority</u> : <u>Gazette</u> : <u>Comments</u>	on Histor Boundary Tow Proc May <u>:</u> Forr Villa Orde	<b>y</b> Document clamation ( 31, 1946, ned as the ge er in Count	<u>Search</u> (url to search results page Order in Council 888/46 p. 516 Town of Sylvan Lake.	Effective Date: Authority Date:	May 20, 1946
Incorporati Municipal E Status: Authority: Gazette: Comments Status:	on Histor Boundary Tow Proc May 2: Forr Villa Orde Jan	Document n clamation ( 31, 1946, ned as the ge er in Cound 15, 1913,	<u>Search</u> (url to search results page Order in Council 888/46 p. 516 Town of Sylvan Lake.	Effective Date: Authority Date: Effective Date:	May 20, 1946 December 30, 1912

The Municipal Profiles are a compilation of statistical, financial, and other information about municipalities in the Province of Alberta. The information is based on reports submitted and data made available to Alberta Municipal Affairs as of today. The Ministry is not responsible for the accuracy of the information. Users are encouraged to verify the accuracy of the information contained in the Municipal Profiles before relving on it



### **Contacts Profile**

Created on 5/3/2024 12:49:34PM

# Town of Sylvan Lake

Municipal Code: 0310

5012 - 48 Avenue

Fax: 403-887-3660

Sylvan Lake, AB T4S 1G6 Phone: 403-887-2141

Web Site: <u>www.sylvanlake.ca</u> Email: reception@sylvanlake.ca

### Hours of Operation:

8:00am-4:30pm Mon-Fri

#### Mayor

Megan Hanson Email: mhanson@sylvanlake.ca

#### Councillors

Kjeryn Dakin Graham Parsons Tim Mearns Jas (David) Payne Ian Oostindie Teresa Rilling

#### **Chief Administrative Officer**

Sean Durkin **Email:** sdurkin@sylvanlake.ca

#### MLA & Constituency

Honourable Devin Dreeshen, Innisfail-Sylvan Lake



### Statistics Profile Created on 5/3/2024 12:51:09PM

Town of Sylvan Lake

Municipal Code:0310

#### Membership in regional services commissions

Sylvan Lake Regional Water Wastewater Commission

	<u>2021</u>	<u>2020</u>	<u>2019</u>	<u>2018</u>	<u>2017</u>
Population			14,816	14,816	14,816
Total Full-Time Municipal Positions	124	124	118	106	105
Total Area of Municipality (Hectares)	2,257.0	2,257.0	2,257.0	2,264.0	2,264.0
Number of Hamlets (Specialized Municipalities & Municipal Districts Only)					
Length of all Open Roads Maintained (Kilometers)	97.83	98.45	98.45	98.45	97.00
Water Mains Length (Kilometers)	101.52	99.77	99.77	99.77	98.30
Wastewater Mains Length (Kilometers)	98.22	93.48	93.48	93.48	92.10
Storm Drainage Mains Length (Kilometers)	57.93	53.14	53.14	53.99	53.20
Number of Residences (Summer Villages Only)					
Number of Dwelling Units	6,979	6,979	6,968	6,858	6,795



Assets

### Finance and Debt Limit Profile

Created on 5/3/2024 12:52:35PM

# Town of Sylvan Lake

Cash and Temporary Investments

Current

Taxes & Grants in Place of Taxes Receivable

202120202019\$11,629,600\$10,901,453\$29,010,845971,756906,890653,132202,803254,577189,255000000000000000000

Arrears	202,803	254,577	189,255
Allowance	0	0	0
Receivable From Other Governments	0	0	0
Loans Receivable	0	0	0
Trade and Other Receivables	2,473,638	4,726,803	3,872,669
Debt Charges Recoverable	0	0	0
Inventories Held for Resale			
Land	0	0	0
Other	0	0	0
Long Term Investments	0	0	0
Other Current Assets	0	0	0
Other Long Term Assets	0	0	0
Total Financial Assets	\$15,277,797	\$16,789,723	\$33,725,901
Liabilities			
Temporary Loans Payable	\$0	\$0	\$0
Payable to Other Governments	0	0	0
Accounts Payable & Accrued Liabilities	5,705,262	6,346,054	6,379,469
Deposit Liabilities	458,191	641,661	809,215
Deferred Revenue	1,439,828	1,210,146	478,236
Long Term Debt	28,951,982	30,334,420	31,938,021
Other Current Liabilities	0	0	0
Other Long Term Liabilities	0	4,098,353	4,298,000
Total Liabilities	\$41,505,055	\$42,630,634	\$43,902,941
Net Financial Assets (Net Debt)	\$(26,227,258)	\$(25,840,911)	\$(10,177,040)
Non-Financial Assets			
Tangible Capital Assets	\$230,565,004	\$223,404,494	\$208,910,957
Inventory for Consumption	662,926	468,801	510,815
Prepaid Expenses	357,610	314,687	1,368,448
Total Non-Financial Assets	\$231,585,540	\$224,187,982	\$210,790,220
Accumulated Surplus	\$205,358,282	\$198,347,071	\$200,613,180

The Municipal Profiles are a compilation of statistical, financial, and other information about municipalities in the Province of Alberta. The information is based on reports submitted and data made available to Alberta Municipal Affairs as of today. The Ministry is not responsible for the accuracy of the information. Users are encouraged to verify the accuracy of the information contained in the Municipal Profiles before relving on it

Municipal Code: 0310



Created on 5/3/2024 12:52:35PM

Town of Sylvan Lake		N	lunicipal Code: 0310
	<u>2021</u>	<u>2020</u>	<u>2019</u>
Accumulated Surplus			
Unrestricted Surplus	3,737,153	5,960,338	12,506,416
Restricted Surplus	8,107	1,321,798	12,395,473
Equity in Tangible Capital Assets	201,613,022	191,064,935	175,711,291

	<u>2021</u>	<u>2020</u>	<u>2019</u>
Debt Limit Information			
Debt limit	57,002,435	55,903,698	57,958,989
Actual debt	28,951,982	30,334,420	31,938,021
Debt servicing limit	9,500,406	9,317,283	9,659,832
Actual servicing	2,341,286	2,341,286	2,611,286
Education Taxes	6,736,797	6,765,361	6,656,259



# Property Tax Rates Profile

Created on 5/3/2024 12:53:46PM

# Town of Sylvan Lake

Municipal Code: 0310

### Property Tax Rates (expressed in mills)

2022	<u>Residential/</u> <u>Farmland</u>	Non-Residential
Municipal Tax Rate	6.5145	11.1127
Education - Alberta School Foundation Fund Tax Rate	2.6079	3.8812
Allowance For Non-Collection of Requisitioned Taxes	0	0
Seniors Lodge Accommodation Tax Rate	0.1238	0.1238

2021	<u>Residential/</u> <u>Farmland</u>	Non-Residential
Municipal Tax Rate	6.3005	10.7295
Education - Alberta School Foundation Fund Tax Rate	2.5966	3.8320
Allowance For Non-Collection of Requisitioned Taxes	0	0
Seniors Lodge Accommodation Tax Rate	0.1278	0.1278

2020	<u>Residential/</u> <u>Farmland</u>	Non-Residential
Municipal Tax Rate	6.2952	10.7242
Education - Alberta School Foundation Fund Tax Rate	2.5915	3.8190
Allowance For Non-Collection of Requisitioned Taxes	0	0
Seniors Lodge Accommodation Tax Rate	0.1271	0.1271

### **Assessment Profile**

1berta

Government

Created on 5/3/2024 12:55:17PM

Town of Sylvan Lake			Municipal Code: 0310
	<u>2024</u>	<u>2023</u>	<u>2022</u>
Equalized Assessment			
Residential	\$2,408,356,673	\$2,209,620,059	\$2,144,543,489
Farmland	364,200	357,770	357,770
Non-residential	318,035,600	307,338,797	305,690,510
Non-residential linear	23,100,350	22,056,330	21,395,500
Non-residential railway	0	0	0
Non-res. co-generating M&E	0	0	0
Machinery and equipment	1,154,120	1,399,050	1,649,470
Total =	\$2,751,010,943	\$2,540,772,006	\$2,473,636,739
Equalized municipal tax rates*	0	0	0.0068
* The formula is to divide prior year's Municipal	l Property Taxes by current	year's Total Equalized As	sessment
Assessment Statistics			
Total assessment services cost	\$0	\$0	\$0
Number of Asst. Complaints Heard by Assessment Review Board	0	0	0

Gover	nment		Location and History Pro Created on 5/3/2024 12:47:35P		
Town o	f Taber				Municipal Code: 03
Location D	)escriptio	n	View Location Map (url to the pdf l	ocation map)	
Twp	Rge	Mer		Longitude	Latitude
10	16	W4		112°9'	49°49'
Incorporat	ion Histor	у У	District of Taber		
Incorporat	ion Histor	у У	District of Taber nt Search (url to search results page	e of Annexation PDF's)	
Incorporat	ion Histor	<b>'y</b> Docume		e of Annexation PDF's) <u>Effective Date</u> :	July 01, 1907
Incorporat	tion Histor Boundary Tow Proc	<b>'y</b> <u>Docume</u> n clamatior	<u>nt Search</u> ( <i>url to search results pag</i> n Order in Council 391/07		July 01, 1907 June 14, 1907
Incorporat Municipal Status: Authority: Gazette:	tion Histor Boundary Tow Proc Jul 3	<b>y</b> Docume n clamatior 31, 1907	<u>nt Search</u> ( <i>url to search results pag</i> n Order in Council 391/07 , p. 4	Effective Date:	-
Incorporat <u>Municipal</u> <u>Status</u> : <u>Authority</u> :	tion Histor Boundary Tow Proc Jul 3	<b>y</b> Docume n clamatior 31, 1907	<u>nt Search</u> ( <i>url to search results pag</i> n Order in Council 391/07	Effective Date:	-
Incorporat Municipal Status: Authority: Gazette:	tion Histor Boundary Tow Proc Jul 3	<b>y</b> Docume n clamatior 31, 1907 cted as tl	<u>nt Search</u> ( <i>url to search results pag</i> n Order in Council 391/07 , p. 4	Effective Date:	-
Incorporat Municipal Status: Authority: Gazette: Comment	tion Histor Boundary Tow Proc Jul 3 <u>s</u> : Erec Villa	<b>y</b> Docume n clamatior 31, 1907 cted as tl ge	<u>nt Search</u> ( <i>url to search results pag</i> n Order in Council 391/07 , p. 4	Effective Date: Authority Date:	June 14, 1907
Incorporat Municipal Status: Authority: Gazette: Comment: Status:	tion Histor Boundary Tow Proc Jul 3 s: Erec Villa Ordo Mar	<b>Docume</b> n clamatior 31, 1907 cted as th ge er in Cou 31, 1909	<u>nt Search</u> <i>(url to search results pag</i> n Order in Council 391/07 , p. 4 he Town of Taber. uncil 92/05	Effective Date: Authority Date: Effective Date:	June 14, 1907 March 15, 1905

The Municipal Profiles are a compilation of statistical, financial, and other information about municipalities in the Province of Alberta. The information is based on reports submitted and data made available to Alberta Municipal Affairs as of today. The Ministry is not responsible for the accuracy of the information. Users are encouraged to verify the accuracy of the information contained in the Municipal Profiles before relving on it



### **Contacts Profile**

Created on 5/3/2024 12:49:34PM

# Town of Taber

Municipal Code: 0311

A-4900 - 50 Street

Taber, AB T1G 1T1 Phone: 403-223-5500

Fax: 403-223-5530

Web Site: www.taber.ca

#### Email: town@taber.ca

Hours of Operation: 8:30am-4:30pm Mon-Fri

#### Mayor

Andrew Prokop Email: andrew.prokop@taber.ca

#### Councillors

Garth Bekkering Monica McLean Frederick John Brewin Daniel Remfert Carolyn Elizabeth Firth Joanne Margaret Sorensen

#### **Chief Administrative Officer**

Derrin Thibault Email: cao@taber.ca

#### **MLA & Constituency**

Honourable Grant Hunter, Taber-Warner



Statistics Profile Created on 5/3/2024 12:51:10PM

# Town of Taber

Municipal Code:0311

#### Membership in regional services commissions

(None)

	<u>2021</u>	<u>2020</u>	<u>2019</u>	<u>2018</u>	<u>2017</u>
Population			8,428	8,428	8,428
Total Full-Time Municipal Positions	93	99	98	93	70
Total Area of Municipality (Hectares)	1,949.0	1,949.0	1,947.0	1,566.0	1,566.0
Number of Hamlets (Specialized Municipalities & Municipal Districts Only)					
Length of all Open Roads Maintained (Kilometers)	89.15	88.78	84.88	84.65	84.50
Water Mains Length (Kilometers)	81.55	81.55	80.16	79.77	79.77
Wastewater Mains Length (Kilometers)	84.45	84.45	84.02	83.62	83.62
Storm Drainage Mains Length (Kilometers)	28.50	28.50	27.92	27.45	27.45
Number of Residences (Summer Villages Only)					
Number of Dwelling Units	3,421	3,390	3,371	3,365	3,207

berta Government

Created on 5/3/2024 12:52:35PM

# Town of Taber

Accesta	<u>2021</u>	<u>2020</u>	<u>2019</u>
Assets	\$15,411,617	¢16 605 797	\$16,960,030
Cash and Temporary Investments Taxes & Grants in Place of Taxes Receivable	φ13,411,01 <i>1</i>	\$16,605,787	\$10,900,030
	569,030	517,084	514,114
Current Arrears	236,200	171,093	162,880
	230,200	0	102,880
Allowance Receivable From Other Governments	1,741,278	251,555	757,862
Loans Receivable	15,529	20,171	2,753
Trade and Other Receivables	3,664,528	1,389,443	1,574,983
	1,327,088	1,351,614	364,844
Debt Charges Recoverable Inventories Held for Resale	1,327,000	1,351,014	504,044
Land	0	0	0
Other	0	0	0
	760,484	859,034	842,601
Long Term Investments Other Current Assets	1,489	121	66
	0		
Other Long Term Assets		0	0
Liabilities –	\$23,727,243	\$21,165,902	\$21,180,133
Temporary Loans Payable	\$0	\$0	\$0
Payable to Other Governments	89,293	130,753	123,975
Accounts Payable & Accrued Liabilities	2,160,070	2,270,441	2,601,125
Deposit Liabilities	345,512	211,469	358,200
Deferred Revenue	5,166,582	4,911,190	4,608,975
Long Term Debt	13,844,331	9,312,468	8,381,369
Other Current Liabilities	0	0	0
Other Long Term Liabilities	296,044	280,539	255,603
Total Liabilities	\$21,901,832	\$17,116,860	\$16,329,247
Net Financial Assets (Net Debt)	\$1,825,411	\$4,049,042	\$4,850,886
Non-Financial Assets			
Tangible Capital Assets	\$138,397,547	\$137,548,034	\$133,575,382
Inventory for Consumption	206,821	191,816	241,703
Prepaid Expenses	62,928	66,223	947,367
Total Non-Financial Assets	\$145,655,698	\$140,359,284	\$137,233,342
Accumulated Surplus	\$147,481,109	\$144,408,326	\$142,084,228

The Municipal Profiles are a compilation of statistical, financial, and other information about municipalities in the Province of Alberta. The information is based on reports submitted and data made available to Alberta Municipal Affairs as of today. The Ministry is not responsible for the accuracy of the information. Users are encouraged to verify the accuracy of the information contained in the Municipal Profiles before reliving on it

Municipal Code: 0311



Created on 5/3/2024 12:52:35PM

Town of Taber		r	Municipal Code: 0311
Accumulated Surplus	<u>2021</u>	<u>2020</u>	<u>2019</u>
Unrestricted Surplus	623,955	392,852	550,453
Restricted Surplus	14,885,382	11,853,616	14,150,022
Equity in Tangible Capital Assets	131,971,772	132,161,858	127,383,753

	<u>2021</u>	<u>2020</u>	<u>2019</u>
Debt Limit Information			
Debt limit	36,854,699	37,955,334	36,126,971
Actual debt	13,844,331	9,312,468	8,381,369
Debt servicing limit	6,142,445	6,325,889	6,021,162
Actual servicing	1,671,844	1,320,219	1,216,526
Education Taxes	2,825,720	2,694,657	2,720,261



# Property Tax Rates Profile

Created on 5/3/2024 12:53:46PM

# Town of Taber

Municipal Code: 0311

### Property Tax Rates (expressed in mills)

2022	<u>Residential/</u> <u>Farmland</u>	<u>Non-Residential</u>
Municipal Tax Rate	8.1857	12.8476
Education - Alberta School Foundation Fund Tax Rate	2.6129	3.8593
Allowance For Non-Collection of Requisitioned Taxes	0	0
Seniors Lodge Accommodation Tax Rate	0.1225	0.1225

2021	<u>Residential/</u> <u>Farmland</u>	<u>Non-Residential</u>
Municipal Tax Rate	8.0252	12.5962
Education - Alberta School Foundation Fund Tax Rate	2.6229	3.7330
Allowance For Non-Collection of Requisitioned Taxes	0	0
Seniors Lodge Accommodation Tax Rate	0.1177	0.1177

2020	<u>Residential/</u> <u>Farmland</u>	Non-Residential
Municipal Tax Rate	7.8552	12.3251
Education - Alberta School Foundation Fund Tax Rate	2.3481	3.5641
Allowance For Non-Collection of Requisitioned Taxes	0	0
Seniors Lodge Accommodation Tax Rate	0.1037	0.1037

1berta Government

### Assessment Profile

Created on 5/3/2024 12:55:18PM

Town of Taber			Municipal Code: 0311
	<u>2024</u>	<u>2023</u>	<u>2022</u>
Equalized Assessment			
Residential	\$851,212,944	\$783,236,821	\$750,978,240
Farmland	229,400	225,380	226,770
Non-residential	250,335,002	245,754,094	235,049,737
Non-residential linear	18,943,920	18,092,920	17,381,310
Non-residential railway	0	0	0
Non-res. co-generating M&E	502,360	471,530	460,170
Machinery and equipment	72,190,860	68,254,010	67,973,470
Total =	\$1,193,414,486	\$1,116,034,755	\$1,072,069,697
Equalized municipal tax rates*	0	0	0.0090
* The formula is to divide prior year's Municipa	l Property Taxes by current	year's Total Equalized As	sessment
Assessment Statistics			
Total assessment services cost	\$0	\$0	\$0
Number of Asst. Complaints Heard by Assessment Review Board	0	0	0

Gove	ernment		Location and History Profile Created on 5/3/2024 12:47:35PM	
Town	of Thors	by		Municipal Code: 03
Location	Description	ı	View Location Map (url to the pdf location map)	
Twp	Rge	Mer	Longitude	Latitude
49	1	W5	114°3'	53°14'
Incorpora	ighbour: Le ation Histor	у		
Incorpora	ation Histor	<b>'y</b> Docume	nty nt Search (url to search results page of Annexation PDF's) Effective Date:	January 01, 2017
Incorpora Municipa	ation Histor <u>I Boundary I</u> Tow <u>y</u> : O.C	<b>'y</b> Docume	nt Search (url to search results page of Annexation PDF's) <u>Effective Date</u> :	January 01, 2017 December 13, 2016
Incorpora <u>Municipa</u> <u>Status</u> : Authority	ation Histor I Boundary I Town Y: O.C <u>nts</u> : Effect	<b>y</b> Docume n . 344/20	nt Search (url to search results page of Annexation PDF's) <u>Effective Date</u> :	December 13, 2016
Incorpora <u>Municipa</u> <u>Status</u> : <u>Authority</u> <u>Gazette</u> :	ation Histor I Boundary I Town Y: O.C <u>nts</u> : Effect	<b>y</b> Docume n . 344/20 ctive Jar rsby.	nt Search (url to search results page of Annexation PDF's) <u>Effective Date</u> : 16 <u>Authority Date</u> :	December 13, 2016 he Town of
Incorpora Municipa Status: Authority Gazette: Commer Status: Authority	ation Histor Al Boundary I Town <b>y:</b> O.C <u>nts</u> : Effen Tho Villa <b>y</b> : Mini	<b>y</b> Docume n . 344/20 ctive Jar rsby. ge sterial O	Int Search (url to search results page of Annexation PDF's)         Effective Date:         16       Authority Date:         Inuary 1, 2017, the status of the Village of Thorsby changes to the V	December 13, 2016
Incorpora Municipa Status: Authority Gazette: Commen Status:	ation Histor Al Boundary I Town Y: O.C <u>nts</u> : Effect Thom Villa Y: Mini Jan	y Docume n . 344/20 ctive Jar rsby. ge sterial O 14 1950	Int Search (url to search results page of Annexation PDF's)         Effective Date:         16       Authority Date:         Inuary 1, 2017, the status of the Village of Thorsby changes to the V	December 13, 2016 he Town of December 31, 1949 December 29, 1949

The Municipal Profiles are a compilation of statistical, financial, and other information about municipalities in the Province of Alberta. The information is based on reports submitted and data made available to Alberta Municipal Affairs as of today. The Ministry is not responsible for the accuracy of the information. Users are encouraged to verify the accuracy of the information contained in the Municipal Profiles before relving on it



### **Contacts Profile**

Created on 5/3/2024 12:49:34PM

# Town of Thorsby

Web Site: <u>www.thorsby.ca</u>

#### Email:

Hours of Operation: 8:30am-4:30pm Mon-Fri

#### Mayor

Darryl Hostyn Email: DHostyn@thorsby.ca

#### Councillors

Cory Gilbert Shelley Rasch

Johnathan Miller

Tracy Musson

#### **Chief Administrative Officer**

Donna Tona Email: dtona@thorsby.ca

#### **MLA & Constituency**

Andrew Boitchenko, Drayton Valley-Devon

The Municipal Profiles are a compilation of statistical, financial, and other information about municipalities in the Province of Alberta. The information is based on reports submitted and data made available to Alberta Municipal Affairs as of today. The Ministry is not responsible for the accuracy of the information. Users are encouraged to verify the accuracy of the information contained in the Municipal Profiles before relying on it

Municipal Code: 0315

PO Box 297 Thorsby, AB TOC 2P0 Phone: 780-789-3935 Fax: 780-789-3779



### Statistics Profile Created on 5/3/2024 12:51:10PM

### Town of Thorsby

Municipal Code:0315

#### Membership in regional services commissions

(None)

	<u>2021</u>	<u>2020</u>	<u>2019</u>	<u>2018</u>	<u>2017</u>
Population			1,015	1,015	1,015
Total Full-Time Municipal Positions	12	12	9	8	9
Total Area of Municipality (Hectares)	369.0	369.0	369.0	371.0	371.0
Number of Hamlets (Specialized Municipalities & Municipal Districts Only)					
Length of all Open Roads Maintained (Kilometers)	32.00	32.00	32.00	32.00	32.00
Water Mains Length (Kilometers)	30.00	30.00	30.00	30.00	30.00
Wastewater Mains Length (Kilometers)	28.10	28.10	28.10	28.10	28.10
Storm Drainage Mains Length (Kilometers)	6.20	6.20	6.20	6.20	6.20
Number of Residences (Summer Villages Only)					
Number of Dwelling Units	470	470	443	443	443

lberta Government

Municipal Code: 0315

Created on 5/3/2024 12:52:35PM

# Town of Thorsby

Assets	<u>2021</u>	<u>2020</u>	<u>2019</u>
Cash and Temporary Investments	\$1,558,178	\$1,645,430	\$1,791,943
Taxes & Grants in Place of Taxes Receivable	ψ1,000,110	ψ1,040,400	ψ1,701,040
Current	85,015	53,839	75,885
Arrears	70,223	56,116	65,009
Allowance	0	(11,135)	(21,039)
Receivable From Other Governments	701,782	1,187,956	518,668
Loans Receivable	0	0	0
Trade and Other Receivables	346,704	99,411	76,952
Debt Charges Recoverable	0	0	0
Inventories Held for Resale			
Land	0	0	0
Other	0	0	0
Long Term Investments	0	0	0
Other Current Assets	0	0	0
Other Long Term Assets	0	0	0
Total Financial Assets	\$2,761,902	\$3,031,617	\$2,507,418
Liabilities <sup>-</sup>			
Temporary Loans Payable	\$0	\$0	\$0
Payable to Other Governments	0	0	0
Accounts Payable & Accrued Liabilities	444,205	176,671	231,270
Deposit Liabilities	0	0	1,466
Deferred Revenue	799,530	901,810	643,862
Long Term Debt	2,839,211	3,086,838	3,358,049
Other Current Liabilities	0	0	0
Other Long Term Liabilities	0	0	0
Total Liabilities	\$4,082,946	\$4,165,319	\$4,234,647
Net Financial Assets (Net Debt)	\$(1,321,044)	\$(1,133,702)	\$(1,727,229)
Non-Financial Assets			
Tangible Capital Assets	\$16,301,583	\$16,598,412	\$17,207,858
Inventory for Consumption	0	0	0
Prepaid Expenses	36,539	8,636	6,454
Total Non-Financial Assets	\$16,338,122	\$16,607,048	\$17,214,312
Accumulated Surplus	\$15,017,078	\$15,473,346	\$15,487,083



Created on 5/3/2024 12:52:35PM

Town of Thorsby		М	inicipal Code: 0315
	<u>2021</u>	<u>2020</u>	<u>2019</u>
Accumulated Surplus			
Unrestricted Surplus	501,887	1,064,105	736,203
Restricted Surplus	1,052,819	897,630	901,071
Equity in Tangible Capital Assets	13,462,372	13,511,611	13,849,809

	<u>2021</u>	<u>2020</u>	<u>2019</u>
Debt Limit Information			
Debt limit	4,071,999	4,477,203	4,695,060
Actual debt	2,839,211	3,086,838	3,358,049
Debt servicing limit	678,667	746,201	782,510
Actual servicing	341,504	341,504	375,431
Education Taxes	277,813	265,418	272,133



# Property Tax Rates Profile

Created on 5/3/2024 12:53:47PM

# Town of Thorsby

Municipal Code: 0315

### Property Tax Rates (expressed in mills)

2022	<u>Residential/</u> <u>Farmland</u>	Non-Residential
Municipal Tax Rate	12.7830	24.3160
Education - Alberta School Foundation Fund Tax Rate	2.7236	4.8896
Allowance For Non-Collection of Requisitioned Taxes	0	0
Seniors Lodge Accommodation Tax Rate	0.0269	0.0269

2021	<u>Residential/</u> <u>Farmland</u>	<u>Non-Residential</u>
Municipal Tax Rate	10.1259	19.3999
Education - Alberta School Foundation Fund Tax Rate	2.6108	3.3919
Allowance For Non-Collection of Requisitioned Taxes	0	0
Seniors Lodge Accommodation Tax Rate	0.0273	0.0273

2020	<u>Residential/</u> <u>Farmland</u>	Non-Residential
Municipal Tax Rate	10.1259	19.3999
Education - Alberta School Foundation Fund Tax Rate	2.5760	3.5631
Allowance For Non-Collection of Requisitioned Taxes	0.1160	0.1160
Seniors Lodge Accommodation Tax Rate	0.0269	0.0269

# Assessment Profile

1berta

Government

Created on 5/3/2024 12:55:18PM

Town of Thorsby			Municipal Code: 0315
	<u>2024</u>	<u>2023</u>	<u>2022</u>
Equalized Assessment			
Residential	\$81,232,745	\$79,569,293	\$76,015,477
Farmland	0	0	0
Non-residential	18,312,006	15,632,724	18,957,136
Non-residential linear	3,188,070	2,679,660	2,638,840
Non-residential railway	0	0	0
Non-res. co-generating M&E	0	0	0
Machinery and equipment	968,860	909,400	887,500
Total	\$103,701,681	\$98,791,077	\$98,498,953
Equalized municipal tax rates*	0	0	0.0123
* The formula is to divide prior year's Municip	al Property Taxes by current	t year's Total Equalized A	ssessment
Assessment Statistics			
Total assessment services cost	\$0	\$0	\$0
Number of Asst. Complaints Heard by Assessment Review Board	0	0	0

Town of	Three	Hills			Municipal Code: 0
_ocation De	scriptior	1	View Location Map (url to the pdf lo	ocation map)	
<b>Twp</b> 31	<b>Rge</b> 24	Mer W4		Longitude 113°16'	Latitude 51°42'
Rural neigh	on Histor	у		e of Annexation PDF's)	
Rural neigh	on Histor	<b>y</b> Docume	ounty <u>nt Search</u> (url to search results page	e of Annexation PDF's) Effective Date:	January 01, 1929
Rural neigh	on Histor oundary I Towi	<b>y</b> Docume			January 01, 1929 November 30, 1928
Rural neigh Incorporatio <u>Municipal B</u> <u>Status</u> :	on Histor oundary I Towi Proc	<b>y</b> Docume n Iamatio	nt Search (url to search results page	Effective Date:	•
Rural neigh Incorporatio <u>Municipal B</u> <u>Status</u> : <u>Authority</u> :	on Histor oundary I Town Proc Dec	<b>y</b> Docume n lamation 15, 1928	n <u>t Search</u> ( <i>url to search results page</i> n Order in Council 1517/28	Effective Date:	•
Rural neigh Incorporatio <u>Municipal B</u> <u>Status</u> : <u>Authority</u> : <u>Gazette</u> :	on Histor oundary I Town Proc Dec	<b>y</b> Docume Iamation 15, 1928 Ited as t	nt <u>Search</u> (url to search results page n Order in Council 1517/28 3, Vol.24, No.23	Effective Date:	•
Rural neigh Incorporatio <u>Municipal B</u> <u>Status</u> : <u>Authority</u> : <u>Gazette</u> : <u>Comments</u> :	on Histor oundary I Town Proc Dec Erec Villa	<b>y</b> Docume Iamation 15, 1928 ted as t	nt <u>Search</u> (url to search results page n Order in Council 1517/28 3, Vol.24, No.23	Effective Date: Authority Date:	November 30, 1928

The Municipal Profiles are a compilation of statistical, financial, and other information about municipalities in the Province of Alberta. The information is based on reports submitted and data made available to Alberta Municipal Affairs as of today. The Ministry is not responsible for the accuracy of the information. Users are encouraged to verify the accuracy of the information contained in the Municipal Profiles before relving on it



### **Contacts Profile**

Created on 5/3/2024 12:49:35PM

# Town of Three Hills

#### Web Site: <u>www.threehills.ca</u> Email: info@threehills.ca

### Hours of Operation:

8:30am-4:00pm Mon-Fri

#### Mayor

Raymond Wildeman Email: rwildeman@threehills.ca

#### Councillors

Dennis Hazelton Marilyn Sept Miriam Kirk

Byrne Lammle

#### **Chief Administrative Officer**

Ryan Leuzinger Email: cao@threehills.ca

#### MLA & Constituency

Honourable Nathan Cooper, Olds-Didsbury-Three Hills

The Municipal Profiles are a compilation of statistical, financial, and other information about municipalities in the Province of Alberta. The information is based on reports submitted and data made available to Alberta Municipal Affairs as of today. The Ministry is not responsible for the accuracy of the information. Users are encouraged to verify the accuracy of the information contained in the Municipal Profiles before relying on it

Municipal Code: 0316

PO Box 610 Three Hills, AB T0M 2A0 **Phone:** 403-443-5822 **Fax:** 403-443-2616



### Statistics Profile Created on 5/3/2024 12:51:11PM

### Town of Three Hills

Municipal Code:0316

#### Membership in regional services commissions

(None)

	<u>2021</u>	<u>2020</u>	<u>2019</u>	<u>2018</u>	<u>2017</u>
Population			3,212	3,212	3,212
Total Full-Time Municipal Positions	29	26	26	32	30
Total Area of Municipality (Hectares)	673.0	673.0	673.0	687.0	687.0
Number of Hamlets (Specialized Municipalities & Municipal Districts Only)					
Length of all Open Roads Maintained (Kilometers)	42.62	42.62	42.62	42.62	31.37
Water Mains Length (Kilometers)	64.38	64.38	64.38	64.38	54.57
Wastewater Mains Length (Kilometers)	26.43	26.43	26.43	26.43	26.43
Storm Drainage Mains Length (Kilometers)	5.26	5.26	5.26	5.26	5.26
Number of Residences (Summer Villages Only)					
Number of Dwelling Units	1,380	1,377	1,377	1,377	1,377

hosta

Created on 5/3/2024 12:52:35PM

### Town of Three Hills

<u>2021</u> 2020 <u>2019</u> Assets \$10,382,220 \$11,564,648 \$18,351,277 Cash and Temporary Investments Taxes & Grants in Place of Taxes Receivable Current 138,849 238,418 96,312 Arrears 76,194 81,747 55,725 0 0 0 Allowance 1,146,769 2,606,932 6,744,270 **Receivable From Other Governments** 323,891 111,448 117,673 Loans Receivable Trade and Other Receivables 373,494 1,355,095 519,555 **Debt Charges Recoverable** 0 0 0 Inventories Held for Resale Land 806.675 738,240 839,413 Other 22,816 5,136 26,026 50 50 70 Long Term Investments 0 0 0 Other Current Assets 0 0 0 Other Long Term Assets **Total Financial Assets** \$13,270,958 \$16,701,714 \$26,750,321 Liabilities \$0 \$0 \$0 **Temporary Loans Payable** Payable to Other Governments 0 0 0 929,331 1,788,356 1,203,714 Accounts Payable & Accrued Liabilities **Deposit Liabilities** 93,915 98,075 168,756 **Deferred Revenue** 2,610,870 2,664,876 10,285,090 Long Term Debt 6,834,800 7,287,347 7,797,364 Other Current Liabilities 0 0 0 451,404 367,404 Other Long Term Liabilities 0 **Total Liabilities** \$10,920,320 \$12,290,058 \$19,822,328 \$2,350,638 \$4,411,656 \$6,927,993 Net Financial Assets (Net Debt) **Non-Financial Assets** \$56,804,468 \$53,373,878 \$41,447,679 **Tangible Capital Assets** Inventory for Consumption 130,191 117,087 171,789 Prepaid Expenses 300 6.359 50,717 **Total Non-Financial Assets** \$56,934,959 \$53,497,324 \$41,670,185 **Accumulated Surplus** <u>\$59,285,597</u> \$57,908,980 \$48,598,178

The Municipal Profiles are a compilation of statistical, financial, and other information about municipalities in the Province of Alberta. The information is based on reports submitted and data made available to Alberta Municipal Affairs as of today. The Ministry is not responsible for the accuracy of the information. Users are encouraged to verify the accuracy of the information contained in the Municipal Profiles before relving on it

Municipal Code: 0316



Created on 5/3/2024 12:52:35PM

Town of Three Hills		Μι	inicipal Code: 0316
	<u>2021</u>	<u>2020</u>	<u>2019</u>
Accumulated Surplus			
Unrestricted Surplus	716,367	3,378,352	7,529,279
Restricted Surplus	8,599,562	8,444,097	7,418,584
Equity in Tangible Capital Assets	49,969,668	46,086,531	33,650,315

	<u>2021</u>	<u>2020</u>	<u>2019</u>
Debt Limit Information			
Debt limit	12,715,338	12,852,755	13,239,822
Actual debt	6,834,800	7,287,347	7,797,364
Debt servicing limit	2,119,223	2,142,126	2,206,637
Actual servicing	625,986	657,137	729,579
Education Taxes	884,315	896,066	856,742



# Property Tax Rates Profile

Created on 5/3/2024 12:53:47PM

# Town of Three Hills

Municipal Code: 0316

### Property Tax Rates (expressed in mills)

2022	<u>Residential/</u> <u>Farmland</u>	<u>Non-Residential</u>
Municipal Tax Rate	9.7800	12.7700
Education - Alberta School Foundation Fund Tax Rate	2.5087	3.7378
Allowance For Non-Collection of Requisitioned Taxes	0	0
Seniors Lodge Accommodation Tax Rate	0.0384	0.0384

2021	<u>Residential/</u> <u>Farmland</u>	Non-Residential
Municipal Tax Rate	9.7810	12.7695
Education - Alberta School Foundation Fund Tax Rate	2.6055	3.8851
Allowance For Non-Collection of Requisitioned Taxes	0	0
Seniors Lodge Accommodation Tax Rate	0.0393	0.0393

2020	<u>Residential/</u> <u>Farmland</u>	Non-Residential
Municipal Tax Rate	10.3186	12.7695
Education - Alberta School Foundation Fund Tax Rate	2.6199	3.6587
Allowance For Non-Collection of Requisitioned Taxes	0	0
Seniors Lodge Accommodation Tax Rate	0.0380	0.0380

### **Assessment Profile**

1berta

Government

Created on 5/3/2024 12:55:18PM

Town of Three Hills			Municipal Code: 0316
	<u>2024</u>	<u>2023</u>	<u>2022</u>
Equalized Assessment			
Residential	\$278,903,157	\$266,264,420	\$256,247,563
Farmland	211,000	210,560	210,560
Non-residential	56,481,970	57,093,103	54,469,979
Non-residential linear	5,259,450	4,918,150	4,841,860
Non-residential railway	0	0	0
Non-res. co-generating M&E	0	0	0
Machinery and equipment	1,656,090	1,569,890	1,329,330
Total =	\$342,511,667	\$330,056,123	\$317,099,292
Equalized municipal tax rates*	0	0	0.0104
* The formula is to divide prior year's Municipal	l Property Taxes by current y	vear's Total Equalized Ass	sessment
Assessment Statistics			
Total assessment services cost	\$0	\$0	\$0
Number of Asst. Complaints Heard by Assessment Review Board	0	0	0

Gover	rnment		Location and History Pro Created on 5/3/2024 12:47:36PI		
Town c	of Tofiel	d			Municipal Code: 03
Location [	Descriptio	ı	View Location Map (url to the pdf lo	ocation map)	
Twp	Rge	Mer		Longitude	Latitude
51	19	W4		112°40'	53°22'
	ghbour: Be		punty		
Incorpora Municipal	tion Histor Boundary	<b>'y</b> Docume	ent Search (url to search results page		
Incorpora Municipal <u>Status</u> :	tion Histor Boundary Tow	<b>'y</b> Docume n	ent Search (url to search results page	Effective Date:	September 10, 1909
Incorpora <u>Municipal</u> <u>Status</u> : <u>Authority</u>	tion Histor Boundary Tow : Orde	<b>'y</b> Docume n er in Cou	ent <u>Search</u> (url to search results page		September 10, 1909 September 10, 1909
Incorpora Municipal <u>Status</u> :	tion Histor Boundary Tow : Ordo Sep	<b>y</b> Docume n er in Cou 30, 190	ent <u>Search</u> (url to search results page	Effective Date:	•
Incorpora <u>Municipal</u> <u>Status</u> : <u>Authority</u> <u>Gazette</u> :	tion Histor Boundary Tow : Ordo Sep ts: Erec	<b>y</b> Docume n er in Cou 30, 190 cted as t	ent <u>Search</u> (url to search results page uncil 570/09 9, p. 2	<u>Effective Date</u> : <u>Authority Date</u> :	September 10, 1909
Incorpora Municipal Status: Authority Gazette: Comment Status:	tion Histor Boundary Tow : Orde Sep <u>ts</u> : Erec Villa	<b>y</b> Docume n er in Cou 30, 190 cted as t	ent Search (url to search results page uncil 570/09 9, p. 2 he Town of Tofield.	Effective Date: Authority Date: Effective Date:	September 10, 1909 September 09, 1907
Incorpora Municipal Status: Authority Gazette: Comment Status: Authority	tion Histor Boundary Tow : Orde Sep ss: Erec Villa : Orde	<b>y</b> Docume n er in Cou 30, 190 cted as t ge ge er in Cou	ent <u>Search</u> (url to search results page uncil 570/09 9, p. 2 he Town of Tofield. uncil 528/07	<u>Effective Date</u> : <u>Authority Date</u> :	September 10, 1909
Incorpora Municipal Status: Authority Gazette: Comment Status:	tion Histor Boundary Tow : Orde Sep ts: Erec Villa : Orde Sep	<b>y</b> Docume n er in Cou 30, 190 cted as t ge er in Cou 30, 190	ent <u>Search</u> (url to search results page uncil 570/09 9, p. 2 he Town of Tofield. uncil 528/07	Effective Date: Authority Date: Effective Date:	September 10, 1909 September 09, 1907



### **Contacts Profile**

Created on 5/3/2024 12:49:35PM

# Town of Tofield

Municipal Code: 0318

Tofield, AB T0B 4J0 Phone: 780-662-3269

Fax: 780-662-3929

PO Box 30

Web Site: <u>www.tofieldalberta.ca</u> Email: adminclerk@tofieldalberta.ca

#### Hours of Operation:

8:30am-4:30pm Mon-Fri

#### Mayor

Debora Lynn Dueck Email: mayor@tofieldalberta.ca

#### Councillors

Brenda Lee Yvette Chehade Larry Tiedemann

Harold Neale Conquest

Norman Leanard Martineau

#### **Chief Administrative Officer**

Cindy Neufeld Email: cneufeld@tofieldalberta.ca

#### MLA & Constituency

Jackie Lovely, Camrose



# Statistics Profile

Created on 5/3/2024 12:51:11PM

# Town of Tofield

Municipal Code:0318

#### Membership in regional services commissions

Beaver Emergency Services Commission

Highway 14 Regional Water Services Commission

	<u>2021</u>	<u>2020</u>	<u>2019</u>	<u>2018</u>	<u>2017</u>
Population			2,081	2,081	2,081
Total Full-Time Municipal Positions	15	15	15	16	16
Total Area of Municipality (Hectares)	861.0	861.0	861.0	903.8	903.8
Number of Hamlets (Specialized Municipalities & Municipal Districts Only)					
Length of all Open Roads Maintained (Kilometers)	25.20	25.20	25.20	25.20	25.20
Water Mains Length (Kilometers)	16.00	16.00	16.00	16.00	16.00
Wastewater Mains Length (Kilometers)	15.00	15.00	15.00	15.00	15.00
Storm Drainage Mains Length (Kilometers)	1.00	1.00	1.00	1.00	1.00
Number of Residences (Summer Villages Only)					
Number of Dwelling Units	1,062	1,062	1,062	1,061	1,060

nontra 1

Created on 5/3/2024 12:52:36PM

### Town of Tofield

<u>2021</u> 2020 <u>2019</u> Assets \$2,286,074 \$1,040,795 \$3,296,118 Cash and Temporary Investments Taxes & Grants in Place of Taxes Receivable Current 317,740 367,133 370,037 Arrears 256,414 277,381 109,615 0 0 0 Allowance 224,076 218,273 375,331 **Receivable From Other Governments** 0 Loans Receivable 0 0 Trade and Other Receivables 226,191 181.095 209.099 **Debt Charges Recoverable** 0 0 0 Inventories Held for Resale Land 255,000 255,000 255,000 Other 0 0 0 711.861 659.085 0 Long Term Investments 1,641,907 1,622,178 1,594,203 Other Current Assets Other Long Term Assets 0 0 0 **Total Financial Assets** \$6,876,263 \$3,954,080 \$5,919,263 Liabilities \$0 \$0 \$0 **Temporary Loans Payable** Payable to Other Governments 0 0 0 348,854 337,408 363.230 Accounts Payable & Accrued Liabilities **Deposit Liabilities** 2,100 3,000 2,700 **Deferred Revenue** 154,336 1,460,270 1,173,997 Long Term Debt 4,674,566 5,021,143 4,004,814 Other Current Liabilities 0 0 0 0 0 Other Long Term Liabilities 0 **Total Liabilities** \$5,179,856 \$6,821,821 \$5,544,741 \$739,407 \$54,442 \$(1,590,661) Net Financial Assets (Net Debt) **Non-Financial Assets Tangible Capital Assets** \$21,779,672 \$21,107,494 \$21,391,547 Inventory for Consumption 0 0 0 5.453 13.215 Prepaid Expenses 7,031 **Total Non-Financial Assets** \$21,785,125 \$21,120,709 \$21,398,578 **Accumulated Surplus** <u>\$21,175,151</u> \$19,807,917 <u>\$22,524,532</u>

The Municipal Profiles are a compilation of statistical, financial, and other information about municipalities in the Province of Alberta. The information is based on reports submitted and data made available to Alberta Municipal Affairs as of today. The Ministry is not responsible for the accuracy of the information. Users are encouraged to verify the accuracy of the information contained in the Municipal Profiles before relving on it

Municipal Code: 0318



Created on 5/3/2024 12:52:36PM

Town of Tofield			Municipal Code: 0318	
	<u>2021</u>	<u>2020</u>	<u>2019</u>	
Accumulated Surplus				
Unrestricted Surplus	98,277	6,754	(1,786,696)	
Restricted Surplus	5,321,149	5,082,046	4,207,880	
Equity in Tangible Capital Assets	17,105,106	16,086,351	17,386,733	

	<u>2021</u>	<u>2020</u>	<u>2019</u>
Debt Limit Information			
Debt limit	8,254,551	8,371,214	6,946,619
Actual debt	4,674,566	5,021,143	4,004,814
Debt servicing limit	1,375,758	1,395,202	1,157,770
Actual servicing	498,657	498,658	418,840
Education Taxes	667,891	699,470	712,447



# Property Tax Rates Profile

Created on 5/3/2024 12:53:47PM

# Town of Tofield

Municipal Code: 0318

### Property Tax Rates (expressed in mills)

2022	<u>Residential/</u> <u>Farmland</u>	<u>Non-Residential</u>
Municipal Tax Rate	9.5245	17.4144
Education - Alberta School Foundation Fund Tax Rate	2.6953	3.9649
Allowance For Non-Collection of Requisitioned Taxes	0	0
Seniors Lodge Accommodation Tax Rate	0.4538	0.4538

2021	<u>Residential/</u> <u>Farmland</u>	<u>Non-Residential</u>
Municipal Tax Rate	9.3212	17.2659
Education - Alberta School Foundation Fund Tax Rate	2.6820	3.8869
Allowance For Non-Collection of Requisitioned Taxes	0	0
Seniors Lodge Accommodation Tax Rate	0.4364	0.4364

2020	<u>Residential/</u> <u>Farmland</u>	Non-Residential
Municipal Tax Rate	9.4439	17.1271
Education - Alberta School Foundation Fund Tax Rate	2.8670	4.0131
Allowance For Non-Collection of Requisitioned Taxes	0	0
Seniors Lodge Accommodation Tax Rate	0.4188	0.4188

1berta Government

### Assessment Profile

Created on 5/3/2024 12:55:19PM

Town of Tofield			Municipal Code: 0318
	<u>2024</u>	<u>2023</u>	<u>2022</u>
Equalized Assessment			
Residential	\$197,278,401	\$183,034,816	\$182,876,825
Farmland	263,900	264,100	264,100
Non-residential	48,247,796	45,444,408	46,469,222
Non-residential linear	5,436,070	5,298,420	5,121,590
Non-residential railway	0	0	0
Non-res. co-generating M&E	0	0	0
Machinery and equipment	1,782,330	260,920	265,830
Total =	\$253,008,497	\$234,302,664	\$234,997,567
Equalized municipal tax rates*	0	0	0.0095
* The formula is to divide prior year's Municipal	Property Taxes by current	year's Total Equalized Ass	sessment
Assessment Statistics			
Total assessment services cost	\$0	\$0	\$0
Number of Asst. Complaints Heard by Assessment Review Board	0	0	0

Gove	erta ernment		Location and History Profile Created on 5/3/2024 12:47:36PM		
Town	of Troch	u			Municipal Code: 0
Location	Descriptio	n	View Location Map (url to the pdf location map)		
Twp	Rge	Mer	Longitu	ıde	Latitude
33	23	W4	113°	°13'	51°50'
ncorpora	ighbour: Kr ation Histor	ry	·		
Incorpora Municipa	ation Histor	r <b>y</b> Documer	nt <u>Search</u> (url to search results page of Annexation PDF's		August 01, 1000
Incorpora <u>Municipa</u> <u>Status</u> :	ation Histor Il Boundary Tow	<b>ry</b> Documer n	nt <u>Search</u> (url to search results page of Annexation PDF'	ate:	August 01, 1962
Incorpora <u>Municipa</u> <u>Status</u> : Authority	ation Histor <u>I Boundary</u> Tow <u>y</u> : Ord	<b>ry</b> <u>Documer</u> n er in Cou	nt Search (url to search results page of Annexation PDF's <u>Effective Da</u> ncil 1124/62 <u>Authority Da</u>	ate:	August 01, 1962 July 24, 1962
Incorpora	ation Histor al Boundary Tow <b>y</b> : Ord Aug	<b>ry</b> Documer n er in Cou 15, 1962	nt Search (url to search results page of Annexation PDF's <u>Effective Da</u> ncil 1124/62 <u>Authority Da</u>	ate:	
Incorpora <u>Municipa</u> <u>Status</u> : <u>Authority</u> <u>Gazette</u> :	ation Histor al Boundary Tow <b>y</b> : Ord Aug	<b>ry</b> Documer n er in Cou 15, 1962	nt Search (url to search results page of Annexation PDF' <u>Effective Da</u> ncil 1124/62 2 p. 1385	ate:	
Incorpora <u>Municipa</u> <u>Status</u> : <u>Authority</u> <u>Gazette</u> : <u>Commer</u>	ation Histor al Boundary Tow <b>y</b> : Ord Aug	r <b>y</b> Documer n er in Cou 15, 1962 med as th	nt Search (url to search results page of Annexation PDF' <u>Effective Da</u> ncil 1124/62 2 p. 1385	ate: ate:	
Incorpora <u>Municipa</u> <u>Status</u> : <u>Authority</u> <u>Gazette</u> :	ation Histor al Boundary Tow Y: Ord Aug nts: Forr Villa	r <b>y</b> Documer n er in Cou 15, 1962 med as th	nt Search (url to search results page of Annexation PDF's Effective Da ncil 1124/62 2 p. 1385 ne Town of Trochu.	<u>ate</u> : ate: ate:	July 24, 1962
Incorpora <u>Municipa</u> <u>Status</u> : <u>Authority</u> <u>Gazette</u> : <u>Commer</u> <u>Status</u> :	ation Histor Al Boundary Tow Y: Ord Aug <u>nts</u> : Forr Villa Y: Ord	r <b>y</b> Documer n er in Cou 15, 1962 med as th	nt Search (url to search results page of Annexation PDF's Effective Da Authority Da 2 p. 1385 ne Town of Trochu. ncil 366/11	<u>ate</u> : ate: ate:	July 24, 1962 May 05, 1911



### **Contacts Profile**

Created on 5/3/2024 12:49:35PM

# Town of Trochu

### Web Site: www.town.trochu.ab.ca

Email: toni.nelson@townoftrochu.ca

#### Hours of Operation:

8:30am-12:00pm, 1:00pm-4:00pm Mon-Fri

#### Mayor

Barry Kletke Email: barry.kletke@townoftrochu.ca

#### Councillors

Chris Armstrong Jennifer (Jenny) Lyver William (Bill) Cunningham Jaime Martel Cerilo De La Cruz Chris Reeds

#### **Chief Administrative Officer**

Carl Peterson Email: carl.peterson@townoftrochu.ca

#### **MLA & Constituency**

Honourable Nathan Cooper, Olds-Didsbury-Three Hills

The Municipal Profiles are a compilation of statistical, financial, and other information about municipalities in the Province of Alberta. The information is based on reports submitted and data made available to Alberta Municipal Affairs as of today. The Ministry is not responsible for the accuracy of the information. Users are encouraged to verify the accuracy of the information contained in the Municipal Profiles before relying on it

Municipal Code: 0320

PO Box 340 Trochu, AB T0M 2C0 Phone: 403-442-3085 Fax: 403-442-2528



### Statistics Profile Created on 5/3/2024 12:51:11PM

# Town of Trochu

Municipal Code:0320

#### Membership in regional services commissions

(None)

	<u>2021</u>	<u>2020</u>	<u>2019</u>	<u>2018</u>	<u>2017</u>
Population			1,058	1,058	1,058
Total Full-Time Municipal Positions	12	12	12	12	12
Total Area of Municipality (Hectares)	276.0	276.0	276.0	202.0	202.0
Number of Hamlets (Specialized Municipalities & Municipal Districts Only)					
Length of all Open Roads Maintained (Kilometers)	14.50	14.50	14.50	14.50	14.50
Water Mains Length (Kilometers)	14.00	14.00	14.00	14.00	14.00
Wastewater Mains Length (Kilometers)	11.25	7.01	7.01	7.01	7.01
Storm Drainage Mains Length (Kilometers)	5.27	5.27	5.27	5.27	5.27
Number of Residences (Summer Villages Only)					
Number of Dwelling Units	462	460	460	450	450

hosta

Municipal Code: 0320

Created on 5/3/2024 12:52:36PM

### Town of Trochu

<u>2021</u> 2020 <u>2019</u> Assets \$1,306,694 \$1,123,252 \$0 Cash and Temporary Investments Taxes & Grants in Place of Taxes Receivable Current 79,284 50,376 117,266 Arrears 25,740 79,685 63,891 0 0 0 Allowance 89,423 **Receivable From Other Governments** 145,406 1,392,258 Loans Receivable 0 0 0 Trade and Other Receivables 165,545 215,143 183,084 **Debt Charges Recoverable** 0 0 0 Inventories Held for Resale Land 0 0 1,460,666 Other 0 0 0 0 0 10 Long Term Investments 0 0 0 Other Current Assets 0 0 0 Other Long Term Assets **Total Financial Assets** \$1,722,669 \$1,737,462 \$3,037,592 Liabilities \$0 \$0 **Temporary Loans Payable** \$263,697 Payable to Other Governments 18,430 25,229 20,396 256,418 505,115 200,408 Accounts Payable & Accrued Liabilities **Deposit Liabilities** 537,801 89,642 71,384 **Deferred Revenue** 531,133 621,904 1,355,485 Long Term Debt 674.857 752.214 835,824 Other Current Liabilities 0 0 0 0 0 Other Long Term Liabilities 0 **Total Liabilities** \$2,257,801 \$2,483,497 \$2,018,639 \$(295,970) \$(520,339) \$554,095 Net Financial Assets (Net Debt) **Non-Financial Assets Tangible Capital Assets** \$11,036,203 \$11,251,394 \$8,898,211 Inventory for Consumption 38,931 0 0 0 Prepaid Expenses 17,625 50,458 **Total Non-Financial Assets** \$8,898,211 \$12,528,163 \$12,761,322 Accumulated Surplus \$12,232,193 \$12,240,983 \$9,452,306



Created on 5/3/2024 12:52:36PM

Town of Trochu			nicipal Code: 0320
Accumulated Surplus	<u>2021</u>	<u>2020</u>	<u>2019</u>
Unrestricted Surplus	477,971	369,571	27,961
Restricted Surplus	901,493	866,862	843,028
Equity in Tangible Capital Assets	10,852,729	11,004,550	8,581,317

	<u>2021</u>	<u>2020</u>	<u>2019</u>
Debt Limit Information			
Debt limit	4,654,258	4,766,612	4,993,904
Actual debt	674,857	752,214	835,824
Debt servicing limit	775,709	794,435	832,317
Actual servicing	62,480	99,777	116,657
Education Taxes	237,772	244,731	251,799



# Property Tax Rates Profile

Created on 5/3/2024 12:53:47PM

# Town of Trochu

Municipal Code: 0320

### Property Tax Rates (expressed in mills)

2022	<u>Residential/</u> <u>Farmland</u>	<u>Non-Residential</u>
Municipal Tax Rate	11.8177	23.8177
Education - Alberta School Foundation Fund Tax Rate	2.7086	3.8283
Allowance For Non-Collection of Requisitioned Taxes	0	0
Seniors Lodge Accommodation Tax Rate	0	0

2021	<u>Residential/</u> <u>Farmland</u>	<u>Non-Residential</u>
Municipal Tax Rate	11.5000	23.4976
Education - Alberta School Foundation Fund Tax Rate	2.5969	3.7378
Allowance For Non-Collection of Requisitioned Taxes	0	0
Seniors Lodge Accommodation Tax Rate	0	0

2020	<u>Residential/</u> <u>Farmland</u>	Non-Residential
Municipal Tax Rate	11.5000	23.5000
Education - Alberta School Foundation Fund Tax Rate	2.6658	4.5550
Allowance For Non-Collection of Requisitioned Taxes	0	0
Seniors Lodge Accommodation Tax Rate	0	0

1berta Government

### Assessment Profile

Created on 5/3/2024 12:55:19PM

Town of Trochu		٨	/unicipal Code: 0320
	<u>2024</u>	<u>2023</u>	<u>2022</u>
Equalized Assessment			
Residential	\$73,119,704	\$71,500,606	\$70,865,037
Farmland	25,000	24,780	24,780
Non-residential	14,957,629	14,667,222	14,964,351
Non-residential linear	1,975,550	1,845,160	1,807,120
Non-residential railway	0	0	0
Non-res. co-generating M&E	0	0	0
Machinery and equipment	261,890	245,920	240,130
Total	\$90,339,773	\$88,283,688	\$87,901,418
Equalized municipal tax rates*	0	0	0.0133
• * The formula is to divide prior year's Municipal F	Property Taxes by current y	ear's Total Equalized Asse	essment
Assessment Statistics			
Total assessment services cost	\$0	\$0	\$0
Number of Asst. Complaints Heard by Assessment Review Board	0	0	0

Gover	erte		Location and History P Created on 5/3/2024 12:47:37		
Town o	of Two H	Hills			Municipal Code: 0
Location [	Descriptio	n	View Location Map (url to the pd	f location map)	
Twp	Rge	Mer		Longitude	Latitude
54	12	W4		111°45'	53°43'
Incorpora	tion Histor	ry	Two Hills No. 21		
ncorpora	tion Histor	ry	Two Hills No. 21 <u>nt Search</u> (url to search results pa	age of Annexation PDF's)	
Incorpora <u>Municipal</u>	tion Histor	r <b>y</b> Docume		age of Annexation PDF's) <u>Effective Date</u> :	January 01, 1958
Incorpora <u>Municipal</u> <u>Status</u> :	tion Histor Boundary Tow	r <b>y</b> Docume n			January 01, 1955 December 29, 1954
Incorpora <u>Municipal</u> <u>Status</u> : <u>Authority</u> <u>Gazette</u> :	tion Histor Boundary Tow : Ord Jan	r <b>y</b> Docume n er in Cou 15, 1955	<u>nt Search</u> (url to search results pa uncil 1784/54 5, p. 25	Effective Date:	•
Incorpora <u>Municipal</u> <u>Status</u> : <u>Authority</u> <u>Gazette</u> :	tion Histor Boundary Tow : Ord Jan	r <b>y</b> Docume n er in Cou 15, 1955	<u>nt Search</u> (url to search results pa incil 1784/54	Effective Date:	•
Incorpora	tion Histor Boundary Tow : Ord Jan	r <b>y</b> Docume n er in Cou 15, 1955 med as th	<u>nt Search</u> (url to search results pa uncil 1784/54 5, p. 25	Effective Date:	•
Incorpora <u>Municipal</u> <u>Status</u> : <u>Authority</u> <u>Gazette</u> : <u>Comment</u>	tion Histor Boundary Tow : Ord Jan ts: Forr Villa	r <b>y</b> Docume n er in Cou 15, 1955 med as th	<u>nt Search</u> (url to search results pa uncil 1784/54 5, p. 25 ne Town of Two Hills.	Effective Date: Authority Date:	December 29, 1954
Incorpora <u>Municipal</u> <u>Status</u> : <u>Authority</u> <u>Gazette</u> : <u>Comment</u> <u>Status</u> :	tion Histor Boundary Tow : Ord Jan ts: Forr Villa : Mini	r <b>y</b> Docume n er in Cou 15, 1955 ned as th	nt <u>Search</u> <i>(url to search results pa</i> uncil 1784/54 5, p. 25 he Town of Two Hills. rder	Effective Date: Authority Date: Effective Date:	December 29, 1954 June 04, 1929



### **Contacts Profile**

Created on 5/3/2024 12:49:36PM

## Town of Two Hills

### Web Site: <u>www.townoftwohills.com</u> Email: info@townoftwohills.com

#### Hours of Operation:

8:30am-4:30pm Mon-Fri

#### Mayor

Leonard L. Ewanishan **Email:** 

#### Councillors

Sonny Rajoo Michael Tarkowski Arnold Romaniuk

Joyce Elaine Sorochan

#### **Chief Administrative Officer**

Adam Kozakiewicz Email: cao@townoftwohills.com

#### MLA & Constituency

Honourable Jackie Armstrong-Homeniuk, Fort Saskatchewan-Vegreville

The Municipal Profiles are a compilation of statistical, financial, and other information about municipalities in the Province of Alberta. The information is based on reports submitted and data made available to Alberta Municipal Affairs as of today. The Ministry is not responsible for the accuracy of the information. Users are encouraged to verify the accuracy of the information contained in the Municipal Profiles before relying on it

Municipal Code: 0322

PO Box 630 Two Hills, AB T0B 4K0 Phone: 780-657-3395 Fax: 780-657-2158



# Statistics Profile

Created on 5/3/2024 12:51:11PM

## Town of Two Hills

Municipal Code:0322

### Membership in regional services commissions

Two Hills Regional Waste Management Commission

	<u>2021</u>	<u>2020</u>	<u>2019</u>	<u>2018</u>	<u>2017</u>
Population			1,443	1,443	1,443
Total Full-Time Municipal Positions	9	9	9	7	7
Total Area of Municipality (Hectares)	312.0	312.0	312.0	349.0	349.0
Number of Hamlets (Specialized Municipalities & Municipal Districts Only)					
Length of all Open Roads Maintained (Kilometers)	17.23	17.23	17.23	17.23	17.23
Water Mains Length (Kilometers)	17.07	17.07	17.07	17.07	17.07
Wastewater Mains Length (Kilometers)	16.96	16.96	16.96	16.96	16.96
Storm Drainage Mains Length (Kilometers)	3.32	3.32	3.32	3.32	3.32
Number of Residences (Summer Villages Only)					
Number of Dwelling Units	548	548	548	548	548

nontra 1

Created on 5/3/2024 12:52:36PM

### Town of Two Hills

<u>2021</u> 2020 <u>2019</u> Assets \$951,448 \$1,017,186 \$1,231,440 Cash and Temporary Investments Taxes & Grants in Place of Taxes Receivable Current 378,776 237,219 211,174 Arrears 284,087 280,425 269,967 0 0 0 Allowance 361,378 **Receivable From Other Governments** 150,060 469,441 Loans Receivable 0 0 0 Trade and Other Receivables 115,730 83,996 119,785 **Debt Charges Recoverable** 0 0 0 Inventories Held for Resale Land 64,377 64,377 64,377 Other 0 0 0 5,556 5.556 5,556 Long Term Investments 0 0 0 Other Current Assets 0 0 0 Other Long Term Assets **Total Financial Assets** \$1,950,034 \$2,050,137 \$2,371,740 Liabilities \$0 \$0 \$0 **Temporary Loans Payable** Payable to Other Governments 0 0 0 179,417 304,512 246,554 Accounts Payable & Accrued Liabilities **Deposit Liabilities** 40,059 55,293 81,390 **Deferred Revenue** 293,762 448,324 653,413 Long Term Debt 3,693,657 3,574,972 3,102,713 Other Current Liabilities 110,694 110,694 110,694 Other Long Term Liabilities 0 0 0 **Total Liabilities** \$4,317,589 \$4,493,795 \$4,194,764 \$(2,367,555) \$(2,443,658) \$(1,823,024) Net Financial Assets (Net Debt) **Non-Financial Assets Tangible Capital Assets** \$16,395,458 \$16,254,149 \$15,341,121 Inventory for Consumption 65,600 39,525 42,289 Prepaid Expenses 0 0 0 **Total Non-Financial Assets** \$17,749,050 \$16,325,189 \$17,235,453 **Accumulated Surplus** \$15,381,495 <u>\$14,791,795</u> \$14,502,165

The Municipal Profiles are a compilation of statistical, financial, and other information about municipalities in the Province of Alberta. The information is based on reports submitted and data made available to Alberta Municipal Affairs as of today. The Ministry is not responsible for the accuracy of the information. Users are encouraged to verify the accuracy of the information contained in the Municipal Profiles before relving on it

Municipal Code: 0322



Created on 5/3/2024 12:52:36PM

Town of Two Hills		Mu	inicipal Code: 0322
Accumulated Surplus	<u>2021</u>	<u>2020</u>	<u>2019</u>
Unrestricted Surplus	1,067,522	762,911	860,299
Restricted Surplus	712,097	828,046	922,448
Equity in Tangible Capital Assets	13,601,876	13,200,838	12,719,418

	<u>2021</u>	<u>2020</u>	<u>2019</u>
Debt Limit Information			
Debt limit	4,799,019	5,025,518	4,094,562
Actual debt	3,693,658	3,574,972	3,102,713
Debt servicing limit	799,837	837,586	682,427
Actual servicing	357,991	346,603	362,680
Education Taxes	214,717	225,577	236,299



# Property Tax Rates Profile

Created on 5/3/2024 12:53:47PM

# Town of Two Hills

Municipal Code: 0322

### Property Tax Rates (expressed in mills)

2022	<u>Residential/</u> <u>Farmland</u>	<u>Non-Residential</u>
Municipal Tax Rate	13.9900	28.9600
Education - Alberta School Foundation Fund Tax Rate	2.7300	3.9000
Allowance For Non-Collection of Requisitioned Taxes	0	0
Seniors Lodge Accommodation Tax Rate	0	0

2021	<u>Residential/</u> <u>Farmland</u>	<u>Non-Residential</u>
Municipal Tax Rate	11.2400	24.4500
Education - Alberta School Foundation Fund Tax Rate	2.5600	3.7600
Allowance For Non-Collection of Requisitioned Taxes	0	0
Seniors Lodge Accommodation Tax Rate	0	0

2020	<u>Residential/</u> <u>Farmland</u>	<u>Non-Residential</u>
Municipal Tax Rate	10.5400	23.7500
Education - Alberta School Foundation Fund Tax Rate	2.5500	3.7500
Allowance For Non-Collection of Requisitioned Taxes	0	0
Seniors Lodge Accommodation Tax Rate	0	0

### **Assessment Profile**

Alberta

Government

Created on 5/3/2024 12:55:19PM

Town of Two Hills		٨	Iunicipal Code: 0322
	<u>2024</u>	<u>2023</u>	<u>2022</u>
Equalized Assessment			
Residential	\$62,393,204	\$61,348,489	\$60,412,160
Farmland	7,160	7,160	7,160
Non-residential	11,441,384	10,976,184	10,887,783
Non-residential linear	2,518,800	2,358,880	2,321,710
Non-residential railway	0	0	0
Non-res. co-generating M&E	0	0	0
Machinery and equipment	26,980	25,320	24,710
Total	\$76,387,528	\$74,716,033	\$73,653,523
Equalized municipal tax rates*	0	0	0.0142
* The formula is to divide prior year's Municipal F	Property Taxes by current y	ear's Total Equalized Asse	essment
Assessment Statistics			
Total assessment services cost	\$0	\$0	\$0
Number of Asst. Complaints Heard by Assessment Review Board	0	0	0

Gover	rnment		Location and History Profile Created on 5/3/2024 12:47:37PM	
Town c	of Valley	view		Municipal Code: 03
Location [	Descriptio	n j	View Location Map (url to the pdf location map)	
Twp	Rge	Mer	Longitude	Latitude
70	22	W4	117°17	' 55°4'
ncorpora	tion Histo	ry	istrict of Greenview No. 16	
Incorpora Municipal	tion Histo Boundary	ry Documen	t Search (url to search results page of Annexation PDF's)	Eshavar 05, 1057
Incorpora <u>Municipal</u> <u>Status</u> :	tion Histo Boundary Tow	r <b>y</b> Documen <sup>:</sup> 'n	<u>t Search</u> (url to search results page of Annexation PDF's) <u>Effective Date</u> :	•
Incorpora <u>Municipal</u> <u>Status</u> : <u>Authority</u>	tion Histo Boundary Tow : Ord	r <b>y</b> Documen m er in Cour	<u>t Search</u> (url to search results page of Annexation PDF's) <u>Effective Date</u> : ncil 215/57 <u>Authority Date</u>	•
Incorpora <u>Municipal</u> <u>Status</u> : <u>Authority</u> <u>Gazette</u> :	tion Histo Boundary Tow : Ord Feb	ry Documen ∕n er in Cour 15, 1957,	<u>t Search</u> (url to search results page of Annexation PDF's) <u>Effective Date</u> : ncil 215/57 <u>Authority Date</u> , p. 227	•
Incorpora <u>Municipal</u> <u>Status</u> : <u>Authority</u> <u>Gazette</u> :	tion Histo Boundary Tow : Ord Feb	ry Documen ∕n er in Cour 15, 1957,	<u>t Search</u> (url to search results page of Annexation PDF's) <u>Effective Date</u> : ncil 215/57 <u>Authority Date</u>	•
Incorpora <u>Municipal</u> <u>Status</u> : <u>Authority</u> <u>Gazette</u> : <u>Comment</u>	tion Histo Boundary Tow : Ord Feb	ry Documen n er in Cour 15, 1957, med as the	<u>t Search</u> (url to search results page of Annexation PDF's) <u>Effective Date</u> : ncil 215/57 <u>Authority Date</u> , p. 227	: February 05, 1957
Incorpora	tion Histo Boundary Tow : Ord Es: Forn Villa	ry Documen n er in Cour 15, 1957, med as the	t Search (url to search results page of Annexation PDF's) Effective Date: ncil 215/57 , p. 227 e Town of Valleyview. Effective Date: Effective Date:	: February 05, 1957 January 01, 1955
Incorpora <u>Municipal</u> <u>Status</u> : <u>Authority</u> <u>Gazette</u> : <u>Comment</u> <u>Status</u> :	tion Histo Boundary Tow : Ord Feb ts: For Villa : Min Dec	ry Document er in Cour 15, 1957, med as the age isterial Ore 31, 1954,	t Search (url to search results page of Annexation PDF's) Effective Date: Authority Date p. 227 e Town of Valleyview. Effective Date: Authority Date	: February 05, 1957 January 01, 1955



### **Contacts Profile**

Created on 5/3/2024 12:49:36PM

# Town of Valleyview

### Web Site: www.valleyview.ca

Email: info@valleyview.ca

#### Hours of Operation:

8:00am-4:30pm Mon-Thur; 8:00am-12:00pm Fri

#### Mayor

Vern Lymburner Email: mayor@valleyview.ca

#### Councillors

Tanya Boman Delwin Slemp Glenn Burke Samantha Steinke Danny McCallum Ken Wittig

#### **Chief Administrative Officer**

Ben Berlinguette **Email:** bberlinguette@valleyview.ca

#### **MLA & Constituency**

Honourable Todd Loewen, Central Peace-Notley

The Municipal Profiles are a compilation of statistical, financial, and other information about municipalities in the Province of Alberta. The information is based on reports submitted and data made available to Alberta Municipal Affairs as of today. The Ministry is not responsible for the accuracy of the information. Users are encouraged to verify the accuracy of the information contained in the Municipal Profiles before relying on it

Municipal Code: 0325

PO Box 270 Valleyview, AB T0H 3N0 **Phone:** 780-524-5150 **Fax:** 780-524-2727



# **Statistics Profile**

Created on 5/3/2024 12:51:12PM

## Town of Valleyview

Municipal Code:0325

### Membership in regional services commissions

Greenview Regional Waste Management Commission

	<u>2021</u>	<u>2020</u>	<u>2019</u>	<u>2018</u>	<u>2017</u>
Population			1,863	1,863	1,863
Total Full-Time Municipal Positions	35	35	43	44	38
Total Area of Municipality (Hectares)	878.0	878.0	878.0	738.7	738.7
Number of Hamlets (Specialized Municipalities & Municipal Districts Only)					
Length of all Open Roads Maintained (Kilometers)	33.80	33.80	33.80	33.80	33.80
Water Mains Length (Kilometers)	28.39	28.39	28.39	28.39	28.39
Wastewater Mains Length (Kilometers)	23.71	23.71	23.71	23.71	23.71
Storm Drainage Mains Length (Kilometers)	2.91	2.91	2.91	2.91	2.91
Number of Residences (Summer Villages Only)					
Number of Dwelling Units	739	741	741	742	735



Created on 5/3/2024 12:52:36PM

# Town of Valleyview

Municipal Code: 0325

A	<u>2021</u>	<u>2020</u>	<u>2019</u>
Assets	¢c 700 000		<b>#0.000 7</b> 04
Cash and Temporary Investments	\$6,723,900	\$5,275,072	\$2,292,734
Taxes & Grants in Place of Taxes Receivable	00.000	47 705	4 47 000
Current	89,682	47,705	147,392
Arrears	64,157	98,841	48,646
Allowance Receivable From Other Governments	0	0	0
	43,883	276,069	1,217,948
Loans Receivable	0	0	0
Trade and Other Receivables	1,356,915	1,221,083	1,428,483
Debt Charges Recoverable	0	0	0
Inventories Held for Resale	4 000 440	4 000 500	4 050 750
Land	1,033,448	1,032,562	1,050,753
Other	0	0	0
Long Term Investments	0	0	0
Other Current Assets	0	0	21,371
Other Long Term Assets	0	0	0
Total Financial Assets	\$9,311,985	\$7,951,332	\$6,207,327
Temporary Loans Payable	\$0	\$0	\$0
Payable to Other Governments	0	0	79,191
Accounts Payable & Accrued Liabilities	624,369	565,325	687,467
Deposit Liabilities	35,095	33,095	29,145
Deferred Revenue	259,135	475,969	41,054
Long Term Debt	586,673	828,151	1,315,076
Other Current Liabilities	220,815	199,057	0
Other Long Term Liabilities	0	0	0
Total Liabilities	\$1,726,087	\$2,101,597	\$2,151,933
Net Financial Assets (Net Debt)	\$7,585,898	\$5,849,735	\$4,055,394
Non-Financial Assets			
Tangible Capital Assets	\$36,653,829	\$37,498,238	\$38,868,686
Inventory for Consumption	190,136	203,393	220,909
Prepaid Expenses	124,774	129,681	59,664
Total Non-Financial Assets	\$36,968,739	\$37,831,312	\$39,149,259
Accumulated Surplus	\$44,554,637	\$43,681,047	\$43,204,653



Created on 5/3/2024 12:52:36PM

Town of Valleyview		Μι	unicipal Code: 0325
	<u>2021</u>	<u>2020</u>	<u>2019</u>
Accumulated Surplus			
Unrestricted Surplus	5,664,348	3,546,397	2,109,562
Restricted Surplus	2,823,133	2,753,161	2,708,249
Equity in Tangible Capital Assets	36,067,156	37,381,489	38,386,842

	<u>2021</u>	<u>2020</u>	<u>2019</u>
Debt Limit Information			
Debt limit	14,557,596	13,885,827	21,965,474
Actual debt	586,673	828,151	1,315,076
Debt servicing limit	2,426,266	2,314,305	3,660,912
Actual servicing	141,699	78,184	529,592
Education Taxes	570,088	581,751	664,156



# Property Tax Rates Profile

Created on 5/3/2024 12:53:48PM

# Town of Valleyview


Municipal Code: 0325

### Property Tax Rates (expressed in mills)

2022	<u>Residential/</u> <u>Farmland</u>	<u>Non-Residential</u>
Municipal Tax Rate	9.0000	16.0503
Education - Alberta School Foundation Fund Tax Rate	2.7157	3.9719
Allowance For Non-Collection of Requisitioned Taxes	0	0
Seniors Lodge Accommodation Tax Rate	0.3127	0.3127

2021	<u>Residential/</u> <u>Farmland</u>	<u>Non-Residential</u>
Municipal Tax Rate	8.5000	15.5503
Education - Alberta School Foundation Fund Tax Rate	2.5700	3.9824
Allowance For Non-Collection of Requisitioned Taxes	0	0
Seniors Lodge Accommodation Tax Rate	0.3111	0.3111

2020	<u>Residential/</u> <u>Farmland</u>	Non-Residential
Municipal Tax Rate	8.5000	15.5503
Education - Alberta School Foundation Fund Tax Rate	2.9216	3.8625
Allowance For Non-Collection of Requisitioned Taxes	0	0
Seniors Lodge Accommodation Tax Rate	0.3127	0.3127



1berta

Government

Created on 5/3/2024 12:55:20PM

Town of Valleyview			Municipal Code: 0325
	<u>2024</u>	<u>2023</u>	<u>2022</u>
Equalized Assessment			
Residential	\$136,033,065	\$135,690,405	\$137,254,355
Farmland	65,900	67,800	67,800
Non-residential	72,295,890	69,933,591	70,051,651
Non-residential linear	5,739,270	5,410,830	5,327,650
Non-residential railway	0	0	0
Non-res. co-generating M&E	0	0	0
Machinery and equipment	521,000	495,600	84,600
Total =	\$214,655,125	\$211,598,226	\$212,786,056
Equalized municipal tax rates*	0	0	0.0145
* The formula is to divide prior year's Municipal	Property Taxes by current	year's Total Equalized Ass	essment
Assessment Statistics			
Total assessment services cost	\$0	\$0	\$0
Number of Asst. Complaints Heard by Assessment Review Board	0	0	0

Gove	rnment	Create	d on 5/3/2024 12:47:37PM	
Town o	of Vauxl	nall		Municipal Code: 0
Location	Descriptio	n <u>View L</u>	ocation Map (url to the pdf location map)	
Twp	Rge	Mer	Longitude	Latitude
13	16	W4	112°7'	50°4'
ncorpora	tion Histo	-		
Incorpora Municipal	tion Histor	<b>'</b> <b>Y</b> Document Sear	ch (url to search results page of Annexation PDF's)	
Incorpora <u>Municipal</u> <u>Status</u> :	tion Histor Boundary Tow	<b>y</b> Document Searc	ch (url to search results page of Annexation PDF's) Effective Date:	•
Incorpora <u>Municipal</u> <u>Status</u> : <u>Authority</u>	tion Histor Boundary Tow : Ord	<b>y</b> Document Sear n er in Council 192	ch (url to search results page of Annexation PDF's) Effective Date:	January 01, 1961 December 22, 1960
Incorpora <u>Municipal</u> <u>Status</u> : <u>Authority</u> <u>Gazette</u> :	tion Histor Boundary Tow : Ord Jan	<b>y</b> Document Sear n er in Council 192 14, 1961, p. 24	ch (url to search results page of Annexation PDF's) Effective Date: 28/60 <u>Authority Date</u> :	-
Incorpora <u>Municipal</u> <u>Status</u> : <u>Authority</u> <u>Gazette</u> :	tion Histor Boundary Tow : Ord Jan	<b>y</b> Document Sear n er in Council 192	ch (url to search results page of Annexation PDF's) Effective Date: 28/60 <u>Authority Date</u> :	•
Incorpora <u>Municipal</u> <u>Status</u> : <u>Authority</u> <u>Gazette</u> : <u>Commen</u>	tion Histor Boundary Tow : Ord Jan	<b>y</b> Document Sear n er in Council 192 14, 1961, p. 24 ned as the Towr	ch (url to search results page of Annexation PDF's) Effective Date: 28/60 <u>Authority Date</u> :	•
Incorpora	tion Histor Boundary Tow : Ord Jan ts: Forn Villa	<b>y</b> Document Sear n er in Council 192 14, 1961, p. 24 ned as the Towr	ch (url to search results page of Annexation PDF's) Effective Date: 28/60 <u>Authority Date</u> : of Vauxhall.	December 22, 1960
Incorpora <u>Municipal</u> <u>Status</u> : <u>Authority</u> <u>Gazette</u> : <u>Commen</u> <u>Status</u> :	tion Histor Boundary Tow : Ord Jan ts: Forn ts: Forn Villa : Min Dec	<b>y</b> Document Sear n er in Council 192 14, 1961, p. 24 ned as the Towr ge	ch (url to search results page of Annexation PDF's)         28/60       Effective Date:         28/60       Authority Date:         of Vauxhall.       Effective Date:         B       Effective Date:         9       9	December 22, 1960 December 31, 1949

The Municipal Profiles are a compilation of statistical, financial, and other information about municipalities in the Province of Alberta. The information is based on reports submitted and data made available to Alberta Municipal Affairs as of today. The Ministry is not responsible for the accuracy of the information. Users are encouraged to verify the accuracy of the information contained in the Municipal Profiles before relving on it



### **Contacts Profile**

Created on 5/3/2024 12:49:36PM

## Town of Vauxhall

#### Web Site: <u>www.town.vauxhall.ab.ca</u> Email: cao@town.vauxhall.ab.ca

### Hours of Operation:

8:00am-4:30pm Mon-Fri

#### Mayor

Kimberley Cawley Email: kcawley@town.vauxhall.ab.ca

#### Councillors

Shelley Deleeuw Russell Colin Norris Kimberly Egeland Vacant Marilyn Forchuk Henry Zacharias

#### **Chief Administrative Officer**

Cris Burns Email: cburns@town.vauxhall.ab.ca

#### **MLA & Constituency**

Honourable Joseph Schow, Cardston-Siksika

The Municipal Profiles are a compilation of statistical, financial, and other information about municipalities in the Province of Alberta. The information is based on reports submitted and data made available to Alberta Municipal Affairs as of today. The Ministry is not responsible for the accuracy of the information. Users are encouraged to verify the accuracy of the information contained in the Municipal Profiles before relying on it

Municipal Code: 0326

PO Box 509 Vauxhall, AB T0K 2K0 Phone: 403-654-2174 Fax: 403-654-4110



# Statistics Profile

Created on 5/3/2024 12:51:12PM

Town of Vauxhall Municipal Code:0326					
Membership in regional services commissions Oldman River Regional Services Commission Vauxhall and District Regional Water Services Commission					
	<u>2021</u>	<u>2020</u>	<u>2019</u>	<u>2018</u>	<u>2017</u>
Population			1,222	1,222	1,222
Total Full-Time Municipal Positions	8	8	8	8	8
Total Area of Municipality (Hectares)	259.0	259.0	259.0	259.0	259.0
Number of Hamlets (Specialized Municipalities & Municipal Districts Only)					
Length of all Open Roads Maintained (Kilometers)	14.32	14.32	14.32	14.32	14.32
Water Mains Length (Kilometers)	10.82	10.82	10.82	10.82	10.82
Wastewater Mains Length (Kilometers)	10.22	10.22	10.22	10.22	10.22
Storm Drainage Mains Length (Kilometers)	2.41	2.41	2.41	2.41	2.41
Number of Residences (Summer Villages Only)					
Number of Dwelling Units	437	438	438	446	446

lberta Government

Created on 5/3/2024 12:52:37PM

### Town of Vauxhall

Municipal Code: 0326

Accesto	<u>2021</u>	<u>2020</u>	<u>2019</u>
Assets	¢0 501 560	¢0 404 411	¢1 007 005
Cash and Temporary Investments Taxes & Grants in Place of Taxes Receivable	\$2,521,562	\$2,434,411	\$1,287,385
	22.040	426	10 706
Current	23,049	420	12,786
Arrears	11,257 0	0	0
Allowance Receivable From Other Governments	1,313,233	799,953	1,247,655
Loans Receivable	1,313,233	0	1,247,035
	73,915	62,184	145,136
Trade and Other Receivables	0	02,104	145,150
Debt Charges Recoverable Inventories Held for Resale	0	0	0
Land	201,430	201,430	201,430
Other	201,430	201,430	201,430
Long Term Investments	0	27,708	20,653
Other Current Assets	0	0	20,035
	28,398	0	0
Other Long Term Assets Total Financial Assets			
Liabilities	\$4,172,844	\$3,526,112	\$2,915,045
Temporary Loans Payable	\$167,949	\$117,035	\$112,825
Payable to Other Governments	0	0	320
Accounts Payable & Accrued Liabilities	1,202	1,774	998
Deposit Liabilities	320	570	0
Deferred Revenue	1,831,774	1,649,580	1,349,454
Long Term Debt	414,515	466,875	517,776
Other Current Liabilities	0	0	0
Other Long Term Liabilities	0	0	0
Total Liabilities	\$2,415,760	\$2,235,834	\$1,981,373
Net Financial Assets (Net Debt)	\$1,757,084	\$1,290,278	\$933,672
Non-Financial Assets			
Tangible Capital Assets	\$6,962,474	\$7,084,271	\$7,103,672
Inventory for Consumption	34,622	46,550	50,844
Prepaid Expenses	22,397	21,367	19,893
Total Non-Financial Assets	\$7,019,493	\$7,152,188	\$7,174,409
Accumulated Surplus	\$8,776,577	\$8,442,466	\$8,108,081



Created on 5/3/2024 12:52:37PM

Town of Vauxhall		Mu	nicipal Code: 0326
Accumulated Surplus	<u>2021</u>	<u>2020</u>	<u>2019</u>
Unrestricted Surplus	870,422	552,000	300,261
Restricted Surplus	1,358,194	1,273,070	1,221,924
Equity in Tangible Capital Assets	6,547,961	6,617,396	6,585,896

	<u>2021</u>	<u>2020</u>	<u>2019</u>
Debt Limit Information			
Debt limit	4,196,421	3,888,928	3,679,077
Actual debt	414,515	466,875	517,776
Debt servicing limit	699,403	648,154	613,180
Actual servicing	65,667	65,667	65,667
Education Taxes	233,938	236,483	228,787



# Property Tax Rates Profile

Created on 5/3/2024 12:53:48PM

# Town of Vauxhall

Municipal Code: 0326

### Property Tax Rates (expressed in mills)

2022	<u>Residential/</u> <u>Farmland</u>	<u>Non-Residential</u>
Municipal Tax Rate	7.9000	17.9599
Education - Alberta School Foundation Fund Tax Rate	2.6633	3.8978
Allowance For Non-Collection of Requisitioned Taxes	0	0
Seniors Lodge Accommodation Tax Rate	0.1250	0.1250

2021	<u>Residential/</u> Farmland	Non-Residential
Municipal Tax Rate	7.7130	17.2590
Education - Alberta School Foundation Fund Tax Rate	2.5522	3.6896
Allowance For Non-Collection of Requisitioned Taxes	0	0
Seniors Lodge Accommodation Tax Rate	0.1153	0.1153

2020	<u>Residential/</u> <u>Farmland</u>	Non-Residential
Municipal Tax Rate	7.7148	17.2236
Education - Alberta School Foundation Fund Tax Rate	2.5862	3.8212
Allowance For Non-Collection of Requisitioned Taxes	0	0
Seniors Lodge Accommodation Tax Rate	0.1091	0.1091

1berta Government

### Assessment Profile

Created on 5/3/2024 12:55:20PM

Town of Vauxhall		Ν	/unicipal Code: 0326
	<u>2024</u>	<u>2023</u>	<u>2022</u>
Equalized Assessment			
Residential	\$79,869,470	\$71,293,573	\$69,107,150
Farmland	66,850	60,380	60,380
Non-residential	15,784,152	15,605,135	15,342,842
Non-residential linear	1,948,240	1,831,280	1,790,430
Non-residential railway	0	0	0
Non-res. co-generating M&E	0	0	0
Machinery and equipment	453,460	458,770	457,910
Total	\$98,122,172	\$89,249,138	\$86,758,712
Equalized municipal tax rates*	0	0	0.0098
* The formula is to divide prior year's Municipal F	Property Taxes by current y	ear's Total Equalized Asse	essment
Assessment Statistics			
Total assessment services cost	\$0	\$0	\$0
Number of Asst. Complaints Heard by Assessment Review Board	0	0	0

Gover	nment		Location and History Profile Created on 5/3/2024 12:47:38PM	
Town c	of Vegre	eville		Municipal Code: 0
Location I	Descriptio	n j	View Location Map (url to the pdf location map)	
<b>Twp</b> 52	<b>Rge</b> 15	Mer W4	Longitude 112°3'	
Incorporat	tion Histor	ry	linburn No. 27	
Incorporat Municipal	tion Histor Boundary	r <b>y</b> Document	t Search (url to search results page of Annexation PDF's)	August 15, 1906
Incorporat Municipal <u>Status</u> :	tion Histor Boundary Tow	r <b>y</b> Document	<u>t Search</u> (url to search results page of Annexation PDF's) <u>Effective Date</u> :	•
Incorporat <u>Municipal</u> <u>Status</u> : <u>Authority</u> :	tion Histor Boundary Tow : Orde	r <b>y</b> Document n er in Cour	<u>t Search</u> (url to search results page of Annexation PDF's) <u>Effective Date</u> : ncil 437/06 <u>Authority Date</u>	•
Incorporat Municipal <u>Status</u> : <u>Authority</u> : <u>Gazette</u> :	tion Histor Boundary Tow : Orde Aug	r <b>y</b> Document n er in Coun 31, 1906,	<u>t Search</u> (url to search results page of Annexation PDF's) <u>Effective Date</u> : ncil 437/06 <u>Authority Date</u>	•
Incorporat Municipal Status: Authority: Gazette: Comment	tion Histor Boundary Tow : Orde Aug	r <b>y</b> Document n er in Coun 31, 1906, cted as the	t Search (url to search results page of Annexation PDF's) Effective Date: ncil 437/06 , p. 3	August 15, 1906
Incorporat	tion Histor Boundary Tow : Orde Aug <u>s</u> : Erec Villa	r <b>y</b> Document n er in Coun 31, 1906, cted as the	t Search (url to search results page of Annexation PDF's) Effective Date: ncil 437/06 , p. 3 e Town of Vegreville.	August 15, 1906 April 04, 1906
Incorporat Municipal Status: Authority: Gazette: Comment Status:	tion Histor Boundary Tow : Orde Aug <u>s</u> : Erec Villa : Orde	r <b>y</b> Document n er in Coun 31, 1906, cted as the	t Search (url to search results page of Annexation PDF's) Effective Date: Authority Date p. 3 e Town of Vegreville. Effective Date: Authority Date	August 15, 1906 April 04, 1906



### **Contacts Profile**

Created on 5/3/2024 12:49:37PM

# Town of Vegreville

#### Web Site: <u>www.vegreville.com</u> Email: vegtown@vegreville.com

### Hours of Operation:

9:00am-4:30pm Mon-Fri

#### Mayor

Timothy Paul MacPhee Email: tmacphee@vegreville.com

#### Councillors

David Keith Berry Jerrold John Lemko Len Bullock Taneen Jeanette Rudyk Justin Curtis Tina Warawa

#### **Chief Administrative Officer**

Sandra Ling Email: sling@vegreville.com

#### MLA & Constituency

Honourable Jackie Armstrong-Homeniuk, Fort Saskatchewan-Vegreville

The Municipal Profiles are a compilation of statistical, financial, and other information about municipalities in the Province of Alberta. The information is based on reports submitted and data made available to Alberta Municipal Affairs as of today. The Ministry is not responsible for the accuracy of the information. Users are encouraged to verify the accuracy of the information contained in the Municipal Profiles before relying on it

Municipal Code: 0327

PO Box 640 Vegreville, AB T9C 1R7 Phone: 780-632-2606 Fax: 780-632-3088



# Statistics Profile

Created on 5/3/2024 12:51:12PM

# Town of Vegreville

Municipal Code:0327

### Membership in regional services commissions

John S. Batiuk Regional Water Commission

	<u>2021</u>	<u>2020</u>	<u>2019</u>	<u>2018</u>	<u>2017</u>
Population			5,708	5,708	5,708
Total Full-Time Municipal Positions	86	86	86	86	86
Total Area of Municipality (Hectares)	1,423.0	1,423.0	1,423.0	1,429.6	1,429.6
Number of Hamlets (Specialized Municipalities & Municipal Districts Only)					
Length of all Open Roads Maintained (Kilometers)	107.90	107.90	107.90	107.90	107.90
Water Mains Length (Kilometers)	54.50	54.50	54.50	54.50	54.50
Wastewater Mains Length (Kilometers)	46.50	46.50	46.50	46.50	46.50
Storm Drainage Mains Length (Kilometers)	25.50	25.50	25.50	25.50	25.50
Number of Residences (Summer Villages Only)					
Number of Dwelling Units	2,595	2,595	2,595	2,595	2,592

berta 1

Created on 5/3/2024 12:52:37PM

### Town of Vegreville

2021 2020 <u>2019</u> Assets \$9,282,877 \$8,493,896 \$8,556,123 Cash and Temporary Investments Taxes & Grants in Place of Taxes Receivable Current 185,689 1,509,673 572,060 400,384 Arrears 801,169 489,904 (3.987)(23.363)(23.363)Allowance **Receivable From Other Governments** 1,074,797 381,303 100,807 Loans Receivable 0 0 0 Trade and Other Receivables 565,653 614,872 569.377 **Debt Charges Recoverable** 0 0 0 Inventories Held for Resale Land 1,384,152 530,709 600,355 Other 0 0 0 0 0 750,770 Long Term Investments 0 0 0 Other Current Assets 0 0 0 Other Long Term Assets **Total Financial Assets** \$12,889,565 \$11,616,033 \$12,308,259 Liabilities \$0 \$0 \$0 **Temporary Loans Payable** Payable to Other Governments 95.454 281,311 0 2,317,890 1,490,217 2,337,341 Accounts Payable & Accrued Liabilities **Deposit Liabilities** 0 90,000 97,500 **Deferred Revenue** 2,617,563 1,409,553 575,166 Long Term Debt 11,399,521 12,007,551 12,606,314 Other Current Liabilities 0 0 0 1,200,195 Other Long Term Liabilities 1,284,393 1,241,581 **Total Liabilities** \$17,714,821 \$16,520,213 \$16,816,516 \$(4,825,256) \$(4,211,954) \$(5,200,483) Net Financial Assets (Net Debt) **Non-Financial Assets** \$58,236,865 \$57,578,165 \$58,988,003 **Tangible Capital Assets** Inventory for Consumption 106.698 83.812 157,000 Prepaid Expenses 47,379 50,837 89,606 **Total Non-Financial Assets** \$58,580,096 \$58,711,339 \$60,233,134 **Accumulated Surplus** \$53,754,840 \$54,499,385 \$55,032,651

The Municipal Profiles are a compilation of statistical, financial, and other information about municipalities in the Province of Alberta. The information is based on reports submitted and data made available to Alberta Municipal Affairs as of today. The Ministry is not responsible for the accuracy of the information. Users are encouraged to verify the accuracy of the information contained in the Municipal Profiles before relving on it

Municipal Code: 0327



Created on 5/3/2024 12:52:37PM

Town of Vegreville		М	unicipal Code: 0327
	<u>2021</u>	<u>2020</u>	<u>2019</u>
Accumulated Surplus			
Unrestricted Surplus	732,253	1,563,268	3,945,054
Restricted Surplus	6,185,243	7,365,503	4,705,908
Equity in Tangible Capital Assets	46,837,344	45,570,614	46,381,689

	<u>2021</u>	<u>2020</u>	<u>2019</u>
Debt Limit Information			
Debt limit	26,266,257	26,037,368	27,727,440
Actual debt	11,399,521	12,007,551	12,606,314
Debt servicing limit	4,377,710	4,339,562	4,621,240
Actual servicing	980,763	980,096	887,921
Education Taxes	2,048,530	2,163,457	2,109,292



# Property Tax Rates Profile

Created on 5/3/2024 12:53:48PM

# Town of Vegreville

Municipal Code: 0327

### Property Tax Rates (expressed in mills)

2022	<u>Residential/</u> <u>Farmland</u>	<u>Non-Residential</u>
Municipal Tax Rate	9.2949	21.5061
Education - Alberta School Foundation Fund Tax Rate	2.7579	4.0843
Allowance For Non-Collection of Requisitioned Taxes	0	0
Seniors Lodge Accommodation Tax Rate	0.3089	0.3089

2021	<u>Residential/</u> Farmland	<u>Non-Residential</u>
Municipal Tax Rate	9.2257	21.5470
Education - Alberta School Foundation Fund Tax Rate	2.7249	3.9807
Allowance For Non-Collection of Requisitioned Taxes	0	0
Seniors Lodge Accommodation Tax Rate	0.2270	0.2270

2020	<u>Residential/</u> <u>Farmland</u>	Non-Residential
Municipal Tax Rate	8.9813	21.1126
Education - Alberta School Foundation Fund Tax Rate	2.7649	3.8323
Allowance For Non-Collection of Requisitioned Taxes	0	0
Seniors Lodge Accommodation Tax Rate	0.1542	0.1542

1berta Government

### Assessment Profile

Created on 5/3/2024 12:55:20PM

Town of Vegreville			Municipal Code: 0327
	<u>2024</u>	<u>2023</u>	<u>2022</u>
Equalized Assessment			
Residential	\$495,983,786	\$467,618,983	\$482,707,355
Farmland	197,060	197,060	202,230
Non-residential	164,750,416	166,720,382	164,496,967
Non-residential linear	25,198,750	24,988,760	25,570,400
Non-residential railway	0	0	0
Non-res. co-generating M&E	0	0	0
Machinery and equipment	1,580,940	2,382,720	2,280,400
Total =	\$687,710,952	\$661,907,905	\$675,257,352
Equalized municipal tax rates*	0	0	0.0134
* The formula is to divide prior year's Municipal	Property Taxes by current y	year's Total Equalized Ass	essment
Assessment Statistics			
Total assessment services cost	\$0	\$0	\$0
Number of Asst. Complaints Heard by Assessment Review Board	0	0	0

Gove	ernment	Created	on 5/3/2024 12:47:38PM	
Town	of Verm	ilion		Municipal Code: 03
Location	Descriptio	n <u>View Lo</u>	cation Map (url to the pdf location map)	
Twp	Rge	Mer	Longitude	Latitude
50	6	W4	110°51'	53°22'
ncorpora	ation Histo	-		
Incorpora Municipa	ation Histo I Boundary	r <b>y</b> Document Search	(url to search results page of Annexation PDF's)	
Incorpora <u>Municipa</u> <u>Status</u> :	ation Histo I Boundary Tow	r <b>y</b> Document Search n	(url to search results page of Annexation PDF's) <u>Effective Date</u> :	-
Incorpora <u>Municipa</u> <u>Status</u> : Authority	ation Histo I Boundarγ Τοw <u>ζ</u> : Οrd	r <b>y</b> Document Search n er in Council 495/	(url to search results page of Annexation PDF's) <u>Effective Date</u> :	-
Incorpora <u>Municipa</u> <u>Status</u> : <u>Authority</u> <u>Gazette</u> :	ation Histo I Boundary Tow <u>/</u> : Ord Sep	r <b>y</b> Document Search n er in Council 495/ 15, 1906, p. 5	<i>(url to search results page of Annexation PDF's)</i> <u>Effective Date</u> : 06 <u>Authority Date</u> :	-
Incorpora <u>Municipa</u> <u>Status</u> : <u>Authority</u> <u>Gazette</u> :	ation Histo I Boundary Tow <u>/</u> : Ord Sep	r <b>y</b> Document Search n er in Council 495/	<i>(url to search results page of Annexation PDF's)</i> <u>Effective Date</u> : 06 <u>Authority Date</u> :	-
Incorpora <u>Municipa</u> <u>Status</u> : <u>Authority</u> <u>Gazette</u> : <u>Commen</u>	ation Histo I Boundary Tow <u>/</u> : Ord Sep	ry Document Search n er in Council 495/ 15, 1906, p. 5 cted as the Town o	<i>(url to search results page of Annexation PDF's)</i> <u>Effective Date</u> : 06 <u>Authority Date</u> :	August 27, 1906
Incorpora	ation Histo I Boundary Tow <u>(</u> : Ord Sep <u>tts</u> : Ere Villa	ry Document Search n er in Council 495/ 15, 1906, p. 5 cted as the Town o	( <i>url to search results page of Annexation PDF's</i> ) <u>Effective Date</u> : 06 <u>Authority Date</u> : of Vermilion. <u>Effective Date</u> :	August 27, 1906 August 27, 1906 February 17, 1906 February 17, 1906
Incorpora <u>Municipa</u> <u>Status</u> : <u>Authority</u> <u>Gazette</u> : <u>Commen</u> <u>Status</u> :	ation Histo I Boundary Tow <u>t</u> : Ord Sep <u>tts</u> : Ere Villa <u>t</u> : Ord Feb	ry Document Search n er in Council 495/ 15, 1906, p. 5 cted as the Town o	(url to search results page of Annexation PDF's)         Effective Date:         D6         Authority Date:         D6         Effective Date:         D6         Effective Date:         D6         D6         D6         D6         D6         D6         D6         D6         D6         D6	August 27, 1906 February 17, 1906

The Municipal Profiles are a compilation of statistical, financial, and other information about municipalities in the Province of Alberta. The information is based on reports submitted and data made available to Alberta Municipal Affairs as of today. The Ministry is not responsible for the accuracy of the information. Users are encouraged to verify the accuracy of the information contained in the Municipal Profiles before relving on it



### **Contacts Profile**

Created on 5/3/2024 12:49:37PM

### Town of Vermilion

#### Web Site: <u>www.vermilion.ca</u> Email: info@vermilion.ca

### Hours of Operation:

8:30am-4:30pm Mon-Fri

#### Mayor

Gregory Throndson Email: gthrondson@vermilion.ca

#### Councillors

Paul Conlon Joshua Rayment Kevin Martin Robert Snow Robert Pulyk Kirby Whitlock

#### **Chief Administrative Officer**

Kevin Lucas Email: cao@vermilion.ca

#### MLA & Constituency

Garth Rowswell, Vermilion-Lloydminster-Wainwright

The Municipal Profiles are a compilation of statistical, financial, and other information about municipalities in the Province of Alberta. The information is based on reports submitted and data made available to Alberta Municipal Affairs as of today. The Ministry is not responsible for the accuracy of the information. Users are encouraged to verify the accuracy of the information contained in the Municipal Profiles before relying on it

Municipal Code: 0328

5021 - 49 Avenue Vermilion, AB T9X 1X1 Phone: 780-853-5358 Fax: 780-853-4910



### Statistics Profile Created on 5/3/2024 12:51:12PM

Town of Vermilion

Municipal Code:0328

### Membership in regional services commissions

Vermilion River Regional Waste Mgmt. Services Commission

	<u>2021</u>	<u>2020</u>	<u>2019</u>	<u>2018</u>	<u>2017</u>
Population			4,150	4,150	4,150
Total Full-Time Municipal Positions	32	31	31	32	32
Total Area of Municipality (Hectares)	1,329.0	1,329.0	1,329.0	1,328.0	1,328.0
Number of Hamlets (Specialized Municipalities & Municipal Districts Only)					
Length of all Open Roads Maintained (Kilometers)	67.58	67.58	67.58	67.58	67.58
Water Mains Length (Kilometers)	47.56	47.56	47.56	46.94	46.94
Wastewater Mains Length (Kilometers)	39.50	39.50	39.50	39.50	39.50
Storm Drainage Mains Length (Kilometers)	17.09	17.09	17.09	17.09	17.09
Number of Residences (Summer Villages Only)					
Number of Dwelling Units	1,988	2,038	2,038	2,038	2,035

lberta Government

Created on 5/3/2024 12:52:37PM

### Town of Vermilion

Acceta	<u>2021</u>	<u>2020</u>	<u>2019</u>
Assets	<b>#0.704.004</b>	¢4,000,050	<b>#0 400 044</b>
Cash and Temporary Investments	\$3,761,664	\$4,889,953	\$8,102,941
Taxes & Grants in Place of Taxes Receivable	000 440		400.045
Current	229,149	214,543	123,245
Arrears	60,384	60,585	23,423
	(5,000)	(5,000)	(5,000)
Receivable From Other Governments	1,078,217	1,214,006	3,069,365
Loans Receivable	1,003,836	1,055,325	1,105,446
Trade and Other Receivables	1,157,205	1,269,453	3,578,270
Debt Charges Recoverable	0	0	0
Inventories Held for Resale	4 700 445	F 400 040	
Land	4,730,145	5,182,316	5,475,046
Other	0	0	0
Long Term Investments	0	0	50,000
Other Current Assets	0	0	0
Other Long Term Assets	0	0	400
Total Financial Assets —	\$12,015,600	\$13,881,181	\$21,523,136
Temporary Loans Payable	\$0	\$0	\$0
Payable to Other Governments	117,643	176,739	298,588
Accounts Payable & Accrued Liabilities	473,331	2,089,824	2,840,561
Deposit Liabilities	16,290	11,935	10,565
Deferred Revenue	1,908,567	1,160,087	1,723,766
Long Term Debt	10,751,252	11,500,721	12,524,821
Other Current Liabilities	277,448	268,783	0
Other Long Term Liabilities	0	0	0
Total Liabilities	\$13,544,531	\$15,208,089	\$17,398,301
Net Financial Assets (Net Debt)	\$(1,528,931)	\$(1,326,908)	\$4,124,835
Non-Financial Assets			
Tangible Capital Assets	\$73,794,636	\$71,101,797	\$60,896,666
Inventory for Consumption	117,888	110,645	174,428
Prepaid Expenses	1,081,719	1,287,196	92,533
Total Non-Financial Assets	\$74,994,243	\$72,499,638	\$61,163,627
Accumulated Surplus	\$73,465,312	\$71,172,730	\$65,288,462

The Municipal Profiles are a compilation of statistical, financial, and other information about municipalities in the Province of Alberta. The information is based on reports submitted and data made available to Alberta Municipal Affairs as of today. The Ministry is not responsible for the accuracy of the information. Users are encouraged to verify the accuracy of the information contained in the Municipal Profiles before reliving on it

Municipal Code: 0328



Created on 5/3/2024 12:52:37PM

Town of Vermilion		Municipal Code: 0328			
	<u>2021</u>	<u>2020</u>	<u>2019</u>		
Accumulated Surplus					
Unrestricted Surplus	2,466,230	1,944,550	2,041,372		
Restricted Surplus	5,335,617	6,660,691	11,572,370		
Equity in Tangible Capital Assets	65,663,465	62,567,489	51,674,720		

	<u>2021</u>	<u>2020</u>	<u>2019</u>
Debt Limit Information			
Debt limit	19,819,628	17,205,075	18,191,109
Actual debt	10,897,722	11,666,706	12,524,821
Debt servicing limit	3,303,271	2,867,513	3,031,852
Actual servicing	1,359,275	1,577,734	1,519,779
Education Taxes	1,658,382	1,695,194	1,698,004



## Property Tax Rates Profile

Created on 5/3/2024 12:53:48PM

### Town of Vermilion

Municipal Code: 0328

### Property Tax Rates (expressed in mills)

2022	<u>Residential/</u> <u>Farmland</u>	<u>Non-Residential</u>
Municipal Tax Rate	8.4652	8.4652
Education - Alberta School Foundation Fund Tax Rate	2.4352	3.7692
Allowance For Non-Collection of Requisitioned Taxes	0	0
Seniors Lodge Accommodation Tax Rate	0.0809	0.0809

2021	<u>Residential/</u> <u>Farmland</u>	<u>Non-Residential</u>
Municipal Tax Rate	8.3753	12.0804
Education - Alberta School Foundation Fund Tax Rate	3.0722	3.8935
Allowance For Non-Collection of Requisitioned Taxes	0	0
Seniors Lodge Accommodation Tax Rate	0	0

2020	<u>Residential/</u> <u>Farmland</u>	Non-Residential
Municipal Tax Rate	7.7931	11.2407
Education - Alberta School Foundation Fund Tax Rate	2.7343	3.6858
Allowance For Non-Collection of Requisitioned Taxes	0	0
Seniors Lodge Accommodation Tax Rate	0	0

1berta Government

### Assessment Profile

Created on 5/3/2024 12:55:20PM

Town of Vermilion			Municipal Code: 0328
	<u>2024</u>	<u>2023</u>	<u>2022</u>
Equalized Assessment			
Residential	\$409,355,370	\$390,246,049	\$374,484,107
Farmland	65,590	65,590	65,590
Non-residential	155,322,954	151,708,728	144,271,293
Non-residential linear	19,668,350	18,743,200	19,228,670
Non-residential railway	0	0	0
Non-res. co-generating M&E	0	0	0
Machinery and equipment	1,683,900	1,620,520	1,473,880
Total _	\$586,096,164	\$562,384,087	\$539,523,540
Equalized municipal tax rates*	0	0	0.0100
* The formula is to divide prior year's Municipal	Property Taxes by current y	year's Total Equalized Ass	essment
Assessment Statistics			
Total assessment services cost	\$0	\$0	\$0
Number of Asst. Complaints Heard by Assessment Review Board	0	0	0

Gove	erta		Location and History Profi Created on 5/3/2024 12:47:38PM	le	
Town o	of Viking	]			Municipal Code: 03
Location	Descriptio	ı	View Location Map (url to the pdf loc	ation map)	
Twp	Rge	Mer		Longitude	Latitude
47	13	W4		111°46'	53°6'
Incorpora	ghbour: Be	у			
Incorpora	ation Histor	у	unty <u>nt Search</u> (url to search results page c	of Annexation PDF's)	
Incorpora	ation Histor	<b>'y</b> Docume		of Annexation PDF's) Effective Date:	November 10, 1952
Incorpora Municipal	ation Histor Boundary Tow	<b>y</b> Docume n			November 10, 1952 November 10, 1952
Incorpora <u>Municipal</u> <u>Status</u> :	ation Histor Boundary Tow <u>(</u> : Proc Nov	<b>y</b> Docume n clamation 29, 195	nt <u>Search</u> ( <i>url to search results page c</i> n Order in Council 1626/52 2, p. 1628	Effective Date:	
Incorpora <u>Municipal</u> <u>Status</u> : <u>Authority</u>	ation Histor Boundary Tow <u>(</u> : Proc Nov	<b>y</b> Docume n clamation 29, 195	nt Search (url to search results page of norder in Council 1626/52	Effective Date:	
Incorpora <u>Municipal</u> <u>Status</u> : <u>Authority</u> <u>Gazette</u> :	ation Histor Boundary Tow <u>(</u> : Proc Nov	<b>y</b> Docume n clamation 29, 195 ned as t	nt <u>Search</u> ( <i>url to search results page c</i> n Order in Council 1626/52 2, p. 1628	Effective Date:	
Incorpora <u>Municipal</u> <u>Status</u> : <u>Authority</u> <u>Gazette</u> : <u>Commen</u>	ation Histor Boundary Tow <u>(</u> : Proc Nov <u>ts</u> : Forr Villa	<b>y</b> Docume n 29, 195 ned as t	nt <u>Search</u> ( <i>url to search results page c</i> n Order in Council 1626/52 2, p. 1628	Effective Date: Authority Date:	November 10, 1952
Incorpora <u>Municipal</u> <u>Status</u> : <u>Authority</u> <u>Gazette</u> : <u>Commen</u> <u>Status</u> :	tion Histor Boundary Tow <u>r</u> : Proc Nov <u>ts</u> : Forr <u>Villa</u> <u>r</u> : Orde	<b>y</b> Docume n 29, 195 ned as t	nt <u>Search</u> (url to search results page of n Order in Council 1626/52 2, p. 1628 he Town of Viking.	Effective Date: Authority Date: Effective Date:	November 10, 1952 February 05, 1909



### **Contacts Profile**

Created on 5/3/2024 12:49:38PM

## Town of Viking

#### Web Site: <u>www.viking.ca</u> Email: info.account@viking.ca

#### Hours of Operation:

9:00am-4:00pm Mon-Fri

#### Mayor

James Michael Buttner Email: james.buttner@viking.ca

#### Councillors

Judy Acres Julianna Merta Dana Ewashko

Cindy Lou Lefsrud

#### **Chief Administrative Officer**

Doug Lefsrud Email: cao@viking.ca

#### MLA & Constituency

Jackie Lovely, Camrose

The Municipal Profiles are a compilation of statistical, financial, and other information about municipalities in the Province of Alberta. The information is based on reports submitted and data made available to Alberta Municipal Affairs as of today. The Ministry is not responsible for the accuracy of the information. Users are encouraged to verify the accuracy of the information contained in the Municipal Profiles before relying on it

Municipal Code: 0331

PO Box 369 Viking, AB T0B 4N0 **Phone:** 780-336-3466 **Fax:** 780-336-2660



# Statistics Profile

Created on 5/3/2024 12:51:13PM

## Town of Viking

Municipal Code:0331

### Membership in regional services commissions

Beaver Emergency Services Commission

Highway 14 Regional Water Services Commission

	<u>2021</u>	<u>2020</u>	<u>2019</u>	<u>2018</u>	<u>2017</u>
Population			1,083	1,083	1,083
Total Full-Time Municipal Positions	9	7	7	7	6
Total Area of Municipality (Hectares)	362.0	362.0	362.0	201.3	201.3
Number of Hamlets (Specialized Municipalities & Municipal Districts Only)					
Length of all Open Roads Maintained (Kilometers)	14.81	14.81	14.81	14.81	14.81
Water Mains Length (Kilometers)	13.72	13.72	13.72	13.72	13.72
Wastewater Mains Length (Kilometers)	17.93	17.93	17.93	17.93	17.93
Storm Drainage Mains Length (Kilometers)	4.39	4.39	4.39	4.39	4.39
Number of Residences (Summer Villages Only)					
Number of Dwelling Units	491	491	491	491	495

lberta Government

Municipal Code: 0331

Created on 5/3/2024 12:52:37PM

## Town of Viking

•	<u>2021</u>	<u>2020</u>	<u>2019</u>
Assets	<b>A</b> 4 000 004	<b>4000 170</b>	<b>*</b> ~~~~~~~~~
Cash and Temporary Investments	\$1,382,924	\$998,478	\$626,880
Taxes & Grants in Place of Taxes Receivable		00.007	175 004
Current	55,084	62,307	175,601
Arrears	118,505	177,446	234,700
Allowance	0	(47,500)	(41,630)
Receivable From Other Governments	695,856	531,822	469,486
Loans Receivable	0	0	0
Trade and Other Receivables	371,898	494,443	524,448
Debt Charges Recoverable	0	0	0
Inventories Held for Resale			
Land	226,826	226,826	233,540
Other	6,517	5,654	6,949
Long Term Investments	0	0	0
Other Current Assets	0	0	0
Other Long Term Assets	0	0	0
Total Financial Assets —	\$2,857,610	\$2,449,476	\$2,229,974
Temporary Loans Payable	\$0	\$50,508	\$0
Payable to Other Governments	0	0	0
Accounts Payable & Accrued Liabilities	236,525	298,483	191,810
Deposit Liabilities	1,654	1,654	2,005
Deferred Revenue	695,261	551,497	494,822
Long Term Debt	1,928,100	2,148,316	2,445,814
Other Current Liabilities	0	0	0
Other Long Term Liabilities	0	0	0
Total Liabilities	\$2,861,540	\$3,050,458	\$3,134,451
Net Financial Assets (Net Debt)	\$(3,930)	\$(600,982)	\$(904,477)
Non-Financial Assets			
Tangible Capital Assets	\$19,489,234	\$19,784,622	\$19,411,687
Inventory for Consumption	0	0	0
Prepaid Expenses	19,361	31,951	37,766
Total Non-Financial Assets	\$19,508,595	\$19,816,573	\$19,449,453
Accumulated Surplus	\$19,504,665	\$19,215,591	<u>\$18,544,976</u>



Created on 5/3/2024 12:52:37PM

Town of Viking		Ν	/unicipal Code: 0331
Accumulated Surplus	<u>2021</u>	<u>2020</u>	<u>2019</u>
Unrestricted Surplus	1,651,927	1,287,681	1,287,499
Restricted Surplus	291,604	291,604	291,604
Equity in Tangible Capital Assets	17,561,134	17,636,306	16,965,873

	<u>2021</u>	<u>2020</u>	<u>2019</u>
Debt Limit Information			
Debt limit	5,954,730	5,469,353	5,900,825
Actual debt	1,928,100	2,148,316	2,445,814
Debt servicing limit	992,455	911,559	983,471
Actual servicing	264,636	275,775	304,261
Education Taxes	270,096	271,718	275,521



## Property Tax Rates Profile

Created on 5/3/2024 12:53:48PM

## Town of Viking

Municipal Code: 0331

### Property Tax Rates (expressed in mills)

2022	<u>Residential/</u> <u>Farmland</u>	<u>Non-Residential</u>
Municipal Tax Rate	11.9067	23.0024
Education - Alberta School Foundation Fund Tax Rate	2.5600	3.7600
Allowance For Non-Collection of Requisitioned Taxes	0	0
Seniors Lodge Accommodation Tax Rate	0.5653	0.5653

2021	<u>Residential/</u> <u>Farmland</u>	<u>Non-Residential</u>
Municipal Tax Rate	10.9067	22.0024
Education - Alberta School Foundation Fund Tax Rate	2.5600	3.7600
Allowance For Non-Collection of Requisitioned Taxes	0	0
Seniors Lodge Accommodation Tax Rate	0.5653	0.5653

2020	<u>Residential/</u> <u>Farmland</u>	Non-Residential
Municipal Tax Rate	11.2779	22.3736
Education - Alberta School Foundation Fund Tax Rate	2.8265	2.8572
Allowance For Non-Collection of Requisitioned Taxes	0	0
Seniors Lodge Accommodation Tax Rate	0.4908	0.4908

1berta Government

### Assessment Profile

Created on 5/3/2024 12:55:21PM

Town of Viking		Ν	Iunicipal Code: 0331
	<u>2024</u>	<u>2023</u>	<u>2022</u>
Equalized Assessment			
Residential	\$70,966,663	\$71,448,069	\$70,926,454
Farmland	14,730	14,730	14,730
Non-residential	19,635,621	18,632,837	17,989,610
Non-residential linear	2,361,590	2,203,340	2,130,910
Non-residential railway	0	0	0
Non-res. co-generating M&E	0	0	0
Machinery and equipment	769,810	684,210	688,470
Total	\$93,748,414	\$92,983,186	\$91,750,174
Equalized municipal tax rates*	0	0	0.0143
* The formula is to divide prior year's Municipal	Property Taxes by current y	ear's Total Equalized Asse	essment
Assessment Statistics			
Total assessment services cost	\$0	\$0	\$0
Number of Asst. Complaints Heard by Assessment Review Board	0	0	0

Gove	ernment		Location and History Pro Created on 5/3/2024 12:47:38P		
Town	of Vulca	n			Municipal Code: 03
Location	Description	n	View Location Map (url to the pdf l	ocation map)	
Twp	Rge	Mer		Longitude	Latitude
17	24	W4		113°15'	50°24'
Incorpor	ration Histor	у	·		
Incorpor	ration Histor	у	unty <u>nt Search</u> (url to search results pag	e of Annexation PDF's)	
Incorpor <u>Municipa</u> <u>Status</u> :	ration Histor al Boundary Tow	<b>'y</b> Docume n	nt Search (url to search results pag	Effective Date:	June 15, 1921
Incorpor <u>Municipa</u> <u>Status</u> : Authorit	ration Histor al Boundary Tow ty: Prod	<b>'y</b> <u>Docume</u> n clamatior	n <u>t Search</u> ( <i>url to search results pag</i> n Order in Council 928/21		June 15, 1921 June 06, 1921
Incorpor <u>Municipa</u> <u>Status</u> : <u>Authorit</u> <u>Gazette</u> :	ration Histor al Boundary Tow ty: Prod	<b>'y</b> <u>Docume</u> n clamatior 15, 1921	nt <u>Search</u> ( <i>url to search results pag</i> n Order in Council 928/21 1, p. 323	Effective Date:	,
Incorpor <u>Municipa</u> <u>Status</u> : <u>Authorit</u> <u>Gazette</u> :	ration Histor al Boundary Tow ty: Prod	<b>'y</b> <u>Docume</u> n clamatior 15, 1921	n <u>t Search</u> ( <i>url to search results pag</i> n Order in Council 928/21	Effective Date:	,
Incorpor <u>Municipa</u> <u>Status</u> :	ration Histor al Boundary Tow ty: Prod	<b>'y</b> Docume n clamatior 15, 1921 cted as th	nt <u>Search</u> ( <i>url to search results pag</i> n Order in Council 928/21 1, p. 323	Effective Date:	,
Incorpor <u>Municipa</u> <u>Status</u> : <u>Authorit</u> <u>Gazette</u> : <u>Commer</u>	ration Histor al Boundary Tow ty: Prod ty: Jun nts: Ered Villa	<b>'y</b> Docume n clamatior 15, 1921 cted as th ge	nt <u>Search</u> ( <i>url to search results pag</i> n Order in Council 928/21 1, p. 323	Effective Date: Authority Date:	June 06, 1921
Incorpor <u>Municipa</u> <u>Status</u> : <u>Authorit</u> <u>Gazette</u> : <u>Commen</u> <u>Status</u> :	ration Histor al Boundary Tow ty: Proc : Jun ty: Erec Villa ty: Ord	<b>Docume</b> n clamatior 15, 1921 cted as th ge er in Cou 31, 1912	nt <u>Search</u> (url to search results page n Order in Council 928/21 1, p. 323 he Town of Vulcan.	Effective Date: Authority Date: Effective Date:	June 06, 1921 December 23, 1912

The Municipal Profiles are a compilation of statistical, financial, and other information about municipalities in the Province of Alberta. The information is based on reports submitted and data made available to Alberta Municipal Affairs as of today. The Ministry is not responsible for the accuracy of the information. Users are encouraged to verify the accuracy of the information contained in the Municipal Profiles before relving on it



### **Contacts Profile**

Created on 5/3/2024 12:49:38PM

### Town of Vulcan

#### Web Site: <u>www.townofvulcan.ca</u> Email: admin@townofvulcan.ca

#### Hours of Operation:

8:30am-4:30pm Mon-Fri

#### Mayor

Thomas Grant Email: tgrant@townofvulcan.ca

#### Councillors

Richard DeBolt Barbara Moore Coffey

Coleman Dunham Judith Ann Sanderson Lyle Magnuson William Smith

#### **Chief Administrative Officer**

Kim Fath Email: kfath@townofvulcan.ca

#### MLA & Constituency

Honourable Joseph Schow, Cardston-Siksika

The Municipal Profiles are a compilation of statistical, financial, and other information about municipalities in the Province of Alberta. The information is based on reports submitted and data made available to Alberta Municipal Affairs as of today. The Ministry is not responsible for the accuracy of the information. Users are encouraged to verify the accuracy of the information contained in the Municipal Profiles before relying on it

Municipal Code: 0333

PO Box 360 Vulcan, AB T0L 2B0 Phone: 403-485-2417 Fax: 403-485-2914



### Statistics Profile Created on 5/3/2024 12:51:13PM

### Town of Vulcan

Municipal Code:0333

#### Membership in regional services commissions

Foothills Regional Emergency Services Commission

Oldman River Regional Services Commission

#### Twin Valley Regional Water Services Commission

Vulcan District Waste Commission

	<u>2021</u>	<u>2020</u>	<u>2019</u>	<u>2018</u>	<u>2017</u>
Population			1,917	1,917	1,917
Total Full-Time Municipal Positions	18	18	18	16	16
Total Area of Municipality (Hectares)	610.0	610.0	610.0	613.3	613.3
Number of Hamlets (Specialized Municipalities & Municipal Districts Only)					
Length of all Open Roads Maintained (Kilometers)	34.26	34.26	34.26	34.26	34.26
Water Mains Length (Kilometers)	24.69	24.69	24.69	24.69	24.69
Wastewater Mains Length (Kilometers)	26.83	26.83	26.83	26.83	26.83
Storm Drainage Mains Length (Kilometers)	8.00	8.00	8.00	8.00	8.00
Number of Residences (Summer Villages Only)					
Number of Dwelling Units	864	860	860	860	860

berta Government

Municipal Code: 0333

Created on 5/3/2024 12:52:38PM

## Town of Vulcan

	<u>2021</u>	<u>2020</u>	<u>2019</u>
Assets			
Cash and Temporary Investments	\$2,119,243	\$0	\$2,964,339
Taxes & Grants in Place of Taxes Receivable			
Current	139,858	168,800	151,977
Arrears	50,551	43,783	82,324
Allowance	0	0	0
Receivable From Other Governments	1,028,112	554,341	453,051
Loans Receivable	0	0	0
Trade and Other Receivables	299,336	286,985	232,785
Debt Charges Recoverable	0	0	0
Inventories Held for Resale			
Land	1,062,514	1,062,514	1,062,514
Other	0	0	0
Long Term Investments	0	0	0
Other Current Assets	0	0	0
Other Long Term Assets	0	0	0
Total Financial Assets	\$4,699,614	\$2,116,423	\$4,946,990
	\$0	\$271,619	\$0
Temporary Loans Payable Payable to Other Governments	ψ0 0	φ <i>21</i> 1,019 0	ψ0 0
•	262,689	198,072	243,402
Accounts Payable & Accrued Liabilities			
Deposit Liabilities	85,777	26,136	22,525
Deferred Revenue	1,167,987	448,933	2,028,747
Long Term Debt Other Current Liabilities	4,113,182	2,593,590	2,756,810
	0	0	0
Other Long Term Liabilities	0	0	0
Total Liabilities	\$5,629,635	\$3,538,350	\$5,051,484
Net Financial Assets (Net Debt)	\$(930,021)	\$(1,421,927)	\$(104,494)
Non-Financial Assets			
Tangible Capital Assets	\$24,566,729	\$24,920,205	\$20,292,680
Inventory for Consumption	94,751	61,324	76,091
Prepaid Expenses	81,637	79,415	63,512
Total Non-Financial Assets	\$24,743,117	\$25,060,944	\$20,432,283
Accumulated Surplus	\$23,813,096	\$23,639,017	\$20,327,789



Created on 5/3/2024 12:52:38PM

Town of Vulcan		М	unicipal Code: 0333
	<u>2021</u>	<u>2020</u>	<u>2019</u>
Accumulated Surplus			
Unrestricted Surplus	1,209,013	(613,195)	320,129
Restricted Surplus	1,352,350	1,097,271	1,614,174
Equity in Tangible Capital Assets	21,251,733	23,154,941	18,393,486

	<u>2021</u>	<u>2020</u>	<u>2019</u>
Debt Limit Information			
Debt limit	8,886,365	9,584,735	8,585,855
Actual debt	4,390,464	3,221,466	3,188,883
Debt servicing limit	1,481,061	1,597,456	1,430,976
Actual servicing	372,136	622,893	347,071
Education Taxes	590,086	584,759	584,403



## Property Tax Rates Profile

Created on 5/3/2024 12:53:49PM

### Town of Vulcan

Municipal Code: 0333

### Property Tax Rates (expressed in mills)

2022	<u>Residential/</u> <u>Farmland</u>	<u>Non-Residential</u>
Municipal Tax Rate	10.6200	15.7400
Education - Alberta School Foundation Fund Tax Rate	2.5200	3.8000
Allowance For Non-Collection of Requisitioned Taxes	0	0
Seniors Lodge Accommodation Tax Rate	0.3399	0.3399

2021	<u>Residential/</u> <u>Farmland</u>	Non-Residential
Municipal Tax Rate	10.6200	15.7400
Education - Alberta School Foundation Fund Tax Rate	2.5700	3.8300
Allowance For Non-Collection of Requisitioned Taxes	0	0
Seniors Lodge Accommodation Tax Rate	0.3358	0.3358

2020	<u>Residential/</u> <u>Farmland</u>	Non-Residential
Municipal Tax Rate	10.6200	15.7400
Education - Alberta School Foundation Fund Tax Rate	2.6100	3.7000
Allowance For Non-Collection of Requisitioned Taxes	0	0
Seniors Lodge Accommodation Tax Rate	0.2850	0.2850

1berta Government

### Assessment Profile

Created on 5/3/2024 12:55:21PM

Town of Vulcan			Municipal Code: 0333
	<u>2024</u>	<u>2023</u>	<u>2022</u>
Equalized Assessment			
Residential	\$197,819,718	\$183,876,979	\$176,808,955
Farmland	110,490	110,490	110,490
Non-residential	37,950,596	35,183,161	36,130,309
Non-residential linear	3,519,760	3,029,040	2,953,830
Non-residential railway	0	0	0
Non-res. co-generating M&E	0	0	0
Machinery and equipment	895,750	843,090	827,860
Total =	\$240,296,314	\$223,042,760	\$216,831,444
Equalized municipal tax rates*	0	0	0.0113
* The formula is to divide prior year's Municipal	Property Taxes by current	year's Total Equalized Ass	sessment
Assessment Statistics			
Total assessment services cost	\$0	\$0	\$0
Number of Asst. Complaints Heard by Assessment Review Board	0	0	0

Govern	nment		Location and History Profile Created on 5/3/2024 12:47:39PM		
Town o	f Wainv	wright			Municipal Code: 03
Location D	escriptior	ו	View Location Map (url to the pdf locatio	n map)	
Twp	Rge	Mer		Longitude	Latitude
44	6	W4	District of Wainwright No. 61	110°52'	52°49'
Municipal F	) oundors (				
			n <u>t Search</u> (url to search results page of A		luby 14 1910
<u>Status</u> :	Towr	n		Effective Date:	July 14, 1910 July 20, 1910
	Towr Proc	n	Order in Council 401/10		July 14, 1910 July 20, 1910
<u>Status</u> : <u>Authority</u> :	Towr Proc Aug	n clamation 15, 1910	Order in Council 401/10	Effective Date:	•
<u>Status</u> : <u>Authority</u> : <u>Gazette</u> :	Towr Proc Aug	n clamation 15, 1910 cted as th	Order in Council 401/10 ), p. 397	Effective Date:	July 20, 1910
<u>Status</u> : <u>Authority</u> : <u>Gazette</u> : <u>Comments</u>	Town Proc Aug : Erec Villa	n clamation 15, 1910 cted as th	Order in Council 401/10 ), p. 397 le Town of Wainwright.	Effective Date: Authority Date:	-
<u>Status</u> : <u>Authority</u> : <u>Gazette</u> : <u>Comments</u> <u>Status</u> :	Town Proc Aug Erec Villag Not Annu	n 15, 1910 ted as th ge Available	Order in Council 401/10 ), p. 397 le Town of Wainwright.	Effective Date: Authority Date: <u>Effective Date</u> : Authority Date:	July 20, 1910 March 25, 1909 July 14, 1908

The Municipal Profiles are a compilation of statistical, financial, and other information about municipalities in the Province of Alberta. The information is based on reports submitted and data made available to Alberta Municipal Affairs as of today. The Ministry is not responsible for the accuracy of the information. Users are encouraged to verify the accuracy of the information contained in the Municipal Profiles before relving on it



### **Contacts Profile**

Created on 5/3/2024 12:49:38PM

## Town of Wainwright

Municipal Code: 0335

Fax: 780-842-2898

Wainwright, AB T9W 1R1 Phone: 780-842-3381

1018 - 2 Avenue

Web Site: <u>www.wainwright.ca</u> Email: receptionist@wainwright.ca

#### Hours of Operation:

8:30am-4:30pm Mon-Fri

#### Mayor

Bruce Pugh Email: bpugh@wainwright.ca

#### Councillors

Will Challenger Ariel Haubrich Bob Foley Patrick Moroz Rick Fountain Vince Saretsky

#### **Chief Administrative Officer**

Karrie Gau Email: kgau@wainwright.ca

#### MLA & Constituency

Garth Rowswell, Vermilion-Lloydminster-Wainwright



### Statistics Profile Created on 5/3/2024 12:51:13PM

## Town of Wainwright

Municipal Code:0335

#### Membership in regional services commissions

(None)

	<u>2021</u>	<u>2020</u>	<u>2019</u>	<u>2018</u>	<u>2017</u>
Population			6,270	6,270	6,270
Total Full-Time Municipal Positions	45	44	46	45	45
Total Area of Municipality (Hectares)	1,238.0	1,238.0	1,238.0	924.0	924.0
Number of Hamlets (Specialized Municipalities & Municipal Districts Only)					
Length of all Open Roads Maintained (Kilometers)	96.70	96.70	96.70	96.70	96.70
Water Mains Length (Kilometers)	60.10	60.10	60.00	60.00	60.00
Wastewater Mains Length (Kilometers)	48.50	46.25	46.00	46.00	46.00
Storm Drainage Mains Length (Kilometers)	15.70	15.70	15.70	15.70	15.70
Number of Residences (Summer Villages Only)					
Number of Dwelling Units	3,045	3,025	3,025	2,926	2,885



Created on 5/3/2024 12:52:38PM

## Town of Wainwright

Municipal Code: 0335

Assets	<u>2021</u>	<u>2020</u>	<u>2019</u>
	\$8,088,225	\$5,009,116	\$4,064,166
Cash and Temporary Investments Taxes & Grants in Place of Taxes Receivable	ψ0,000,220	ψ0,009,110	φ <del>+</del> ,00 <del>+</del> ,100
Current	141,418	133,946	156,797
Arrears	32,685	26,288	77,688
Allowance	02,000	20,200	0
Receivable From Other Governments	2,339,135	1,015,509	351,217
Loans Receivable	67,500	67,500	67,500
Trade and Other Receivables	1,648,716	1,146,082	1,173,952
Debt Charges Recoverable	0	0	0
Inventories Held for Resale			
Land	6,990,678	6,599,630	6,337,184
Other	0	0	0
Long Term Investments	746	746	746
Other Current Assets	4,500,000	6,500,000	4,500,000
Other Long Term Assets	9,000,000	9,000,000	9,000,000
Total Financial Assets	\$32,809,103	\$29,498,817	\$25,729,250
Liabilities			<u> </u>
Temporary Loans Payable	\$0	\$0	\$0
Payable to Other Governments	728,591	546,950	403,455
Accounts Payable & Accrued Liabilities	1,495,560	1,068,819	981,941
Deposit Liabilities	18,843	21,843	24,343
Deferred Revenue	1,950,593	2,358,212	1,574,522
Long Term Debt	3,250,000	3,750,000	4,250,000
Other Current Liabilities	442,323	116,499	130,330
Other Long Term Liabilities	0	0	0
Total Liabilities	\$7,885,910	\$7,862,323	\$7,364,591
Net Financial Assets (Net Debt)	\$24,923,193	\$21,636,494	\$18,364,659
Non-Financial Assets			
Tangible Capital Assets	\$82,224,235	\$80,179,429	\$80,297,566
Inventory for Consumption	0	0	0
Prepaid Expenses	89,836	130,750	85,170
Total Non-Financial Assets	\$82,314,071	\$80,310,179	\$80,382,736
Accumulated Surplus	\$107,237,264	\$101,946,673	\$98,747,395



Created on 5/3/2024 12:52:38PM

Town of Wainwright		M	unicipal Code: 0335
	<u>2021</u>	<u>2020</u>	<u>2019</u>
Accumulated Surplus			
Unrestricted Surplus	4,400,161	3,807,026	2,427,010
Restricted Surplus	23,862,868	21,710,218	20,272,819
Equity in Tangible Capital Assets	78,974,235	76,429,429	76,047,566

	<u>2021</u>	<u>2020</u>	<u>2019</u>
Debt Limit Information			
Debt limit	31,680,735	29,303,295	28,272,251
Actual debt	3,250,000	3,750,000	4,250,000
Debt servicing limit	5,280,123	4,883,883	4,712,042
Actual servicing	614,050	632,300	650,563
Education Taxes	2,447,929	2,438,454	2,387,193



## Property Tax Rates Profile

Created on 5/3/2024 12:53:49PM

## Town of Wainwright

Municipal Code: 0335

### Property Tax Rates (expressed in mills)

2022	<u>Residential/</u> <u>Farmland</u>	<u>Non-Residential</u>
Municipal Tax Rate	6.8499	10.0261
Education - Alberta School Foundation Fund Tax Rate	2.6344	3.9385
Allowance For Non-Collection of Requisitioned Taxes	0	0
Seniors Lodge Accommodation Tax Rate	0.1497	0.1497

2021	<u>Residential/</u> Farmland	Non-Residential
Municipal Tax Rate	6.7795	9.9043
Education - Alberta School Foundation Fund Tax Rate	2.6674	3.8412
Allowance For Non-Collection of Requisitioned Taxes	0	0
Seniors Lodge Accommodation Tax Rate	0.1546	0.1546

2020	<u>Residential/</u> <u>Farmland</u>	<u>Non-Residential</u>
Municipal Tax Rate	6.6662	9.5186
Education - Alberta School Foundation Fund Tax Rate	2.5977	3.8206
Allowance For Non-Collection of Requisitioned Taxes	0	0
Seniors Lodge Accommodation Tax Rate	0.1490	0.1490

### **Assessment Profile**

Alberta

Government

Created on 5/3/2024 12:55:21PM

Town of Wainwright			Municipal Code: 0335
	<u>2024</u>	<u>2023</u>	<u>2022</u>
Equalized Assessment			
Residential	\$643,219,423	\$620,589,651	\$605,420,867
Farmland	173,450	177,790	177,790
Non-residential	239,448,988	229,450,614	220,190,906
Non-residential linear	13,767,870	13,846,850	13,351,800
Non-residential railway	0	0	0
Non-res. co-generating M&E	0	0	0
Machinery and equipment	8,984,780	8,241,550	8,089,490
Total _	\$905,594,511	\$872,306,455	\$847,230,853
Equalized municipal tax rates*	0	0	0.0075
* The formula is to divide prior year's Municipal	Property Taxes by current y	vear's Total Equalized Ass	sessment
Assessment Statistics			
Total assessment services cost	\$0	\$0	\$0
Number of Asst. Complaints Heard by Assessment Review Board	0	0	0

Govern	nment		cation and History Profile ated on 5/3/2024 12:47:39PM		
Town o	f Wem	bley			Municipal Code: 03
Location D	escriptio	n <u>Vie</u>	w Location Map (url to the pdf location map	ט)	
Twp	Rge	Mer		Longitude	Latitude
71	8	W6		119°8'	55°9'
ncorporat	ion Histo	ry	de Prairie No. 1		
Incorporat	ion Histo Boundary	ry Document Se	earch (url to search results page of Annexa		August 01, 1080
Incorporat <u>Municipal I</u> <u>Status</u> :	ion Histo Boundary Tow	r <b>y</b> Document Se	earch (url to search results page of Annexa <u>Ef</u> l	fective Date:	August 01, 1980
Incorporat <u>Municipal I</u> <u>Status</u> : <u>Authority</u> :	<b>ion Histo</b> Boundary Tow Ord	r <b>y</b> Document Se n er in Council	earch (url to search results page of Annexa <u>Eff</u> 666/80 <u>Au</u>		August 01, 1980 July 16, 1980
Incorporat <u>Municipal I</u> <u>Status</u> : <u>Authority</u> : <u>Gazette</u> :	ion Histor Boundary Tow Ord Aug	r <b>y</b> Document So n er in Council 15, 1980, p.	earch (url to search results page of Annexa <u>Eff</u> 666/80 <u>Au</u>	fective Date:	-
Incorporat <u>Municipal I</u> <u>Status</u> :	ion Histor Boundary Tow Ord Aug	r <b>y</b> Document Se n er in Council 15, 1980, p. med as the Te	earch (url to search results page of Annexa <u>Eff</u> 666/80 <u>Au</u> 2795 own of Wembley.	fective Date:	-
Incorporat <u>Municipal I</u> <u>Status</u> : <u>Authority</u> : <u>Gazette</u> : <u>Comments</u>	ion Histor Boundary Tow Ord Aug <u>s</u> : Forn Villa	r <b>y</b> Document Se n er in Council 15, 1980, p. med as the Te	earch (url to search results page of Annexa <u>Eff</u> 666/80 <u>Au</u> 2795 wwn of Wembley. <u>Eff</u>	fective Date: Ithority Date:	July 16, 1980
Incorporat Municipal I Status: Authority: Gazette: Comment: Status:	ion Histor Boundary Tow Ord Aug s: Forn Silla Min Feb	ry Document Se n er in Council 15, 1980, p. med as the To nge isterial Order 15, 1928, p.	earch (url to search results page of Annexa 666/80 <u>Au</u> 2795 own of Wembley. <u>Eff</u> <u>Au</u>	fective Date: uthority Date: fective Date:	July 16, 1980 January 03, 1928

The Municipal Profiles are a compilation of statistical, financial, and other information about municipalities in the Province of Alberta. The information is based on reports submitted and data made available to Alberta Municipal Affairs as of today. The Ministry is not responsible for the accuracy of the information. Users are encouraged to verify the accuracy of the information contained in the Municipal Profiles before relving on it



### **Contacts Profile**

Created on 5/3/2024 12:49:39PM

## Town of Wembley

#### Web Site: <u>www.wembley.ca</u> Email: admin@wembley.ca

## Hours of Operation:

8:30am-4:30pm Mon-Fri

#### Mayor

Kelly Peterson Email: mayorpeterson@wembley.ca

#### Councillors

Shaun Baker Tanya Skinner Robert Berlasty Anna Underwood Tyrel Johnson Rebecca Ward

#### **Chief Administrative Officer**

Noreen Zhang Email: admin@wembley.ca

#### MLA & Constituency

Ron Wiebe, Grande Prairie-Wapiti

The Municipal Profiles are a compilation of statistical, financial, and other information about municipalities in the Province of Alberta. The information is based on reports submitted and data made available to Alberta Municipal Affairs as of today. The Ministry is not responsible for the accuracy of the information. Users are encouraged to verify the accuracy of the information contained in the Municipal Profiles before relying on it

Municipal Code: 0343

PO Box 89 Wembley, AB T0H 3S0 **Phone:** 780-766-2269 **Fax:** 780-766-2868



### Statistics Profile Created on 5/3/2024 12:51:13PM

## Town of Wembley

Municipal Code:0343

#### Membership in regional services commissions

(None)

	<u>2021</u>	<u>2020</u>	<u>2019</u>	<u>2018</u>	<u>2017</u>
Population			1,516	1,516	1,516
Total Full-Time Municipal Positions	11	11	10	10	10
Total Area of Municipality (Hectares)	482.0	482.0	482.0	481.9	481.9
Number of Hamlets (Specialized Municipalities & Municipal Districts Only)					
Length of all Open Roads Maintained (Kilometers)	11.92	11.92	11.92	11.92	11.92
Water Mains Length (Kilometers)	8.55	8.55	8.55	8.55	8.55
Wastewater Mains Length (Kilometers)	9.67	9.67	9.67	9.67	9.67
Storm Drainage Mains Length (Kilometers)					
Number of Residences (Summer Villages Only)					
Number of Dwelling Units	599	609	609	609	609

lberta Government

Created on 5/3/2024 12:52:38PM

## Town of Wembley

Municipal Code: 0343

Assets	<u>2021</u>	<u>2020</u>	<u>2019</u>
Cash and Temporary Investments	\$3,836,560	\$3,317,232	\$6,405,317
Taxes & Grants in Place of Taxes Receivable	ψ0,000,000	ψ0,017,202	ψ0,+00,017
Current	208,734	198,527	150,975
Arrears	107,541	48,079	51,409
Allowance	0	0	0 1,100
Receivable From Other Governments	146,767	107,787	77,093
Loans Receivable	0	0	0
Trade and Other Receivables	1,670,183	189,939	259,541
Debt Charges Recoverable	0	0	0
Inventories Held for Resale			
Land	20,000	47,973	47,623
Other	0	0	0
Long Term Investments	694,516	633,980	447,198
Other Current Assets	0	0	0
Other Long Term Assets	0	0	0
Total Financial Assets	\$6,684,301	\$4,543,517	\$7,439,156
Liabilities			
Temporary Loans Payable	\$0	\$0	\$0
Payable to Other Governments	0	0	0
Accounts Payable & Accrued Liabilities	2,587,589	176,164	2,735,344
Deposit Liabilities	0	0	127,070
Deferred Revenue	1,162,956	1,847,562	2,109,327
Long Term Debt	772,191	892,601	1,011,999
Other Current Liabilities	31,549	111,287	123,577
Other Long Term Liabilities	0	54,403	41,920
Total Liabilities	\$4,575,405	\$3,082,017	\$6,149,237
Net Financial Assets (Net Debt)	\$2,108,896	\$1,461,500	\$1,289,919
Non-Financial Assets			
Tangible Capital Assets	\$34,697,678	\$35,083,008	\$35,372,499
Inventory for Consumption	0	0	0
Prepaid Expenses	561	52,961	47,862
Total Non-Financial Assets	\$34,698,239	\$35,135,969	\$35,420,361
Accumulated Surplus	\$36,807,135	\$36,597,469	\$36,710,280



Created on 5/3/2024 12:52:38PM

Town of Wembley		Μι	unicipal Code: 0343
	<u>2021</u>	<u>2020</u>	<u>2019</u>
Accumulated Surplus			
Unrestricted Surplus	0	0	0
Restricted Surplus	2,881,648	2,407,062	1,639,780
Equity in Tangible Capital Assets	33,925,487	34,190,407	35,070,500

	<u>2021</u>	<u>2020</u>	<u>2019</u>
Debt Limit Information			
Debt limit	4,367,021	4,503,494	3,978,158
Actual debt	772,191	892,601	1,011,999
Debt servicing limit	727,837	750,582	663,026
Actual servicing	121,448	120,410	119,398
Education Taxes	529,471	520,815	512,861



## Property Tax Rates Profile

Created on 5/3/2024 12:53:49PM

## Town of Wembley


Municipal Code: 0343

### Property Tax Rates (expressed in mills)

2022	<u>Residential/</u> <u>Farmland</u>	<u>Non-Residential</u>
Municipal Tax Rate	9.7007	16.1996
Education - Alberta School Foundation Fund Tax Rate	2.7643	3.8375
Allowance For Non-Collection of Requisitioned Taxes	0	0
Seniors Lodge Accommodation Tax Rate	0.0500	0.0500

2021	<u>Residential/</u> <u>Farmland</u>	<u>Non-Residential</u>
Municipal Tax Rate	9.4507	15.6996
Education - Alberta School Foundation Fund Tax Rate	2.6934	4.1905
Allowance For Non-Collection of Requisitioned Taxes	0	0
Seniors Lodge Accommodation Tax Rate	0.0474	0.0474

2020	<u>Residential/</u> <u>Farmland</u>	Non-Residential
Municipal Tax Rate	9.2057	14.7296
Education - Alberta School Foundation Fund Tax Rate	2.6248	3.7524
Allowance For Non-Collection of Requisitioned Taxes	0	0
Seniors Lodge Accommodation Tax Rate	0.0476	0.0476



Government

Created on 5/3/2024 12:55:22PM

Town of Wembley			Municipal Code: 0343
	<u>2024</u>	<u>2023</u>	<u>2022</u>
Equalized Assessment			
Residential	\$143,114,418	\$139,858,501	\$144,676,127
Farmland	102,240	102,240	102,030
Non-residential	33,604,556	33,818,024	35,149,070
Non-residential linear	3,789,940	3,524,020	3,325,990
Non-residential railway	0	0	0
Non-res. co-generating M&E	0	0	0
Machinery and equipment	2,758,390	3,007,380	2,936,640
Total	\$183,369,544	\$180,310,165	\$186,189,857
Equalized municipal tax rates*	0	0	0.0104
* The formula is to divide prior year's Municipa	al Property Taxes by current y	year's Total Equalized Ass	sessment
Assessment Statistics			
Total assessment services cost	\$0	\$0	\$0
Number of Asst. Complaints Heard by Assessment Review Board	0	0	0

Gove	ences ernment	Cre	eated on 5/3/2024 12:47:39PM	
Town	of West	lock		Municipal Code: 03
_ocation	Descriptio	n <u>Vi</u>	ew Location Map (url to the pdf location map)	
Twp	Rge	Mer	Longitude	Latitude
60	26	W4	113°52'	54°9'
ncorpora	ation Histo	-		
ncorpora	ation Histo	ry	Search (url to search results page of Annexation PDF's)	
Incorpora Municipa	ation Histo	<b>ry</b> Document S		January 07, 1947
Incorpora <u>Municipa</u> <u>Status</u> : Authority	ation Histor I Boundary Tow <u>r</u> : Prod	<b>ry</b> <u>Document S</u> m clamation O	Search (url to search results page of Annexation PDF's)         Effective Date:         order in Council 2/47	January 07, 1947 January 07, 1947
Incorpora <u>Municipa</u> <u>Status</u> : <u>Authority</u> <u>Gazette</u> :	ation Histor I Boundary Tow <u>u</u> : Prod Jan	<b>ry</b> <u>Document S</u> rn clamation Or 15, 1947, p.	Search (url to search results page of Annexation PDF's)         Effective Date:         order in Council 2/47         Authority Date:         1	•
Incorpora <u>Municipa</u> <u>Status</u> : <u>Authority</u> <u>Gazette</u> :	ation Histor I Boundary Tow <u>u</u> : Prod Jan	<b>ry</b> <u>Document S</u> rn clamation Or 15, 1947, p.	Search (url to search results page of Annexation PDF's)         Effective Date:         order in Council 2/47	•
Incorpora <u>Municipa</u> <u>Status</u> : <u>Authority</u> <u>Gazette</u> : <u>Commen</u>	ation Histor I Boundary Tow <u>u</u> : Prod Jan	<b>ry</b> Document S n clamation Or 15, 1947, p. med as the ⊺	Search (url to search results page of Annexation PDF's)         Effective Date:         order in Council 2/47         Authority Date:         1	January 07, 1947
Incorpora	ation Histor I Boundary Tow <u>y</u> : Prov Jan <u>tts</u> : Forr Villa	<b>ry</b> Document S n clamation Or 15, 1947, p. med as the ⊺	Search (url to search results page of Annexation PDF's)         Effective Date:         order in Council 2/47         Authority Date:         0. 1         Town of Westlock.         Effective Date:         Effective Date:         Description         Effective Date:	•
Incorpora <u>Municipa</u> <u>Status</u> : <u>Authority</u> <u>Gazette</u> : <u>Commen</u> <u>Status</u> :	ation Histor I Boundary Tow <u>(</u> : Prod Jan Jan <u>tts</u> : Ford Villa <u>(</u> : Min	ry Document S n clamation Or 15, 1947, p med as the T age	Search (url to search results page of Annexation PDF's)         Effective Date:         order in Council 2/47         Authority Date:         o. 1         Town of Westlock.         Effective Date:         er         Effective Date:         Authority Date:	January 07, 1947 March 13, 1916

The Municipal Profiles are a compilation of statistical, financial, and other information about municipalities in the Province of Alberta. The information is based on reports submitted and data made available to Alberta Municipal Affairs as of today. The Ministry is not responsible for the accuracy of the information. Users are encouraged to verify the accuracy of the information contained in the Municipal Profiles before relving on it



# **Contacts Profile**

Created on 5/3/2024 12:49:39PM

# Town of Westlock

Web Site: <u>www.westlock.ca</u> Email: info@westlock.ca Hours of Operation:

#### Mayor

Jon Kramer Email: jkramer@westlock.ca

#### Councillors

Murtaza Jamaly Curtis Snell Abby Keyes David Truckey Laura Morie Randy Wold

#### **Chief Administrative Officer**

Simone Wiley Email: swiley@westlock.ca

#### **MLA & Constituency**

Glenn van Dijken, Athabasca-Barrhead-Westlock

The Municipal Profiles are a compilation of statistical, financial, and other information about municipalities in the Province of Alberta. The information is based on reports submitted and data made available to Alberta Municipal Affairs as of today. The Ministry is not responsible for the accuracy of the information. Users are encouraged to verify the accuracy of the information contained in the Municipal Profiles before relying on it

Municipal Code: 0345

10003 - 106 Street Westlock, AB T7P 2K3 Phone: 780-349-4444 Fax: 780-349-4436



### **Statistics Profile** Created on 5/3/2024 12:51:14PM

# Town of Westlock

Municipal Code:0345

### Membership in regional services commissions

Westlock Regional Waste Management Commission Westlock Regional Water Services Commission

	<u>2021</u>	<u>2020</u>	<u>2019</u>	<u>2018</u>	<u>2017</u>
Population			5,101	5,101	5,101
Total Full-Time Municipal Positions	61	61	56	54	54
Total Area of Municipality (Hectares)	1,393.0	1,393.0	1,393.0	1,371.5	1,371.5
Number of Hamlets (Specialized Municipalities & Municipal Districts Only)					
Length of all Open Roads Maintained (Kilometers)	71.00	71.00	71.00	71.00	71.00
Water Mains Length (Kilometers)	56.24	54.77	54.77	54.77	54.77
Wastewater Mains Length (Kilometers)	56.57	56.53	56.53	56.53	56.53
Storm Drainage Mains Length (Kilometers)	24.20	24.20	24.20	24.20	24.20
Number of Residences (Summer Villages Only)					
Number of Dwelling Units	2,290	2,290	2,290	2,290	2,290

hosta

Created on 5/3/2024 12:52:38PM

### Town of Westlock

<u>2021</u> 2020 <u>2019</u> Assets \$7,916,068 \$12,047,813 \$11,419,965 Cash and Temporary Investments Taxes & Grants in Place of Taxes Receivable Current 458,487 282,400 300,742 Arrears 38,348 74,808 68,464 (247,769)(18,830)0 Allowance 900,710 **Receivable From Other Governments** 3,447,697 1,899,412 0 Loans Receivable 0 0 Trade and Other Receivables 2,963,928 540,896 673,568 **Debt Charges Recoverable** 0 0 0 Inventories Held for Resale Land 546,148 546,148 546,148 Other 0 0 0 0 0 0 Long Term Investments 0 0 0 Other Current Assets 0 0 0 Other Long Term Assets **Total Financial Assets** \$15,122,907 \$13,909,597 \$15,372,647 Liabilities \$0 \$0 **Temporary Loans Payable** \$0 Payable to Other Governments 374,897 292.141 284.791 2,820,348 1,609,198 1,569,585 Accounts Payable & Accrued Liabilities **Deposit Liabilities** 108,673 104,406 105,980 **Deferred Revenue** 3,672,370 5,817,009 4,510,236 Long Term Debt 9,065,565 8,635,642 7,909,427 Other Current Liabilities 0 0 0 0 318 1.898 Other Long Term Liabilities **Total Liabilities** \$16,041,853 \$16,458,714 \$14,381,917 \$(472,320) \$(918,946) \$(1,086,067) Net Financial Assets (Net Debt) **Non-Financial Assets** \$62,475,639 \$53,068,241 \$51,181,678 **Tangible Capital Assets** Inventory for Consumption 302,466 235,704 161,943 Prepaid Expenses 22,561 42,781 30,598 **Total Non-Financial Assets** \$62,800,666 \$53,346,726 \$51,374,219 Accumulated Surplus \$61,881,720 \$52,260,659 \$50,901,899

The Municipal Profiles are a compilation of statistical, financial, and other information about municipalities in the Province of Alberta. The information is based on reports submitted and data made available to Alberta Municipal Affairs as of today. The Ministry is not responsible for the accuracy of the information. Users are encouraged to verify the accuracy of the information contained in the Municipal Profiles before relving on it

Municipal Code: 0345



Created on 5/3/2024 12:52:38PM

Town of Westlock			unicipal Code: 0345
Accumulated Surplus	<u>2021</u>	<u>2020</u>	<u>2019</u>
Unrestricted Surplus	2,657,383	2,577,629	2,146,356
Restricted Surplus	5,814,263	5,250,431	5,483,292
Equity in Tangible Capital Assets	53,410,074	44,432,599	43,272,251

	<u>2021</u>	<u>2020</u>	<u>2019</u>
Debt Limit Information			
Debt limit	27,673,398	22,558,745	22,965,737
Actual debt	9,065,565	8,635,642	7,909,427
Debt servicing limit	4,612,233	3,759,791	3,827,623
Actual servicing	1,280,572	1,308,478	1,214,486
Education Taxes	1,787,624	1,719,121	1,837,697



# Property Tax Rates Profile

Created on 5/3/2024 12:53:49PM

# Town of Westlock

Municipal Code: 0345

### Property Tax Rates (expressed in mills)

2022	<u>Residential/</u> <u>Farmland</u>	<u>Non-Residential</u>
Municipal Tax Rate	10.0384	17.5754
Education - Alberta School Foundation Fund Tax Rate	2.6421	4.0841
Allowance For Non-Collection of Requisitioned Taxes	0	0
Seniors Lodge Accommodation Tax Rate	0.6173	0.6173

2021	<u>Residential/</u> <u>Farmland</u>	<u>Non-Residential</u>
Municipal Tax Rate	9.9592	16.8033
Education - Alberta School Foundation Fund Tax Rate	2.6905	4.0106
Allowance For Non-Collection of Requisitioned Taxes	0	0
Seniors Lodge Accommodation Tax Rate	0.6144	0.6144

2020	<u>Residential/</u> <u>Farmland</u>	<u>Non-Residential</u>
Municipal Tax Rate	9.7437	16.2035
Education - Alberta School Foundation Fund Tax Rate	2.6102	3.8461
Allowance For Non-Collection of Requisitioned Taxes	0	0
Seniors Lodge Accommodation Tax Rate	0.5617	0.5617

1berta Government

### Assessment Profile

Created on 5/3/2024 12:55:22PM

Town of Westlock			Municipal Code: 0345
	<u>2024</u>	<u>2023</u>	<u>2022</u>
Equalized Assessment			
Residential	\$414,712,099	\$415,428,750	\$410,871,683
Farmland	482,400	482,400	482,400
Non-residential	172,216,363	158,289,717	170,991,913
Non-residential linear	8,932,760	8,690,950	8,329,830
Non-residential railway	0	0	0
Non-res. co-generating M&E	0	0	0
Machinery and equipment	3,013,710	2,879,750	2,638,120
Total =	\$599,357,332	\$585,771,567	\$593,313,946
Equalized municipal tax rates*	0	0	0.0121
* The formula is to divide prior year's Municipal	Property Taxes by current y	year's Total Equalized Ass	sessment
Assessment Statistics			
Total assessment services cost	\$0	\$0	\$0
Number of Asst. Complaints Heard by Assessment Review Board	0	0	0

Governn	nent	Created on 5/3/2024 12:47:40PM		
Town of	Whitecour	t		Municipal Code: 03
Location Des	scription	View Location Map (url to the pdf loca	ntion map)	
59	Rge Me 12 W Dour: Woodlan	5	Longitude 115°41'	Latitude 54°9'
<u>Status</u> : <u>Authority</u> : <u>Gazette</u> : <u>Comments</u> :	Nov 30, 19	ouncil 1917/71 971, p. 2904 s the Town of Whitecourt.	<u>Effective Date</u> : <u>Authority Date</u> :	December 20, 1971 November 10, 1971
			Effective Date:	August 15, 1961 August 15, 1961
<u>Status</u> : <u>Authority</u> : <u>Gazette</u> : <u>Comments</u> :	Aug 31, 19	ouncil 1253/61 961, p. 1443 d as the New Town of Whitecourt.	<u>Authority Date</u> :	, aguet 10, 100

The Municipal Profiles are a compilation of statistical, financial, and other information about municipalities in the Province of Alberta. The information is based on reports submitted and data made available to Alberta Municipal Affairs as of today. The Ministry is not responsible for the accuracy of the information. Users are encouraged to verify the accuracy of the information contained in the Municipal Profiles before relving on it



# **Contacts Profile**

Created on 5/3/2024 12:49:40PM

Town of Whitecourt

Municipal Code: 0350

Fax: 780-778-4166

Whitecourt, AB T7S 1N6 Phone: 780-778-2273

PO Box 509

### Web Site: <u>www.whitecourt.ca</u> Email: administration@whitecourt.ca

Hours of Operation: 8:30am-4:30pm Mon-Fri

#### Mayor

Tom Pickard Email: tompickard@whitecourt.ca

#### Councillors

Tara Baker Serena Lapointe Paul Chauvet Bill McAree Braden Lanctot Derek Schlosser

#### **Chief Administrative Officer**

Peter Smyl Email: petersmyl@whitecourt.ca

#### MLA & Constituency

Martin Long, West Yellowhead



## Statistics Profile Created on 5/3/2024 12:51:14PM

Town of Whitecourt

Municipal Code:0350

### Membership in regional services commissions

Capital Region Assessment Services Commission

	<u>2021</u>	<u>2020</u>	<u>2019</u>	<u>2018</u>	<u>2017</u>
Population			10,204	10,204	10,204
Total Full-Time Municipal Positions	109	100	105	101	93
Total Area of Municipality (Hectares)	3,138.0	3,138.0	3,138.0	2,850.0	2,850.0
Number of Hamlets (Specialized Municipalities & Municipal Districts Only)					
Length of all Open Roads Maintained (Kilometers)	101.48	101.48	101.14	101.14	100.96
Water Mains Length (Kilometers)	74.62	74.62	74.47	74.10	71.50
Wastewater Mains Length (Kilometers)	68.99	68.99	68.85	68.85	68.33
Storm Drainage Mains Length (Kilometers)	23.10	23.10	22.95	22.95	22.02
Number of Residences (Summer Villages Only)					
Number of Dwelling Units	4,217	4,219	4,222	4,211	4,213



Created on 5/3/2024 12:52:39PM

### Town of Whitecourt

<u>2021</u> 2020 <u>2019</u> Assets \$40,614,215 \$40,638,175 \$42,735,120 Cash and Temporary Investments Taxes & Grants in Place of Taxes Receivable Current 632,251 723,276 598,732 Arrears 448,153 249,752 152,320 (135.643)(77, 338)(22.387)Allowance **Receivable From Other Governments** 10,075,668 5,661,900 2,755,208 1,471,165 Loans Receivable 1,555,973 1,588,414 Trade and Other Receivables 4,015,828 4,027,897 4,582,010 **Debt Charges Recoverable** 0 0 0 Inventories Held for Resale Land 1,281,183 1,281,183 1,633,244 Other 17,315 25,052 27,778 0 0 0 Long Term Investments 0 0 0 Other Current Assets 0 0 0 Other Long Term Assets **Total Financial Assets** \$58,420,135 \$54,088,596 \$54,047,713 Liabilities \$0 \$0 \$0 **Temporary Loans Payable** Payable to Other Governments 0 0 0 5,571,729 4,297,030 4,717,776 Accounts Payable & Accrued Liabilities **Deposit Liabilities** 372,005 298,405 459,670 **Deferred Revenue** 16,906,961 14,206,965 14,849,566 Long Term Debt 15,687,290 12,398,280 14,015,217 Other Current Liabilities 0 0 0 0 0 Other Long Term Liabilities 0 **Total Liabilities** \$35,248,975 \$32,817,617 \$35,714,302 \$23,171,160 \$21,270,979 \$18,333,411 Net Financial Assets (Net Debt) **Non-Financial Assets** \$150,897,282 \$148,117,983 \$149,570,327 **Tangible Capital Assets** Inventory for Consumption 820,740 784,765 711,439 Prepaid Expenses 267,656 80,248 201,531 **Total Non-Financial Assets** \$151,985,678 \$148,982,996 \$150,483,297 Accumulated Surplus \$175,156,838 \$170,253,975 \$168,816,708

The Municipal Profiles are a compilation of statistical, financial, and other information about municipalities in the Province of Alberta. The information is based on reports submitted and data made available to Alberta Municipal Affairs as of today. The Ministry is not responsible for the accuracy of the information. Users are encouraged to verify the accuracy of the information contained in the Municipal Profiles before relving on it

Municipal Code: 0350



Created on 5/3/2024 12:52:39PM

Town of Whitecourt Municipal Code			
	<u>2021</u>	<u>2020</u>	<u>2019</u>
Accumulated Surplus			
Unrestricted Surplus	0	0	0
Restricted Surplus	32,792,945	32,003,749	30,395,983
Equity in Tangible Capital Assets	142,363,893	138,250,226	138,420,725

	<u>2021</u>	<u>2020</u>	<u>2019</u>
Debt Limit Information			
Debt limit	43,793,846	47,075,826	49,419,944
Actual debt	12,398,280	14,015,217	15,687,290
Debt servicing limit	7,298,974	7,845,971	8,236,657
Actual servicing	1,442,886	2,038,106	2,156,773
Education Taxes	5,166,250	5,249,230	5,482,452



# Property Tax Rates Profile

Created on 5/3/2024 12:53:49PM

# Town of Whitecourt

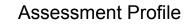
Municipal Code: 0350

### Property Tax Rates (expressed in mills)

2022	<u>Residential/</u> <u>Farmland</u>	<u>Non-Residential</u>
Municipal Tax Rate	6.2289	10.8451
Education - Alberta School Foundation Fund Tax Rate	2.7251	3.9045
Allowance For Non-Collection of Requisitioned Taxes	0	0
Seniors Lodge Accommodation Tax Rate	0.2252	0.2252

2021	<u>Residential/</u> <u>Farmland</u>	<u>Non-Residential</u>
Municipal Tax Rate	6.0705	10.7190
Education - Alberta School Foundation Fund Tax Rate	2.6460	4.0561
Allowance For Non-Collection of Requisitioned Taxes	0	0
Seniors Lodge Accommodation Tax Rate	0.2274	0.2274

2020	<u>Residential/</u> <u>Farmland</u>	<u>Non-Residential</u>
Municipal Tax Rate	5.8577	9.8984
Education - Alberta School Foundation Fund Tax Rate	2.5292	3.7210
Allowance For Non-Collection of Requisitioned Taxes	0	0
Seniors Lodge Accommodation Tax Rate	0.2239	0.2239



1berta

Government

Created on 5/3/2024 12:55:22PM

Town of Whitecourt			Municipal Code: 0350
	<u>2024</u>	<u>2023</u>	<u>2022</u>
Equalized Assessment			
Residential	\$1,068,883,639	\$1,064,630,886	\$1,063,557,091
Farmland	24,000	24,000	24,000
Non-residential	574,112,194	578,836,192	573,249,291
Non-residential linear	31,105,950	29,827,400	29,847,550
Non-residential railway	0	0	0
Non-res. co-generating M&E	0	0	0
Machinery and equipment	193,321,100	169,973,700	159,610,660
Total	\$1,867,446,883	\$1,843,292,178	\$1,826,288,592
Equalized municipal tax rates*	0	0	0.0079
* The formula is to divide prior year's Municipa	al Property Taxes by current	' year's Total Equalized As	sessment
Assessment Statistics			
Total assessment services cost	\$0	\$0	\$0
Number of Asst. Complaints Heard by Assessment Review Board	0	0	0