



Landslides in Italy

Special report 2008

83 / 2008



Landslides in Italy

Special Report 2008

Rapporti 83/2008 ISPRA

Legal Disclaimer

The Institute for Environmental Protection and Research, or persons acting on its behalf, are not responsible for the use that may be made of the information contained in this report.

ISPRA – Istituto Superiore per la Protezione e la Ricerca Ambientale (Institute for Environmental Protection and Research)

Via Vitaliano Brancati, 48 - 00144 Rome www.apat.gov.it

© ISPRA, Rapporti 83/2008

ISBN 978-88-448-0355-1

ISPRA is the Institute for Environmental Protection and Research established by Italian Law 133/2008, based on Decree Law no. 112 dated 25 June 2008, as published in Official Journal no. 195 dated 21 August 2008. The Institute performs the functions of three former institutions: APAT (Agency for Environmental Protection and Technical Services), ICRAM (Central Institute for Applied Marine Research) and INFS (National Institute for Wildlife). This publication refers to activities carried out prior to the unification of the three institutions and, therefore, individual reference is still made to them.

Extracts from this document may be reproduced on the condition that the source is acknowledged

Graphic layout ISPRA

Cover graphics: Franco Iozzoli

Cover photos: Landslide index of Italian territory. Back cover photos: Covatta landslide (Southern Italy), photo by Sergio Baranello; manuscript by Giovanni Villani XIV century, Riccardiana Library Florence; IFFI Project Website; extremely rapid debris flow, Cetara (Campania region) 1910, ISPRA photographic library.

Translation

Centro Servizi Europa '92 S.r.l. Via Veio, 7 - 00183 Roma Translator: Graham Clarke

Printing coordination

Daria Mazzella, Simonetta Turco and Michelina Porcarelli ISPRA

Printed by

CSR Via di Pietralata, 157 - 00158 Roma Tel. 06 4182113 - Fax 06 4506671

Printed on TCF paper

Printed in November 2008

Text available on ISPRA website at www.apat.gov.it

This document is a summary of *Rapporto sulle frane in Italia*. *Il Progetto IFFI: Metodologia, risultati e rapporti regionali* ("Report on landslides in Italy. IFFI Project. Methods, results and regional reports") (Rapporti APAT, 78/2007).

Prepared by: Alessandro Trigila and Carla Iadanza

ISPRA –Institute for Environmental Protection and Research

Geological Survey of Italy/Land Protection and Georesources Department Monitoring Plans, Risk Assessment and Data Collection Unit Via Curtatone, 3 00185 Rome

Head of Monitoring Plans, Risk Assessment and Data Collection Unit Claudio Campobasso

IFFI Project Technical Secretary Alessandro Trigila Carla Iadanza

progettoiffi@apat.it www.sinanet.apat.it/progettoiffi

Acknowledgements

Special thanks to Maria Dalla Costa, Luca Demicheli, Eutizio Vittori, Claudio Margottini, Luca Guerrieri, Daniele Spizzichino (ISPRA - Institute for Environmental Protection and Research) and Javier Hervas (JRC - Joint Research Centre - European Commission) for their significant contribution in promoting the IFFI Project results and activities at international level.

CONTENTS

Introduction
The landslide hazard in Italy9
IFFI Project
Methodology
National statistics and data processing
Levels of attention on a municipal basis
Population at risk
Dissemination of landslide information
Conclusions
References
Annex 1

INTRODUCTION

This document is a *Summary* of the *Rapporto sulle frane in Italia - Il Progetto IFFI: Metodologia, risultati e rapporti regionali*, ("Report on landslides in Italy. IFFI Project. Methods, results and regional reports") published as part of the series of APAT Reports in 2007.

The full version of the *Report* is divided into 25 sections. The first four sections (*General Part*) give details of the methodology, the IFFI Project technical specification, the statistics and data processing, and the online mapping services. Sections 5 to 25, prepared by the Technical Departments of the Regions and Self-Governing Provinces, provide the landslide data within their own territory.

The *Summary* describes briefly the contents of the *General Part* and provides an up-to-date overview of the state of the art regarding landslides in Italy.

The full version of the Report (in Italian) may be consulted at:

http://www.apat.gov.it/site/it-IT/APAT/Pubblicazioni/Rapporti/Documento/rapporto_2007_78.html.

THE LANDSLIDE HAZARD IN ITALY

Due to its relief and its lithological and structural characteristics, Italy is a country in which the landslide risk is particularly high. Landslides, which are extremely widespread throughout Italy, are the most frequently occurring natural disasters and are the cause, after earthquakes, of the highest number of victims (Fig. 1). There has been a significant increase in the human pressure on the country since the Second World War with the expansion of urban areas and road and rail infrastructures, often in unstable areas. In this context, landslide phenomena have become a major problem with regard to the safety of the population and damage to residential areas, infrastructures, service networks, and environmental and cultural heritage. In just the last twenty years there have been disastrous events in Val Pola (1987), Piemonte (1994), Versilia (1996), Sarno and Quindici (1998), north-west Italy (2000) and in Val Canale - Friuli Venezia Giulia (2003).



Figure 1: Panoramic view of the mud and debris flows which struck Sarno (Campiania Region) on May 5, 1998

IFFI PROJECT

Following the disastrous event at Sarno there has been an even more urgent need for a complete and homogeneous overview on the distribution of landslides within Italy, with regard both to the recording of information and mapping of the landslides. And this has been the aim of the IFFI Project (*Inventario dei Fenomeni Franosi in Italia* – "Italian Landslide Inventory"), with the funding of 4.1 million Euro in 1997 by the Italian Government. The aim of the Project, implemented by ISPRA (formerly, APAT - Italian Environment Protection and Technical Services Agency) and by the Regions and the Self-Governing Provinces, is to identify and map the landslides in accordance with standardised and shared methods. It also represents an important tool for landslide risk assessment, land-use planning and mitigation measures.

The role of ISPRA – Land Protection and Georesources Department in the implementation of the project is to guide, coordinate and control the activities, process the national statistics and communicate and distribute the data. Italy's Regions and Self-Governing Provinces collect, record and computerise the landslide information.

APAT allocated 0.65 million Euro in 2004 for updating and integrating the project databank. The Inventory has so far surveyed 482,272 landslides covering an area of approximately 20,500 km², which is equivalent to 6.8% of the Italian territory. 5,708 Italian municipalities - 70.5% of the total number - are affected by landslides.

METHODOLOGY

The choice of an adequate methodology has constituted one of the most important aspects of the project, in order to obtain results which are homogeneous and comparable at a national level.

A special Technical Work Group was set up in June 2000 to define the method for collecting and recording the information and mapping the landslides, comprising personnel from the Geological Survey of Italy and representatives from the Regions, CNR-GNDCI, Serchio and Arno River Basin Authorities, Ministry of the Environment, Ministry of Public Works, Ministry of Agricultural and Forestry Policies, Ministry of Cultural Heritage and the Civil Defence Department.

The work method is based on the collection of the historical and archive data, aerial photo interpretation, field surveys, a "Landslide Data Sheet" prepared *ad hoc* and detailed mapping (Fig. 2). For the classification and nomenclature of the landslides (geometry , type of movement, state of activity, distribution, style, rate of movement etc..) significant use has been made of the classification by Varnes (1978), recommendations by the International Association of Engineering Geology (IAEG, 1990), the International Geotechnical Societies UNESCO Working Party on World Landslide Inventory (WP/WLI, 1990, 1991, 1993a, 1994), the Multilingual Landslide Glossary (WP/WLI, 1993b), recommendations by the International Union of Geological Science Working Group on Landslides (IUGS/WGL, 1995) and the classification proposed by Cruden and Varnes (1996).

The international classification has been partly modified to meet the practical needs of surveying and mapping the landslides. For example, some types of movement have been introduced: sinkholes, deep seated gravitational slope deformation, areas affected by numerous rockfalls/topples, areas affected by numerous sinkholes and areas affected by numerous shallow landslides. The last three classes have been introduced in order to classify those landslides which are limited in size, recurrent and referable to same type of movement, which affect large sectors of slopes.

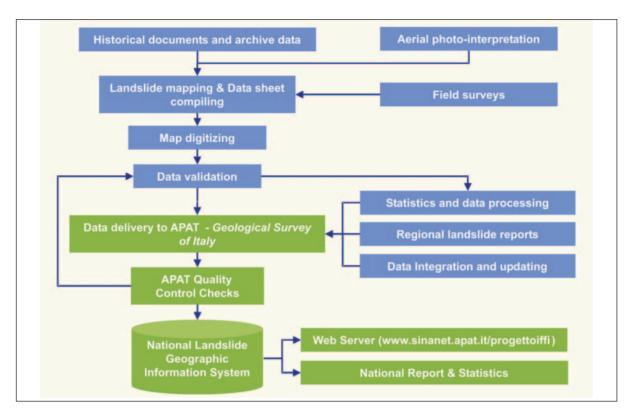


Figure 2: Flow diagram of main work phases

The **search for historical data** on landslides in archives is absolutely essential for the reconstruction of the landslides which occurred in the past and to assess the frequency of the landslides.

The main sources examined were as follows:

- National projects: AVI (Inventory of information on sites historically affected by landslides and floods), SCAI (Study of Unstable Urban Areas), CARG (Geological Map of Italy, scale 1:50,000);
- Landslide inventory map prepared by Regions, River Basin Authorities, Universities, National Research Council;
- River Basin Plans (PAI Law 267/98 and subsequent amendments and integrations);
- Civil Defence Emergency Declarations (Law 225/92 and subsequent amendments and integrations);
- National, regional, provincial and local libraries and archives
- Scientific publications;
- Technical reports.

The historical documents on the Monte Falterona landslide which occurred at the village of Castagno in the San Godenzo Municipality (Tuscany) on May 15, 1335 and the rapid mud and debris flows in the Cetara Municipality on October 24, 1910 are presented as examples.

The Monte Falterona landslide constitutes the most ancient record contained in the IFFI Inventory with information of a certain detail (ID-Landslide: 0481022100). The historian Giovanni Villani describes the landslide event in the XIV century manuscript "*Cronica Fiorentina*" in book XI chapter 26 (Fig. 3).



A large portion of Monte Falterona detached itself on May 15, 1335, from the side facing Dicomano in Mugello, and after travelling more than four miles it buried the village of Castagno, with the loss of all the houses, inhabitants, livestock and trees ... the waters of the River Dicomano became murky due to the mud and debris transported, reaching the River Sieve and the River Arno down as far as Pisa. The River Arno was turbid for more than two months, making the water unsuitable for any purpose; not even the horses wanted to drink it. The inhabitants of Florence had grave concerns that the water would never again become suitable for drinking.

Figure 3: Giovanni Villani, Cronica Fiorentina, XIV century manuscript. (Riccardiana Code 1533). Florence Riccardiana Library, reproduced with permission of the Ministry of Cultural Heritage.

With regard to the event on October 24, 1910 which severely struck the town of Cetara (SA) (Fig. 4), the article written by the journalist G. Civinini in the "Corriere della Sera" daily news-paper enabled a detailed reconstruction of the dynamics of the landslides.



Figure 4: Landslide at Suora Clara, Cetara (Campaniia Region), 1910

Aerial photo interpretation still represents the fastest tool to carry out systematic geomorphological surveys over vast areas of land. The most significant advantages derive basically from an overall view of the physical territorial elements, such as the morphological, structural and geological characteristics, which are sometimes difficult to detect in field surveys. However, this survey method has limitations in the identification of small and medium-sized landslides or landslides in wooded or highly built-up areas.

The aerial photo interpretation, which has been used extensively in the Project, has been calibrated by means of spot field surveys.

The **field surveys** enable the information acquired during the aerial photo interpretation phase to be checked and integrated and to enrich and update the archive data (Fig. 5).



Figure 5: 60,000 m³ rock fall – "Cima Una" in Val Fiscalina (Self-Governing Province of Bolzano), October 12, 2007

The standardisation of information on landslides in Italy has been one of the main aims of the IFFI Project. Prior to its implementation, no homogeneous landslide inventory existed for the entire country, with the exception of the AVI Archive. The numerous existing inventories, censuses or archives covered different geographical areas, from those of River Basin Authorities, to the regional, provincial, municipal or local ones, and they differed in terms of the criteria for recording, computerisation and classification of the landslides.

The IFFI **Landslide Data Sheet** has been prepared for collecting the landslide information, subdivided into three levels of progressively increasing detail (Annex 1):

- 1st level: contains the basic information (location, type of movement, state of activity) and is mandatory for every landslide;
- 2nd level: contains the geometrical, geological, and lithological parameters, land use, causes and activation date;
- 3rd level: provides detailed information on the damage, investigations and remedial measures.

With regard to the **mapping**, every landslide is represented by (Fig. 6):

- a georeferenced point placed, by convention, at the highest point of the landslide crown;
- a polygon, if the landslide may be mapped at the adopted survey scale;
- a line when the landslides have a very elongated form with a width which may not be mapped.

A scale of 1:10,000 has been adopted for the surveying and mapping of the landslides throughout most of Italy; a scale of 1:25,000 has been used in high mountainous areas or in low population areas.

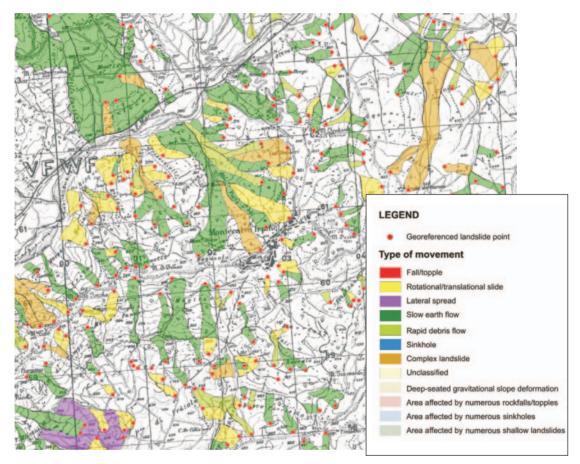


Figure 6: Legend and mapping extract

The IFFI Project databank consists of computerised mapping and the relative alphanumeric and iconographic database. The landslide identification code (ID-Landslide), which links the Landslide Data Sheet to the mapping, enables an unequivocal identification of the landslide within the entire country.

Before being entered in the IFFI databank, the landslides have been subjected to quality controls (formal, spatial, relational and completeness checks).

The Land Protection Department of the Geological Survey of Italy has developed the "*IFFI Controllo Forniture*" application, which is an extension of *ArcView* 3.x, enabling semi-automatic checks to be carried out and to identify omissions and potential errors, recording them on special shapefiles. With regard to the completeness, territorial coverage and level of detail of the information stored in the databank, comparisons have been made with other archives (AVI, SCAI, CARG and PAI - River basin Plans).

NATIONAL STATISTICS AND DATA PROCESSING

Up to 31 December 2007 the Inventory had surveyed 482,272 landslides, covering an area of almost 20,500 km², which is equivalent to 6.8% of Italy. 482,272 1st level data sheets, 71,162 2nd level data sheets and 21,203 3rd level data sheets have been compiled.

Region / Self-Governing Province	Number of landslides	Density of landslides	Landslide area	Landslide Index	Landslide Index in mountainous-hilly areas
	no.	no./100 km ²	km ²	%	%
Piemonte	35,023	126	2,540	9.1	15.0
Valle d`Aosta	4,359	134	520	16.0	16.0
Lombardy	130,538	547	3,308	13.9	29.9
Bolzano-Bozen	1,995	27	463	6.2	6.3
Trento	9,385	151	879	14.2	14.7
Veneto	9,476	52	223	1.2	3.1
Friuli Venezia Giulia	5,253	67	511	6.5	14.8
Liguria	7,515	139	425	7.9	8.1
Emilia Romagna	70,037	317	2,511	11.4	23.2
Tuscany	39,517	172	1,464	6.4	8.0
Umbria	34,544	408	651	7.7	8.7
Marche	42,522	442	1,882	19.4	21.2
Lazio	10,548	61	399	2.3	3.5
Abruzzo	8,493	78	1,241	11.4	12.5
Molise	23,940	539	623	14.0	15.7
Campania	23,430	171	968	7.1	8.8
Puglia	843	4	85	0.4	1.0
Basilicata	9,187	92	333	3.3	4.0
Calabria	9,417	62	822	5.5	6.0
Sicily	4,727	18	539	2.1	2.4
Sardinia	1,523	6	188	0.8	1.0
ITALY	482,272	160	20,573	6.8	9.1

Table 1: Main parameters

The **landslide index** is the ratio of the landslide area to the total area, whilst the mountainoushilly landslide index represents the ratio between the landslide area and the mountainous-hilly area of each Region/Self-Governing Province.

The parameters which provide the most representative overview of landslide distribution are the total landslide area and the landslide index calculated over the mountainous-hilly territory. The regions with the highest landslide index over the mountainous-hilly territory are Lombardia, Emilia Romagna, Marche, Molise, Valle d'Aosta and Piemonte.

However, the data relative to the Regions of Basilicata, Calabria and Sicily represents an underestimate compared with the actual instability situation since, to date, the landslide survey activities have been concentrated mainly in urban areas or areas with main road and rail infrastructures. A certain lack of homogeneity of the landslide data which may be noted from an analysis of Table 1 and Figure 7 is due not only to the different levels of detail of the previously existing inventories, but also to the greater or lesser degree of use of the aerial photo interpretation and field surveys, as well as the use of historical research and archives in the methodology adopted by the individual Regions/Self-Governing Provinces.

It should also be noted that the data is being integrated and updated for certain Regions and, consequently, the figures given in Table 1 may be revised.

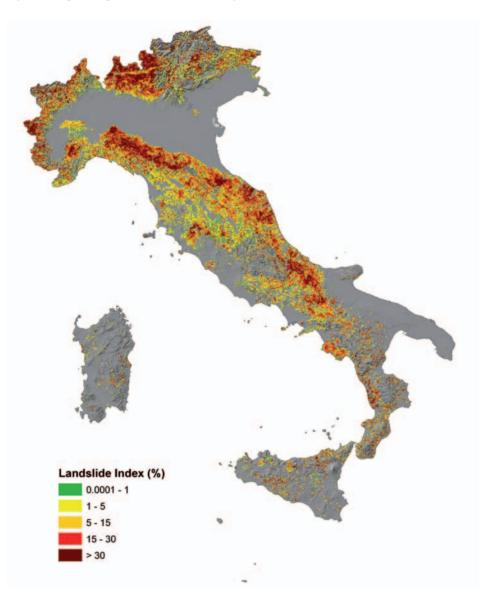


Figure 7: Landslide index (%) calculated over a 1 km wide grid

In order to calculate the mountainous-hilly landslide index a simplified digital terrain model of Italy has been preliminarily defined (Fig. 8), identifying three classes: alluvial plains, hills, mountains. This simplified digital terrain model of Italy has been obtained by using a 20x20 metre DEM. The alluvial plains include territories with an elevation <300 m and slope <3°; the hills have a slope >3° or an elevation between 300 and 600 m; the mountains include territories at

an elevation >600 m. These threshold figures have been found from an analysis over large areas of Italy to be optimum values. Over an area of slightly more than 300,000 km², the mountainous-hilly territory represents two-thirds of the total (mountains 31%, hills 43%).



Figure 8: Simplified digital terrain model of Italy

The main **types of movement** found in Italy are represented by the rotational/translational slides with 32.5% of the total number of landslides, slow earth flows with 15.3%, rapid debris flows with 14.6% and complex landslides with 11.3% (Figs. 9 and 11). Even though a large part of the landslides are characterised by a complex type movement, they have been classified, where possible, on the basis of the prevalent type of movement, in accordance with the technical specifications of the IFFI Project.

The percentage values change significantly if the surface area of the landslide is taken into consideration for each type of movement instead of the total number of landslides. The deep-seated gravitational slope deformation, for example, represent only 0.34% of the total number of landslides but almost 10% of the total area of landslides, since, in general, they affect large slope areas.

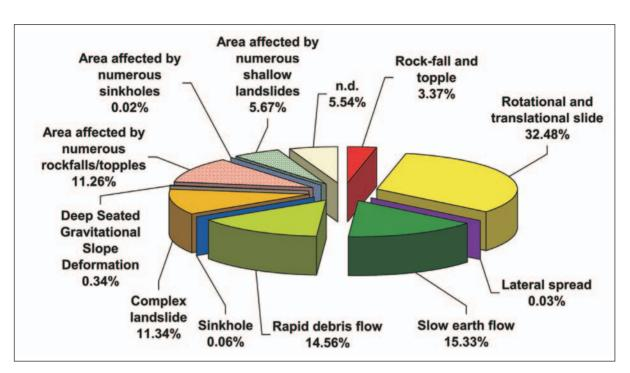
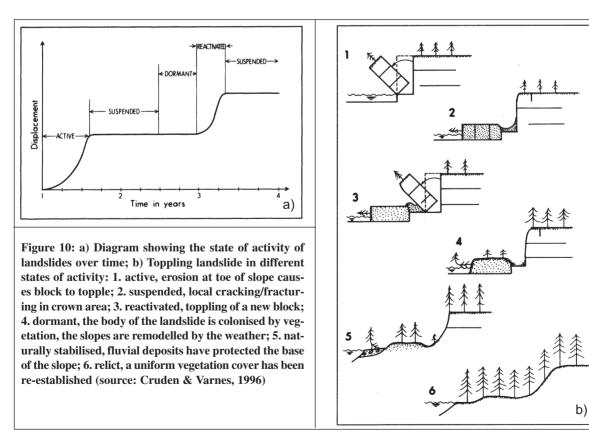


Figure 9: Type of movement (%)

The classification adopted for description of the **state of activity** (Fig. 10) is based on the recommendations by the WP/WLI (1993a), which were translated into Italian in Canuti & Esu (1995), Canuti & Casagli (1994) and more recently proposed by Cruden & Varnes (1996).



45% of the landslides listed in the Inventory are classified as active, reactivated or suspended; 39% as dormant and 3% as stabilised. Lastly, 1% of the landslides are relicts.

The state of activity is undetermined for approximately 12% of the landslides.

The evaluation of the state of activity depends on the method used for its determination (direct observation during field surveys, archive data, analysis of aerial photos, data collected by monitoring, Differential Interferometric Synthetic Aperture Radar data – Dif-SAR, etc..) and it is linked to the updating of the observation date. Very few landslides show a constant state of activity over time, whilst many more landslides alternate brief periods of activity with long periods of inactivity. This means that the allocation of a landslide to a particular class could already be "superseded" after a short period of time and, therefore, potentially misleading if the observation date is not known.

With regard to the method used for evaluation of the type of movement and the state of activity, aerial photo interpretation has been used to classify 302,651 landslides, field surveys for 106,910 landslides, monitoring for 377 landslides, historical or archive data for 147,410 landslides and sightings by authorities or eye witnesses for 10,606 landslides.



Figure 11: Complex landslide in district of Covatta reactivated on April 12, 1996, Ripalimosani (Molise Region)

In order to assess the relationship between the 482,272 landslides surveyed by the IFFI Project and the steepness of the slope, the frequency distribution of the slope angle has been analysed, for each type of movement, at the Landslide Identification Point. The instability of the slopes does not increase with an increase in the slope angle and a range of slope angles has been statistically found within which there is the maximum occurrence of the landslides. Two groups of curves may be clearly identified from an analysis of the frequency distributions: the curves relative to rapid or extremely rapid landslides - such as falls/topples, areas affected by numerous falls/topples and rapid debris flow - have a peak at between 30° and 40° ; the curves relative to slow earth flows, rotational/translational slides, complex landslides and areas affected by numerous shallow landslides have a peak at between 10° and 15° (Fig. 12).

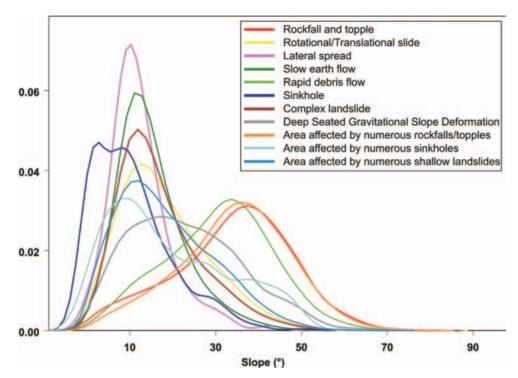


Figure 12: Frequency distribution of the angle of the slope at the landslide crown

The instability of a slope is often due to the interaction of several contributory natural and manmade **causes** (Fig. 13). Intense, short period rainfall and prolonged high precipitation are the most important factors for triggering slope instability phenomena.

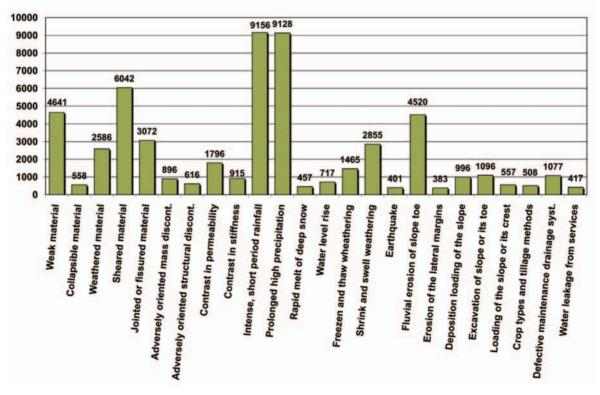


Figure 13: Predisposing and triggering causes

The man-made factors play an increasingly determinant role amongst the predisposing causes, with both direct actions, such as road cuttings, excavations, overloading, and indirect actions, such as failure to maintain slope protection works. The road cuttings formed over recent decades in order to facilitate access to wooded areas for forestry activities have often resulted in instability of the slopes (Fig. 14).



Figure 14: Translational slide evolving as a flow triggered on a bend of a forestry road, Cervinara Municipality (Campania Region), December 15, 1999

The inventory contains information on the damage, in the 1st level data sheet, for 36,890 land-slides (Figs. 15-17).

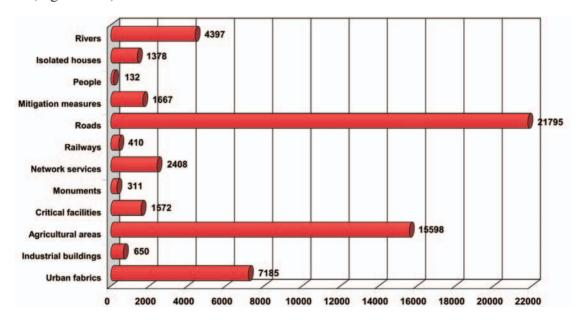


Figure 15: Damage caused by landslides (1st level Landslide Data Sheet). The sum of the values of each damage class is greater than the number of landslides with information on the damage (36,890), since the Landslide Data Sheet enables a multiple selection of the damage fields

The elements most commonly affected are roads, farmland and residential areas. With regard to injuries to individuals, the diagram indicates the number of landslides (196) which have caused fatalities; which amount to a total of 6,608.



Figure 16: Damage to the village of Cavallerizzo, Cerzeto Municipality (Calabria Region), March 7, 2005



Figure 17: Landslide at Borsoi, Tambre Municipality (Veneto Region), reactivation in autumn 2000 and in May - June 2004

LEVELS OF ATTENTION ON A MUNICIPAL BASIS

An initial evaluation of the level of attention, with regard to the landslide risk, on a municipal basis, was carried out by using the information contained in the database of the IFFI Project and the Corine Land Cover Project 2000 (Fig. 18).

The level of attention has been defined as:

- *very high* when the landslide points, polygon and lines (IFFI Project) intersect with continuous and discontinuous urban areas (CLC 1.1.1. and 1.1.2), industrial or commercial areas (CLC 1.2.1) extracted from the Corine Land Cover 2000;
- *high*, with regard to intersections with the motorway, rail and road networks, quarries, disposal areas and construction sites (CLC 1.3.1, 1.3.2. and 1.3.3);
- *moderate*, for farm land (CLC 2), woodland and semi-natural environments (CLC 3), urban green spaces and sports and recreational areas (CLC 1.4.1 and 1.4.2.);
- negligible, for the municipalities in which no landslide has been recorded.

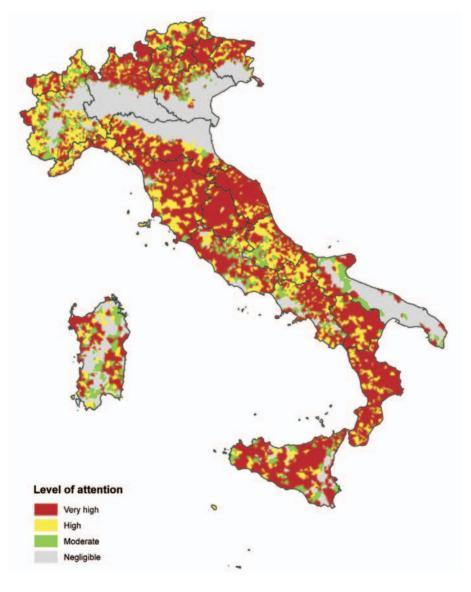


Figure 18: Level of attention with regard to the landslide risk, on a municipal basis

It has been seen that 5,708 Italian municipalities out of a total of 8,101, that is, 70.5%, are affected by landslide phenomena, of which 2,940 with a very high attention level, 1,732 with a high attention level, 1,036 with a moderate attention level. 2,393 municipalities show a negligible attention level.

POPULATION AT RISK

An estimate of the number of persons exposed to a landslide risk has been obtained by intersecting the IFFI Project landslides with the 382,534 census districts in which Italy is divided. The analysis shows that 992,403 persons are at risk, that is, 1.74% of the Italian population (56,995,744 inhabitants, 2001 ISTAT census).

Figure 19 shows the total population at risk for the 8,101 Italian municipalities (NUTS 5, in accordance with the nomenclature of the statistical territorial units of the European Union).

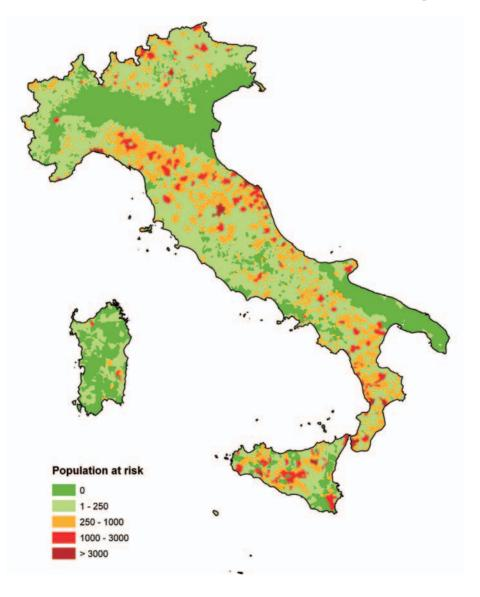


Figure 19: Population at risk, on a municipal basis

More than 3,000 persons are at risk in 14 municipalities; between 1,000 and 3,000 in 154 municipalities, between 250 and 1,000 in 909 municipalities, between 1 and 250 in 3,924 municipalities, and there is no risk of landslides for inhabitants in 3,100 municipalities.

DISSEMINATION OF LANDSLIDE INFORMATION

Distribution of the information on landslides to the central and local public administrations and to the general public is extremely important to prevent the risk of landslides.

For this purpose, APAT set up an **online mapping service** for the IFFI Project in 2005 (www.sinanet.apat.it/progettoiffi).



Figure 20: Online maps of IFFI Project

By means of simple and intuitive navigation, the user may view the landslides, urban areas (Corine Land Cover 2000 Project), road and rail networks, rivers, the digital elevation model (20x20m DEM), satellite images (Landsat) and the IGM (Military Survey Office) 1:25,000 maps. Geographical searches may also be carried out, either by municipality or place name, and the database may be queried to acquire information on the landslides and visualise documents, photos and videos (Fig. 20).

The vector archives are provided using ArcIMS services (ESRI); the raster images being served by Image Web Server services (ERMapper) in ECW format (Enhanced Compressed Wavelet). The alphanumeric database is managed by SQL Server (Microsoft), whilst the base map layers are managed by ArcSDE (ESRI) connected to a Geodatabase (Oracle). The consultation and search for mapping and alphanumeric information takes place by means of the ECWP (Enhanced Compressed Wavelet Protocol) and http interchange protocols (Fig. 21).

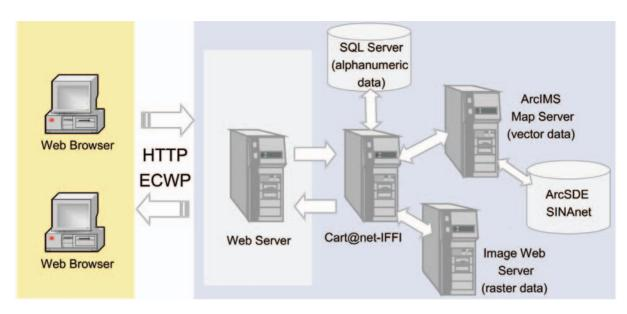


Figure 21: Architecture of the WebGIS Cart@net IFFI system

The website recorded 129,085 hits and 16,161 visitors during the last year. A new tool for visualizing IFFI landslides in Google Earth has recently been developed.

The **WMS Service** (Web Map Service) for the IFFI Project has been available since 2006. This enables the user to overlap the thematics of the landslides listed in the IFFI Inventory on other information levels available on Internet or stored on the user's own computer (Fig. 22). WMS is an interoperable and interchange protocol for sharing geographical datasets, in accordance with EU Directive 2007/2/EC INSPIRE (Infrastructure for Spatial Information in Europe).



Figure 22: WMS service of IFFI Project displayed on INSPIRE Geoportal

A **National Workshop** was organised by APAT on 13 and 14 November 2007 on "The IFFI Project – Italian Landslide Inventory: methods and results" which, broadcast live on the Internet, presented the results achieved and enabled a comparison and exchange of experiences between the partners involved in the IFFI Project and researchers.

Further information may be obtained at:

http://www.apat.gov.it/site/it-IT/ContentsFolder/Eventi/2007/11/frane.html.

The IFFI Inventory data has been used by the River Basin Authorities for updating the River Basin Plans (PAI) and by the Regional, Provincial and Municipal Authorities for preparation of the Provincial Coordination Plans (PTCP), the General Zoning Plans (PRG) and the Civil Defence Emergency Plans.

The online mapping service has been widely used by universities, research institutes, public and private companies which manage the infrastructure networks and by geologists and engineers operating in the sectors of landslide risk assessment and risk reduction measures. The use and importance in natural disaster emergency management and response has also been demonstrated.

CONCLUSIONS

The IFFI Project provides a detailed overview on the distribution of landslides in Italy and on the most important parameters associated with them. The inventory contains more than 480,000 landslides which affect an area of approximately 20,500 km², that is, 6.8% of Italy. However, the landslides are not all equally hazardous; those with high movement speeds (e.g. rockfalls, rapid debris flows) and those which involve large volumes of rock or soil being the most dangerous.

5,708 Italian municipalities are affected by landslides, that is, 70.5% of the total number of municipalities.

The aims of the IFFI Project may be considered fully achieved bearing in mind that in 1999, before the start of the Project, approximately 70,000 landslides had been recorded by the Regions and Self-Governing Provinces.

The Italian Landslide Inventory is outstanding in the panorama of geo-thematic databases at a national, European and international level in terms of the:

- high levels of homogeneity with regard to the methods and standards adopted in the collection and computerisation of the data;
- total coverage of Italy;
- detail of the mapping of the landslides, which are represented with points and polygons (scale 1:10,000);
- completeness of the Landslide Data Sheet regarding the parameters which may be recorded to describe the landslide phenomena.

The APAT - Regions and Self-Governing Provinces System has been successful in the implementation of the IFFI Project since work groups have been set up within every Region specialised in the analysis, recording and computerisation of landslides and a national network has been created to share and exchange information, methods and procedures.

In addition to its doubtless scientific importance, the Italian Landslide Inventory represents an invaluable tool for hazard and risk assessment, for territorial planning and mitigation measures. The IFFI Project data has been integrated in the Regional Information Systems and used by the River Basin Authorities and by the Regional, Provincial and Municipal Authorities.

The distribution of the information on landslides via Internet represents an indispensable tool for prevention of the risk. On the one hand, it enables the public administrations to implement a correct territorial planning and, on the other, it helps build the awareness of the general public regarding the conditions of risk in the territory. In this respect, the IFFI Project Website (www.sinanet.apat.it/progettoiffi) recorded 129,085 hits and 16,161 visitors during last year alone. The interoperability and sharing of the data is also ensured, at a national level, by the WMS Service in compliance with EU Directive 2007/2/EC INSPIRE.

The understanding of landslide processes has a strategic importance for preventing risks, contributing over time to a significant reduction in damage and, therefore, costs. Bearing in mind that the majority of the landslides are reactivated, the collection and analysis of information on past events is extremely important. Dormant periods lasting many years or several decades are often followed, as a result of extreme weather conditions, by periods of remobilisation.

The funding of new financial resources for updating the IFFI Project databank is indispensable if the information contained in the Inventory is not to lose its effectiveness over time.

REFERENCES

- Almagià, R. (1907) *Studi Geografici sopra le frane in Italia. Volume I, Parte generale L'Appennino Settentrionale e il Preappennino Tosco-Romagnolo.* Società Geografica Italiana, Roma, 13, 343 pp.
- Almagià, R. (1910) Studi Geografici sopra le frane in Italia. Volume II, L'Appennino centrale e meridionale Conclusioni generali. Società Geografica Italiana, Roma, 14, 435 pp.
- Amanti M., Casagli N., Catani F., D'Orefice M., Motteran G. (1996) Guida al censimento dei fenomeni franosi ed alla loro archiviazione. *Miscellanea del Servizio Geologico Nazionale*, VII, SGN, Roma, 109 pp.
- Amanti M., Bertolini G., Cara P., Chiessi V., De Nardo M.T., Martini M.G., Ramasco M., Ventura R. (2000) *Allegato Tecnico per l'attuazione del Progetto IFFI*. SGN, Roma.
- Amanti M., Bertolini G., Chiessi V., De Nardo M.T., Ramasco M. (2001) Allegato 1 Guida alla compilazione della scheda frane IFFI. SGN, Roma.
- Amanti M., Bertolini G., Cara P., Chiessi V., De Nardo M.T., Martini M.G., Ramasco M., Ventura R. (2001) *Allegato 2 – Il database cartografico*. SGN, Roma.
- Amanti M., Bertolini G., Cara P., Chiessi V., De Nardo M.T., Martini M.G., Ramasco M., Ventura R. (2001) *Allegato 3 – Il database alfanumerico*. SGN, Roma.
- Araneo F., Trigila A., Ventura R., Vita L. (2005) Allegato 4 Procedure per il collaudo delle forniture dati del Progetto IFFI. APAT, Roma.
- ARPA Piemonte (2005) Dalla valutazione alla prevenzione dei rischi naturali, 250 pp.
- Bottero D., Cavallo C., De Stefanis E., Gorziglia G., Poggi F. (2004) Progetto IFFI Inventario dei Fenomeni Franosi in Italia. Primi risultati in Liguria. Regione Liguria.
- Canuti P., Forti G., Rodolfi G. (1987) Recent and ancient debris flows in an Apennine mountainous area (Monte Falterona, Tuscany, Italy). *Proceedings of International Symposium on Engineering Geological Environment in Mountainous Areas* (pp. 597-606), *Beijing, China*, 1987.
- Canuti P., Dramis F., Esu F. (1992) *Le condizioni di instabilità dei pendii nei centri abitati. Principi e criteri generali ad uso degli Uffici Tecnici di Enti Pubblici.* Pubbl. CNR-GNDCI n. 544.
- Canuti P., Esu F. (1995) Glossario Internazionale per le frane. *Rivista Italiana di Geotecnica*, **2**, 143-150.
- Canuti P., Casagli N. (1996) *Considerazioni sulla valutazione del rischio di frana*. CNR-GND-CI e Regione Emilia Romagna, Pubbl. n. 846, Tip. Risma, Firenze, 57pp.

- Carelli M., Ceriani M., Valbuzzi E. (2006) *Inventario dei Fenomeni Franosi in Lombardia*. Regione Lombardia.
- Carrara A., D'Elia B., Semenza E. (1985) Classificazione e nomenclatura dei fenomeni franosi. *Geologia Applicata e Idrogeologia*, **20**, 223-243.
- Catenacci V. (1992) Il dissesto geologico e geoambientale in Italia dal dopoguerra al 1990. *Memorie Descrittive della Carta Geologica d'Italia*, **XLVII**.
- Cinus S., De Muru S., De Riu M., Farris M., Patteri G., Tilocca G., Martelli R. (2005) *Progetto IFFI Regione Sardegna*. Regione Autonoma della Sardegna.
- Corbi I., Guida D., Guida M., Vallario A. (1996) La frana in località Covatta nel bacino del Fiume Biferno (Molise): aspetti geologici e geomeorfologici. Atti del Convegno Internazionale La prevenzione delle catastrofi idrogeologiche: il contributo della ricerca scientifica, 5-7 novembre 1996, Alba (pp. 477-491).
- Crosta G.B., Frattini P. (2000) Rainfall thresholds for triggering soil slips and debris flow. *Proceedings of the 2nd EGS Plinius Conference on Mediterranean Storms, ottobre 2000, Siena* (pp. 463-487).
- Crosta G.B., Dal Negro P (2003) Observation and modelling of soil slip debris flow initiation processe in pyroclastic deposits: the Sarno 1998 event. *Natural Hazards and Earth System Sciences*, **3**, 53-69.
- Cruden D.M. & Varnes D.J. (1996). Landslide types and processes. In: A.K. Turner, R.L. Schuster (eds) *Landslides investigation and mitigation* (Special report 247, pp. 36-75). Transportation Research Board, Washington, D.C.
- Ferretti A., Prati C., Rocca F., Casagli N., Farina P., Young B. (2005) Permanent Scatterers Technology: a powerful state of the art tool for historic and future monitoring of landslides and other terrain instability phenomena. *International Conference on Landslide Risk Management, 18th Annual Vancouver Geotechnical Society Symposium, 31 maggio 3 giugno 2005, Canada.*
- Fumanti F., Rischia I., Trigila A. (2000) *Contributo alla conoscenza degli eventi estremi nel salernitano: "l'alluvione" di Cetara del 24/10/1910*. Rapporto ANPA (non pubblicato).
- Fumanti F., Rischia I., Serva L.; Trigila A., Tranfaglia G., Violante C. (2001) Effetti sul territorio dell'evento meteorico del 7-8 Ottobre 1899 nel salernitano. Atti del convegno Dissesto idrogeologico: inventario e prospettive, Accademia Nazionale dei Lincei, Giugno 2001, Roma.
- Giardino M., Giordan D., Ambrogio S. (2004) G.I.S. technologies for data collection, mamagement and visualization of large slope instabilities: two applicatons in the Western Italian Alps. *Natural Hazards and Hearth System Sciences*, **4**, 197-211.

- Glade T., Guzzettti F., Reichenbach P., Cardinali M., De Vita P. (2000) Regional rainfall and hydrologic thresholds for landslide occurrence. Examples from New Zealand and Central Italy. *Proceedings of the 2nd EGS Plinius Conference on Mediterranean Storms, Siena ottobre 2000, pp. 489-506.*
- Govi M., Mortara G., Sorzana P.F (1985) Eventi idrologici e frane. *Geologia Applicata e Idrogeologia*, **20**(2), 359-374.
- Guadagno F.M., Martino S., Scarascia Mugnozza G. (2003) Influence of man-made cuts on the stability of pyroclastic covers (Campania, southern Italy): a numerical modelling approach. *Environmental Geology*, **43**, 371-384.
- Guzzetti F. (2000) Landslide fatalities and evaluation of landslide risk in Italy. *Engineering Geology*, **58**(2), 89-107.
- Iadanza C., Trigila A. (2005) *Allegato 5 Standard del POL, editoriali e cartografici del Progetto IFFI (rev. 3.0).* APAT, Roma.
- Iadanza C., Trigila A. (2005) Allegato 6 Specifiche per la realizzazione del Web-GIS del Progetto IFFI e la pubblicazione dei dati sul Portale SINAnet. APAT, Roma.
- Iadanza C., Trigila A., Vittori E., Serva L. (2008) Slope instabilities in coastal areas of Italy. In: C. Violante (ed) *Special publication on Geohazards in Rocky Coasts*, Geological Society, London (in press).
- IAEG International Association Engineering Geology Commission on Landslides (1990) Suggested Nomenclature for Landslides. *IAEG Bulletin*, **41**, 13-16.
- IUGS/WGL International Union of Geological Science Working Group on Landslides (1995) A suggested method for describing the rate of movement of a landslide. *IAEG Bulletin*, **52**, 75-78.
- Schuster R.L., Wieczorek G.F. (2002) Landslide triggers and types. In: J. Rybar, J. Stemberk,
 P. Wagner (eds) Landslides: proceedings of the 1st European conference on landslides in Prague, 24-26 June 2002 (pp. 59-78).
- Sorriso Valvo M. (2003) Attendibilità e verifica nel rilevamento cartografico non automatico. Atti della Prima Conferenza Regionale di Cartografia - La Cartografia per il controllo e la gestione del territorio, 12 - 13 giugno 2003, Lamezia Terme (CZ).
- The European Parliament and the Council of the European Union (2007) *Directive 2007/2/EC establishing an Infrastructure for Spatial Information in the European Community (INSPIRE)*, Brussels.
- Trigila A (ed) (2007) *Rapporto sulle frane in Italia. Il Progetto IFFI Metodologia, risultati e rapporti regionali*, APAT, Roma, 681 pp. (in Italian)

- Trigila A, Iadanza C (2008) Dissemination of landslide information via the Internet. *Geoinformatica Special Issue: Geology and Info. Tech.* (in press).
- Trigila A., Iadanza C. (2008) Progetto IFFI: Inventario dei Fenomeni Franosi d'Italia (Indicatore A11.009). In: APAT, *Annuario dei dati ambientali* – Edizione 2008.
- Trigila A., Iadanza C., Spizzichino D. (2008) IFFI Project (Italian Landslide Inventory) and risk assessment. *Proceedings of the First World Landslide Forum, Tokyo, 18-21 November 2008* (in press).
- Vallario A. (1992) Frane e territorio. Le frane nell'evoluzione dei versanti e nell'uso del territorio. Liguori Ed., Napoli.
- Varnes D.J. (1978) Slope movements types and processes. In: R. L. Schuster, R. J. Krizek (eds) Landslides: Analysis and Control (Special Report 176, pp. 11-33). Transportation Research Board, National Academy of Science, Washington.
- Villani G. (1280? 1348...) Cronica Fiorentina. Manoscritto del XIV sec., lib. XI, capitolo 26.
- Vittori E., Fumanti F., Ligato D., Trigila A. (2000) Relazione Tecnica relativa ai sopralluoghi nell'area colpita dalla crisi idrogeologica dei giorni 15-16 dicembre 1999 nella Valle Caudina, Comuni di Cervinara e S. Martino Valle Caudina (AV). Rapporto ANPA (non pubblicato).
- WP/WLI International Geotechnical Societies UNESCO Working Party on World Landslide Inventory (1990) A suggested method for reporting a landslide. *IAEG Bulletin*, **41**, 5-12.
- WP/WLI International Geotechnical Societies UNESCO Working Party on World Landslide Inventory (1991) A suggested method for a landslide summary. *IAEG Bulletin*, 43, 101-110.
- WP/WLI International Geotechnical Societies UNESCO Working Party on World Landslide Inventory (1993a) A suggested method for describing the activity of a landslide. *IAEG Bulletin*, 47, 53-57.
- WP/WLI International Geotechnical Societies UNESCO Working Party on World Landslide Inventory (1993b) *Multilingual Landslide Glossary*. Bitech Publisher, Richmond, British Columbia, Canada, 59 pp.
- WP/WLI International Geotechnical Societies UNESCO Working Party on World Landslide Inventory (1994) A suggested method for reporting landslide causes. *IAEG Bulletin*, **50**, 71-74.

ANNEX 1

PROGE	тто	iani i	Department of Natio	of Council of Ministers nal Technical Services logical Survey	Chiessi V., De Ramasco M., R Medified from: Guida	Nardo M.T., Ercolani edini M., Venditti A. Tr al consimento dei fenomeni fras	L., Gasparo F., Guzzett ansloted by: Trigila A. & ladanza osr ed alla loro archiviazione. AMAN	ti M., Bertolini G., Ceccone G., ti F., Landrini C., Martini M. G., a C. (2007). T. M. CASAGLI N. CATANI F., D'OREFICE M.		
*Alphanume				La	ndslide ID	6) - Miscell VII Serv Geol d'IL,	Roma			
				GENERALI	NFORMATIO	N				
						Location				
*Date of rep	Carrow Control Inc. 1	*Region			*Province					
*Reporter's	Name		*Municipa							
*Dublis in st				sin Authority						
*Public inst Topograph			IGM place Scale		Number	1	Place name			
ropograph	ie mup		OMETRY				SLOPE POSITI	ON		
Crown eleva	tion (m)		Azimuth α (°)			*Crown		*Toe		
Toe elevation			Total area A (r	n²)		0	Ridge Upper	0		
Horizontal le			Length La (m)			0	Middle	Ö		
			placed material V _f (m ce of rupture D _r (m)	1°)	0	Lower	0			
Slope aligie	2()		Depth of Suna		DLOGY	,	Flood plain	,		
*Geologic u	nit 1	2		Geologic unit 2				Lithology		
Description 1 Discontinuity 1: dip direction/ dip Discontinuity 2:				Description 2	•			O limestone Travertine marl limestones-marl flysch Sandstone, arenaceous flysch Sandstone, arenaceous flysch acid extrusive rock		
1 2 Rock mass structure 1 2 'Geotechnic			al properties		nto the slope (anac relative to the slop					
OO massive OO rock			ai properties	OO obliquely	(orthoclinal)	OO acid intr	rusive rock			
OO stratified OO lapideous rock OO fissile OO weak rock				OO downslo	(plagioclinal) pe (cataclinal)	OO basic intrusive rock OO metamorphic rock weakly foliated				
OO moderately jointed OO fractured OO grained soil					pe stepper than slo out of the slope					
OO schistose OO dense graine			O dense grained		OO parallel t	to slope	OO sedime	OO sedimentary siliceous rock		
OO vacuolar OO chaotic			D loose grained s D cohesive soil	SOII	1 2 Wea OO fresh	thering	OO congion OO debris	nerate or breccia		
	nt spacing		 firm cohesive s soft cohesive s 		OO slightly	weathered tely weathered	OO gravel	OO gravel OO sand		
OO wide (60cm - 2m) OO org			O organic soil	-01	OO higtly w	eathered	OO silt			
OO moderat OO close (6			Complex unit Complex unit	s	Notes	tely weathered	OO clay OO mixed s	ioil		
OO very clos		00) mélange				OO made g	round		
O urban areas	O Annual crops		*LAND COVE		rsely vegetated ar	eas O N	*SLOPE A			
O mineral extract sites		s		ice woodland O bus	sh	O NE		SW ONW		
O arable land	O riparian veget			M.		SIFICATION				
	ficial water	*1°liv	1 2 *Type	of movement O			fmovement	1 2 Material		
D absent		0	O O fall			OO extremely slow		OO rock		
☐ stagnant ☐ diffuse rur	off	2	O O topple O O rotationa	l elida		OO very slow (< 5 OO slow (< 5*10 ⁻⁶		OO debris OO earth		
	人人人人人人人人人人	•	O O translatio			OO moderate (< 5		1 2 Water content		
Springs	Groundwater	0	O O lateral sp	oread		OO rapid (< 5*10		OO dry		
O absent O diffuse	O absent	00	O O slow earl	per per la constante de la const		OO very rapid (<		OO moist		
O local	O unconfined O confined	0	O O rapid del O O sinkhole	DRS NOW		OO extremely rap	id (> 5 m/s)	OO wet OO very wet		
N° NON	Depth (m)	0		landslide	٢	Notes:				
	Notes	0		ated gravitational slope d						
		0		ected by numerous rockfa ected by numerous sinkh						
		0	the second s	ected by numerous shallo	ow lanslides					
	*State	7.	O unclassified	AC.	Distributio			Style		
O active		O stabil		relict O moving			O single	Style		
O O reactive O suspen	ded	O artific stabili O abano	zed doned	O retrogress O widening O enlarging	O dim O cor			multiple successive		
*METHOD L	ISED TO DETERMI			interpretation °		interpretation: f. table volo_aer)				
	VEMENT AND STA		I monitoring	hive data	Strip number	uer)				
				inte uald	Photo numbe	r				
*DATE OF MO				TATE OF ACTIVITY						
	ACTIVATIO		RMINED		DAT	ING OF MOST SIG	SNIFICANT EVENT			
				Certain data				Source		
				Uncertain data Year	min	max	newspapers publications	 remote images historical documents 		
				Manth		-				
				Month Day			witnesses	 lichenometry dendrochronology 		
				Time	No.		□ archives	□ radiometric methods		
				Radiometric	Years Before Present.	e precision	mapping	□ others		
				age		±				

	Ground				USES		eomorpho	logical			
□ plastic weak materia		l jointed or fissured i	naterial		□ tectonic uplift	ಿ		glacial erosion of the s	lope toe		
sensitive material	E	adversely oriented	mass discontinu		volcanic uplift			erosion of the lateral m	nargins		
collapsible material weathered material		adversely oriented structural discor contrast in permeability			glacial rebound fluvial erosion o	f the slone toe	0	subterranean erosion, deposition loading of the	piping he slope or	its crest	
3 sheared material		contrast in stiffness			wave erosion of	the slope toe	0	vegetation removal	na slope or	no crest	
		Physical					Man-ma	ade			
intense, short period		freeze and thaw we	athering		□ excavation of th			water leakage from		0000	
prolonged high preci prolonged high preci prolonged high precision prolonged high prolonged high precision prolonged high prolonged high prolon					Icading of the slope or its crest drawdown of reservoirs			vegetation removal (deforestation)			
thawing of permafros					I reservoir level r			mining and quarryin	g (open pit	s)	
freezing spring water i earthquake				irrigation			mining and quarrying (underground gall				
rapid drawdown		l volcanic eruption I breaching of natura	u dam		crop types and detective mainter			creation of dumps o artificial vibration	f very loose	e waste	
		i broadning of mature	the second s	(X) predispo	sing (■) trigg		Systems				
			noter	the second s	ORY SIGNS	ernig					
🛙 fissures, cracks	~~~~~	D reverse	aradients	<u> </u>	D tilting poles of	rtrées	<u> </u>	J change in water fl	ow from s	sofinas	
I trenches, twin cre	sis	🗆 settleme	excerces a	,,,,,,,,,,,,,,,,,,,,,,,,,,,,,,,,,,,,,,,	D appearance	×××××××××××		Change in well wa	C C C C C C C C C C C C C C C C C C C	~~~~	
Iocalised falls	5555555		n structures	disappearance of springs			~~~~	water under pressure in soil			
	xxxxxxx	~~~~~~~		~~~~~~	aaaaaaaa		入入入入入		メメメメス	2555	
	<u> </u>	. di cleaking	of structures	,,,,,,,,,,,	C Li disappearant	e of water cours	es	underground nois	esso	5555	
				MAGE				n.d. (not determ	nined)		
Type of damage	C direct	C collapse into i	eservoir	I water course	blockage 🖓 bl	ockage and land	slide dam	break artific	ial dam br	reak	
Persons 🗆	□ deaths n	0.	🗆 injurie	es no.	🖾 evacu	ated no.	333-9	🗆 at risk no.	3333	3333	
Buildings	D private n	0,000000	D public	no	C private	e at risk no.	2222	Dublic at risk	no.222	2222	
Cost (€.)	Assets	min	anna	Activities	mini	ann	Total	aaaaa	and	2222	
003110.01111		<u></u>	22222222					11111111111	22222	Love	
Irban contra-	Leve	the second s	vice structure	Level	Cultural herita	70	Level	Roade		Leve	
Urban centres			vice structure	es 🗌		9e		Roads			
major urban centre		hospital			monuments	a triangle to a state	-	motorways		-	
minor urban centre		barracks			historical-archite	ectural neritage	-	state highways		-	
rural centre		school			museums		-	provincial highwa	-	-	
scattered houses		library	Industry the second		works of art			municipal highwa	iys	-	
Economic activitie	s [15	Service infrast	ructures		others		-	
commercial centre		church			water pipelines		-	Remedial works			
craft trade centre		sports facil	ties		sewers		-	river training		-	
manufacturing facto	ry	cemetery			power lines			slope consolidation	on	_	
chemical plant	-	power station			phone lines			protection works		-	
mining and quarryin	y	port			gas pipelines		-			_	
livestock centre		bridge or vi	aduct		oil pipelines		-	Water co	ourse		
Farm land			tunnel		canals		-	Name			
arable	and i	penstock			cable ways		-				
arable land with tree	es	railway stat	ion		Railways						
specialised crops			river basin		high speed						
pasture or meadow		100 100 100 100 100 100 100 100 100 100	dam		2 or more track	\$		Damage: O pote	ential		
woodland		incinerator		1 track			O devi				
forestation	0.0	disposal an		Urban network		_	O partial obstruction				
		water treat	1 A 41 / A 4 3 3 5 1 / L		Railways (uncla	Contract and the second s			obstructi	ion	
Level of damage:			rance); M =	moderate (fun	ctional); G = seri						
	UDIES/INVE	STIGATIONS				REMEDIAL	MEASU				
Technical reports				Earthworks		Drainage	<u></u>	Hydraulic-fo	restry wor	KS	
site investigation rep geological report		preliminary design final/construction		profiling, te reduction d		drainage trer		grassing preforestation	003333	3333	
Investigations and me				☐ increase o	2222222222	D drainage wel	~~~~~	D selective d		1 222	
geognostic borehole		I inclinometers	******	D barring do		I sub-horizonta		II wicker wor			
geotechnical lab test		C piezometers	2333333	Supports	222222222222	🗆 drainage tun	a na na na na	CCC D weirs CC	3333-	3333	
hydrogeological inve		🗆 fissure gauges	amm	O gabions	XXXXXXXXXX	Protection	222222	Triver bank		2222	
geoelectrical investig		extensometers	SSSSSSS	D walls	SSSSSSSSS	D mesh	555555	Reinforceme		5555	
ground level seismic down-hole seismic		 inclinometer settlement gauge 	333333	D bulkheads	33333333	Shotcrete	ankments	□ dowels-bo		3333	
Cross-hole seismic		micro-seismic me		C reinforced	earth 2000	B rock fall trend		□ strapping	22222	2222	
D penetrometer		topographical mo		Damage miti		C rock fall struc	tures	D injection/je	t grouting	5555	
🗆 pressure gauge	33355555	C hydro-meteorolog	ical monitoring	Consolidati		- evacuation	<u>}}</u>	B micro-piles	3333	3343	
🗆 crack gauge	attatatata a	Dothers	attatata	demolition	22222222222	🗆 alarm system	00000	D heat, chen	nical, electr	ical	
and the second s	<u> </u>		CHINES CONTROL			HILL BALLER		treatment	AND -	XXX	
Cost of investiga		******	1888888	Planned of works	cost performed(€)	8333333	Actual	cost ks performed (€	33333	333	
already nerform		ON		OI WOIKS		IONAL LEGIS			-		
		Geological Ma	p Law 26	7/98 emergency			andscape P				
DO	10	O YES		7/98 urgent mea				ritorial coordination pla	ns		
DO Archive		10000000	1111114-08107/028	e sense e s a nces e s							
DO Archive AVI archives Others		O NO		7/98 PSAI	g layouts Law 183/89		aw 365/00	Instructions (Civil Defe	nce) – No	0	
Archive AVI archives Others SCAI archives		Color Parks and a second second		lasin Planning La			aw 365/00 Others				
DO Archive AVI archives Others	lves	O Not covered			GRAPHY						
DO Archives AVI archives Others SCAI archives DPC surveys archi	lves	Color Parks and a second second		BIBLIO			nort	Dublicher /	vol.	pag	
DO Archives AVI archives Others SCAI archives DPC surveys archi	lves	Color Parks and a second second	Title	BIBLIO	Magazin	ne / Book / Re	por	Publisher /	101.		
Archive AVI archives Others SCAI archives DPC surveys archive SGN works archive	ives es	Color Parks and a second second		BIBLIO	Magazii	ne / Book / Re	port	Body	101.		
Archive AVI archives Others SCAI archives DPC surveys archive SGN works archive	ives es	Color Parks and a second second		BIBLIO	Magazii	ne / Book / Re	port		101.		
Archive AVI archives Others SCAI archives DPC surveys archive SGN works archive	ives es	Color Parks and a second second		BIBLIO	Magaziı	ne / Book / Re	port				
Archive AVI archives Others SCAI archives DPC surveys archive SGN works archive	ives es	Color Parks and a second second		BIBLIO	Magazii	ne / Book / Re	port				
Archives AVI archives Others CAVI archives CAVI archives DPC surveys archives SGN works archive Authors	ives es	Color Parks and a second second		BIBLIO	Magazii	ne / Book / Re					
Archive AVI archives Others SCAI archives DPC surveys archive SGN works archive	ives es	Color Parks and a second second		BIBLIO	Magazi	ne / Book / Re					
DO Archive Sthers SCAI archives DPC surveys archive SGN works archive Authors	ives es	Color States and the second second second		BIBLIO	Magazin	ne / Book / Re					
Avchives AVI archives Others SCAI archives DPC surveys archives SGN works archiver Authors	ives es	Color States and the second second second		BIBLIO	Magazin	ne / Book / Re					
DO Archive Sthers SCAI archives DPC surveys archive SGN works archive Authors	ives es	Color States and the second second second		BIBLIO	Magazin	ne / Book / Re					





RAPPORTI 83 / 2008