


Bournemouth's Listed Buildings






The Echo Building, Richmond Hill

NTRODUCTION

The majority of historic buildings within the Borough



Water Tower in Palmeston Road

Front Cover from: Top left corner, K6 on the Central Station Platform. Below, Riverside Cottage, Wick Lane. Top middle, Clock Tower on the Public Library and College. Top right, Royal Arcade, Boscombe. Below, 102 - 103 Manor Farm Road. Bottom left, St. Clement's Church. Above, 83 - 101 Dalkeith Buildings. Middle bottom, 443 - 451 Christchurch Road. Above, Former Fire Station. Bottom right, Southbourne Water Tower. date from the Victorian and Edwardian eras, although there are a few of 18th century origin and even earlier. The special architectural or historic interest of some of the buildings in Bournemouth has been recognised as an important national asset and they have been listed. Listed building status ensures that these buildings are legally protected against unauthorised demolition, alteration or extension and that their character and setting is preserved for future generations. This leaflet aims to give a brief explanation of how this legislation affects the owners/occupiers of listed buildings.

What is a Listed Building?

A listed building is one that is included in the Statutory List of Buildings of Special Architectural or Historic Interest. This list is compiled or approved by the Secretary of State. The concept of listed buildings was introduced by the Town and Country Planning Act 1947. Control of works in respect of listed buildings is contained in the Planning (Listed Buildings and Conservation Areas) Act 1990. Historic buildings are listed by English Heritage and are classified into three grades - Grade I, II* or II depending on their importance.

How are they selected?

Buildings are selected for inclusion on the list according to criteria such as their architectural interest, historic interest, close historical association and group value. For full details please refer to 'Principles of Selection for Listing Buildings' produced by the Department for Culture, Media and Sport (dcms). Age and rarity are relevant considerations and buildings on the list will include:

- All buildings before 1700 that contain a significant proportion of their original fabric;
- Most buildings from 1700 to 1840;
- Selected buildings after 1840 due to the increased numbers built and surviving today.
- Buildings less than 30 years old if they are of outstanding quality and under threat.

For advice on how to get a building listed you are advised to contact English Heritage.

How are they graded?

Historic buildings are a finite resource; once a particular building is lost, it cannot be replaced. Listed buildings make an important contribution to the character of an area either in isolation or as part of a group. They are of intrinsic architectural or historic interest, and are graded according to their relative importance: Grade I, II* or II. Grade I and II* include buildings of outstanding architectural or historic interest and of great importance to the nation's built heritage. Grade II identifies buildings of special interest.

Some churches in Bournemouth on older lists were designated under an ecclesiastical system as Grade A, B or C. In recent years, however, English Heritage have reassessed all churches within the Borough that were classified under this old system and have regraded them as Grade I, II* or II to accord with the majority of other listed buildings.

What does the listing cover?

The listing covers the entire building both internally and externally. It also extends to include any object or structure which is fixed to the building, or is within its curtilage and forms part of the land and has done so since before July 1948.

How many does Bournemouth have?

Bournemouth has approximately 239 listed structures. The nature of these within the Borough is very diverse and includes water towers, telephone kiosks, gas lamps, railings; and a wide variety of commercial, public, industrial and agricultural buildings.

From the list: three buildings are classified as being Grade I; eight are Grade II*; the remaining buildings being Grade II listed.

Is my building listed?

An alphabetical list of all the listed buildings in Bournemouth, along with their date and grade, is included with this booklet.

How are the owners/occupiers affected.

The use of listed buildings in Bournemouth varies considerably and includes public buildings such as a museum and library in addition to ecclesiastical, residential, hotel and commercial.

Owning and/or occupying a listed building brings with it certain responsibilities and as a result there are increased restrictions on development. No work should be carried out to a listed building (either externally or internally) in any way which would affect its character as a building of special architectural or historic interest without first obtaining Listed Building Consent from the Local Planning Authority. This consent, which is quite separate from any planning permission that may additionally be required, broadly includes the following works:

- Extensions and additions to the building
- External alterations such as the replacement or alteration of windows, doors and roof coverings
- Application of coatings or cladding to walls;
- External painting; particularly previously unpainted surfaces and in other circumstances where the new colour would affect the character of the building;
- The removal or alteration of objects attached to the building, or the addition of any objects which may affect the appearance of the building, i.e. signs, meter boxes, satellite dishes, drain pipes, garden ornaments etc.
- The demolition (totally or partly) of any part or feature of the building, whether external or internal;
- Internal alterations to any part of the building where its character may be affected (in some circumstances this could include painting or removal of wall paper).

It is important to note that there is a legal requirement to obtain Listed Building Consent before carrying out the works mentioned above. However, this list is not exhaustive.

It is a criminal offence to undertake unauthorised work to a listed building and you maybe liable to prosecution. You may also be required to make good any damage and to reinstate the building to its former condition at your own expense.

If you are not certain whether the work you propose requires listed building consent you are advised to contact the Local Planning Authority in writing including full details of your proposal. We will aim to provide you with advice and an informal opinion based on the information that you supply.

All applications to the Council for listed building consent will be carefully considered, taking into account the scale, design and choice of materials proposed before granting, or refusing consent.

The listing may also restrict works to other buildings, structures or objects, within the same grounds as the main building. This is because any object or structure within the curtilage of a Listed Building is also deemed to be listed if erected before 1948 and the same controls and restrictions apply. Listed Building Consent may therefore be required to carry out works to outhouses, garden walls or gates.

Curtilage of a Listed Building

 A freestanding building or object erected or placed after June 1948 is not treated as a listed building, unless individually listed in its own right.

 A freestanding object or building is treated as listed if positioned / erected before 1st July 1948.

(iii) Any extension or fixture to a listed building whenever added will also be treated as listed.

 (iv) A terrace of dwellings in separate ownership / occupation at time of listing: although attached, the other dwellings are not listed merely by virtue of being attached to the listed building.



(iii)



(iv)



(v) Boundary walls and gates are treated in the same way as buildings / objects.
 (See (ii) above)



Repairs

The Council is keen to encourage the proper and regular maintenance of listed buildings. Listed Building Consent is not usually required for straight forward repairs using traditional materials and techniques appropriate to the building. However, it is recommended that owners inform their local planning authority that they intend to carry out such repairs. It is noted that where repairs involve alterations which would affect the character of the listed building, consent is required. It is recommended that owners inform the Local Planning Authority that they intend to carry out repairs prior to undertaking such works.

It must be emphasised that replacement materials should match exactly the original existing materials and be applied in the correct way. For example: repairs to natural slate roofs must use only natural slate to match the existing; repairs to windows and doors must follow exactly the detailing of the originals; brickwork should be repaired using traditional pointing and jointing to match the original, and replacement bricks should match the original; for example, handmade bricks.

The list description

The description of the building which appears in the list includes any special features identified at the time of the inspection. However, the descriptions were only originally intended to identify the individual buildings and they are not a comprehensive record of all the features of importance. The amount of information given in descriptions varies considerably and other features of importance any come to light after the building's inclusion in the list.

The name, address and grade of each building in the Statutory List is followed by a general description which may mention special features of interest; however, the entire building is protected, regardless of whether features are mentioned or not.

A copy of the statutory list for the Borough is held at planning reception and is available for public inspection.

(v)

Bournemouth's Listed Buildings

Road and building name	Listing Date	Grade
A Albert Road D 16, former Theatre Royal D The Presbytery of The Sacred Heart D Roman Catholic Church of The Sacred Heart	01 August 1974 01 August 1974 01 August 1974	
Alum Chine Road • Westbourne Library	27 February 1976	II
 Alumhurst Road Herbert Hospital & Summerhouse 49, Lodge to Herbert Hospital 92, The Old Lodge Branksome Dene (now known as 106-128 Zetland Court) 	27 February 1976 27 February 1976 14 September 1984 17 January 1971	
В		
Bath Road D Royal Bath Hotel	01 August 1974	II
Beacon Road Highcliff Houses	01 August 1974	II
Beechwood AvenueShelley Manor Theatre	24 August 1999	II
Benellen Avenue 1, Tower Gates	27 February 1976	II
Bennett RoadChurch of St Andrew, Malmesbury Park	27 February 1976	II
Bodorgan Road23, Saint Cross	01 August 1974	II
Boscombe Pier Neck or entrance building 	08 December 2004	II
Bourne Avenue Royal National hospital and chest clinic (see entry un Royal National hospital Chapel (see entry under St St Richmond Hill United Reformed Church & Sunday Schools Bournemouth Town Hall	ephen's Road)	d)
Braidley Road D 20, Ouplaymoor	01 August 1974	II
Brecon Close • Water Lane Farm	27 February 1976	II
Broadway Lane 209, The Manse 228, The Shack	27 February 1976 05 May 1952	

Bury LaneMuccleshell Farmhouse (see entry under Throop Road)



Roman Catholic Church of The Sacred Heart Albert Road



Westbourne Library Alum Chine Road



Royal Bath Hotel Bath Road



Bournemouth Town Hall Bourne Avenue



Saint Cross 23 Bodorgan Road

	Road and building name	Listing Date	Grade	
	C Castlemain Avenue D Church of All Saints	27 February 1976	11	
Church of The Annunciation, Charminster Road	Cavendish Road Dean Park Cricket Pavilion	12 December 1990	II	
	Charminster Road Church of St Alban Church of The Annunciation	27 February 1976 27 February 1976	* *	
	Chaseside Littledown House (see entry under Holdenhurst Road	d)		
Natural Science Society 39 Christchurch Road	 Christchurch Road College and Public Library 39, Natural Science Society 45a, Church of Christ Scientist 62, Chine Pines (now known as King Edward Court) 443 - 451 Church of St John The Evangelist 	19 December 1973 27 February 1976 14 July 1999 01 July 1974 01 June 1994 27 February 1976	 *	
	 506 562 - 566, Royal Arcade (1 - 32) 568 - 578 (even), Boscombe Hippodrome 755, Portman Lodge Corpus Christi Roman Catholic Church Church of St James, Pokesdown Churchyard of St James, Walcott's tomb 	31 August 1988 27 February 1976 01 May 1994 27 February 1976 27 February 1976 27 February 1976 27 February 1976		
Walcott's Tomb Churchyard of St James Christchurch Road	Church Lane Holdenhurst, 21, 21a & 22 (see entry under Holdenh Church Road	-		
	Church of St Katharine	27 February 1976	II	
	Columbia Road 74, Lollipop Farmhouse	15 November 1974	Ш	
	Commercial Road 152 -154, Branksome Arms	14 September 1984	II	
STS CONTRACTOR	D Derby Road			
Branksome Arms	26, Langtry Manor Hotel	05 January 1976	II	
Commercial Road	 Douglas Mews 30 - 40, Stourfield House stairs (see entry under Southbourne Road) 			
	 Durley Road 3, Washington Hotel 5, Durley Court 	01 August 1974 01 August 1974	 	
	E East Howe Lane D The Thatched House D 119 & 121, Primrose Cottages	05 May 1952 27 February 1976	 	
The Thatched House East Howe Lane	Exeter Road St Andrew's United Reformed Church Royal Exeter Hotel 	01 August 1974 05 May 1952	 	

Road and building name	Listing Date	Grade
Brookside & Brookside Cottage	01 August 1974	Ш
F		
Florence Road		
Church of St Andrew	27 February 1976	II
G		
Gervis Place		
Dingles		
(south frontage of premises at 14-24 Old Christchurch Rd) Gervis Hall	01 August 1974 01 August 1974	
13 - 17, Westover Mansions and shops	01 August 1974	II.
Gervis Road		
18, Ascham House	01 August 1974	П
24, Woodcote	01 August 1974	II
9, Earls Court	31 January 1975	11
Church of St Swithun	01 August 1974	
 St Swithun's Church Hall 51, rear wing of Gresham Court Hotel (see entry und 	01 August 1974	II
	er Grove Road)	
Gladstone Road		
68, Former Boscombe, British and Foreign School	25 July 2008	II
Gloucester Road		
East Cemetery Chapels	26 February 1982	II
Grove Road		
4, Gresham Court Hotel (includes 51, Gervis Road)	01 August 1974	II
Н		
Hinton Road		
Church of St Peter	05 May 1952	I
Church of St Peter, Lychgate	01 August 1974	11
Church of St Peter, Churchyard Cross	01 August 1974	
Church of St Peter, Chapel of the Resurrection	01 August 1974	
 Church of St Peter, tombs of Tregonwell, Shelley etc. Church of St Peter, gabled tomb chests 	01 August 1974 01 August 1974	
Church of St Feter, gabled tomb cliests	of August 1774	
Holdenhurst Road28 - 36, former Fire Station	10 November 1987	Ш
East Cliff United Reformed Church	TO NOVEITIDEL 1907	11
(including attached Sunday School/Lecture Hall)	10 November 1987	П
Central Railway Station	01 August 1974	Ш
Central Station K4 telephone kiosk 28421		
Central Station K4 telephone kiosk 28412	20 April 1988	
	-	
224, formerly Kosher Butcher's Shop	20 April 1988	
224, formerly Kosher Butcher's ShopGentlemen's Public Convenience, adj 317	20 April 1988 20 April 1988 27 February 1976 14 September 1984	Ш
	20 April 1988 20 April 1988 27 February 1976	
 Gentlemen's Public Convenience, adj 317 Church of St Mary Littledown House (see Chaseside) 	20 April 1988 20 April 1988 27 February 1976 14 September 1984	
Gentlemen's Public Convenience, adj 317Church of St Mary	20 April 1988 20 April 1988 27 February 1976 14 September 1984 14 December 1995	
 Gentlemen's Public Convenience, adj 317 Church of St Mary Littledown House (see Chaseside) 	20 April 1988 20 April 1988 27 February 1976 14 September 1984 14 December 1995 05 May 1952	
 Gentlemen's Public Convenience, adj 317 Church of St Mary Littledown House (see Chaseside) Littledown Lodge (see Littledown Drive) 	20 April 1988 20 April 1988 27 February 1976 14 September 1984 14 December 1995 05 May 1952	
 Gentlemen's Public Convenience, adj 317 Church of St Mary Littledown House (see Chaseside) Littledown Lodge (see Littledown Drive) Holdenhurst Village Village School Schoolhouse 	20 April 1988 20 April 1988 27 February 1976 14 September 1984 14 December 1995 05 May 1952 27 February 1976	
 Gentlemen's Public Convenience, adj 317 Church of St Mary Littledown House (see Chaseside) Littledown Lodge (see Littledown Drive) Holdenhurst Village Village School	20 April 1988 20 April 1988 27 February 1976 14 September 1984 14 December 1995 05 May 1952 27 February 1976 27 February 1976	
 Gentlemen's Public Convenience, adj 317 Church of St Mary Littledown House (see Chaseside) Littledown Lodge (see Littledown Drive) Holdenhurst Village Village School Schoolhouse Magdalen Cottage (see Sterte Lane) 16, New House 	20 April 1988 20 April 1988 27 February 1976 14 September 1984 14 December 1995 05 May 1952 27 February 1976 27 February 1976 27 February 1976	
 Gentlemen's Public Convenience, adj 317 Church of St Mary Littledown House (see Chaseside) Littledown Lodge (see Littledown Drive) Holdenhurst Village Village School Schoolhouse Magdalen Cottage (see Sterte Lane) 16, New House 17, Old House 	20 April 1988 20 April 1988 27 February 1976 14 September 1984 14 December 1995 05 May 1952 27 February 1976 27 February 1976 27 February 1976 12 February 1970 05 May 1952 05 May 1952	
 Gentlemen's Public Convenience, adj 317 Church of St Mary Littledown House (see Chaseside) Littledown Lodge (see Littledown Drive) Holdenhurst Village Village School Schoolhouse Magdalen Cottage (see Sterte Lane) 16, New House 17, Old House 20, Holly Hurst 	20 April 1988 20 April 1988 27 February 1976 14 September 1984 14 December 1995 05 May 1952 27 February 1976 27 February 1976 27 February 1976 12 February 1970 05 May 1952 05 May 1952 27 February 1976	
 Gentlemen's Public Convenience, adj 317 Church of St Mary Littledown House (see Chaseside) Littledown Lodge (see Littledown Drive) Holdenhurst Village Village School Schoolhouse Magdalen Cottage (see Sterte Lane) 16, New House 17, Old House 	20 April 1988 20 April 1988 27 February 1976 14 September 1984 14 December 1995 05 May 1952 27 February 1976 27 February 1976 27 February 1976 12 February 1970 05 May 1952 05 May 1952	



Dingles, Gervis Place



St Peter's Church Hinton Road



16 Holdenhurst Village



Gerald Peel's Headstone Church of St John Holdenhurst Village



Gas Street Lamp Holdenhurst Village



Lady Wimborne Cottages 102 & 103 Manor Farm Road



Pillarbox Meyrick Road



San Remo Towers Michelgrove Road/ Sea Road


Road and building name Churchyard of St John, three tombstones 14, former Post Office (now known as Old Blacksmiths)	Listing Date 27 February 1976 27 February 1976	Grade II II
 Holdenhurst Village/Throop 28 individual gas street lamps 	25 November 1994	II
 Iford Lane Pumping Station at The Old Water Works (now a part of 1-7 River Park) Superintendent's House at The Old Water Works (now a part of 1-7 River Park) 	17 January 1974 17 January 1974	
К		
<pre>Ken Road</pre>	12 July 1974	II
Knole RoadThe Knole (now Freemasons' Hall)	27 February 1976	II
L		

Littledown Drive

Littledown Lodge (see entry under Holdenhurst Road)

M		
Mallard Road		
Yellow Bus Depot, adj 16	17 August 1999	
Manor Farm Road		
1, Kinson Vicarage (see entry under 51 Millhams La		
102 & 103, Lady Wimborne Cottages	27 February 1976	II
Manor Farmhouse	05 May 1952	II
Manor Farmhouse gate piers and wall	27 February 1976	I
McWilliam Road		
1, Moorside Cottage	27 February 1976	I
Meyrick Road	00 5-6	
 Penfold Pillarbox at junction with Grove Road 4 individual K6 telephone kiosks outside Library 	09 February 1988 28 July 1988	
Michelgrove Road San Remo Towers (see entry under Sea Road)		
Millhams Lane/Road		
Pelhams Community Centre	31 January 1975	I
Wall to Pelhams Community Centre	31 January 1975	i
51, Kinson Vicarage (see 1, Manor Farm Road)	27 February 1976	i
Church of St Andrew	05 May 1952	İ
Church of St Andrew, John Weare monument	24 January 1984	I
Church of St Andrew, Jane & William Oakley monume	ent 24 January 1984	I
Muscliff Lane		
Muscliff House, (now known as Muscliff Farmhouse)	05 May 1952	I
Throop United Reformed Church & Sunday School	27 February 1976	i
Throop United Reformed Church graveyard wall		
and entrances	27 February 1976	I
	-	

Road and building name	Listing Date	Grade
Ν		
Norwich Road 11 & 13, Hill View Lodge	01 August 1974	П
0		
Old Bridge Road Iford Bridge & Causeway	05 May 1952	П
 Old Christchurch Road 1 - 5 (odd), National Westminster Bank Bournemouth Arcade 1 - 23a & 28 45 & 47, Lloyd's Bank 49 - 51, Royal Bank of Scotland 83 - 103 (odd), Dalkeith Buildings (103 listed and included with listed terrace 17 July 2010) 	01 August 1974 01 August 1974 01 August 1974 01 August 1974 14 September 1984 2001)	
Owls Road 9, Burlington (now Burlington Mansions) 	27 February 1976	II
Ρ		
Palmerston Road		
58 - 62, Water Tower	27 February 1976	II
Parkwood Road13, former Boscombe Convent	27 February 1976	II
 Poole Hill 2 & 4, Pars Corner 6 - 34 (even) 1 - 3 (odd), Corner House Hotel 5 - 11 (odd) (includes 39 - 41, West Hill Road) 13 - 31 (odd), Pembroke Hotel 39 41 - 45 (odd), former Bournemouth School of Art (includes 17 - 21, West Hill Road) 	01 August 1974 01 August 1974 14 September 1984 01 August 1974 01 August 1974 01 August 1974 27 February 1976	
Poole Lane 280 - 286 (even), Lady Wimborne Cottages 310 & 312, Lady Wimborne Cottages	27 February 1976 22 March 1971	
 Poole Road Church of St Michael & Tower Church of St Michael, Church Hall Bourne Hall, former hotel annexe West Cliff Baptist Church, School & Hall Westbourne Arcade 1 - 23 (odd) & 2 - 24 (even), Nos. 69 & 71 (see entry under Seamoor Road) 40, Grand Cinema 	05 May 1952 27 February 1976 20 December 1973 23 May 1994 27 February 1976 5 October 2000	*
Portarlington Road4, Westover	27 February 1976	II
Post Office RoadHead Post Office, (main facade only)	12 February 1970	II
0		



Lloyds Bank Old Christchurch Road



Corner House Hotel 1-3 Poole Hill



Grand Cinema 40 Poole Road



4 Portarlington Road

	Road and building name	Listing Date	Grade
	R		
III III	Richmond Hill		
THE REAL	38, Constitutional Club	05 May 1952	П
And Person and Persons	48, Norfolk Royale Hotel	12 July 1974	Ш
ffices	▶ 56, Walton House & 58, Salisbury House	01 August 1974	Ш
nd Hill	17 & 19, Echo Office Building	01 June 1994	II
	21, Granville Chambers	01 August 1974	II
	Ringwood Road		
And a	Longham Bridge	05 May 1952	II
A Louisder Labor	Russell-Cotes Road		
	Russell-Cotes Art Gallery & Museum	01 August 1974	*
		-	
	S		
otes Art Museum	St Anthony's Road	40.51 1 4007	
tes Road	11	10 November 1987	
	20	27 February 1976	II
	St Augustin's Road		
S10-16	The Church of St Augustin (see entry under Wimborn	e Road)	
	St Catherine's Road		
) 36a & 38, Sterlings	27 February 1976	Ш
문문문이어서	61, The Briar Patch	27 February 1976	
TOT		27 Tebluary 1970	11
	St Clement's Road		
1 1 1 1 1 1 1 1 1 1 1 1 1 1 1 1 1 1 1	St Clement's Church	05 May 1952	I
ed's Road	St Clement's Churchyard cross	27 February 1976	II
	St Clement's Churchyard four graves	27 February 1976	II
	Vicarage garden walls	27 February 1976	II
	St Clement's School	27 February 1976	II
	St Clement's Schoolhouse & 12a	27 February 1976	
4	House of Bethany	27 February 1976	*
	St Michael's Road		
	6, former Freemasons' Hall	01 August 1974	II
	St Stephen's Bood		
1 1 1 1	St Stephen's Road Church of St Stephen 	05 May 1952	I
	Royal National Hospital and chest clinic	UJ May 1752	1
	(now known as Brompton Court)	01 August 1974	П
A STATEMENT	Royal National Hospital Chapel	-	
A STOR	(now part of Brompton Court)	01 August 1974	II
Tower	St Winifred's Road		
d Road	7	10 November 1987	П
	Sea Road		
	San Remo Towers & retaining walls (see Michelgrove Road	i) 14 July 1999	II
2-0-	Seafield Road		
-291	Water Tower	27 February 1976	II
	Common Dead		
	Seamoor Road) 27 Eobruory 1074	11
Funeral	 29 & 31, Westbourne Arcade (see entry under Poole Road) 2, Pantechnicon (formerly Robshaw Brothers Ltd.) 	27 February 1976 27 February 1976	
ice r Road	4, J. J. Allen Funeral Service	27 February 1976 27 February 1976	
Nodu	,		





Russell-Co Gallery & Russell-Co



7 St Winifr



Water Seafiel



J.J. Allen Serv Seamoo

Road and building name Listing Date Grade	
Southbourne Road Pokesdown United Reformed Church & Sunday School 27 February 1976 II 30-40, Stourfield House staircase & porch	
(now known as Douglas Mews) 27 February 1976 II	
Stafford Road10 November 1987IIThe Courd Stafford29 & 31, The County Court10 November 1987IIThe Cound Stafford	nty Court rd Road
Sterte Lane Magdalen Cottage (see entry under Holdenhurst Village)	
T	
Talbot Avenue	
adj 59, Holdenhurst Parish boundary pier 19 January 1989 II	-
Throop/Holdenhurst Village	100 m
28 individual gas street lamps (see entry under Holdenhurst Village) Threes Bead	
Throop Road Auccleshell Farmhouse (see Bury Lane) 27 February 1976 II Muccleshell	l Farmhouse
 Piggery with curved wall 27 February 1976 Throo 	p Road
Muccleshell Cottages 1 & 2 27 February 1976 II	
Meadow View & Little Mead 27 February 1976 II	
Vine Cottage 27 February 1976 II	
The Malthouse27 February 1976II	
Stour View Cottage 05 May 1952 II	11-
Wall & railings to Stourview27 February 1976IIThroop House05 May 1952II	PART 1
Throop House05 May 1952IIStables & cob wall, west of Throop House27 February 1976II	
 Hicks' Farmhouse Hicks' Farmhouse Hicks' Farmhouse Hicks' Farmhouse 	E.
Three a llaves Catters	ll Cottages
mucciconc	oop Road
River Farmhouse31 January 1975II	
Stables to north east of River Farmhouse 31 January 1975 II	
Throop Flour Mill (Parsons & Sons)19 May 1975II	
U	
Upper Terrace Road 1 - 9 15 January 1990 II	nte
V	
W Almsh Wallisdo	ouses wn Road
Wallisdown Road	
Lulworth, Talbot Village 04 August 1972 II	
St Mark's School, Talbot Village04 August 1972II	
Almshouses & storehouses, Talbot Village 04 August 1972 II	
Rose Cottage, Talbot Village 27 February 1976 II	
 Myrtle Cottage, Talbot Village Pleasant Cottage, Talbot Village 27 February 1976 	
White Farmhouse, Talbot Village 04 August 1972 II	
Storehouses & barn at White Farm, Talbot Village 27 February 1976 II	
28, Talbot Village04 August 1972II	04
38, Talbot Village04 August 1972II	
48, Talbot Village04 August 1972II10, 10, 10, 10, 10, 10, 10, 10, 10, 10,	
58, Talbot Village 04 August 1972 II 27 February 1076 II	THE PARTY
> 88, Talbot Village27 February 1976II> 100, Talbot Village04 August 1972IIRose C	ottage
	Village



Ш

Ш

Ш

Ш

Ш

Ш

Ш

Ш

||*

Ш

Ш

Ш

Ш

Ш

Ш

Ш

Ш

Ш

Ш

Ш

Ш

Ш

Ш

Ш

Ш

Ш

Ш

Ш

Ш

Ш

Ш

Ш

Ш

Ш

Ш

Ш

Road and building name	Listing Date	Grade
X		
Υ		
Yelverton Road 9 (see entry under 16 Albert Road) Granville Chambers (see entry under Richmond Hill)		

Disclaimer: All information is believed to be correct at time of printing - April 2012

Ζ



Granville Chambers Richmond Hill

Contact us

Information contained in this leaflet is intended as a guide only. Legislation, national guidance and the number of listed buildings are constantly being updated and therefore the Council recommends that anyone seeking current advice should contact:

Bournemouth Borough Council Planning & Transport Town Hall Annexe St Stephen's Road Bournemouth BH2 6 EA

Telephone:01202 451323Fax:01202 451005

Email: planning@bournemouth.gov.uk www.bournemouth.gov.uk/planning

First published December 2000 Revised and updated June 2011, February 2012 Updated April 2012



Conservation and Design Planning & Transport Town Hall Annexe St Stephen's Road Bournemouth BH2 6EA

April 2012