Mars Channel Observations 1877-90, Compared with Modern Orbiter Data

Gottfried GERSTBACH, Univ.Prof. Dr.techn.

TU Vienna, Inst. of Geodesy & Geophysics, A-1040 Wien, Gußhausstr.27-29 / 1281 ggerstb@luna.tuwien.ac.at; Homepage: www.g.gerstbach.at

<u>Abstract</u>: The astronomic sensation of 1877, Schiaparelli's *Canali*, were a main research topic for 80 years (in a way they are it now again). Up to Mariner 4 (1965) many institutes believed in melted ice and periodic vegetation along the grey or green linear structures. Mars mapping reached a 2^{nd} summit by *Antoniadi*, whose map 1936 was basis of the US Mariner program. But ~1915 the shift from linear to area drawing caused some quality losses in planetography. In the fifties the *Canali* were mostly interpreted as <u>optical illusions</u> or <u>contrast</u> effects.

The *rivers and tectonics* seen by Orbiters encouraged me to special studies: 60% of Schiaparelli Channels correlate with: <u>Albedo</u> patterns, terrace-shadow structures, broad <u>valley</u> systems (e.g. Valles Marineris) and rows of <u>craters</u> or clouds. Experienced observers know that linear structures can be "seen" even if their elements are below the resolution. Feedback of this fact to space-born Remote Sensing is recommended – for maximal use of the modern planet Orbiters and special studies of geology, dust storms and clouds.

<u>Keywords</u>: Canali, valleys, Valles Marineris, linear structure, optical illusion, resolution; Remote sensing, mapping, albedo, contrast, dust storm, terraces, coast line, geology, Schiaparelli, Lowell, Antoniadi, Mars orbiter.

1. Visual Mars Observations and the Canali (Channels)

Visual terrestrial observations were the basis of Mars research up to 1965 (Mariner 4), and are still of some interest in the present, as I'll show below. After many space probes and in a year of new 'robotic earthlings' the situation is curious:


Our actual interest in the *Red Planet* was founded on telescope sightings of "*Canali*" 125 years ago – and on their misinterpretation by Science-fiction authors: the idea of *Martian Life*. Since 1965 the detection of craters and deserts undermined this idea, and "channels" were explained as optical illusions. Nevertheless –

Astronomy, Geology & SpaceTech are busy to find paleo-water, and many old Canali observations prove to have a real physical basis.

Seen through a large telescope or CCD, Mars is *earth-like* with its polar caps, seasons, and changing coloration. But Orbiters, altimeters and probes form another model: extreme heights and giant canyons, invisible huge volcanoes, strange sediments, ice floods and planetwide dust storms (Fig.1)

dust storms (Fig.1).

First Mars drawings were made by Huygens 1659; a periodic dark structure (Syrtis major) led him to a rotation ~24^h. Cassini detected the polar caps 1666. Precise rotation period and axis (24.0°)



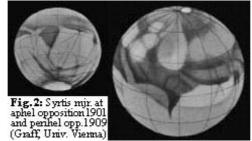
1666. Precise rotation Fig.1: Mars from Earth, 24 June 2001 (21cm telescope, WebCam; Hubble period and axis (24.0°) HST), beginning sand storm in northwest. Right: MOLA Orbiting Laser Altimeter model.

XIII. Astr. Conf. Beograd 2002 **G.Gerstbach:** Mars Channel Observations 1877-90, comp. with modern Orbiter Data

was derived by W. Herschel 1777-83; he also guessed a very thin atmosphere by a star occultation.

Most of the early observers took the dark regions for oceans, and the orange colours for continents. But the astronomers understood that great oceans couldn't exist under a thin atmosphere. In 1860 D. Liais published the idea of dark ocean floors with primitive vegetation.

During the close opposition 1877 Giovanni **Schiaparelli** (1835-1910, Milano) observed thin gray or green lines; some of them joined in a complicated pattern.



Calling them '<u>Canali</u>' (channels) he thought on natural lines or running waters, perhaps with lateral vegetation.



<u>Fig.3:</u> Syrtis mj. photo by 1m mirror resp. Mariner 6. Caused by atmosph. ~5 times less details than visually.

However, the Italian word was mistranslated into 'canals'. That, combined with the lines' straightness, bespoke of artificial structures and created a furor. Speculations conc. the possibility of intelligent life on Mars sprang up in the popular press. Even astronomers felt the pull of that dramatic possibility.




Fig.4: Valles Marineris, a 4000 x 600 km Graben system (10x greater than Gr.Canyon). Right: Tharsis volcanoes, heights 12-20 km [Aarhus 2002]. Inlay: 4 'Canali' (Nizza 1886, telescope 60cm) correspond to Val.Marineris [Gerstbach 2003].

Foremost among these was Percival **Lowell** (1855-1916), who carried matters far beyond Schiaparelli [GSFC 2003]. First an admirer of S. (a famous Mercury observer, too), the rich hobby astronomer then became a serious scientist. 1894 he founded the Lowell Observatory Arizona, where his studies of Mars led him to believe that the lines on the surface were "canals" and therefore intelligent beings may inhabit the planet. His successors researched galaxies, spectroscopy and discovered Pluto.

The *Canali* sensation of 1877 was proved at the next opposition 1879 - and some of them were doubled within the 2 years. *Now*

Schiaparelli also began to speak of possible martian civilisations, of trans-/ regressions (Fig.5) ... and the Channels became a main research topic for 80 years. Up to Explorer Mariner 4 (1965) many institutes believed in ice-water and periodic vegetation along the grey-green or brown linear structures [Bernhard 1962]: "observers now report that they have seen sections near the canals turn blue-green in one season and dark brown in another."

2. Mars Mapping from Antoniadi to the Orbiters

Mars mapping reached a 2nd summit by **E. Antoniadi**, whose map 1936 was basis of the US Mariner program [Blunck 1994]. But when A. and his 'Paris school' ~1915 changed from *linear to area drawing*, this caused (to my opinion) in the first decades some quality losses in Mars Cartography. In the fifties the *Canali* were mostly interpreted as optical illusions or

contrast effects – see [Herrmann 1963]. Below and in [Gerstbach 2003] I show that ca. 60 per



Fig.5: Area map vs line style. Antoniadi 1915 (left: Elysium, Mare Cimmerium) compared with Schiaparelli. Lost of details, espec. if 3times greater telescope is considered.

<u>cent of the Canali</u> have a real physical basis.

Up to Mariner 4 (1965) there was too less prudence to Lowell, Sagan and other "Mars vegetation astronomers" [Raeburn 2000] – but now we overinterprete some spaceborn data: e.g. the fictive "Altimeter model colours" Fig. 1 [MOLA 2003, SUW 2001] – drawn with no respect to albedo or geology [Tanaka 2003]. Most of these models ignore well-known morphology, line patterns or crater genesis.

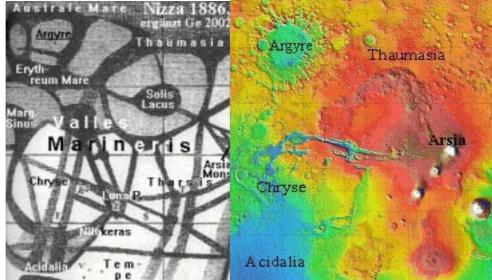
Mars orbiters encouraged me to special studies: ca. 60 % of Schiaparelli Channels correlate with: **Albedo** structures, **terrace-shadow** structures, edges of broad **valley systems** (Mare Sirenum, Valles Marineris etc.), or **rows of craters.** For examples see Figs. 4, 6a/b and 7.

Experienced observers know that linear structures can be "seen" even if all details are *far* below the resolution \rightarrow Just remember when standing on a summit, seeing all narrow roads, trails and brooks – even if they are smaller than visual resolution of 1'. Feedback of this fact to space-born Remote Sensing and to some Astro software is recommended – for maximal use of the modern planet Orbiters...

3. The different View Earth / Orbiter; Seeing and Storms

Up to 1960 visual telescoping was the only way to observe fine details of Mars' surface. From the earth, photo resolution (Fig.3) is limited by small planet disks (3-25") and atmospheric seeing, whereas the human eye cancels this effect and detects line or curve structures promptly. Therefore *Canali structures* could be seen by experienced observers even if its single elements are much smaller than the eye's resolution e.g. at a 10 inch telescope.

Nowadays digital image processing overcomes the drawbacks of photography [Gerstbach 2000]. Overlays of e.g. 500 CCD- or WebCam images give better resolution than visual observers at the same conditions. Nevertheless some *information*




<u>Fig.6:</u> Canali (1886, telesc. 60cm) and Altimetry model [MOLA 2003], orig. colour. The Canali correspond 70% to: crater rows/ terrace shadows (Argyre, Thaumasia, Tharsis), valleys (V.Mariner.), 'coast lines' (Chryse..), albedo (Marg., Solis Lacus).

XIII. Astr. Conf. Beograd 2002 **G.Gerstbach:** Mars Channel Observations 1877-90, comp. with modern Orbiter Data

is lost as long as no software modules for line or pattern recognition are integrated.

In 1877 Schiaparelli used a 21cm refractor with a resolution of 0.6" [Lena 1998]. Under a magnification of 2-300 he was able to "scan" the planets surface to ca. 0.4", supported by line structures of shadow and albedo effects (Fig.6a). Most parts can be correlated to elevation pattern of Orbiter data – despite of their very different data source.

One of Mars' mysteries is the changing of colours and dis/re-appearing of structures – which was earlier interpreted as vegetation. Figure 7 [Moc 2003] shows a global dust storm cycle which "continued unabated in the Chryse Trough, where storms lofted dust from Acidalia to Valles Marineris; on Feb.20 it spilled out of Eos Chasma into Northern Erythraeum (above left) where it persisted for several days, stimulating dust activity as fas south as Argyre Basin."



This dust activity changes the contrast (compared e.g. with Fig. 4) remarkably \rightarrow Many additional structures can be observed as "Canali" and interpretated morpho- or geologically.

4. Recent & Ancient "Rivers", Terraces and Shadows – visible as Line Structures

Some Orbiter images can give an impression that also faint structures may be visible from Earth by a skilled observer – if they are almost straight lined or sun is low.

Fig.8: "Evidence for Recent Liquid Water on Mars: Gullies in Gorgonum Chaos" $(-37^{\circ}/-170^{\circ})$ formed by ground water... seeping from a specific layer (aquifer) near the tops of trough walls, espec. on southern slopes. Long view 3x23 km. Sunlight from upper left. MOC picture of Jan 22, 2000, north is up.

B/w. image by Viking 1 orbiter in 1977, illuminated from upper right.

Blinking the eyes one can see 2-3 'lines': 1) vertical

(left of the centre), 2) inclined (near the bottom); 3) evt. right, following the 'gullies lines'. (1) is a terrace-shadow effect and depends on sun altitude, (2,3) is mixed with 'alignement'.




Many Mars rivers are at least 10 times broader than the gullies above. Two giant valleys 10-40 km broad (~700km long, **Fig.9b**)

seem to be identical with 1-2 Canali.

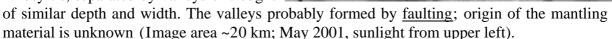
Fig.9a: The MOLA Laser altimeter model near to 4 gr.volcanoes demonstrates 2 other "Canali types": the steep 'artificial coast line' left of Olympus Mons, and an almost north-south structure near the right edge.

Quite interesting:



the straight line between the 3 huge volcanoes is *neither* seen in Schiaparellis structure maps 1877-79 *nor* in Nizza 1886-90. <u>Valles Marineris</u> (Graben system 700 x 4500 km; Moore 1990] can be seen at <u>all maps</u> – as a group of 4-5 almost parallel lines.

Different to Fig.8-9, *straight small valleys* are existing, too – detectable by HST with special software. The Mars Global Survey image (**Fig.10**, orbiter camera; NASA 2002) shows flat-topped mesas in Nilosyrtis, separated by valleys or troughs **Fig.10**



5. Geophysical– geological Implications

Recent studies of Global surveyor and other data [Tanaka et al 2003] revealed new insights into geologic processes of northern hemisphere. Four successive stages of lowland resurfacing in topographic levels of -2 km to -5 km has formed patterns which are visible from Earth at special sunlight or dust storms. Fig.11, interpreted by geologists, contains 3-4 "coast lines" and terraces Schiaparelli (mapped by and successors) not yet mentioned above.

Another recent implication of old





"canali" observations is research on seasonal development of cloud systems and sun-glint phenomena at Mars' surface. Since 2001 astronomers of the Japan OAA Mars Section refer to observations ~1910 [Minami 2003] to study long period behaviour of atmosphere and storm sediments.

<u>Fig.12</u> shows visual cloud observations of A.Dollfus 1956 in direct neighbourhood of stable "Canali" patterns.

6. Conclusion

As discussed above – and as shown in my Lecture and the Symposiums *Poster Session* – my opinion was stated that 60% of "Mars Channels" are <u>not</u> an optical fiction. In the next future I'll publish these facts – together with a detailed map – in my Home Page and in an astronomical or geoscientific Journal.



Fig.12: perastent clouds Edom 1956 Oct. 8/13. (c) A Dollfus, Meudon.



Thanks to many of you for interesting talks with me - a geodesist who started his "astro career" as a hobby, but works in Astrometry for a long time – convinced that astro- and geoscientific disciplines can stimulate mutually, as it was usual in the centuries of Bessel or Struve – and now again in Space research.

I am convinced also that "linear structures" should play a better role in Planetography and planetary Image-processing software – even if Schiaparellis *Canali* do not "really" exist.

6. References

Aarhus Univ., 2002: The Danish Mars Project. <u>http://www.isa.au.dk/marsweb/aboutmars.htm</u> Beatty K. et al., 1983/90: Die Sonne und ihre Planeten. 1./2. Auflage, 250 p., Physik-Verlag Weinheim. Bernhard H. et al, 1962: New Handbook of the Heavens. 7th edit., 272 p., Signet science, New York. Blunck J., 1994: Der Rote Planet im Kartenbild. Sterne und Weltraum 5/94, p.360-367, Heidelberg. Gerstbach G., 2000: CCD und Astro-Geodäsie. Unterwegs zur automatischen Lotrichtungsmessung.

Geowiss. Mitt. der TU Wien, Vol. 50 (Festschrift Bretterbauer), p.40-57, Wien. Gerstbach G., 2003: Die "Marskanäle" – eine strukturelle Deutung. Manuskript, <u>http://www.g.gerstbach.at/</u> Golombek M., 1998: Die Pathfinder-Mission zum Mars. *Spektrum d. Wiss. Sept. 98*, p.62-73, Heidelberg. GSFC, 2003: The canals of Mars - historical note. <u>http://ltpwww.gsfc.nasa.gov/tharsis/canals.html</u> Herrmann J., 1963: Leben auf anderen Sternen? 190 p., Bildung und Wissen Bd. 12, Bertelsmann Gütersloh. Interstellarum 2003: Mars – Unser Wissen vom Roten Planeten. <u>www.oculum.de/download/mars-beispiel.pdf</u> Léna P. et al., 1998: Observational Astrophysics. 2.Auflage, 512 p., Springer Berlin - Heidelberg – NewYork Minami M., 2001: Forthcoming 2001 Mars, subsolar point

www.mars.dti.ne.jp/~cmo/coming2001/0110/10.html

Moc 2003: www.msss.com/mars_images/moc/weather_reports/20_26FEB02/2002_02_20_02_report_i.jpg
Moore P., G. Hunt, 1990: Atlas des Sonnensystems. 462 p., Herder Freiburg - Basel - Wien.
NASA - JPL, 2002: Mars Global Surveyor / Malin Space Science Systems. http://mars.jpl.nasa.gov/mgs/
Raeburn P., 2000: Mars. Die Geheimnisse des roten Planeten. 232 p. großqu., NASA & Steiger Augsburg.
Sterne und Weltraum 2001: Marsmissionen Pathfinder und Global Surveyor. *Hefte 6-9*, p. 431 ff, Heidelberg.
Tanaka K., Skinner A. et al., 2003: Resurfacing history of the northern plains of Mars based on geological mapping of Mars Global Surveyor data. Journal of Geophysical Research 108, 24.1-32, USA.
TU Wien 2003: TU Wien liefert Software für den Mars: www.tuwien.ac.at/forschung/nachrichten/a-mars.htm

Published Oct. 2003, Univ. Belgrade (Proceedings of XIII. Nat. Conf. of Yugoslav Astr., Oct. 17-20, 2002).