Robotic Mapping: A Survey

Sebastian Thrun February 2002 CMU-CS-02-111

School of Computer Science Carnegie Mellon University Pittsburgh, PA 15213

#### Abstract

This article provides a comprehensive introduction into the field of robotic mapping, with a focus on indoor mapping. It describes and compares various probabilistic techniques, as they are presently being applied to a vast array of mobile robot mapping problems. The history of robotic mapping is also described, along with an extensive list of open research problems.

This research is sponsored by by DARPA's MARS Program (Contract number N66001-01-C-6018) and the National Science Foundation (CAREER grant number IIS-9876136 and regular grant number IIS-9877033), all of which is gratefully acknowledged. The views and conclusions contained in this document are those of the author and should not be interpreted as necessarily representing official policies or endorsements, either expressed or implied, of the United States Government or any of the sponsoring institutions.

**Keywords:** Bayes filters, robotic mapping, exploration, expectation maximization algorithm, Kalman filters, mobile robots

# **1** Introduction

Robotic mapping has been a highly active research area in robotics and AI for at least two decades. Robotic mapping addresses the problem of acquiring spatial models of physical environments through mobile robots. The mapping problem is generally regarded as one of the most important problems in the pursuit of building truly autonomous mobile robots. Despite significant progress in this area, it still poses great challenges. At present, we have robust methods for mapping environments that are static, structured, and of limited size. Mapping unstructured, dynamic, or large-scale environments remains largely an open research problem.

This article attempts to provide a comprehensive overview of the state of the art in robotic mapping, with a focus on indoor environments. Virtually all state-of-the-art robotic mapping algorithms are probabilistic. Some algorithms are incremental, and hence can be run in real time, whereas others require multiple passes through the data. Some algorithms require exact pose information to build a map, whereas others can do so using odometry measurements. Some algorithms are equipped to handle correspondence problems between data recorded at different points in time, whereas others require features to carry signatures that makes them uniquely identifiable.

When writing this article, we tried to keep the level of mathematics at a minimum, focusing instead on the intuition behind the different techniques. However, some mathematical notation was deemed necessary to communicate the basic concepts in a crisp way. The serious reader is invited to read some of the articles referenced in this paper, which discuss many of the ideas presented here in more depth.

### 2 Historical Overview

We begin with a brief overview of the history of robotic mapping. The reader not interested in the historical perspective is encouraged to skip this section.

Robotic mapping research has a long history. In the 1980s and early 1990s, the field of mapping was widely divided into metric and topological approaches. Metric maps capture the geometric properties of the environment, whereas topological maps describe the connectivity of different places. An early representative of the former approach was Elfes and Moravec's important *occupancy grid mapping algorithm* [31, 32, 69], which represents maps by fine-grained grids that model the occupied and free space of the environment. This approach has been used in a great number of robotic systems, such as [8, 9, 10, 42, 83, 98, 106, 107]. An alternative metric mapping algorithm was proposed by Chatila and Laumond [15], using sets of polyhedra to describe the geometry of environments. Examples of topological approaches include the work by Matarić [62], Kuipers [53] and many others [17, 18, 34, 52, 76, 87, 86, 102, 105, 108]. Topological maps represent environments as a list of significant places that are connected via arcs. Arcs are usually annotated with information on how to navigate from one place to another. However, the distinction between metric and topological has always been fuzzy, since virtually all working topological approaches rely on geometric information. In practice, metric maps are finer grained than topological ones. Higher resolution comes at a computational price, but it helps to solve various hard problems, such as the correspondence problem discussed further below.

Historically, a second taxonomy of mapping algorithms is *world-centric* versus robot-centric. Worldcentric maps are represented in a global coordinate space. The entities in the map do not carry information about the sensor measurements that led to their discovery. Robot-centric maps, in contrast, are described in measurement space. They describe the sensor measurements a robot would receive at different locations. At first glance, robot-centric maps might appear easier to build, since no 'translation' of robot measurements into world coordinates are needed. However, robot-centric maps suffer two disadvantages. First, it is often difficult to extrapolate from individual measurements to measurements at nearby, unexplored places—an extrapolation that is typically straightforward in world-centric approaches. Put differently, there is usually no obvious geometry in measurement space that would allow for such extrapolation. Second, if different places look alike, robot-centric approaches often face difficulties to disambiguate them, again due to the lack of an obvious geometry in measurement space. For these reasons, the dominant approaches to date generate world-centric maps.

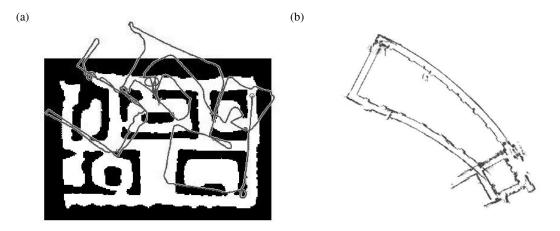
Since the 1990s, the field of robot mapping has been dominated by probabilistic techniques. A series of seminal papers by Smith, Self, and Cheeseman [91, 92] introduced a powerful statistical framework for simultaneously solving the mapping problem and the induced problem of localizing the robot relative to its growing map. Since then, robotic mapping has commonly been referred to as SLAM or CML, which is short for simultaneous localization and mapping [25, 30], and concurrent mapping and localization [56, 101], respectively. One family of probabilistic approaches employ Kalman filters to estimate the map and the robot location [14, 20, 27, 38, 55, 73, 104]. The resulting maps usually describe the location of landmarks, or significant features in the environment, although recent extensions exist that represent environments by large numbers of raw range measurements [60]. An alternative family of algorithms [23, 86, 87, 97, 101] is based on Dempster's expectation maximization algorithm [24, 65]. These approaches specifically address the *correspondence problem* in mapping, which is the problem of determining whether sensor measurement recorded at different points in time correspond to the same physical entity in the real world. A third family of probabilistic techniques seek to identify *objects* in the environment, which may correspond to ceilings, walls [44, 58, 61], doors that might be open or closed [2], of furniture and other objects that move [6, 83]. Many of these technique have counterparts in the computer vision and photogrammetry literature—-a connection that is still somewhat underexploited [1, 3, 5, 16, 21, 43, 88].

Robot exploration in the context of mapping has also been studied extensively. Today's approaches are usually greedy, that is, they chose control by greedily maximizing information gain [12, 17, 89, 105], sometimes under consideration of safety constraints [37]. However, the topic of robot exploration is beyond the scope of this article, hence will not be addressed any further.

### **3** The Robotic Mapping Problem

The problem of robotic mapping is that of acquiring a spatial model of a robot's environment. Maps are commonly used for robot navigation (e.g., localization) [7, 51]. To acquire a map, robots must possess sensors that enable it to perceive the outside world. Sensors commonly brought to bear for this task include cameras, range finders using sonar, laser, and infrared technology, radar, tactile sensors, compasses, and GPS. However, all these sensors are subject to errors, often referred to as measurement noise. More importantly, most robot sensors are subject to strict range limitations. For example, light and sound cannot penetrate walls. These range limitations makes it necessary for a robot to navigate through its environment when building a map. The motion commands (controls) issued during environment exploration carry important information for building maps, since they convey information about the locations at which different sensor measurements were taken. Robot motion is also subject to errors, and the controls alone are therefore insufficient to determine a robot's pose (location and orientation) relative to its environment.

A key challenge in robotic mapping arises from the nature of the measurement noise. Modeling problems, such as robotic mapping, are usually relatively easy to solve if the noise in different measurements is statistically *independent*. If this were the case, a robot could simply take more and more measurements to cancel out the effects of the noise. Unfortunately, in robotic mapping, the measurement errors are statistically dependent. This is because errors in control accumulate over time, and they affect the way future sensor measurements are interpreted. This is illustrated in Figure 1a, which shows an example path of a mobile robot in a given map of the environment. As this example shows, a small rotational error on one end of a long corridor can lead to many meters of error on the other. As a result, whatever a robot infers about its



**Figure 1**: (a) Example of odometry error: Shown here is a robot's path as obtained by its odometry, relative to a given map. Small odometry (or control) errors can have large effects on later position estimates. (b) One of the many faces of the correspondence problem: Shown here is a robot traversing a cyclic environment during which it accrues significant odometry error. For building consistent maps the robot has to establish correspondence between the present and past positions, which is particularly difficult when closing a cycle. Establishing this correspondence is one of the most challenging problems in robotic mapping.

environment is plagued by systematic, correlated errors. Accommodating such systematic errors is key to building maps successfully, and it is also a key complicating factor in robotic mapping. Many existing mapping algorithms are therefore surprisingly complex, both from a mathematical and from an implementation point of view.

The second complicating aspect of the robot mapping problem arises from the high dimensionality of the entities that are being mapped. To understand the dimensionality of the problem, the reader may consider how many numbers it may take to describe an environment like his/her own home. If one confines oneself to the description of major topological entities, such as corridors, intersections, rooms and doors, a few dozen numbers might suffice. A detailed two-dimensional floor plan, which is an equally common representation of robotic maps, often requires thousands of numbers. But a detailed 3D visual map of a building (or of an ocean floor) may easily require millions of numbers. From a statistical point of view, each such number is a dimension of the underlying estimation problem. Thus, the mapping problem can be extremely high-dimensional.

A third and possibly the hardest problem in robotic mapping is the *correspondence problem*, also known as the *data association problem*. The correspondence problem is the problem of determining if sensor measurements taken at different points in time correspond to the same physical object in the world. Figure 1b shows an instance of this problem, in which a robot attempts to map a large cyclic environment. When closing the cycle, the robot has to find out where it is relative to its previously built map. This problem is complicated by the fact that at the time of cycle closing, the robot's accumulated pose error might be unboundedly large. The correspondence problem is difficult, since the number of possible hypotheses can grow exponentially over time. Most scientific progress on the correspondence problem has emerged in the past five years, after a long period in which the problem was basically ignored in the robot mapping community.

Fourth, environments change over time. Some changes may be relatively slow, such as the change of appearance of a tree across different seasons, or the structural changes that most office buildings are subjected to over time. Others are faster, such as the change of door status or the location of furniture items, such as chairs. Even faster may be the change of location of other agents in the environment, such as cars or people. The dynamism of robot environments creates a big challenge, since it adds yet another way in which seemingly inconsistent sensor measurements can be explained. To see, imagine a robot facing a closed door that previously was modeled as open. Such an observation may be explained by two hypotheses, namely

that the door status changed, or that the robot is not where it believes to be. Unfortunately, there are almost no mapping algorithms that can learn meaningful maps of dynamic environments. Instead, the predominant paradigm relies on a static world assumption, in which the robot is the only time-variant quantity (and everything else that moves is just noise). Consequently, most techniques are only applied in relatively short time windows, during which the respective environments are static.

A fifth and final challenge arises from the fact that robots must choose their way during mapping. The task of generating robot motion in the pursuit of building a map is commonly referred to as *robotic exploration*. While optimal robot motion is relatively well-understood in fully modeled environments, exploring robots have to cope with partial and incomplete models. Hence, any viable exploration strategy has to be able to accommodate contingencies and surprises that might arise during map acquisition. For this reason, exploration is a challenging planning problem, which is often solved sub-optimally via simple heuristics. When choosing where to move, various quantities have to be traded off: the expected gain in map information, the time and energy it takes to gain this information, the possible loss of pose information along the way, and so on. Furthermore, the underlying map estimation technique must be able to generate maps in real-time, which is an important restriction that rules out many existing approaches.

As noted above, the literature refers to the mapping problem often in conjunction with the localization problem, which is the problem of determining a robot's pose. The reason for suggesting that both problems—the problem of estimating where things are in the environment and the problem of determining where a robot is—have to be solved in conjunction will become a bit more obvious below, when we state the basic statistical estimators that underlie all state-of-the-art techniques. In essence, both the robot localization and the map are uncertain, and by focusing just on one the other introduces *systematic* noise. Thus, estimating both at the same time has the pleasing property that both the measurement and the control noise are independent with regards to the properties that are being estimated (the state). Postponing further detail on this issue to further below, we notice that the robot mapping problem is like a chicken and egg problem: If the robot's pose was known all along, building a map would be quite simple. Conversely, if we already had a map of the environment, there exist computationally elegant and efficient algorithms for determining the robot's pose at any point in time [7, 36]. In combination, however, the problem is much harder.

Today, mapping is largely considered the most difficult perceptual problem in robotics. Progress in robot mapping is bound to impact a much broader range of related perceptual problems, such as sensorbased manipulation and interaction with people.

### 4 Why Probabilities?

Virtually all state-of-the-art algorithms for robotic mapping in the literature have one common feature: They are probabilistic. They all employ probabilistic models of the robot and its environment, and they all rely on probabilistic inference for turning sensor measurements into maps. Some authors make the probabilistic thinking very explicit, e.g., by providing mathematical derivations of their algorithms from first probabilistic principles. Others use techniques that on the surface do not look specifically probabilistic, but that in fact can be interpreted as probabilistic inference under appropriate assumptions.

The reason for the popularity of probabilistic techniques stems from the fact that robot mapping is characterized by uncertainty and sensor noise. As discussed above, perceptual noise is complex and not trivial to accommodate. Probabilistic algorithms approach the problem by explicitly modeling different sources of noise and their effects on the measurements. In the evolution of mapping algorithms, probabilistic algorithms have emerged as the sole winner for this difficult problem. It is probably the complexity of this problem—mapping is arguably the hardest perceptual inference problems in mobile robotics—that has forced the community to adopt a singular view and use a single mathematical methodology for solving it.

The basic principle underlying virtually every single successful mapping algorithm is Bayes rule:

$$p(x \mid d) = \eta p(d \mid x) p(x) \tag{1}$$

Bayes rule is the archetype of probabilistic inference. Suppose we want to learn about a quantity x (e.g., a map), based on measurement data d (e.g., range scans, odometry). Then Bayes rule tells us that the problem can be solved by multiplying two terms:  $p(d \mid x)$  and p(x). The term  $p(d \mid x)$  specifies the probability of observing the measurement d under the hypothesis x. Thus,  $p(d \mid x)$  is a *generative* model, in that it describes the process of generating sensor measurements under different worlds x. The term p(x) is called the prior. It specifies our willingness to assume that x is the case in the world *before* the arrival of any data. Finally,  $\eta$  is a normalizer that is necessary to ensure that the left hand side of Bayes rule is indeed a valid probability distribution.

In robotic mapping, data arrives over time. Further above in this article, we already distinguished two different types of data: Sensor measurements and controls. Let us denote sensor measurements (e.g., camera images) by the variable z, and the controls (e.g., motion commands) by u. For convenience, let us assume that the data is collected in alternation:

$$z_1, u_1, z_2, u_2, \dots,$$
 (2)

Here subscripts are used as time index. In particular,  $z_t$  is the sensor measurement taken at time t, and  $u_t$  specifies the robot motion command asserted in the time interval [t - 1, t). Sometimes, odometry measurements or measurements from inertial navigation units (INUs) are used for u instead of controls, since they may more accurately reflect the actual robot motion.

In the field of robot mapping, the single dominating scheme for integrating such temporal data is known as *Bayes filter* [45], which is highly related to Kalman filters [49, 64], hidden Markov models [78], dynamic Bayes networks [82], and partially observable Markov decision processes [48, 59, 66, 93]. The Bayes filter extends Bayes rule to temporal estimation problems. It is a recursive estimator for computing a sequence of posterior probability distributions over quantities that cannot be observed directly—such as a map. Let us call this unknown quantity the *state* and refer to it as  $x_t$ , where t is the time index. The generic Bayes filter calculates a posterior probability over the state  $x_t$  via the following recursive equation:

$$p(x_t \mid z^t, u^t) = \eta \ p(z_t \mid x_t) \int p(x_t \mid u_t, x_{t-1}) \ p(x_{t-1} \mid z^{t-1}, u^{t-1}) \ dx_{t-1}$$
(3)

Here we follow common notation by using a superscript t to refer to *all* data leading up to time t, that is:

$$z^{t} = \{z_{1}, z_{2}, \dots, z_{t}\}$$
(4)

$$u^{t} = \{u_{1}, u_{2}, \dots, u_{t}\}$$
(5)

Equation (3) might look complex, but in fact it embodies the most simple approach of probabilistic inference from temporal data. We notice that Bayes filters are recursive, that is, the posterior probability  $p(x_t | z^t, u^t)$ is calculated from the same probability one time step earlier. The initial probability at time t = 0 is  $p(x_0 | z^0, u^0) = p(x_0)$ . The recursiveness suggests that the time per update is constant, enabling Bayes filters to integrate information indefinitely.

A crucial requirement of Bayes filters is that the state  $x_t$  contain all unknown quantities that may influence sensor measurements at multiple points in time. In the context of robotic mapping, there are typically two such quantities: the map and the robot's pose in the environment. Both of them influence sensor measurements over time. Hence, when using probabilistic techniques, the mapping problem is truly one where both the map and the robot pose have to be estimated together. If we use m to denote the map and s for the robot's pose, we obtain the following Bayes filter:

$$p(s_t, m_t \mid z^t, u^t) = \eta \, p(z_t \mid s_t, m_t) \int \int p(s_t, m_t \mid u_t, s_{t-1}, m_{t-1}) \, p(s_{t-1}, m_{t-1} \mid z^{t-1}, u^{t-1}) \, ds_{t-1} \, dm_{t-1} \quad (6)$$

Most mapping algorithms assume that the world is static, which implies that the time index can be omitted when referring to the map m. Also, most approaches assume that the robot motion is independent of the map. This leads to the convenient form of the Bayes filter in the robot mapping problem:

$$p(s_t, m \mid z^t, u^t) = \eta \, p(z_t \mid s_t, m) \int p(s_t \mid u_t, s_{t-1}) \, p(s_{t-1}, m \mid z^{t-1}, u^{t-1}) \, ds_{t-1} \tag{7}$$

Notice that this estimator does not require an integration over maps m, as was the case for the previous one (6). Such an integration is difficult, due to the high dimensionality of the space of all maps. Thus, the assumptions the static world assumption has great practical importance.

To put the estimator (7) into action, two generative probabilities have to be specified:  $p(s_t | u_t, s_{t-1})$  and  $p(z_t | s_t, m)$ . These distributions are usually assumed to be time invariant, that is, they do not depend on the time t. Thus, they are commonly written p(s | u, s') and p(z | s, m). Both of them are generative models of the robot and its environment. The probability p(z | s, m) is often referred to as *perceptual model* in robotics, since it describes in probabilistic terms how sensor measurements z are generated for different poses s and maps m. The perceptual model is a generative model that describes the workings of a robot's sensors. The probability p(s | u, s') specifies the effect of the control u on the state s. It describes the probability that the control u, if executed at the world state s', leads to the state s. For moving robots, this probability is usually referred to as *motion model*.

We also notice that the mapping equation (7) cannot be implemented on a digital computer in its general form stated above. This is because the posterior over the space of all maps and robot poses is a probability distribution over a continuous space, hence possesses infinitely many dimension. Therefore, any working mapping algorithm has to resort to additional assumptions. These assumptions and their implications on the resulting algorithms and maps constitute the primary differences between the different solutions to the robot mapping problem.

The remainder of this paper describes specific mapping algorithms that can be directly derived from Bayes filters, and relates them to each other. Table 1 summarizes key properties of some of the most important algorithms. Such a comparison has to be taken with a grain of salt, since it is necessarily inaccurate given the flood of publications on this topic. Our goal is to instead report current strengths and limitations of proven algorithms in a way that enables novices to the field to understand the advantages and shortcomings of individual approaches.

The map representation is summarized in the field *representation*, which will be defined in more detail when discussing the individual algorithms in depth. The field labeled *uncertainty* in Table 1 refers to the way uncertainty is represented in the resulting map. A Bayesian posterior characterizes the map along with its uncertainty, whereas a maximum likelihood estimate generates a single map only, hence is less informative. The field *convergence* states what is known about the convergence properties of an algorithm, under appropriate assumptions. Different mapping paradigms come with different convergence properties. In particular, the notion of convergence in EM is a local one, where the resulting solution might characterize a locally optimal map. In the table, we call such convergence *weak*, to distinguish it from stronger results concerning the optimality of the estimate. Whether or not an algorithm is subject to local minima is specified in the next row. The field *incremental* tell us whether maps can be build incrementally (and possibly in real-time), or whether multiple passes through the data are necessary. In general, incrementality is a desirable

	Kalman	Lu/Milios	EM	Incremen-	Hybrid	Occupancy	Multi-	Dogma
				tal ML		Grids	Planar	
							Maps	
Representation	landmark	point ob-	point ob-	landmark	point ob-	occupancy	objects	occupancy
	locations	stacles	stacles	locations	stacles	grids	and	grids
				or grid			polygons	
				maps				
Uncertainty	posterior	posterior	maximum	(local)	maximum	posterior	maximum	posterior
	poses	poses	likeli-	max-	likeli-	map	likeli-	map
	and map	and map	hood	imum	hood		hood	
			map	likeli-	map		map	
				hood				
				map				
Convergence	strong	no	weak?	no	no	strong	weak	weak
Local Minima	no	yes	yes	yes	yes	no	yes	yes
Incremental	yes	no	no	yes*	yes	yes	no	no
Requires Poses	no	no	no	no	no	yes	yes	yes
Sensor Noise	Gaussian	Gaussian	any	any	any	any	Gaussian	any
Can map cycles	yes	no	yes	no	yes,	n/a	n/a	n/a
					but not			
					nested			
Map dimensionality	$\sim 10^3$	unlimited						
Correspondence	no	yes						
Handles raw data	no	yes						
Dynamic env's	limited	no	no	no	no	limited	no	yes

Table 1: An attempt to compare the major mapping algorithms described in this paper.

property, especially for robots that explore autonomously while building a map. The field *requires poses* is an important one: Only a subset of mapping algorithms attack the full mapping problem above, where the robot poses are unknown. Other algorithms require exact pose information. The latter ones are usually used in conjunction with the former ones, to post-process the data. The nature of sensor noise is listed in the field below, as is the dimensionality of the maps that can be generated in practical implementations. The item *correspondence* specifies whether an algorithm can cope with unknown correspondence problems, that is, accommodate features in the environment that look alike—a property that is highly desirable. The next item, *raw data*, tell us whether in practical implementations data pre-processing and filtering is necessary or, alternatively, an algorithm can build maps from raw sensor data. Maps computed from raw sensor data often possess more detail. Finally, the item *dynamic environments* states whether the approach is tailored towards dynamic environments. Certain approaches can accommodate limited types of dynamics, as indicated by the term "limited." From the range of algorithms discussed here, only one addresses environment change at its core.

# 5 Kalman Filter Approaches

A classical approach to generating maps is based on Kalman filters [49, 64]. This approach can be traced back to a highly influential series of papers by Smith, Self, and Cheeseman [91, 92], who in 1985 through 1990 proposed a mathematical formulation of the approach that is still in widespread use today. In the following years, a number of researchers developed this approach further [13, 14, 30, 26, 27, 56, 73], most notably a group of researchers located at the University of Sydney in Australia. In the literature, Kalman filter-based mapping algorithms are often referred to as *SLAM* algorithms, where SLAM stands for simultaneous localization and mapping as noted above. Technically speaking, SLAM is a problem and not a

solution, but the term is now closely affiliated with a family of algorithms that use Kalman filters for jointly estimating the map and the robot pose.

Kalman filters are Bayes filters that represent posteriors  $p(s_t, m \mid z^t, u^t)$  with Gaussians. Gaussians are unimodal distributions that can be represented compactly by a small number of parameters. In the context of the robotic mapping problem, the Gaussian model is the full state vector x, which comprises the robot's pose s and the map m:

$$x_t = (s_t, m)^T \tag{8}$$

Here and in the following, T refers to the transpose a vector or matrix. For robots operating on a planar surface, the robot pose s is usually modeled by three variables: the Cartesian coordinates in the plane, and the heading direction. Let us denote those coordinates by  $s_x$ ,  $s_y$ , and  $s_\theta$ , respectively. Maps in the Kalman filter approach are commonly represented by the Cartesian coordinates of sets of features. Appropriate feature may be landmarks, distinctive objects or shapes in the environment. Denoting the number in the map by K, the corresponding state vector is given by the following 2K + 3-dimensional vector:

$$x_t = (s_{x,t}, s_{y,t}, s_{\theta,t}, m_{1,x,t}, m_{1,y,t}, m_{2,x,t}, m_{2,y,t}, \dots, m_{K,x,t}, m_{K,y,t})^T$$
(9)

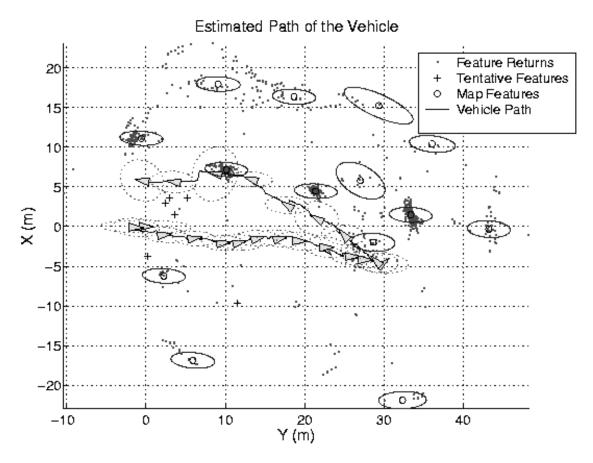
T

Here  $m_{k,x,t}$ ,  $m_{k,y,t}$  are the Cartesian coordinates of the k-th feature in the map. As commonly the case in Kalman filtering, the Gaussian representing the posterior over the joint pose and map estimate  $p(s_t, m \mid z^t, u^t)$  is given by a mean  $\mu_t$  and a covariance matrix  $\Sigma_t$ . The mean vector possesses 2K + 3 dimensions, and the covariance  $(2K + 3)^2$  dimensions.

Before discussing the Kalman filter-based mapping algorithm, let us inspect an example. Figure 2 shows an image of a map obtained using the Kalman filter approach (courtesy of Stefan Williams and Hugh Durrant-Whyte [104]). Shown in this image is the path of an underwater vehicle, along with range measurements obtained using a pencil sonar. The map itself consist of 14 point features, extracted from the sonar data. Five of those features correspond to thin, vertical artificial landmarks; the other correspond to other reflective objects in the environment. The ellipses around these landmarks illustrate the residual uncertainty that remains after mapping, as specified by the covariance matrix  $\Sigma$ . Similarly, the robot's path itself is uncertain, as indicated by the ellipses that can be found in regular intervals along the path. All these ellipses, are two-dimensional projections of a single Gaussian  $\langle \mu, \Sigma \rangle$  that represents the joint posterior over all landmark locations and the robot pose. Additional dots in Figure 2 depict hypotheses for the location of additional landmarks whose evidence is too weak for them to be included in the map. Figure 3 illustrates the result after successful mapping, using a simulation example. Of importance is the matrix shown in Figure 3b, which depicts the correlation (normalized covariance matrix  $\Sigma$ ) between the robot's threedimensional pose and all 20 landmarks' two-dimensional location. The checkerboard appearance suggests that there are strong correlations between all location estimates in the x- and y-dimensions. This makes sense, since measurements convey only information about the *relative* location of the robot to landmarks (and, by induction, between the landmarks themselves), not about their absolute coordinates. Consequently, the final map in Figure 3a is still somewhat uncertain.

Kalman filter mapping relies on three basic assumptions. First, the next state function (motion model) must be linear with added Gaussian noise. Second, the same characteristics must also apply to the perceptual model. And third, the initial uncertainty must be Gaussian. We will now elaborate on these three assumptions.

A linear next state function is one where the robot pose  $s_t$  and the map  $m_t$  at time t depend *linearly* on the previous pose  $s_{t-1}$  and map  $m_{t-1}$ , and also linearly on the control  $u_t$ . For the map, this is trivially the case since by assumption, the map does not change. However, the pose  $s_t$  is usually governed by a nonlinear trigonometric function that depends nonlinearly on the previous pose  $s_{t-1}$  and the control  $u_t$ .



**Figure 2**: Example of Kalman filter estimation of the map and the vehicle pose. Courtesy of Stefan Williams and Hugh Durrant-Whyte of the Australian Centre for Field Robotics at the University of Sydney [104].

To accommodate such nonlinearities, Kalman filters approximate the robot motion model using a linear function obtained via Taylor series expansion. The resulting Kalman filter is known as *extended Kalman filter* [64] (see also [47]), and single motion commands are often approximated by a series of much smaller motion segments, to account for nonlinearities. For most robotic vehicles, such an approximation works well. The result of the linearization is that the state transition function can be written as a linear function with added Gaussian noise:


$$p(x \mid u, x') = Ax' + Bu + \varepsilon_{\text{control}}$$
<sup>(10)</sup>

Here A and B are matrices that implement linear mappings from states x' and the motion command u to the next state variable x, respectively. Noise in perception is modeled via the variable  $\varepsilon_{\text{control}}$ , which is assumed to be normal distributed with zero mean and the covariance  $\Sigma_{\text{control}}$ .

As with robot motion, sensor measurements in robotics are usually nonlinear, with non-Gaussian noise. Thus, they are also approximated through a first degree Taylor series expansion. Put into equations, Kalman filter methods require that  $p(z \mid x)$  with  $x = \langle s, m \rangle$  is of the following form:

$$p(z \mid x) = Cx + \varepsilon_{\text{measure}}$$
(11)

Here C is a matrix (a linear mapping), and  $\varepsilon_{\text{measure}}$  is normal distributed measurement noise with zero mean and covariance  $\Sigma_{\text{measure}}$ . Such approximations are known to work well for robots that can measure the ranges and bearings to landmarks. Under the linearity and Gaussian noise approximation, the Bayes filter



**Figure 3**: (a) A map of landmarks obtained in simulation, (b) a correlation matrix after 278 iterations of Kalman filter mapping. The checker-board appearance verifies the theoretical finding that in the limit, all landmark location estimates are fully correlated. (c) The normalized inverse covariance matrix of the same estimate shows that dependencies are local, an effect that is exploited by some algorithms that build local maps.

in Equation (7) can be calculated conveniently using the standard Kalman filter equations [49, 64, 103]:

$$\mu_{t-1} = \mu_{t-1} + Bu_t$$
  

$$\Sigma'_{t-1} = \Sigma_{t-1} + \Sigma_{\text{control}}$$
  

$$K_t = \Sigma'_{t-1}C^T (C\Sigma'_{t-1}C^T + \Sigma_{\text{measure}})^{-1}$$
  

$$\mu_t = \mu'_{t-1} + K_t (o - C\mu'_{t-1})$$
  

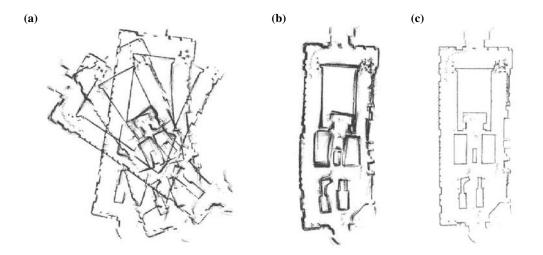
$$\Sigma_t = (I - K_t C)\Sigma'_{t-1}$$
(12)

As the reader may verify, these equations are equivalent to the standard Kalman filter update equations [64]. Their mathematical derivation from the Bayes filter is mathematically straightforward.

In practical implementations, the number of features in the map lies usually between a dozen and a few hundreds. Sensor measurements are usually sparse (e.g., the robot observes one landmark at a time). The most costly operations in updating the Kalman filter are matrix multiplications (and not matrix inversions), which can be implemented in  $O(K^2)$  time, where K is the number of features in the map—not to be confused with the matrix  $K_t$  in (12). Recent research has led to a range of extensions that can handle larger number of features, by decomposing the problem into multiple smaller ones [56, 38]. Some techniques, such as the FastSLAM algorithm described in [67], promise a reduction to  $O(\log K)$  complexity for certain situation, by using non-classical statistical sampling techniques for robot path estimation [29, 71] along with efficient tree representations.

In practice, the number of features is not known a priori. State-of-the-art implementations often grow this list dynamically. To do so, they maintain a list of candidate features, using a separate Kalman filter for these candidates. If a feature is observed sufficiently often, it is permanently added to the list of features in the map. Outliers, that is, measurements that do not correspond to any known feature with sufficient likelihood, are usually ignored. These techniques work particularly well when features are scarce in the environment.

Some of the key characteristics of the Kalman filter approach to robot mapping are summarized in Table 1. The primary advantage of the Kalman filter approach is the fact that it estimates the full posterior over maps m in an online fashion. To date, the only algorithms that are capable of estimating the full posterior are based on Kalman filters or extensions thereof, such as mixture of Gaussian methods [30], or a Rao-Blackwellized particle filter [29, 67, 71]. There are many advantages to estimating the full posterior: In addition to the most likely map and robot poses, Kalman filters maintain the full uncertainty in the map, which can be highly beneficial when using the map for navigation. Additionally, the approach can be shown to converge with probability one to the true map and robot position, up to a residual uncertainty distribution that largely stems from an initial random drift [73, 26, 27]. As is commonly the case with theoretical results,



**Figure 4**: (a) Raw range data of a large hall in a museum. (b) Data aligned with EM using artificial but indistinguishable landmarks. (c) Result of applying the Lu/Milios algorithm to the pre-aligned data.

they only hold under the specific conditions discussed above. They also require that the robot encounters each landmark infinitely often. Nevertheless, this result is the strongest convergence result that presently exists in the context of robotic mapping.

Probably the most important limitation of the Kalman filter approach lies in the Gaussian noise assumption. In particular, the assumption that the measurement noise  $\varepsilon_{\text{measure}}$  must be independent and Gaussian poses a key limitation, with important implications for practical implementations. Consider, for example, an environment with two indistinguishable landmarks. Measuring such a landmark will induce a multimodal distribution over possible robot poses, which is at odds with the (unimodal) Gaussian noise assumption. More generally, Kalman filter approaches are unable to cope with the *correspondence problem*, which is the problem of associating individual sensor measurements with features in the map.

This limitation has important practical ramifications. Implementations of the Kalman filter approach usually require a sparse set of features which are sufficiently distinctive—either by their sensor characteristics or by their location—so that they can be identified reliably. Errors in the identification of environment features usually imply failure of the mapping algorithm. For this reason, Kalman filter approaches are usually forced to ignore large portions of the sensor data, and work with a small number of landmark-type features only. The resulting maps contain the locations of these landmarks but usually lack detailed geometric descriptions of the environment.

A recent extension of the basic paradigm is known as the Lu/Milios algorithm [60]. This algorithm was successfully implemented by Gutmann [39, 41]. The Lu/Milios algorithm is somewhat specific to laser range data. It combines two basic estimation phases: A phase where Kalman filters are used to calculate posteriors over maps, and another where the range measurements in multiple range scans are associated with each other. The correspondence is obtained via *maximum likelihood* data association, that is, the algorithm simply pairs up nearby measurements. However, by iterating both phases, the correspondence is calculated repeatedly, enabling the approach to recover from wrong correspondences. In practice, this approach is able to build maps from raw data with unknown correspondences. However, the fact that it uses maximum likelihood to 'guess' the correspondences—instead of calculating the full posterior over correspondences and maps—imposes important limitations. In practice, the algorithm works amazingly well when the errors in the initial pose estimates are small (e.g., smaller than 2 meters). Larger pose errors,

such as typically encountered when mapping a cyclic environment, cannot be accommodated. Moreover, this approach requires multiple passes through the data, hence is not a real-time algorithm. Figure 4c depicts a map generated using this algorithm from the range data shown in Figure 4b. The final map is highly accurate and exhibits detailed structure. However, the reader should notice that the data fed into this algorithm is pre-aligned. The raw data using the robot's odometry for pose estimation, shown in Figure 4a, is too erroneous for the Lu/Milios algorithm. The problem with such erroneous data is the failure of the maximum likelihood correspondence step, which in turn leads to wrong maps when using Kalman filtering. This result illustrates the strength and weakness of the basic approach. We note that the pre-alignment from Figure 4a to Figure 4b was performed using an algorithm described in the next section.

The discussion of Kalman filter approaches raises the more general question as to whether it is principally possible to perform full posterior estimation in the face of unknown correspondences. The basic Kalman filter algorithm cannot cope with ambiguous features, and even extensions such as the Lu/Milios algorithm resort to (brittle) maximum likelihood techniques to guess the best correspondence during mapping. Unfortunately, calculating the full posterior under unknown correspondences is hard. If there exist n ambiguous features in the world, each measurement of such a feature will in the worst case multiply the modes of the posterior by a factor of n. Thus, the number of modes in the posterior may grow exponentially over time. This suggests that no incremental algorithm exists that can calculate the full posterior under unknown correspondences. However, recent research suggests that it may suffice to maintain a small number of those modes, using a mixture of Gaussian representation [30] or a—highly related—particle filter representation problems [19, 46, 79, 80], commonly under the name *multi hypothesis Kalman filters*. The development of techniques for posterior estimation with unknown correspondence is currently subject of ongoing research, with enormous potential for practical applications.

### 6 Expectation Maximization Algorithms

A recent alternative to the Kalman filter paradigm is known as the *expectation maximization* family of algorithms, or in short, *EM*. EM is a statistical algorithm that was developed in the context of maximum likelihood (ML) estimation with latent variables, in a influential paper by Dempster, Laird and Rubin [24]. A recent book on this topic illustrates the wealth of research that presently exists on the EM algorithm [65].

Applied to the robotic mapping problem, the EM algorithm has quite orthogonal characteristics. EM algorithms constitute today's best solutions to the correspondence problem in mapping [11, 101]. In particular, EM algorithms have been found to generate consistent maps of large-scale cyclic environment even if all features look alike and cannot be distinguished perceptually. However, EM algorithms do not retain a full notion of uncertainty. Instead, they perform hill climbing in the space of all maps, in an attempt to find the most likely map. To do so, they have to process the data multiple times. Hence, EM algorithms cannot generate maps incrementally, as is the case for many Kalman filter approaches.

The EM algorithm exploits the chicken-and-egg nature of the mapping problem. In particular, it builds on the insight that determining a map when the robot's path is known (in expectation) is relatively simple, as is the determination of a probabilistic estimate of the robot's location for a given map. To exploit this insight, EM iterates two steps: An *expectation step* or *E-step*, where the posterior over robot poses is calculated for a given map, and a *maximization step* or *M-step*, in which EM calculates the most likely map given these pose expectations. The result is a series of increasingly accurate maps,  $m^{[0]}, m^{[1]}, m^{[2]}, \ldots$  The initial map,  $m^{[0]}$ , is an empty map.

Formally, the function that is being maximized is the expectation over the joint log likelihood of the data

 $d^t$  and the robot's path  $s^t = \{s_1, \ldots, s_t\}$ :

$$m^{[i+1]} = \operatorname*{argmax}_{m} E_{s^{t}}[\log p(d^{t}, s^{t} \mid m) \mid m^{[i]}, d^{t}]$$
(13)

This equation follows from the Bayes filter under several mild assumptions. The (i + 1)-th map is obtained from the *i*-th map by maximization of a log likelihood function. The logarithm is a monotonic function; hence maximizing the logarithm is equivalent to likelihood maximization. Part of the likelihood that is being maximized is the robot's path  $s^t$ . However, in mapping the path is unknown. Equation (13), thus, computes the expectation of this likelihood over all possible paths the robot may have taken. Under mild assumptions, (13) can be re-expressed as the following integral:

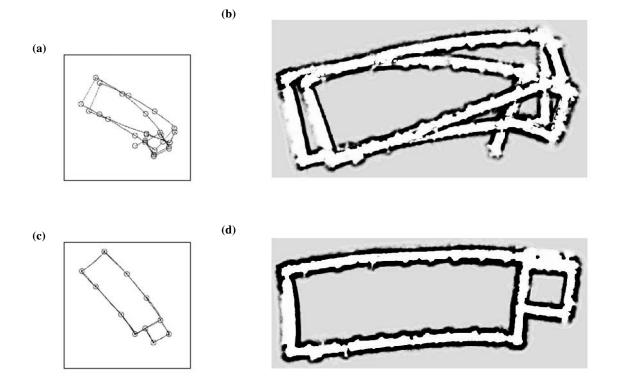
$$m^{[i+1]} = \arg \max_{m} \sum_{\tau} \int p(s_{\tau} \mid m^{[i]}, d^{t}) \log p(z_{\tau} \mid s_{\tau}, m) \, ds_{\tau}$$
(14)

Here the right-hand side contains the term  $p(s_{\tau} \mid m^{[i]}, d^t)$ , which is the posterior for the pose  $s_{\tau}$  conditioned on the data  $d^t$  and the *i*-th map  $m^{[i]}$ . Further above, we have already encountered various such estimation problems, and have shown how to use Bayes filters to solve them. The specific problem here is a lowdimensional robot localization problem, since we are given the *i*-th map and only need to compute the posterior over the robot pose. The key difference to standard localization is that in our case, data in the entire time interval  $\{1, \ldots, t\}$  is used to estimate the posterior pose at time  $\tau$ , even for  $\tau < t$ . Thus, we need to incorporate past and future data relative to the time step  $\tau$ . Luckily, under further mild assumptions this can be achieved by running Bayes filters twice: once forward in time, and once backwards in time. The forward run provides us with a posterior  $p(s_{\tau} \mid m^{[i]}, d^{\tau+1}, \ldots, d^t)$  conditioned on all data collected after time step  $\tau$ . Multiplication of these two estimates and subsequent normalization gives us indeed the desired probability  $p(s_{\tau} \mid m^{[i]}, d^t)$ . This calculation is known as the E-step in EM, since it calculates expectations (probabilities) for different poses at all points in time.

The final step, the M-step, is the maximization in (14). Here the expectations  $p(s_{\tau} \mid m^{[i]}, d^t)$  are fixed, as obtained in the E-step. The goal of the M-step is to find a new map m that maximizes the log likelihood of the sensor measurements  $\log p(z_{\tau} \mid s_{\tau}, m)$ , for all  $\tau$  and all poses  $s^t$  and under the expectation calculated in the E-step. Unfortunately, there exist no known closed form solution to this high-dimensional maximization problem. A common approach is to solve the problem for each map location  $\langle x, y \rangle$  independently [11, 101]. This assumes that the map is represented by a finite number of locations, e.g., by a fine-grained grid. The component-wise maximization is then relatively straightforward. Existing implementations of the EM paradigm rely on grid representations for all densities involved in the estimation process. They also rely on probabilistic maps instead of zero-one maps, which has a smoothing effect on the maximization and avoids getting trapped in local maxima during the optimization.

Key characteristics of the EM algorithm are summarized in Table 1. A key advantage of the EM algorithm over Kalman filtering lies in the fact that it solves the correspondence problem. It does so by repeatedly relocalizing the robot relative to the present map in the E-step. The pose posteriors calculated in the E-step correspond to different hypotheses as to where the robot might have been, and hence imply different correspondences. By building maps in the M-step, these correspondences are translated into features in the map, which then either get reinforced in the next E-step or gradually disappear.

Figure 5a shows an example of a data set mapped using EM. In this specific example, the robot measures 28 landmarks that are perceptually indistinguishable. These landmarks correspond to corners, intersections and distinctive places; however, for the exercise of mapping with unknown correspondence, the robot is not given any perceptual information that would help disambiguate them. When traversing the large loop in the environment for the first time, the error in the pose estimate using odometry is too large to use it to resolve



**Figure 5**: (a) Raw data of a large-scale cyclic environment with indistinguishable landmarks. (b) Occupancy grid map built from raw data using sonar sensors. (c) Map and robot path aligned by EM, demonstrating EM's ability to solve hard correspondence problems. (d) Occupancy grid map built on top of the outcome of the EM mapping algorithm.

the correspondence problem. Such large loops are known to be challenging to map [40]. Figure 5c shows the result of applying EM to this data set. The resulting map and path is topologically correct. To illustrate the accuracy of the map, Figures 5b and d show occupancy grid maps built from sonar range measurements using the raw range data without and with the poses estimated by EM, respectively.

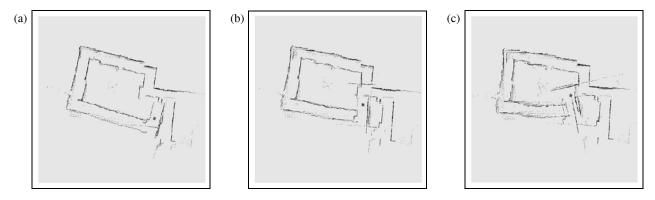
Such results cannot be obtained using present-day Kalman filtering techniques, since those techniques do not address the correspondence problem in ways that would scale to environments of this complexity. However, we notice that EM is inferior to Kalman filter algorithms in that it is an offline algorithm that is subject to local maxima. Generating maps like the one shown here may take several hours on a low-end PC.

# 7 Hybrid Approaches

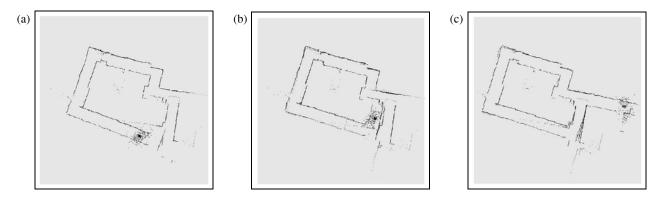
The literature on robotic mapping provides ample examples of hybrid solutions which integrate probabilistic posteriors with computationally more efficient maximum likelihood estimates.

One of the most common approaches, which from a mathematical point of view is inferior to both Kalman filters and EM, is the *incremental maximum likelihood method* [32, 69, 94, 105, 107]. The basic idea is to incrementally build a single map as the sensor data arrives, but without keeping track of any residual uncertainty. Such a methodology can be viewed as a M-step in EM, without an E-step. The advantage of this paradigm lies in its simplicity, which accounts for its popularity.

Mathematically, the basic idea is to maintain a series of maximum likelihood maps,  $m_1^*, m_2^*, \ldots$ , along with a series of maximum likelihood poses  $s_1^*, s_2^*, \ldots$ . The *t*-the map and pose are constructed from the



**Figure 6**: Incremental maximum likelihood mapping: At every time step, the map is grown by finding the most likely continuation. This non-probabilistic approach works well in non-cyclic environment but is generally unable to handle cycles.



**Figure 7**: Hybrid approach, which maintains a posterior estimate over the robot poses, represented by a set of particles. When closing the loop, these samples are used to relocalize the robot in the map and correct the map accordingly.

(t-1)-th map and pose via maximization of the marginal likelihood:

$$\langle m_t^*, s_t^* \rangle = \underset{m_t, s_t}{\operatorname{argmax}} p(z_t \mid s_t, m_t) \ p(s_t, m_t \mid u_t, s_{t-1}^*, m_{t-1}^*)$$
(15)

This equation directly follows from the Bayes filter (6) under the assumption that the (t - 1)-th map and robot pose are known. In practice, it usually suffices to search in the space of poses  $s_t$ , since the map  $m_t$  is usually uniquely determined once the pose  $s_t$  is known. Thus, the incremental ML method simply requires search in the space of all poses  $s_t$  when a new data item arrives, to determine the pose  $s_t^*$  that maximizes the marginal posterior likelihood. Like Kalman filters, this approach can build maps in real-time, but without maintaining a notion of uncertainty. Like EM, it maximizes likelihood. However, the incremental one-step likelihood maximization differs from the likelihood maximization over an entire data set  $d^t$ . In particular, once a pose  $s_t^*$  and a map  $m_t^*$  have been determined, they are frozen once and forever and cannot be revised based on future data—a key feature of both the Kalman filter and the EM approach.

This weakness manifests itself in the inability to map *cyclic* environments, where the error in the poses  $s_t^*$  may grow without bounds. Figure 6 shows an example where the incremental maximum likelihood approach is used to map a cyclic environment, with a robot equipped with a 2D laser range finder. While the map is reasonably consistent before closing the loop, the large residual error leads to inconsistencies that cannot be resolved by the incremental maximum likelihood approach. This is a general limitation of algorithms that do not consider uncertainty when building maps, and that possess no mechanism to use future data to adjust past decisions.

Hybrid approaches overcome this limitation by maintaining an explicit notion of uncertainty during

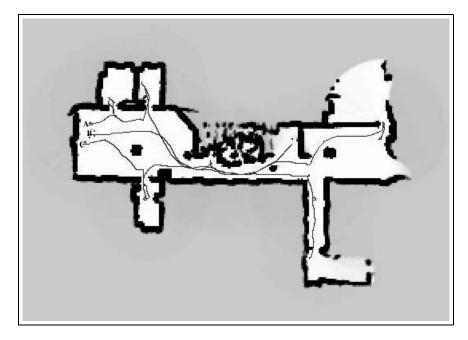


Figure 8: Map built by three autonomously exploring robots. The initial robot poses are on the left as marked by the letters A, B, and C.

mapping, short of the full posterior over maps and poses maintained by Kalman filters. A good example are the algorithms described in [40, 97, 100]. Both of these algorithms use the incremental maximum likelihood approach to build maps, but in addition maintain a posterior distribution over robot poses  $s_t$ . This distribution is calculated using the standard Bayes filter (3) applied to robot poses  $s_t$  (but not maps):

$$p(s_t \mid z^t, u^t) = \eta \, p(z_t \mid s_t) \int p(s_t \mid u_t, s_{t-1}) \, p(s_{t-1} \mid z^{t-1}, u^{t-1}) \, ds_{t-1} \tag{16}$$

The idea is that by retaining a notion of the robot's pose uncertainty, conflicts like the one faced by the incremental maximum likelihood method can be identified, and the appropriate corrective action can be taken. Figure 7 shows a sequence of map estimation steps using this approach, for the same data that were used to generate Figure 6. The pose posterior estimate  $p(s_t | z^t, u^t)$  is implemented using *particle filters* [22, 28, 57, 77], which is a version of the Bayes filter that represents posteriors by samples. The samples can be seen in all three diagrams in Figure 7. When the robot traverses a cyclic environment, it uses the samples to localize itself relative to the previously built map. When it has determined its pose with high likelihood, it uniformly spreads the resulting error along the cycle in the map. Consequently, the approach still maintains just a single map, which is computationally advantageous. But unlike the incremental maximum likelihood methods, it also has the ability to correct its map backwards in time whenever an inconsistency is detected. Mathematically, this hybrid algorithm can be derived as a rather crude approximation to the EM algorithm, which performs the E-step and the M-step selectively, as discrepancies are detected.

However, the hybrid approach suffers many deficiencies. First and foremost, the decision to change the map backwards in time is a discrete one which, if wrong, can lead to catastrophic failure. Moreover, the approach cannot cope with complex ambiguities, such as the uncertainty that arises when the robot traverses multiple nested cycles. Finally, the hybrid approach is—strictly speaking—not a real-time algorithm, since the time it takes to correct a loop depends on the size of the loop. However, practical implementations appear to work well in real-time when used in office-building type environments.

The hybrid mapping algorithm has been extended to handle multiple robots that jointly acquire a single map [50, 97]. Figure 8 plots a map acquired by three autonomous robots, which coordinated their explo-

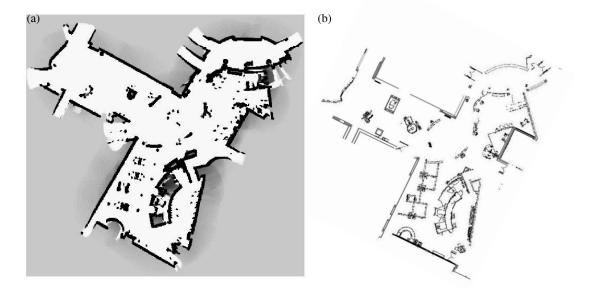


Figure 9: (a) Occupancy grid map and (b) architectural blueprint of a recently constructed building. The blueprint is less accurate than the map in several locations.

ration efforts while the map was being built [12, 89]. Such results exploit the approximate real-time property of the hybrid algorithm.

## 8 Occupancy Grid Maps

The mapping algorithms described above all address the mapping problem with unknown robot poses which, as pointed out above, is known as the simultaneous localization and mapping (SLAM) problem. The simpler case—mapping with *known* poses—has also received attention in the literature. One mapping algorithm, known as *occupancy grid maps* developed by Elfes and Moravec in the mid-Eighties [32, 69], has enjoyed enormous popularity. This algorithm is used by a number of autonomous robots, typically in combination with one of the algorithms described above.

The central problem addressed by occupancy grid mapping and related algorithm is the problem of generating a consistent metric map from noisy or incomplete sensor data. Even if the robot poses are known, it is sometimes difficult to say whether a place in the environment is occupied or not, due to ambiguities in the sensor data. The best-explored applications of occupancy grid maps require robots with range sensors, such as sonar sensors or laser range finders. Both sensors are characterized by noise. Sonars, in addition, cover an entire cone in space, and from a single sonar measurement it is impossible to say *where* in the cone the object is. Both sensors are also sensitive to the angle of an object surface relative to the sensor and the reflective properties of the surface (absorption and dispersion).

Occupancy grid maps resolve such problems by generating probabilistic maps. As the name suggests, occupancy grid maps are represented by grids, which are usually two-dimensional [69] but may also cover all three spatial dimensions [70]. The standard occupancy grid mapping algorithm is a version of Bayes filters, just like any other major mapping algorithm. In particular, Bayes filters are used to calculate the posterior over the occupancy of each grid cell. Let  $\langle x, y \rangle$  be the coordinates of a grid cell and  $m_{x,y}$  its occupancy. Occupancy is a binary variable: Either the cell is occupied or it is free. The problem, thus, is to calculate a posterior over a set of binary variables, each of which is a single numerical probability  $p(m_{x,y} \mid z^t, x^t)$ . Again, Bayes filters provide the framework for calculating these posteriors.

The binary Bayes filter is often written using *odds*. The *odds* of an event x with probability p(x) is defined as  $\frac{p(x)}{1-p(x)}$ . In odds notation, the binary Bayes filter for a static maps and with known poses  $s^t$  works as follows:

$$\frac{p(m_{x,y} \mid z^t, s^t)}{1 - p(m_{x,y} \mid z^t, s^t)} = \frac{p(m_{x,y} \mid z_t, s_t)}{1 - p(m_{x,y} \mid z_t, s_t)} \frac{1 - p(m_{x,y})}{p(m_{x,y})} \frac{p(m_{x,y} \mid z^{t-1}, s^{t-1})}{1 - p(m_{x,y} \mid z^{t-1}, s^{t-1})}$$
(17)

The basic update equation is often implemented in logarithmic form, which is computational advantageous (additions are faster than multiplications) and also avoids numerical instabilities that arise when probabilities are close to zero:

$$\log \frac{p(m_{x,y} \mid z^{t}, s^{t})}{1 - p(m_{x,y} \mid z^{t}, s^{t})} = \log \frac{p(m_{x,y} \mid z^{t}, s^{t})}{1 - p(m_{x,y} \mid z^{t}, s_{t})} + \log \frac{1 - p(m_{x,y})}{p(m_{x,y})} + \log \frac{p(m_{x,y} \mid z^{t-1}, s^{t-1})}{1 - p(m_{x,y} \mid z^{t-1}, s^{t-1})}$$
(18)

It is easy to see that the desired probability of occupancy,  $p(m_{x,y} | z^t, s^t)$ , can be recovered from the logodds representation. Moreover, we notice that the occupancy grid mapping algorithm is recursive, allowing for incrementally updating the individual grid cells as new sensor data arrives. Finally, occupancy grid maps require two probability densities,  $p(m_{x,y} | z_t, s_t)$  and  $p(m_{x,y})$ . The latter probability  $p(m_{x,y})$  is the *prior* for occupancy which, if set to 0.5, makes an entire term disappear in Equation (17).

The remaining probability  $p(m_{x,y} | z_t, s_t)$ , is called an *inverse sensor model*. It specifies the probability that a grid cell  $m_{x,y}$  is occupied based on a single sensor measurement  $z_t$  taken at location  $s_t$ . The literature has devised numerous versions of this probability, for sensors such as sonars, lasers, cameras (mono and stereo), and infrared sensors [72, 99]. Inverse models for range sensors usually attribute high probability of occupancy for grid cells that overlap with detected range, and low probability for grid cells in between this range and the sensor. These functions can be crafted by hand [69] or learned from sensor data [99].

We already encountered examples of occupancy grid maps in Figures 1a and 5. The maps shown there were built using sonar sensors. Figure 9 gives another example, constructed from laser range finders. In this example, the pose information  $s^t$  was obtained using the hybrid mapping algorithm described in the previous section. The resulting occupancy grid map exhibits a great level of accuracy when compared with a CAD map of the building, shown on the right.

The occupancy grid mapping algorithm enjoys the reputation of being extremely robust and easy to implement, which has contributed to its popularity. Its major shortcoming is the lack of a method for accommodating pose uncertainty. A second deficiency is inherited from the Bayes filter, which assumes independent noise. When sensor noise is strongly correlated, the resulting maps can be erroneous. This is particularly the case when sonar measurements are integrated while the robot stands still. Most implementations remedy this problem by simply discarding all sensor measurements, unless the robot is in motion. A final, more subtle deficiency stems from the independence assumption between multiple grid cells. Such an assumption, while convenient, can lead to inferior maps. See [96] for more details.

### 9 Object Maps

Another family of mapping algorithms described in this paper addresses the problem of building maps composed of basic geometric shapes or objects, such as lines, walls, and so on. In mobile robotics, the idea of representing maps by simple geometric shapes can be traced back to a paper by Chatila and Laumond [15], who proposed to represent 2D maps by collection of lines rather than grids. However, they did not provide a




Figure 10: (a) Polygonal model generated from raw data, not using any geometric shape information. (b) Texture superimposed onto this model.

practical algorithmic solution. Since then, researchers have devised a few practical algorithms that can use object information in the process of mapping, such as [6, 58, 61].


There are four basic advantages of object maps over grid maps: First, object maps can be more compact than occupancy grid maps, especially if the environment is structured. Second, they can also be more accurate, assuming that the basic objects in the approach are adequate to describe the actual objects found in the environment at hand. Third, object representations appear to be necessary for describing dynamic environments where objects might change their location over time. And fourth, object maps are often closer to people's perception of environments than grid maps, thereby facilitating the interaction between humans and robots. However, object maps also suffer a major disadvantage. In particular, they are usually confined to environments that can be expressed through simple geometric shapes and objects. Real environments are complex, and any list of shapes and objects will typically be incomplete. One way to overcome this limitation is to allow for hybrid maps, which represent some parts of the environment via objects and others using grid map-style representations. Another is to broaden the notion of objects, and learn models of object concurrently to learning the map.

A good example of learning with parametric object models is described in [58, 61]. The specific problem addressed in both of these papers is that of constructing three-dimensional maps. The data used for the mapping task is collected by the robot equipped with two 2D laser range finders. One of those 2D sensors is pointed forward to accomplish localization during mapping. A second sensor is pointed upward perpendicular to the robot's motion direction, enabling the robot to scan the 3D structure of the environment as it moves about the environment. Figure 10 shows a slightly pre-processed raw data set of a 3D structure, represented by small polygons that connect adjacent range measurements. This structure was constructed with the help of the hybrid 2D mapping algorithm described in Section 7, to obtain accurate localization. The surface structure in Figure 10 is extremely rugged, reflecting the noise in the sensor measurements. One might be tempted to apply occupancy grid-style techniques for reducing the noise, as in [70]. However, in this specific data set each feature in the environment is sensed at most once, whereas techniques like occupancy grids require that a grid cell can be measured many times, so that information can be integrated using Bayes filters.

The object mapping approach in [58, 61] remedies this problem by assuming that parts of the environment consists of large flat surfaces—which is the one and only type of object that is accommodated in this approach. This assumption is certainly valid for corridor-like environment with flat walls and ceilings. The technical problem, thus, is how to determine the number, sizes, and locations of these surfaces.

Interestingly enough, this problem can be solved with a variant of the expectation maximization algorithm that we already encountered above. EM generates a sequence of object maps that explain the data with increasing accuracy  $m^{[0]}, m^{[1]}, m^{[2]}, \ldots$  Above, the EM algorithm was used to generate maps, where

(a) Polygonal models generated from raw data



**Figure 11**: 3D Model generated (a) from raw sensor data, and (b) using our algorithm, in which 94.6% of all measurements are explained by 7 surfaces. Notice that the model in (b) is much smoother and appears to be more accurate.

the latent variables were robot poses. Here, the poses are known. Instead, the latent variables are correspondence variables that specify which of the measurements were caused by which of the flat surfaces—or whether a measurement was caused by a surface at all. For simplicity, let us assume that each measurement  $z_t$  is a single range measurement which, by virtue of knowing the robot's pose  $s_t$ , can be mapped into 3D coordinates using the standard geometric laws. Let us assume the world contains J flat surfaces, called  $m_1, m_2, \ldots, m_J$ . For now, let us assume J is given, although the work in [58, 61] provides techniques for estimating J along the way (see below). The correspondence variables will be written as  $c_{tj}$  and  $c_{t*}$ , where  $c_{tj}$  is 1 if and only if a measurement  $z_t$  was caused by surface j, and  $c_{t*}$  is 1 if and only if this measurement was not caused by any of the surfaces. The set of all correspondence variables at time t will be denoted by  $c_t$ , and the correspondences leading up to time t by  $c^t$ . Clearly, these variables are not observable. However, it turns out that calculating expectations for these correspondence variables for any given map m is relatively straightforward, as is generating a new improved map under knowledge of these expectations. Thus, the problem lends itself nicely to the EM algorithm.

Applied to this mapping problem, the EM algorithm generates a sequence of maps by maximizing the following expected log likelihood function:

$$m^{[i+1]} = \operatorname{argmax}_{m} E_{c^{t}}[\log p(z^{t}, c^{t} \mid m, s^{t}) \mid m^{[i]}, z^{t}]$$
(19)

Notice the similarity to Equation (13). In both cases, EM maximizes a log-likelihood function over the data  $z^t$  and some hidden variables. In both cases, the hidden variables are integrated out by calculating the expectation over them. However, in the present mapping problem the poses  $s^t$  are known. Instead, the correspondences  $c^t$  are not.

Under the familiar conditional independence assumptions and further mild assumptions on the nature of sensor noise, this expression unfolds to the following one:

$$m^{[i+1]} = \operatorname{argmin}_{m} \sum_{t} \sum_{j} p(c_{tj} \mid m^{[i]}, z_t, s_t) \operatorname{dist}(z_t, m_j)$$
(20)

Here "dist" is the Euclidean distance function, which is obtained by taking the logarithm of a Gaussian noise model. EM maximizes Equation (20) in two steps: The E-step calculates the expectation of the correspondence variables  $p(c_{ij} | m^{[i]}, z_t, s_t)$  and  $p(c_{i*} | m^{[i]}, z_t, s_t)$  for a fixed, given map  $m^{[i]}$ . Put differently, the E-step calculates the probability that a measurement  $z_t$  was caused by any of the surfaces in the present model. The M-step generates a new map  $m^{[i+1]}$  by maximizing the data log likelihood under these fixed expectations. Both steps are mathematically straightforward and can be implemented in closed form [58]. The result, as stated above, is a sequence of maps that successively maximizes the expected log likelihood of the data or, put differently, generates maps that are increasingly accurate.


The basic algorithm in [58] contains two additional ideas. First, while the EM map itself consists exclusively of flat surfaces, the underlying mathematical framework allows for the possibility that measurements are not caused by such surfaces. This makes it possible to include such 'unexplained' measurements into the final map, effectively devising a hybrid approach that integrates flat surfaces with raw polygonal models. This property is important when applying any object-based mapping algorithm in practice.

Second, the EM algorithm provides no answer as to how many surfaces are contained in the world. This is not a trivial question, as it is unclear how small a surface we are willing to accept. The approach in [58] solves this through a Bayesian model selection algorithm, which varies the number of surfaces J in the model concurrently while running EM. The specific approach realizes a Bayesian prior that effectively requires the presence a certain number of measurements in a certain spatial density to warrant the creation of a surface. The algorithm itself is stochastic, seed-starting surfaces at random locations and terminating others whose posterior probabilities, after running EM for a few iterations, do not warrant their existence under the Bayesian prior. The resulting algorithm is a strict maximum likelihood algorithm that generates a single map, which combines large flat surfaces and many small polygons. In a recent paper, the approach was extended as an online algorithm [61].

Figure 11 compares example views, generated without (top row) and with (bottom row) EM and the flat surface model. The object model is 20 times as compact as the original one. In fact, 95% of all original measurements are easily explained by J = 7 flat surfaces. It is also visually much more accurate, due to the fact that the texture is mapped onto a flat surface, instead of a rugged surface like the one shown in Figure 10. The online algorithm described in [61] requires less than two minutes to construct maps of comparable sizes. Clearly, these results are encouraging, though they only hold in cases where the basic geometric object templates describe significant portions of the environment. The remaining challenge is to find richer models that can describe more complex environments than the relatively simple corridor environment.

### **10** Mapping Dynamic Environments

Physical environments change over time. As noted in Section 3, the vast majority of published algorithm make a static world assumption, hence are principally unable to cope with dynamic environments. Some of these algorithms, however, can be modified to cope with *certain* types of changes. For example, the Kalman filter approach is easily adapted to one in which landmarks move slowly over time, on trajectories that resemble—for example—Brownian motion. Technically, this is achieved by adding a Gaussian motion variable into the landmark's location. The effect is an increase in the location uncertainty of each landmark over time, which subsequently may be counteracted by sensing. Such algorithms are popular in the target tracking literature [4, 68, 85]. Similarly, occupancy grid maps may accommodate certain types of motions, by decaying occupancy over time as discussed in [106]. Extensions of occupancy grids exist that can detect frequently-changing locations such as doors [83] and, once detected, quickly estimate their present status during everyday navigation [2]. Nevertheless, the issue of robotic mapping dynamic environments remains poorly explored, and the approaches outlined above cover only a narrow set of cases.



**Figure 12**: (a) Nine occupancy grid maps maps of a changing indoor environment recorded at different points in time. (b) Map, generated by the standard occupancy grid mapping algorithm with static world assumption. (c) Four different objects identified by the Dogma algorithm in seven iterations of EM.

A final algorithm discussed in this paper addresses environment change at its very core. The assumption here is that the environment possesses objects whose locations are static in the short run, but which change over longer periods in time. The static world assumption, thus, may be sufficient to develop snapshots at individual points in time, but it is insufficient to capture the changes that might occur. A motivating example of such a situation is our typical office environment, where the location of furniture and other larger items (e.g., boxes) may frequently change over time.

Biswas and colleagues [6] recently proposed an algorithm called *Dogma*, short for *dynamic occupancy grid mapping algorithm*. As the name suggest, the algorithm is based on the occupancy grid mapping algorithm described in Section 8. On top of that, Dogma learns models of dynamic objects, represented by local, object-specific occupancy grid maps. For example, Dogma may learn the characteristic shape of a chair as represented in occupancy grid maps, and use this as a model of a new object. As the environment is inspected, the algorithm assumes that this object may have moved, and as a result the global occupancy grid map may have changed.

The key challenge for learning models of objects is again a correspondence problem. Figure 12a illustrates this problem. Shown there are nine conventional occupancy grid maps, acquired in the same environment but at different points in time. Clearly, some of the objects move, and not all of the objects are present in all maps. To learn models of the moving objects, the robot has to establish correspondence between the individual footprints found in the occupancy grid maps.

It should come at little surprise that Dogma's method for solving this problem is a variant of the EM algorithm. Similar to the multi-planar object modeling technique, the Dogma algorithm constructs a sequence of object models, denoted  $\theta^{[0]}, \theta^{[1]}, \theta^{[2]}, \ldots$  Each such model  $\theta^{[i]}$  is a collection of local occupancy grid maps, each describing individual objects in the environment. From the locally built occupancy grid maps  $m_t$ , Dogma extracts local object footprints using standard image differencing techniques known from the computer vision literature [109]. The correspondence variables  $c_t$  associate sets of object footprints with sets of objects in the model  $\theta$ . This is again done via maximizing an expected log-likelihood function of the form:

$$\theta^{[i+1]} = \operatorname{argmax}_{\theta} E_{c^{t}}[\log p(m^{t}, c^{t} \mid \theta) \mid \theta^{[i]}, m^{t}]$$
(21)

The exact optimization is subject to a *mutual exclusivity constraint* [23, 75], which specifies that the same object cannot be seen twice in the same map. This constraint is important—as otherwise there may be a tendency to map multiple similar-looking objects to the same object in the model  $\theta$ . The mutual exclusivity constraint is easily incorporated into the E-step of the EM estimation.

A typical trace of Dogma's EM is shown in Figure 12c, starting with a random set of object models on the top, and a final set at the bottom. The number of objects is obtained using a Bayesian model selection criterion similar to the one applied for learning multi-planar maps. Once such an object model is learned, dynamic objects can quickly be identified and their locations updated.

The Dogma algorithm is among the first to address dynamic environments. The idea of learning object models is particularly appealing in environments that chance, since local object characteristics are independent of the location of a particular object. However, Dogma is far from being a general solution to this important problem. In particular, this algorithm is unable to accommodate fast-moving objects such as people, it is limited to objects that can easily be segmented in a pre-processing step, and it cannot handle non-contiguous objects or objects that may change shape. Further research is warranted on more powerful algorithms that can cope with a wider variety of dynamic environments.

### **11** Summary and Open Problems

The goal of this paper was to survey major algorithms in the field of robotic mapping. The major paradigms surveyed here included Kalman filter techniques, approaches based on Dempster's expectation maximization algorithm, occupancy grid techniques, and techniques for learning object models. Emphasis was placed on relating these techniques to each other, to point out their relative strengths and weaknesses.

We believe that the algorithms described in this article are representative examples of the state of the art in robotic mapping, specifically in the area of indoor navigation. It is quite remarkable that virtually all state-of-the-art algorithms in robotic mapping share the same mathematical foundation: They are all probabilistic. Moreover, they are all versions of Bayes filters and an underlying generative probabilistic description of robot motion and perception. This development parallels a much broader trend in mobile robotics, where probabilistic techniques are commonly the method of choice over more ad hoc approaches, such as behavior-based techniques [95].

Overall, the situation in robot mapping is encouraging. After approximately two decades of research, the field has matured to a point where detailed maps of complex environments can be built in real-time, specifically indoors. Many existing techniques are robust to noise and can cope with a large range of environments. Nevertheless, there still exists a large number of challenging open problems worth many more decades of research.

In particular, most published methods assume that the world does not change during mapping. Real environments are dynamic. Despite some initial successes—some of which was discussed in Section 10— we are still far away from practical algorithms for mapping dynamic environments, and from a theoretical framework accompanying such methods. Clearly, the issue has to be addressed if robots shall operate in environments over long periods of time, such as the long-envisioned personal service robots [81, 33, 54, 84]. A viable research goal, thus, would be to develop a lifelong mapping robot, one that is capable of continually

updating its map (and its object models) over its lifetime. We also need technologies for *understanding* environment dynamics, rather than just adapting to changes, so that we can anticipate them.

A second shortcoming of current technology arises from the vast amount of knowledge that we, as people, possess about environments, but that is presently not brought to bear for the mapping problem. The 3D object mapping algorithm exploited one very basic piece of information, namely the frequent occurrence of large flat surfaces in corridor-type environments. Clearly, we have tremendous knowledge about the objects that surround us in typical indoor environment, the vegetation objects in outdoor environment, the objects found on the sea bed, and so on. In many cases, we have additional information about a specific environment, such as satellite imagery or architectural blueprints. Methods are needed that can make use of such information during mapping.

From a statistical point of view, the holy grail of mapping is to calculate full posteriors over maps, robot poses, and object models, under hard problems such as unknown correspondences. While this problem is hard and effectively unsolved even for static environments, it is even more challenging for dynamic environments. At present, it is unclear if calculating posteriors is feasible for reasonably complex problems at all, or if we will have to resort to solutions such as the EM algorithm, which maximize likelihood and are subjects to local maxima.

This article placed considerably little emphasis on multi-robot collaboration during mapping. Clearly, many envisioned operational scenarios involved teams of robots [63, 74, 90], and using multiple collaborative robot for building maps is clearly a worthwhile research goal. Existing techniques work well if the relative starting positions of all robots are known [12, 89], as the existence of multiple robots simply adds a few dimension to the statistical mapping problem. However, building reasonable maps if the relative initial position of the robots is unknown is largely an open problem. A complicating factor in multi-robot mapping is that the overlap of the maps acquired locally by the robots may be unknown. This makes it challenging to estimate the relative location of the robots as they acquire local map information. Moreover, if robots can detect each other [35], complex correspondence problems may arise related to the identification of individual robots.

Another dimension worth exploring is the topic of unstructured environments. Most examples in this survey focused on indoor environments, which possess a lot of structure. Outdoor, underwater, and planetary environments also possess some structure, but come in a much larger variety. In the extreme, the environment may be entirely unstructured, such as piles of rubble that a robot might want to explore after a natural disaster or a terrorist attack. Many of the techniques described in this paper are inapplicable. Extending existing mapping techniques to such environments is therefore an important goal of ongoing research.

Finally, none of the approaches reviewed in this article addresses the issue of robot control. The ultimate goal of robotics is to make robots do the right thing. During map acquisition, this might mean to control the exploration of the robot(s) acquiring the data. In a broader context, this issue involves the question of what elements of the environment have to be modeled for successfully enabling a robot to perform its task therein. While these issues have been addressed for decades in ad hoc ways, little is known about the general interplay between mapping and control under uncertainty.

In summary, it is difficult to imagine a truly autonomous robot that would not be able to acquire a model of its environment. This list provides only a sample of important open problems. We hope that this article documents why we believe that robot mapping will continue to be a highly active and viable research area, with significant relevance to the goal of building truly autonomous robots.

### References

[1] P.K. Allen and Ioannis Stamos. Integration of range and image sensing for photorealistic 3D modeling. In *Proceedings of the IEEE International Conference on Robotics and Automation (ICRA)*, pages 1435–1440, 2000.

- [2] D. Avots, E. Lim, R. Thibaux, and S. Thrun. A probabilistic technique for simultaneous localization and door state estimation with mobile robots in dynamic environments. Submitted for publication, 2002.
- [3] R. Bajcsy, G. Kamberova, and Lucien Nocera. 3D reconstruction of environments for virtual reconstruction. In Proc. of the 4th IEEE Workshop on Applications of Computer Vision, 2000.
- [4] Y. Bar-Shalom and T. E. Fortmann. Tracking and Data Association. Academic Press, 1998.
- [5] S. Becker and M. Bove. Semiautomatic 3-D model extraction from uncalibrated 2-D camera views. In Proc. of the SPIE Symposium on Electronic Imaging, San Jose, 1995.
- [6] R. Biswas, B. Limketkai, S. Sanner, and S. Thrun. Towards object mapping in dynamic environments with mobile robots. Submitted for publication, 2002.
- [7] J. Borenstein, B. Everett, and L. Feng. Navigating Mobile Robots: Systems and Techniques. A. K. Peters, Ltd., Wellesley, MA, 1996.
- [8] J. Borenstein and Y. Koren. The vector field histogram fast obstacle avoidance for mobile robots. *IEEE Journal of Robotics and Automation*, 7(3):278–288, June 1991.
- [9] J. Buhmann, W. Burgard, A.B. Cremers, D. Fox, T. Hofmann, F. Schneider, J. Strikos, and S. Thrun. The mobile robot Rhino. AI Magazine, 16(1), 1995.
- [10] W. Burgard, A.B. Cremers, D. Fox, D. Hähnel, G. Lakemeyer, D. Schulz, W. Steiner, and S. Thrun. Experiences with an interactive museum tour-guide robot. *Artificial Intelligence*, 114(1-2):3–55, 1999.
- [11] W. Burgard, D. Fox, H. Jans, C. Matenar, and S. Thrun. Sonar-based mapping of large-scale mobile robot environments using EM. In *Proceedings of the International Conference on Machine Learning*, Bled, Slovenia, 1999.
- [12] W. Burgard, D. Fox, M. Moors, R. Simmons, and S. Thrun. Collaborative multi-robot exploration. In *Proceedings of the IEEE International Conference on Robotics and Automation (ICRA)*, San Francisco, CA, 2000. IEEE.
- [13] J.A. Castellanos, J.M.M. Montiel, J. Neira, and J.D. Tardós. The SPmap: A probabilistic framework for simultaneous localization and map building. *IEEE Transactions on Robotics and Automation*, 15(5):948–953, 1999.
- [14] J.A. Castellanos and J.D. Tardós. Mobile Robot Localization and Map Building: A Multisensor Fusion Approach. Kluwer Academic Publishers, Boston, MA, 2000.
- [15] R. Chatila and J.-P. Laumond. Position referencing and consistent world modeling for mobile robots. In Proceedings of the 1985 IEEE International Conference on Robotics and Automation, 1985.
- [16] Y.-Q. Cheng, E. Riseman, X. Wang, R. Collins, and A. Hanson. Three-dimensional reconstruction of points and lines with unknown correspondence across images. *International Journal of Computer Vision*, 2000.
- [17] H. Choset. Sensor Based Motion Planning: The Hierarchical Generalized Voronoi Graph. PhD thesis, California Institute of Technology, 1996.
- [18] H. Choset and J.W. Burdick. Sensor Based Planning: The Hierarhical Generalized Voronoi Graph. In *Proc. Workshop on Algorithmic Foundations of Robotics*, Toulouse, France, 1996.
- [19] I.J. Cox and J.J. Leonard. Modeling a dynamic environment using a Bayesian multiple hypothesis approach. Artificial Intelligence, 66:311–344, 1994.
- [20] M. Csorba. Simultaneous Localisation and Map Building. PhD thesis, University of Oxford, 1997.
- [21] P.E. Debevec, C.J. Taylor, and J. Malik. Modeling and rendering architecture from photographs. In *Proc. of the 23rd International Conference on Computer Graphics and Interactive Techniques (SIGGRAPH)*, 1996.
- [22] F. Dellaert, D. Fox, W. Burgard, and S. Thrun. Monte carlo localization for mobile robots. In *Proceedings of the IEEE International Conference on Robotics and Automation (ICRA)*, 1999.
- [23] F. Dellaert, S.M. Seitz, C. Thorpe, and S. Thrun. EM, MCMC, and chain flipping for structure from motion with unknown correspondence. *Machine Learning*, 2000. To appear.
- [24] A.P. Dempster, A.N. Laird, and D.B. Rubin. Maximum likelihood from incomplete data via the EM algorithm. *Journal of the Royal Statistical Society, Series B*, 39(1):1–38, 1977.
- [25] G. Dissanayake, H. Durrant-Whyte, and T. Bailey. A computationally efficient solution to the simultaneous localisation and map building (SLAM) problem. Working notes of ICRA'2000 Workshop W4: Mobile Robot Navigation and Mapping, April 2000.
- [26] G. Dissanayake, P. Newman, S. Clark, H.F. Durrant-Whyte, and M. Csorba. An experimental and theoretical investigation into simultaneous localisation and map building (SLAM). In P. Corke and J. Trevelyan, editors, *Lecture Notes in Control* and Information Sciences: Experimental Robotics VI, pages 265–274, London, 2000. Springer Verlag.
- [27] G. Dissanayake, P. Newman, S. Clark, H.F. Durrant-Whyte, and M. Csorba. A solution to the simultaneous localisation and map building (SLAM) problem. *IEEE Transactions of Robotics and Automation*, 2001. In Press.
- [28] A. Doucet, J.F.G. de Freitas, and N.J. Gordon, editors. Sequential Monte Carlo Methods In Practice. Springer Verlag, New York, 2001.

- [29] A Doucet, N. de Freitas, K. Murphy, and S. Russell. Rao-Blackwellised particle filtering for dynamic Bayesian networks. In Proceedings of the Sixteenth Conference on Uncertainty in Artificial Intelligence, pages 176–183, Stanford, 2000.
- [30] H. Durrant-Whyte, S. Majumder, S. Thrun, M. de Battista, and S. Scheding. A Bayesian algorithm for simultaneous localization and map building. In *Proceedings of the 10th International Symposium of Robotics Research (ISRR'01)*, Lorne, Australia, 2001.
- [31] A. Elfes. Sonar-based real-world mapping and navigation. *IEEE Journal of Robotics and Automation*, RA-3(3):249–265, June 1987.
- [32] A. Elfes. Occupancy Grids: A Probabilistic Framework for Robot Perception and Navigation. PhD thesis, Department of Electrical and Computer Engineering, Carnegie Mellon University, 1989.
- [33] G. Engelberger. Services. In Shimon Y. Nof, editor, *Handbook of Industrial Robotics*, chapter 64., pages 1201–1212. John Wiley and Sons, 2nd edition, 1999.
- [34] S. Engelson and D. McDermott. Error correction in mobile robot map learning. In Proceedings of the 1992 IEEE International Conference on Robotics and Automation, pages 2555–2560, Nice, France, May 1992.
- [35] D. Fox, W. Burgard, H. Kruppa, and S. Thrun. A probabilistic approach to collaborative multi-robot localization. Autonomous Robots, 8(3), 2000.
- [36] D. Fox, W. Burgard, and S. Thrun. Markov localization for mobile robots in dynamic environments. *Journal of Artificial Intelligence Research*, 11:391–427, 1999.
- [37] H. H. Gonzalez-Banos and J. C. Latombe. Navigation strategies for exploring indoor environments. *International Journal of Robotics Research*, 2002. to appear.
- [38] J. Guivant and E. Nebot. Optimization of the simultaneous localization and map building algorithm for real time implementation. *IEEE Transaction of Robotic and Automation*, May 2001. In press.
- [39] J.-S. Gutmann. Robuste Navigation Autonomer Mobiler Systeme. Akademische Verlagsgesellschaft Aka, Berlin, Germany, 2000. In German.
- [40] J.-S. Gutmann and K. Konolige. Incremental mapping of large cyclic environments. In Proceedings of the IEEE International Symposium on Computational Intelligence in Robotics and Automation (CIRA), 2000.
- [41] J.-S. Gutmann and B. Nebel. Navigation mobiler roboter mit laserscans. In *Autonome Mobile Systeme*. Springer Verlag, Berlin, 1997.
- [42] D. Guzzoni, A. Cheyer, L. Julia, and K. Konolige. Many robots make short work. AI Magazine, 18(1):55–64, 1997.
- [43] S.E. Hakim and P. Boulanger. Sensor based creation of indoor virtual environment models. In *Proc. of the 4th Internetional Conference on Virtual Systems and Multimedia (VSMM)*, 1997.
- [44] L. Iocchi, K. Konolige, and M. Bajracharya. Visually realistic mapping of a planar environment with stereo. In *Proceesings of the 2000 International Symposium on Experimental Robotics*, Waikiki, Hawaii, 2000.
- [45] A.M. Jazwinsky. Stochastic Processes and Filtering Theory. Academic, New York, 1970.
- [46] P. Jensfelt and S. Kristensen. Active global localisation for a mobile robot using multiple hypothesis tracking. In *Proceedings of the IJCAI Workshop on Reasoning with Uncertainty in Robot Navigation*, pages 13–22, Stockholm, Sweden, 1999. IJCAI.
- [47] S. J. Julier and J. K. Uhlmann. A new extension of the Kalman filter to nonlinear systems. In *In Proceedings of AeroSense: The 11th International Symposium on Aerospace/Defence Sensing, Simulation and Controls*, 1997.
- [48] L.P. Kaelbling, M.L. Littman, and A.R. Cassandra. Planning and acting in partially observable stochastic domains. Artificial Intelligence, 101(1-2):99–134, 1998.
- [49] R. E. Kalman. A new approach to linear filtering and prediction problems. *Trans. ASME, Journal of Basic Engineering*, 82:35–45, 1960.
- [50] K. Konolige, J.-S. Gutmann, D. Guzzoni, R. Ficklin, and K. Nicewarner. A mobile robot sense net. In Proceedings of SPIE 3839 Sensor Fusion and Decentralized Control in Robotic Systems II, Boston, September 1999.
- [51] D. Kortenkamp, R.P. Bonasso, and R. Murphy, editors. AI-based Mobile Robots: Case studies of successful robot systems, Cambridge, MA, 1998. MIT Press.
- [52] D. Kortenkamp and T. Weymouth. Topological mapping for mobile robots using a combination of sonar and vision sensing. In Proceedings of the Twelfth National Conference on Artificial Intelligence, pages 979–984, Menlo Park, July 1994. AAAI, AAAI Press/MIT Press.
- [53] B. Kuipers and Y.-T. Byun. A robot exploration and mapping strategy based on a semantic hierarchy of spatial representations. *Journal of Robotics and Autonomous Systems*, 8:47–63, 1991.
- [54] G. Lacey and K.M. Dawson-Howe. The application of robotics to a mobility aid for the elderly blind. *Robotics and Autonomous Systems*, 23:245–252, 1998.

- [55] J.J. Leonard, H.F. Durrant-Whyte, and I.J. Cox. Dynamic map building for an autonomous mobile robot. *International Journal of Robotics Research*, 11(4):89–96, 1992.
- [56] J.J. Leonard and H.J.S. Feder. A computationally efficient method for large-scale concurrent mapping and localization. In J. Hollerbach and D. Koditschek, editors, *Proceedings of the Ninth International Symposium on Robotics Research*, Salt Lake City, Utah, 1999.
- [57] J. Liu and R. Chen. Sequential monte carlo methods for dynamic systems. *Journal of the American Statistical Association*, 93:1032–1044, 1998.
- [58] Y. Liu, R. Emery, D. Chakrabarti, W. Burgard, and S. Thrun. Using EM to learn 3D models with mobile robots. In *Proceedings of the International Conference on Machine Learning (ICML)*, 2001.
- [59] W.S. Lovejoy. A survey of algorithmic methods for partially observable markov decision processes. Annals of Operations Research, 28(1):47–65, 1991.
- [60] F. Lu and E. Milios. Globally consistent range scan alignment for environment mapping. Autonomous Robots, 4:333–349, 1997.
- [61] C. Martin and S. Thrun. Online acquisition of compact volumetric maps with mobile robots. In *IEEE International Conference on Robotics and Automation (ICRA)*, Washington, DC, 2002. ICRA.
- [62] M. J. Matarić. A distributed model for mobile robot environment-learning and navigation. Master's thesis, MIT, Cambridge, MA, January 1990. also available as MIT AI Lab Tech Report AITR-1228.
- [63] M. J Matarić. Reinforcement learning in the multi-robot domain. Autonomous Robots, 4(1):73–83, January 1997.
- [64] P. Maybeck. Stochastic Models, Estimation, and Control, Volume 1. Academic Press, Inc, 1979.
- [65] G.J. McLachlan and T. Krishnan. *The EM Algorithm and Extensions*. Wiley Series in Probability and Statistics, New York, 1997.
- [66] George E Monahan. A survey of partially observable markov decision processes: Theory, models, and algorithms. *Management Science*, 28(1):1–16, 1982.
- [67] M. Montemerlo, S. Thrun, D. Koller, and B. Wegbreit. FastSLAM: A factored solution to the simultaneous localization and mapping problem. Submitted for publication, 2002.
- [68] M. Montemerlo, W. Whittaker, and S. Thrun. Conditional particle filters for simultaneous mobile robot localization and people-tracking. In *IEEE International Conference on Robotics and Automation (ICRA)*, Washington, DC, 2002. ICRA.
- [69] H. P. Moravec. Sensor fusion in certainty grids for mobile robots. AI Magazine, 9(2):61–74, 1988.
- [70] H.P. Moravec and M.C. Martin. Robot navigation by 3D spatial evidence grids. Mobile Robot Laboratory, Robotics Institute, Carnegie Mellon University, 1994.
- [71] K. Murphy and S. Russell. Rao-Blackwellized particle filtering for dynamic Bayesian networks. In A. Doucet, N. de Freitas, and Gordon. N., editors, *Sequential Monte Carlo Methods in Practice*, pages 499–516. Springer Verlag, 2001.
- [72] D. Murray and J. Little. Interpreting stereo vision for a mobile robot. Autonomous Robots, 2001. To Appear.
- [73] P. Newman. On the Structure and Solution of the Simultaneous Localisation and Map Building Problem. PhD thesis, Australian Centre for Field Robotics, University of Sydney, Sydney, Australia, 2000.
- [74] L. E. Parker. On the design of behavior-based multi-robot teams. Journal of Advanced Robotics, 10(6), 1996.
- [75] H. Pasula, S. Russell, M. Ostland, and Y. Ritov. Tracking many objects with many sensors. In *Proceedings of the Sixteenth International Joint Conference on Artificial Intelligence (IJCAI)*, Stockholm, Sweden, 1999. IJCAI.
- [76] D. Pierce and B. Kuipers. Learning to explore and build maps. In *Proceedings of the Twelfth National Conference on Artificial Intelligence*, pages 1264–1271, Menlo Park, July 1994. AAAI, AAAI Press/MIT Press.
- [77] M. Pitt and N. Shephard. Filtering via simulation: auxiliary particle filter. *Journal of the American Statistical Association*, 94:590–599, 1999.
- [78] L. R. Rabiner. A tutorial on hidden markov models and selected applications in speech recognition. In *Proceedings of the IEEE*. IEEE, 1989. IEEE Log Number 8825949.
- [79] J. Reuter. Mobile robot self-localization using PDAB. In *Proceedings of the IEEE International Conference on Robotics and Automation (ICRA)*, San Francisco, CA, 2000. IEEE.
- [80] S.I. Roumeliotis and G.A. Bekey. Bayesian estimation and Kalman filtering: A unified framework for mobile robot localization. In *Proceedings of the IEEE International Conference on Robotics and Automation (ICRA)*, pages 2985–2992, San Francisco, CA, 2000. IEEE.
- [81] N. Roy, G. Baltus, D. Fox, F. Gemperle, J. Goetz, T. Hirsch, D. Magaritis, M. Montemerlo, J. Pineau, J. Schulte, and S. Thrun. Towards personal service robots for the elderly. In *Proceedings of the Workshop on Interactive Robotics and Entertainment (WIRE)*, Pittsburgh, PA, 2000. Carnegie Mellon University.
- [82] S. Russell and P. Norvig. Artificial Intelligence: A Modern Approach. Prentice Hall, Englewood Cliffs, NJ, 1995.

- [83] F. E. Schneider. Sensorinterpretation und Kartenerstellung f
  ür mobile Roboter. Master's thesis, Dept. of Computer Science III, University of Bonn, 53117 Bonn, December 1994. In German.
- [84] R.D. Schraft and G. Schmierer. Serviceroboter. Springer verlag, 1998. In German.
- [85] D. Schulz, W. Burgard, D. Fox, and A. Cremers. Tracking multiple moving targets with a mobile robot using particles filters and statistical data association. In *Proceedings of the IEEE International Conference on Robotics and Automation*, Seoul, Korea, 2001.
- [86] H. Shatkay. Learning Models for Robot Navigation. PhD thesis, Computer Science Department, Brown University, Providence, RI, 1998.
- [87] H Shatkay and L. Kaelbling. Learning topological maps with weak local odometric information. In *Proceedings of IJCAI-*97. IJCAI, Inc., 1997.
- [88] H. Shum, M. Han, and R. Szeliski. Interactive construction of 3D models from panoramic mosaics. In Proc. of the International Conference on Computer Vision and Pattern Recognition (CVPR), 1998.
- [89] R. Simmons, D. Apfelbaum, W. Burgard, M. Fox, D. an Moors, S. Thrun, and H. Younes. Coordination for multi-robot exploration and mapping. In *Proceedings of the AAAI National Conference on Artificial Intelligence*, Austin, TX, 2000. AAAI.
- [90] R. Simmons, D. Apfelbaum, D. Fox, R.P. Goldmann, K.Z. Haigh, D.J. Musliner, M. Pelican, and S. Thrun. Coordinated deployment of multiple heterogeneous robots. In *Proceedings of the IEEE/RSJ International Conference on Intelligent Robots and Systems (IROS)*, 2000.
- [91] R. Smith, M. Self, and P. Cheeseman. Estimating uncertain spatial relationships in robotics. In I.J. Cox and G.T. Wilfong, editors, *Autonomous Robot Vehnicles*, pages 167–193. Springer-Verlag, 1990.
- [92] R. C. Smith and P. Cheeseman. On the representation and estimation of spatial uncertainty. Technical Report TR 4760 & 7239, SRI, 1985.
- [93] E. Sondik. The Optimal Control of Partially Observable Markov Processes. PhD thesis, Stanford University, 1971.
- [94] S. Thrun. Exploration and model building in mobile robot domains. In E. Ruspini, editor, *Proceedings of the IEEE International Conference on Neural Networks*, pages 175–180, San Francisco, CA, 1993. IEEE Neural Network Council.
- [95] S. Thrun. Is robotics going statistics? The field of probabilistic robotics. Communications of the ACM, 2001. to appear.
- [96] S. Thrun. Learning occupancy grids with forward models. In *Proceedings of the Conference on Intelligent Robots and Systems (IROS'2001)*, Hawaii, 2001.
- [97] S. Thrun. A probabilistic online mapping algorithm for teams of mobile robots. *International Journal of Robotics Research*, 20(5):335–363, 2001.
- [98] S. Thrun, M. Beetz, M. Bennewitz, W. Burgard, A.B. Cremers, F. Dellaert, D. Fox, D. Hähnel, C. Rosenberg, N. Roy, J. Schulte, and D. Schulz. Probabilistic algorithms and the interactive museum tour-guide robot minerva. *International Journal of Robotics Research*, 19(11):972–999, 2000.
- [99] S. Thrun, A. Bücken, W. Burgard, D. Fox, T. Fröhlinghaus, D. Henning, T. Hofmann, M. Krell, and T. Schmidt. Map learning and high-speed navigation in RHINO. In D. Kortenkamp, R.P. Bonasso, and R Murphy, editors, *AI-based Mobile Robots: Case Studies of Successful Robot Systems*. MIT Press, 1998.
- [100] S. Thrun, W. Burgard, and D. Fox. A real-time algorithm for mobile robot mapping with applications to multi-robot and 3D mapping. In *Proceedings of the IEEE International Conference on Robotics and Automation (ICRA)*, San Francisco, CA, 2000. IEEE.
- [101] S. Thrun, D. Fox, and W. Burgard. A probabilistic approach to concurrent mapping and localization for mobile robots. *Machine Learning*, 31:29–53, 1998. also appeared in Autonomous Robots 5, 253–271 (joint issue).
- [102] M. C. Torrance. Natural communication with robots. Master's thesis, MIT Department of Electrical Engineering and Computer Science, Cambridge, MA, January 1994.
- [103] G. Welch and G. Bishop. An introduction to the Kalman filter. Technical Report TR 95-041, University of North Carolina, Department of Computer Science, 1995.
- [104] S. Williams, G. Dissanayake, and H.F. Durrant-Whyte. Towards terrain-aided navigation for underwater robotics. Advanced Robotics, 15(5), 2001.
- [105] B. Yamauchi and R. Beer. Spatial learning for navigation in dynamic environments. *IEEE Transactions on Systems, Man, and Cybernetics Part B: Cybernetics*, Special Issue on Learning Autonomous Robots, 1996. also located at http://www.aic.nrl.navy.mil/~yamauchi/.
- [106] B. Yamauchi and P. Langley. Place recognition in dynamic environments. Journal of Robotic Systems, 14(2):107–120, 1997.
- [107] B. Yamauchi, P. Langley, A.C. Schultz, J. Grefenstette, and W. Adams. Magellan: An integrated adaptive architecture for mobile robots. Technical Report 98-2, Institute for the Study of Learning and Expertise (ISLE), Palo Alto, CA, May 1998.

- [108] U.R. Zimmer. Robust world-modeling and navigation in a real world. *Neurocomputing*, 13(2–4), 1996.
- [109] S.W. Zucker. Region growing: Childhood and adolescence. Comput. Graphics Image Processing, 5:382–399, 1976.