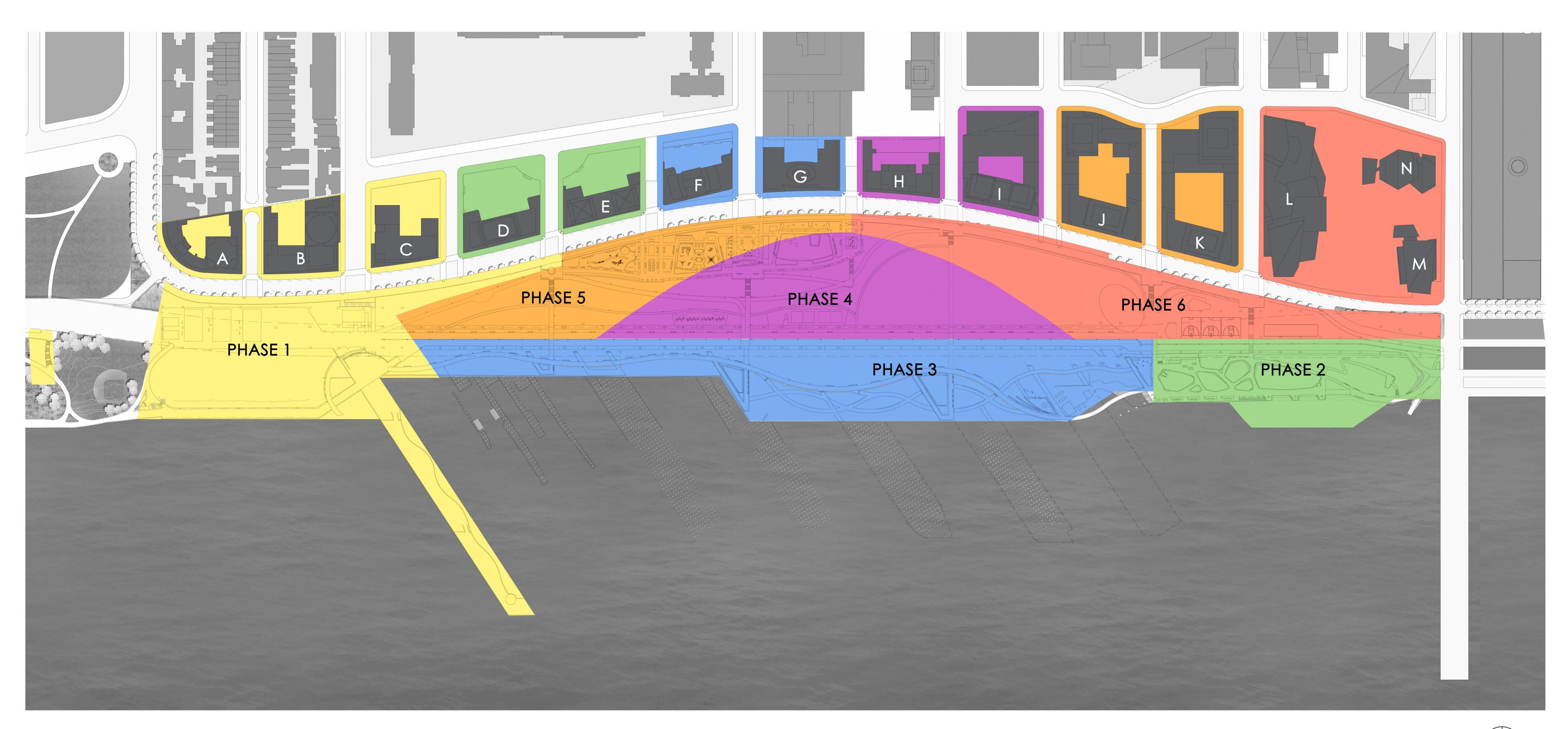






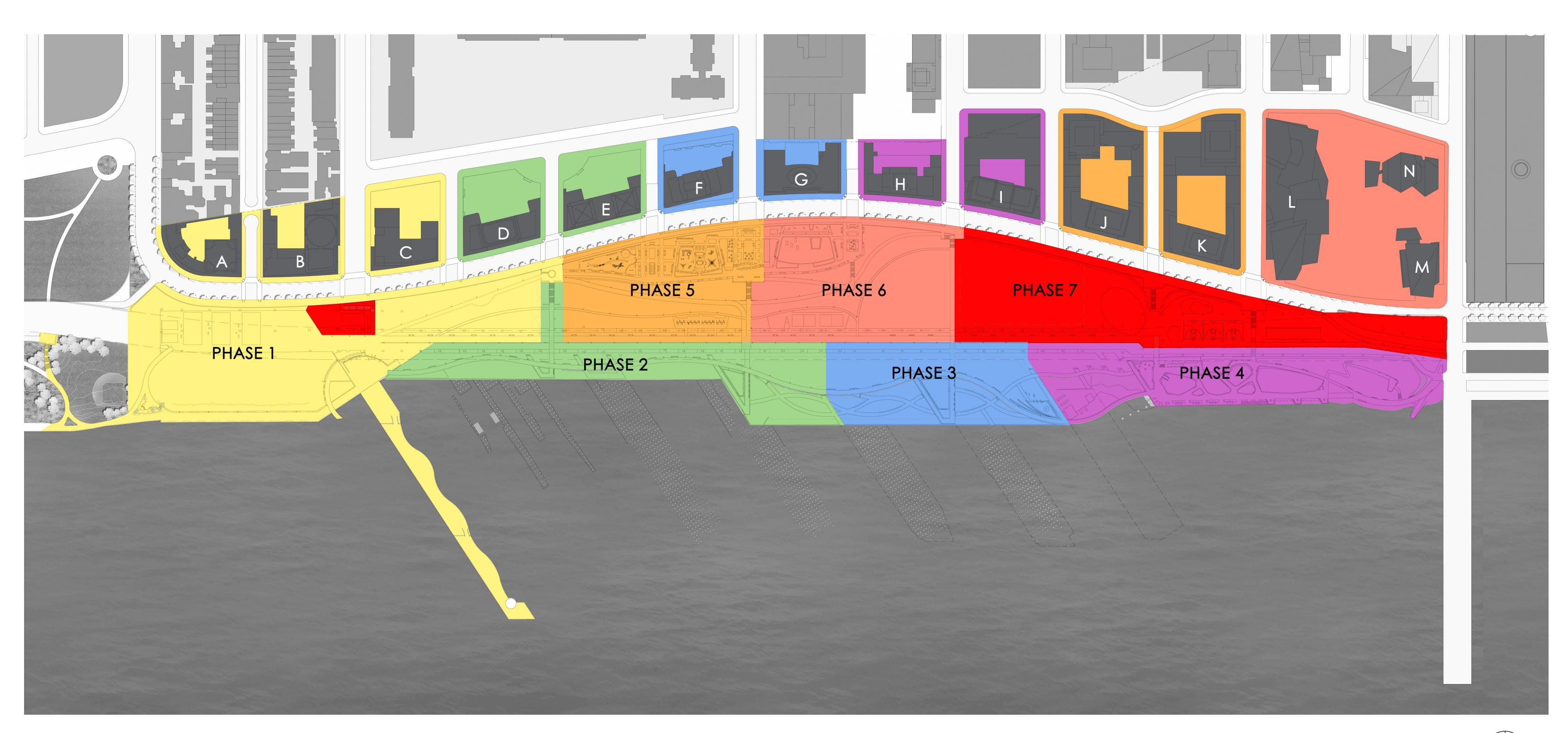
SITE HISTORY thomasbalseyassociates



thomas bals eyassociates

1992 PARK PHASING DIAGRAM

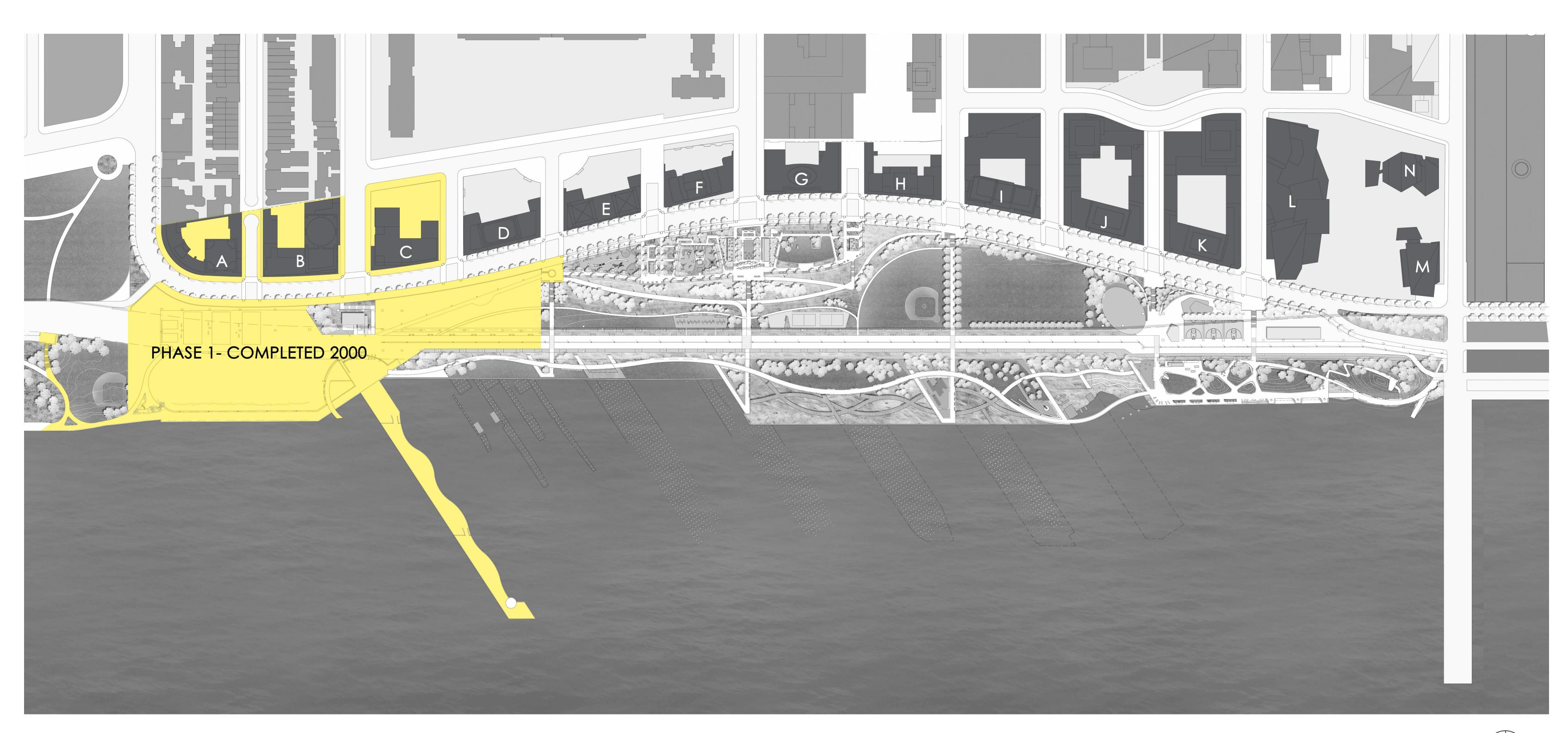




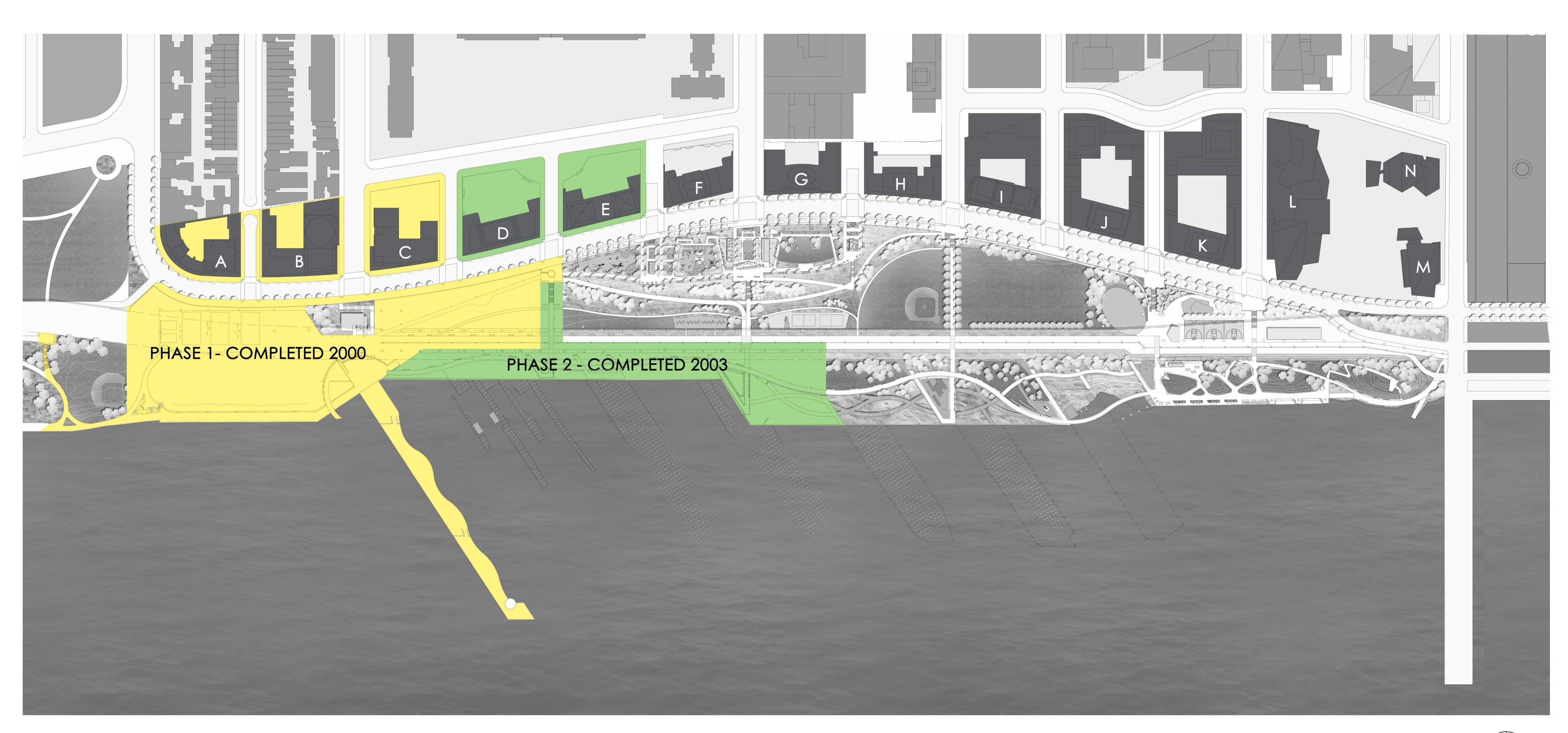
thomasbalsleyassociates

2001 PARK PHASING DIAGRAM





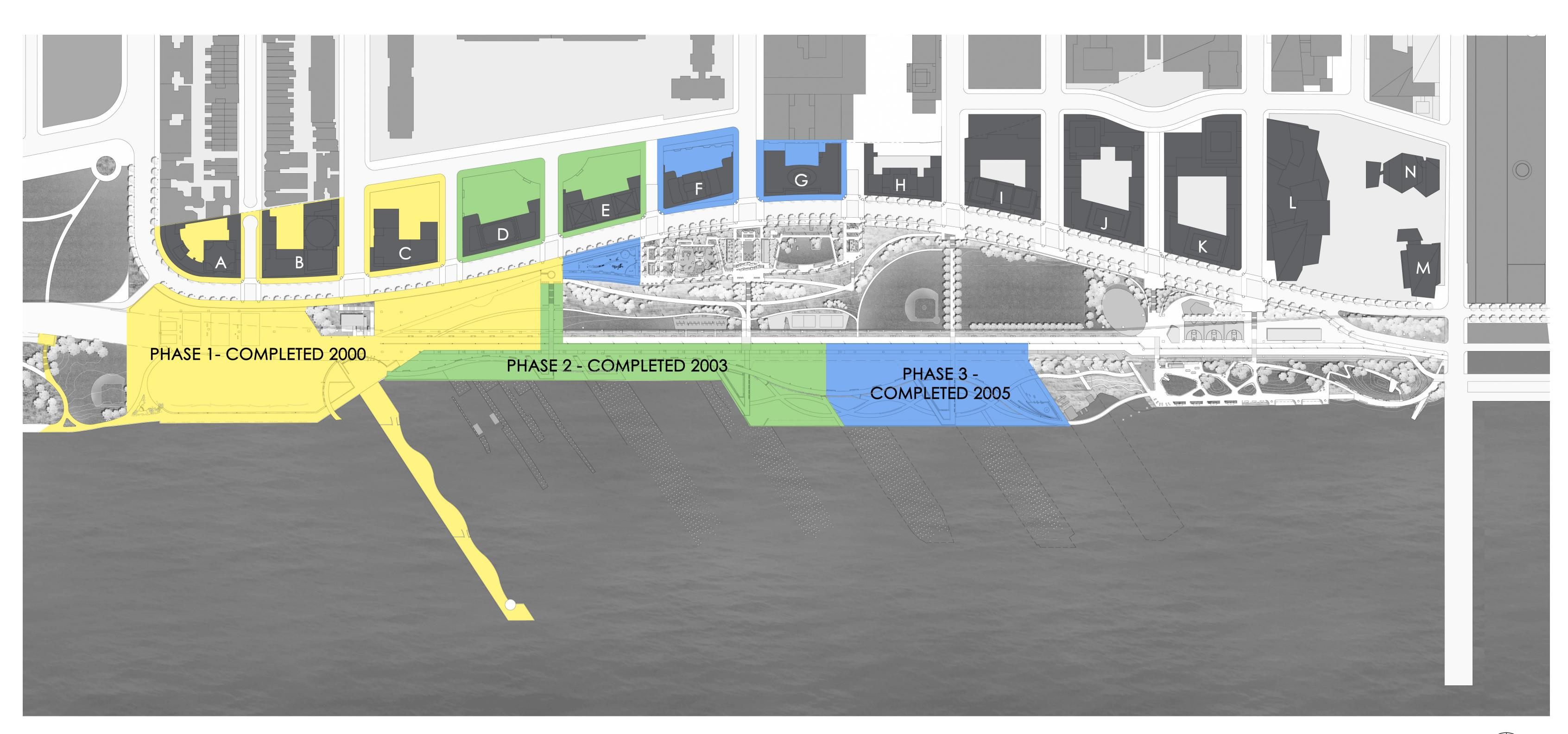
PHASE 1 PARK COMPLETION thomas balsey associates



thomasbalsleyassociates

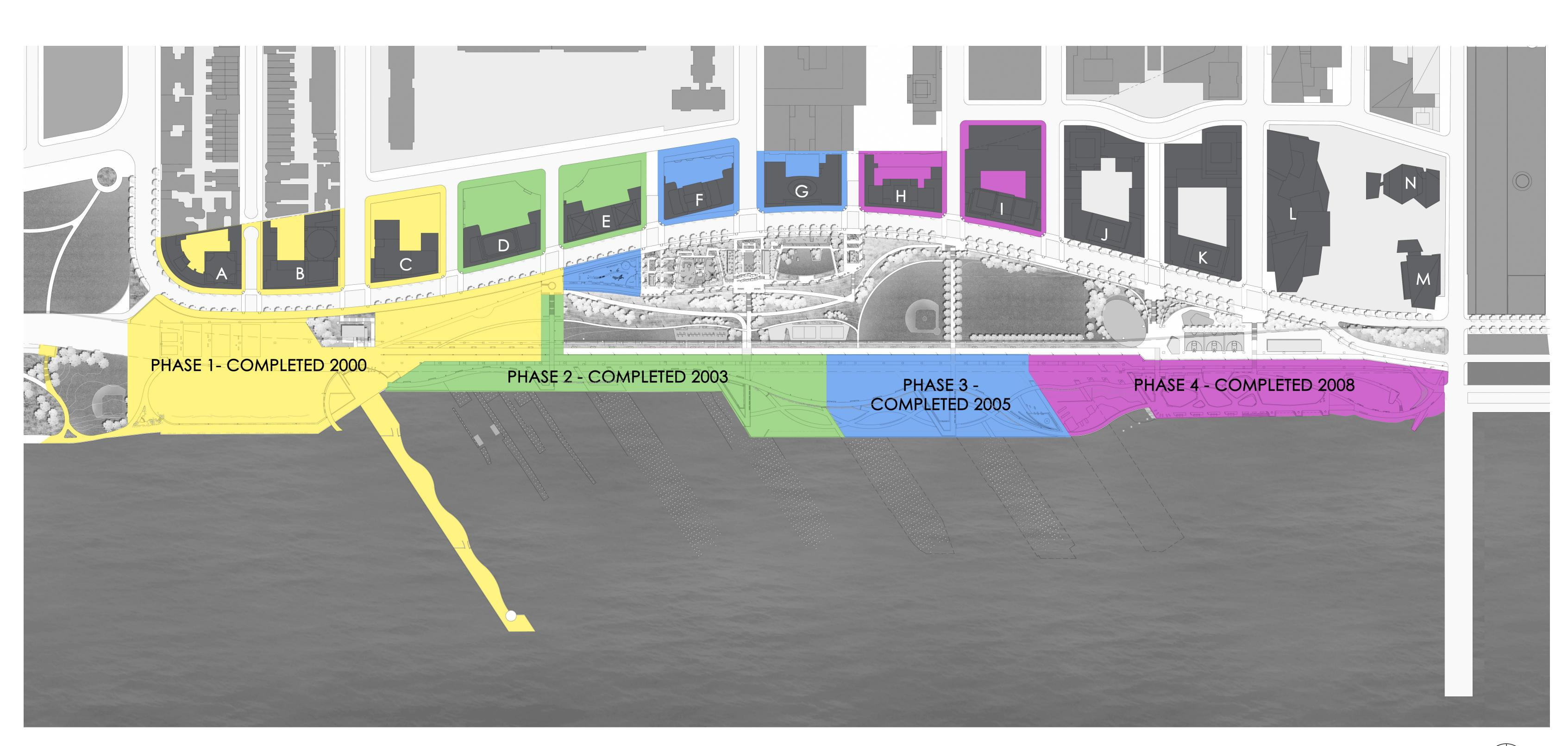
PHASE 2 PARK COMPLETION

N (



thomas **balsley**associates

PHASE 3 PARK COMPLETION




thomas balsey associates

PHASE 4 PARK COMPLETION




2009 AERIAL IMAGE OF EXISTING PARK thomasbalsleyassociates






AERIAL IMAGE 1992 PARK PHASING thomasbalsleyassociates

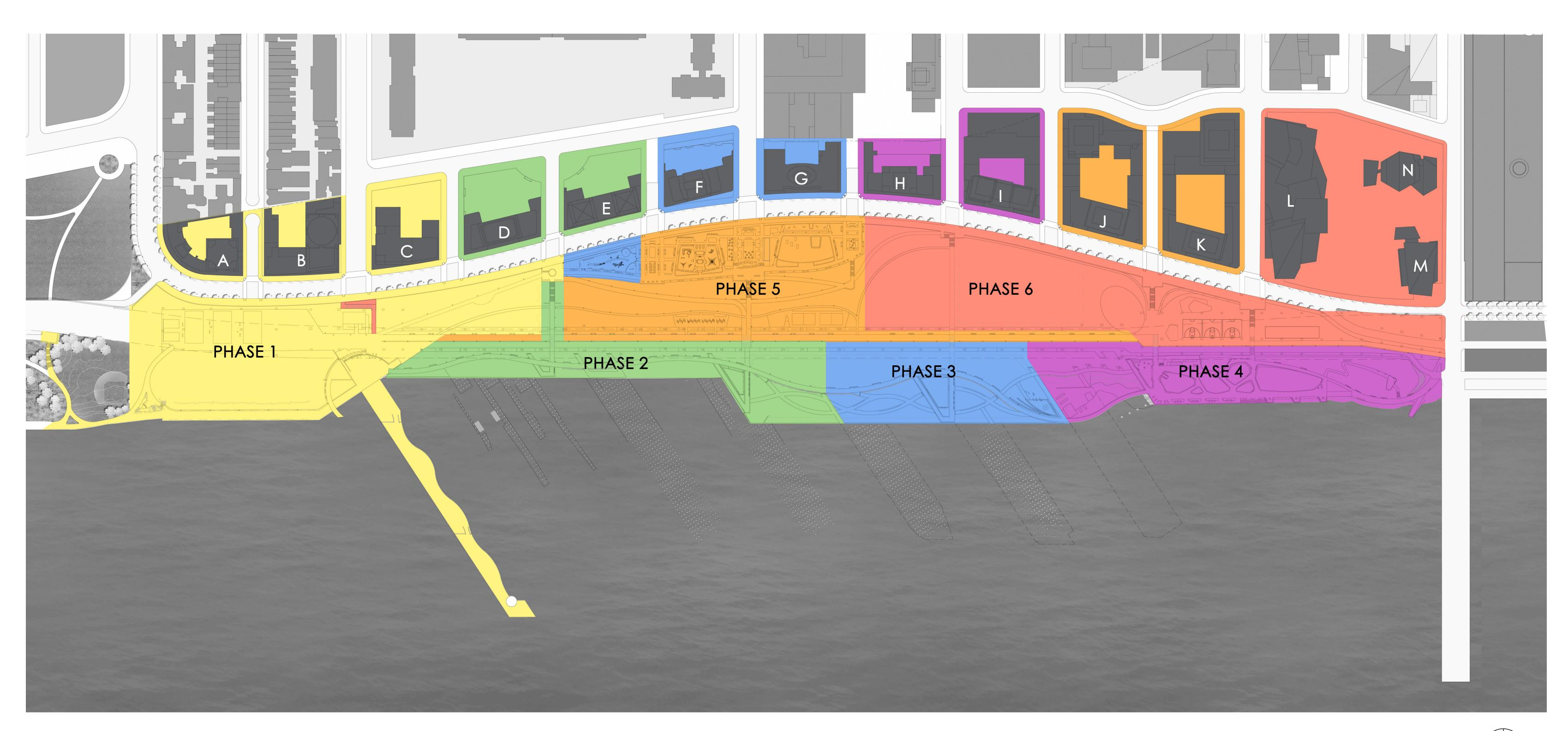




AERIAL IMAGE 2001 PARK PHASING thomasbalseyassociates



AERIAL IMAGE OF PROPOSED PARK PHASING thomasbalseyassociates




thomasbalsleyassociates

CURRENT PARK PHASING DIAGRAM



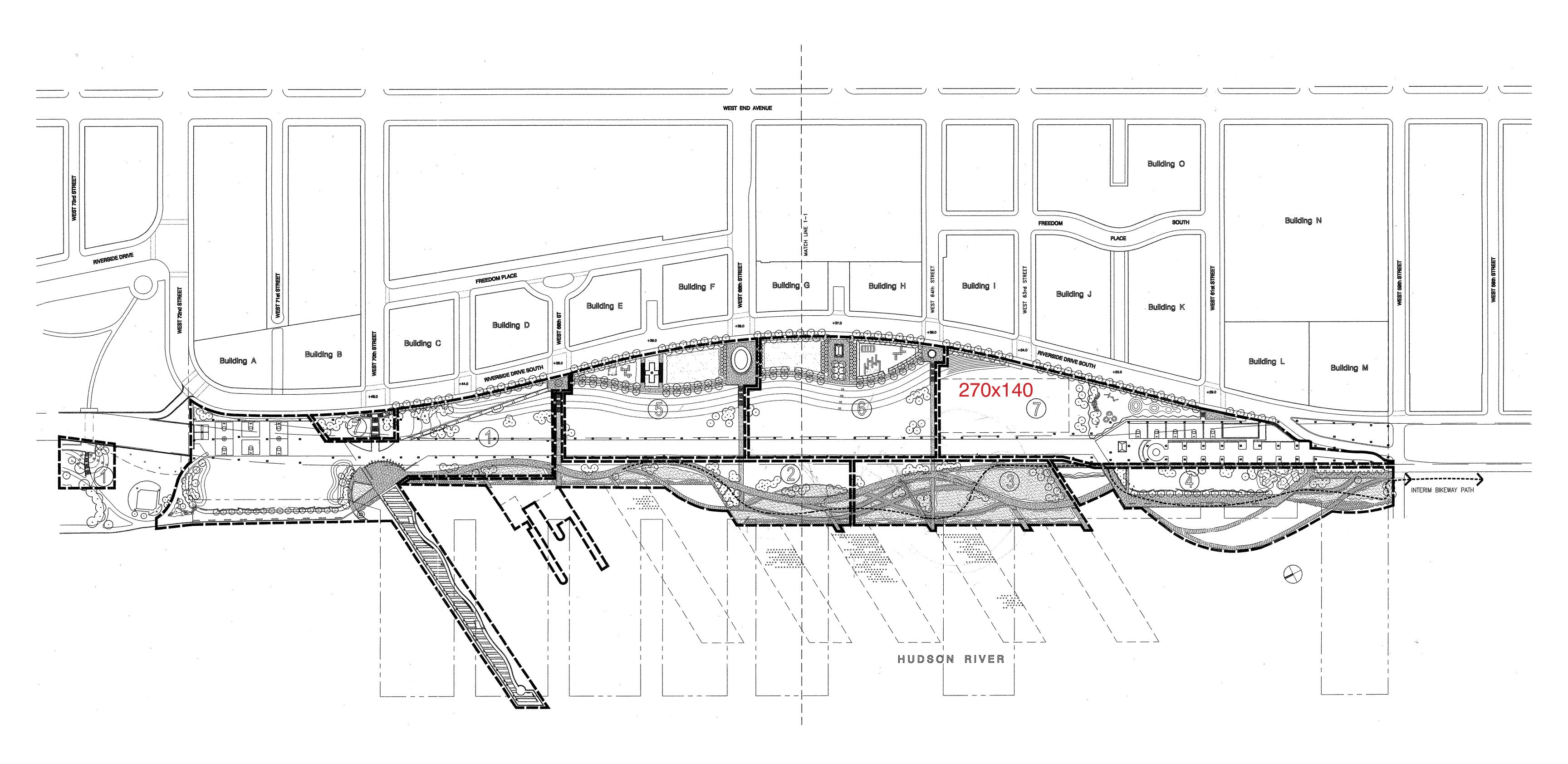




EXISTING CONDITIONS AT PROPOSED PH6 AREA

thomasbalseyassociates





thomasbalsleyassociates

ORIGINAL OVERALL PARK PLAN



thomas bals eyassociates

OVERALL PARK PLAN







OVERALL PARK CIRCULATION DIAGRAM

ADA PEDETRIAN RAMP BIKE PATH / RAMP

thomasbalseyassociates

N (_____





thomasbalseyassociates

OVERALL PARK AERIAL PERSPECTIVE



VIEW AT 65тн ST. BERM thomas**balsey**associates